

TRANSPORTATION PROGRAM SUMMARY ILLINOIS DEPARTMENT OF TRANSPORTATION REGION 1, DISTRICT 1, SCHAUMBURG

<u>Overview</u>

Highway District 1 encompasses six counties in northeastern Illinois and includes the city of Chicago, suburban Cook County, and the five collar counties of DuPage, Kane, Lake, McHenry and Will. The state highway system in District 1 consists of 2,714 miles of highways and 1,444 bridges, supporting more than 75 million miles of travel daily.

State Program

The program for state and local highways will average \$1.84 billion annually for the FY 2019-2024 period. Approximately \$2.9 billion will be provided during FY 2019-2024 for improvements to state highways in District 1. The following table summarizes anticipated accomplishments on the state highway system in District 1 during this time frame.

FY 2019-2024 Programmed Improvements

Roadway Maintenance	
Interstate NHS (miles)	63
Non-Interstate NHS (miles)	507
Non-NHS Marked (miles)	90
Non-NHS Unmarked (miles)	244
Bridges	
Interstate NHS (Sq. Ft.)	463,213
Non-Interstate NHS (Sq. Ft.)	1,147,893
Non-NHS Marked (Sq. Ft.)	121,903
Non-NHS Unmarked (Sq. Ft.)	732,018
Safety/System Modernization	
Interstate NHS (miles)	0
Non-Interstate NHS (miles)	3
Non-NHS Marked (miles)	0
Non-NHS Unmarked (miles)	0
Safety Locations (number)	133
System Expansion	
Interstate NHS (miles)	0
Non-Interstate NHS (miles)	15
Non-NHS Marked (miles)	0
Non-NHS Unmarked (miles)	2
New Bridges (Sq. Ft.)	5,183
Preservation	
Roads & Bridges (\$M)	241.152

Major Highway projects of interest that are tentatively scheduled during the FY 2019-2024 time frame include:

• Interstate 55 and Interstate 55 Frontage Roads from Illinois 129 to Lorenzo Road in Will County. Interchange reconstruction, bridge replacement and utility adjustments at Illinois 129; interchange reconstruction and utility adjustments at Lorenzo Road; addition of auxiliary lanes, reconstruction of 5.6 miles, widening and resurfacing on 2.5 miles, construction engineering, engineering for contract plans, land acquisition and utility adjustments along the entire corridor are programmed during FY 2020-2024 at an estimated cost of \$142.3 million. *Provides for efficient freight movement.*

- Interstate 55 from south of Interstate 80 to south of Weber Road in Will County. Resurfacing on 13.5 miles is programmed during FY 2020-2024 at an estimated cost of \$23.5 million.
- Interstate 57 from south of Interstate 294 (Tri-State Tollway) to Illinois 1 (Halsted Street) in Markham, Posen, Dixmoor, Riverdale, Blue Island, Calumet Park and Chicago. Resurfacing on 8.1 miles, bridge deck sealing and engineering for contract plans are programmed during FY 2020-2024 at an estimated cost of \$14.9 million.
- Interstate 80 from Ridge Road to US 30 (Lincoln Highway) in Joliet, New Lenox and Minooka. Various roadway and bridge projects within the corridor, including interchange reconstruction at Houbolt Road: resurfacing on nearly 9 miles from Kendall County Line to Wheeler Avenue; resurfacing on nearly 3.5 miles from east of Rowell Avenue to US 30 (Lincoln Highway); bridge replacements at River Road, over Joliet Junction Trail and at Briggs Street; bridge replacements and bridge widening at Rock Run Creek; bridge superstructures and new bridge decks at Center Street/Meadow Street Interchange; new bridge deck and bridge widening at Gougar Road; bridge superstructures, bridge replacements, new bridge decks, bridge widening, reconstruction, bridge painting, bridge repair, bridge fabrication, and ramp repair at eastbound and westbound structures from Illinois 53 (Chicago Street) to Rowell Avenue. Also included along the entire corridor is patching, land acquisition, engineering for contract plans, railroad flaggers, construction engineering, utility adjustments and miscellaneous work. The estimated total cost of the programmed work within this corridor during FY 2019-2024 is \$148.4 million. Of this total, \$64.1 million is included in FY 2019 for interchange reconstruction at Houbolt Road; bridge superstructure, bridge replacements, a new bridge deck, bridge widening, reconstruction, bridge painting, bridge repair, bridge fabrication, engineering for contract plans and construction engineering at eastbound structures from Illinois 53 (Chicago Street) to Rowell Avenue; patching from Kendall County Line to east of Houbolt Road and land acquisition at River Road.
- Interstate 90/94 (Kennedy Expressway) from Interstate 94 (Edens Expressway) to Hubbard Street in Chicago. A total of 38 bridge deck overlays, engineering for design, location and environmental studies, engineering for contract plans and construction engineering are programmed during FY 2019-2024 at an estimated cost of \$73.8 million. Of this total, \$1.2 million is included in FY 2019 for engineering for design, location and environmental studies.
- Interstate 90/94 at Interstate 290/Congress Parkway (Jane Byrne Interchange) in Chicago. • Interchange reconstruction, a new bridge, ramp repair, retaining walls, bridge replacements, bridge rehabilitation, lighting, noise barriers, landscaping, miscellaneous work, construction engineering, surveillance and engineering for contract plans are programmed during FY 2019-2024 at an estimated cost of \$294 million. Of this total, \$117.5 million is included in FY 2019 for a new bridge, bridge replacements, bridge rehabilitation, ramp repair, retaining wall, noise barriers, lighting, landscaping, surveillance and ongoing work zone safety from the eastbound Jane Byrne ramps to the northbound Interstate 90/94 (Kennedy Expressway) and at various interchange ramps. In addition, there is \$19.6 million in FY 2019 for engineering for contract plans and construction engineering. The FY 2020-2024 portion of the program includes \$156.9 million for engineering for contract plans, interchange reconstruction, construction engineering, landscaping and miscellaneous work. The I-90/94 (Kennedy Expressway) and I-290 Jane Byrne Interchange in downtown Chicago has been identified as one of the nation's worst freight bottleneck locations. The Jane Byrne Interchange links the Dan Ryan Expressway (I-90/94) to the south, the Eisenhower Expressway (I-290) to the west, Congress Parkway to the east and the Kennedy Expressway (I-90/94) to the north. The interchange is congested for many hours of the day causing substantial backups in every direction. Provides for efficient freight movement.
- Interstate 290 (Eisenhower Expressway) at Des Plaines River in Forest Park. A pump station, water main and construction engineering are programmed during FY 2020-2024 at an estimated cost of \$53 million.

- US 6 (Southwest Highway) from east of Cedar Road to Will-Cook Road in Homer Glen and New Lenox. Reconstruction of 3.1 miles, resurfacing, bridge replacements, ADA improvements, tree removal and construction engineering are programmed during FY 2019-2024 at an estimated cost of \$19.5 million. Of that total, \$250,000 is included in FY 2019 for tree removal.
- US 12/20/45 (LaGrange Road) over Santa Fe Drive, Sanitary Drainage and Ship Canal, Illinois & Michigan Canal, and ICG Railroad in Hodgkins and Willow Springs. Reconstruction of approximately 1 mile, bridge repair, new bridge decks, lighting, construction engineering and engineering for contract plans are programmed during FY 2019-2024 at an estimated cost of \$29.1 million. Of that total, \$1 million is included in FY 2019 for engineering for contract plans. This project has been approved for Illinois Major Bridge Program funding.
- US 30 (Cass Street) at Des Plaines River in Joliet. Rehabilitation of two bridges, engineering for design, location and environmental studies, engineering for contract plans and construction engineering are programmed during FY 2019-2024 at an estimated cost of \$22.8 million. Of this total, \$300,000 is included in FY 2019 for engineering for design, location and environmental studies.
- US 41 (Skokie Highway) at Deerpath Road in Lake Forest. A pump station, drainage improvements, utility adjustments, retaining wall and land acquisition are programmed during FY 2019-2024 at an estimated cost of \$9.3 million. Of this total, \$220,000 is included in FY 2019 for land acquisition.
- Illinois 22 (Half Day Road) from Quentin Road to west of Illinois 83 (Mundelein Road) in Kildeer and Long Grove. Reconstruction and construction of additional lanes for 3.5 miles, retaining wall, culvert replacement, construction engineering and utility adjustments are programmed during FY 2020-2024 at an estimated cost of \$52.2 million.
- Illinois 43 (Harlem Avenue) over US 12/20 (95th Street) 0.6 mile north of Interstate 294 (Tri-State Tollway) in Bridgeview. Rehabilitation of four bridges, bridge widening, interchange reconstruction, a bridge deck overlay, bridge joint repair, land acquisition, a pump station, construction engineering, lighting, a railroad flagger, railroad engineering and utility adjustments are programmed during FY 2020-2024 at an estimated cost of \$37.9 million.
- Illinois 47 at Kishwaukee River in McHenry County. Bridge replacement and construction engineering are programmed during FY 2020-2024 at an estimated cost of \$7.4 million
- Illinois 47/US 30 from Cross Street to south of Galena Boulevard in Sugar Grove and Yorkville. Reconstruction and construction of additional lanes for 4.3 miles, culvert replacement, engineering for contract plans and construction engineering are programmed during FY 2019-2024 at an estimated cost of \$76.6 million. Of this total, \$1.8 million is included in FY 2019 for engineering for contract plans. *This is a SAFTEA-LU National Corridor Infrastructure Project.*
- Illinois 53 from south of US 12 (Rand Road) to Illinois 62 (Algonquin Road) in Arlington Heights. Rehabilitation of 14 bridges, engineering for design, location and environmental studies, engineering for contract plans and construction engineering are programmed during FY 2019-2024 at an estimated cost of \$45.9 million. Of this total, \$1 million is included in FY 2019 for engineering for design, location and environmental studies.
- Illinois 56 (Butterfield Rd) from west of Illinois 53 to west of Interstate 355 and at Illinois 53 in Downers Grove. Intersection reconstruction, bridge rehabilitation, reconstruction and construction of additional lanes for 2 miles, noise barriers, retaining wall, ADA improvements, land acquisition, construction engineering and utility adjustments are programmed during FY 2019-2024 at an estimated cost of \$30.5 million. Of that total, \$1.8 million is included in FY 2019 for land acquisition.

- Illinois 56 at Hankes Road in Kane County. Bridge replacement, reprofiling, construction engineering and utility adjustments are programmed during FY 2019-2024 at an estimated cost of \$14.5 million. Of that total, \$13.6 million is included in FY 2019 for bridge replacement, reprofiling, construction engineering and utility adjustments. *This project has been approved for Illinois Major Bridge Program funding.*
- Illinois 132 (Grand Avenue) from Munn Road to Deerpath Drive in Lindenhurst. Widening and resurfacing on 1.7 miles, traffic signal modernization, ADA improvements, construction engineering and utility adjustments are programmed during FY 2019-2024 at an estimated cost of \$16 million. Of this total, \$15.5 million is included in FY 2019 for widening and resurfacing, traffic signal modernization, ADA improvements, construction engineering and utility adjustments. *This project has been approved for Highway Safety Improvement Program funding.*
- Cermak Road over IHB Railroad and Gardner Road, 25th Avenue and Addison Creek in Broadview. Bridge superstructure, new bridge decks, engineering for contract plans, construction engineering and a railroad flagger are programmed during FY 2019-2024 at an estimated cost of \$13.3 million. Of that total, \$500,000 is included in FY 2019 for engineering for contract plans. *This project has been approved for Illinois Major Bridge Program funding.*
- **Congress Parkway at Old Post Office in Chicago.** Bridge superstructures, new bridge decks, engineering for design, location and environmental studies, engineering for contract plans and construction engineering are programmed during FY 2019-2024 at an estimated cost of \$26 million. Of that total, \$1.2 million is included in FY 2019 for engineering for design, location and environmental studies.
- Western Avenue at Cal Sag Channel in Blue Island. Bridge rehabilitation, ADA improvements, a railroad flagger, bridge painting and lighting are programmed during FY 2019-2024 at an estimated cost of \$12.5 million. Of that total, \$10.7 million is included in FY 2019 for bridge rehabilitation, ADA improvements, lighting and a railroad flagger.
- Willow Road from east of Des Plaines River to Waterview Drive/Protection Parkway in Prospect Heights and Glenview. Reconstruction and construction of additional lanes for nearly 1 mile, new bridge decks, bridge repair, intersection improvement, noise barriers, land acquisition, construction engineering, lighting and utility adjustments are programmed during FY 2019-2024 at an estimated cost of \$22.9 million.

COOK COUNTY

FY 2019-2024

PROPOSED HIGHWAY IMPROVEMENT PROGRAM

		COOK COUNTY		
				MYP Years
Route/Street	Location	Improvements	Est. Cost City	Past Current
I 55 STEVENSON EXPWY	COUNTY LINE RD TO W OF KEDZIE AVE Miles = 12.19	ULTRA-THIN BND WR COURSE	\$7,000,000 BURR RIDGE INDIAN HEAD PARK COUNTRYSIDE HODGKINS SUMMIT FOREST VIEW STICKNEY CHICAGO	1 2020-2024
	PRESERVATION PROJECT			
I 55 STEVENSON EXPWY	PULASKI RD TO E OF PRAIRIE AVE	GUARDRAIL MILLED RUMBLE STRIP PAVEMENT MARKING MISCELLANEOUS DRAINAGE	\$560,000 CHICAGO	1 2020-2024
57	AT STEGER RD	BRIDGE NEW DECK	\$2,400,000	3 2020-2024
			Structure InformationADTTruck PctStr Number1,850290161108	NHS Rating N 4
57	AT SAUK TRAIL	BRIDGE REHABILITATION BRIDGE NEW DECK BRIDGE PAINTING	\$4,415,000 RICHTON PARK	3 2020-2024
			Structure InformationAADTTruck PctStr Number10,30080160575	<u>NHS Rating</u> N 4
57	AT 175TH ST	BRIDGE NEW DECK	\$2,500,000	2 2020-2024
			Structure InformationADTTruck PctStr Number3,55060161095	<u>NHS Rating</u> N 4

						MY	P Years
Route/Street	Location	Improvements	Est. Cost	City		Past	Current
I 57	S OF I-294 (TRI-STATE TOLLWAY) TO N OF 175TH ST Miles = 3.78	ULTRA-THIN BND WR COURSE	\$3,000,000	OAK FOREST MARKHAM		1	2019
	PRESERVATION PROJECT						
I 57	AT 167TH ST	BRIDGE REHABILITATION	\$4,500,000	OAK FOREST		12	2020-2024
			Structure Information	Pct Str Number	NHS Y		ting 5
57	AT US 6 (159TH ST)	BRIDGE REHABILITATION	\$2,530,000	MARKHAM		3	2020-2024
			Structure Information AADT Truck 29,100 3	Pct Str Number	NHS Y		ting 3
I 57	AT US 6 (159TH ST)	P.E. (PHASE II)	\$275,000	MARKHAM		2	2020-2024
I 57	S OF I-294 (TRI-STATE TOLLWAY) TO ILL 1 (HALSTED ST) Miles = 8.06	RESURFACING	\$13,460,000	MARKHAM POSEN DIXMOOR RIVERDALE BLUE ISLAND CALUMET PARK CHICAGO		2	2020-2024
Roadway InformationMilesRoughnes8.06GOOI	ss(IRI) Rutting AADT Truck Pct NHS						
I 57	S OF I-294 (TRI-STATE TOLLWAY) TO ILL 1 (HALSTED ST)	BRIDGE DECK SEALING	\$480,000	POSEN		1	2020-2024
	PRESERVATION PROJECT						

	COOK COUNTY			
				MYP Years
Route/Street	Location	Improvements	Est. Cost City	Past Current
I 57	S OF I-294 (TRI-STATE TOLLWAY) TO ILL 1 (HALSTED ST)	P.E. (PHASE II)	\$1,000,000 MARKHAM POSEN DIXMOOR RIVERDALE BLUE ISLAND CALUMET PAR CHICAGO	1 2020-2024 :K
I 57	AT 127TH ST	BRIDGE DECK OVERLAY BRIDGE JOINT REPAIR	\$1,000,000 CALUMET PAR	2 2020-2024 2K
	PRESERVATION PROJECT			
I 57 DAN RYAN EXPWY	AT PARNELL AVE	BRIDGE NEW DECK	\$650,000 CHICAGO	2 2020-2024
			Structure Information	
			AADT Truck Pct Str Number 725 12 0162029	r <u>NHS Rating</u> N 5
I 80	ILL 43 (HARLEM AVE) TO I-294 (TRI-STATE TOLLWAY) Miles = 6.30	MICROSURFACING 1 PASS	\$3,800,000 TINLEY PARK COUNTRY CLU HAZEL CREST	
	PRESERVATION PROJECT			
I 80	AT OAK PARK AVE	BRIDGE REHABILITATION	\$2,195,000 TINLEY PARK	3 2020-2024
			Structure InformationADTTruck PctStr Number2,95070160927	r <u>NHS Rating</u> N 3
I 80	183RD ST EXIT & RIDGELAND AVE ENT	P.E. (PHASE I)	\$800,000	13 2020-2024
	SAFETEA-LU HIGH PRIORITY PROJECT. STATE AND/OR LOC	CAL MATCH REQUIRED.		

		COOR COUNTI				
						'P Years
Route/Street	Location	Improvements	Est. Cost	City	Pas	t Current
I 80	I-57 TO KEDZIE AVE	BRIDGE JOINT REPAIR BRIDGE DECK OVERLAY	\$6,200,000	COUNTRY CLUB HILLS	1	2020-2024
	PRESERVATION PROJECT					
I 80 (EASTBOUND)	OVER I-294 (TRI-STATE TOLLWAY)(NB)	BRIDGE REPLACEMENT	\$5,800,000	HAZEL CREST	2	2020-2024
			Structure Information AADT Truck P 1,900 N/A			i <u>ting</u> 2
I 80 (EASTBOUND)	OVER I-294 (TRI-STATE TOLLWAY)	P.E. (PHASE II)	\$600,000	HAZEL CREST	1	2019
I 90 ILL 72 KENNEDY EXPWY (WESTBOUND)	I-90: I-190 TO ILL 43 (HARLEM AVE) (WB) & ILL 72 / BRYN MAWR AVE: W OF ILL 171 (CUMBERLAND AVE) TO ILL 43 (HARLEM AVE)	CONSTRUCTION ENGINEERING	\$2,750,000	CHICAGO PARK RIDGE	1	2019
I 90 ILL 72 KENNEDY EXPWY (WESTBOUND)	I-90: I-190 TO ILL 43 (HARLEM AVE) (WB) & ILL 72 / BRYN MAWR AVE: W OF ILL 171 (CUMBERLAND AVE) TO ILL 43 (HARLEM AVE)	CONSTRUCTION ENGINEERING	\$2,750,000	CHICAGO PARK RIDGE	1	2020-2024
I 90 KENNEDY EXPWY	I-190 TO ILL 43 (HARLEM AVE)	CONSTRUCTION ENGINEERING	\$675,000	CHICAGO	2	2019
I 90 KENNEDY EXPWY	I-190 TO ILL 43 (HARLEM AVE)	CONSTRUCTION ENGINEERING	\$675,000	CHICAGO	2	2020-2024

				MY	P Years
Location	Improvements	Est. Cost	City	Pas	Current
AT FOSTER AVE & LAWRENCE AVE TO OHIO ST (REHAB OF EXISTING KENNEDY EXPWY REVERSIBLE LANE)	MISCELLANEOUS	\$14,000,000	CHICAGO	3	2019
AT FOSTER AVE & LAWRENCE AVE TO OHIO ST (REHAB OF EXISTING KENNEDY EXPWY REVERSIBLE LANE)	UTILITY ADJUSTMENT	\$220,000	CHICAGO	3	2020-2024
AT FOSTER AVE & LAWRENCE AVE TO OHIO ST (REHAB OF EXISTING KENNEDY EXPWY REVERSIBLE LANE)	CONSTRUCTION ENGINEERING	\$2,250,000	CHICAGO	3	2020-2024
ILL 43 (HARLEM AVE) TO I-94 (EDENS JCT) Miles = 3.51	RESURFACING DRAINAGE	\$11,000,000	CHICAGO	3	2020-2024
RI) Rutting AADT Truck Pct NHS LE 0.22 179,800 3.1 Y					
ILL 43 (HARLEM AVE) TO I-94 (EDENS JCT)	P.E. (PHASE II)	\$1,500,000	CHICAGO	1	2019
ILL 43 (HARLEM AVE) TO I-94 (EDENS JCT)	CONSTRUCTION ENGINEERING	\$1,500,000	CHICAGO	3	2020-2024
AT I-290 / CONGRESS PKWY (JANE BYRNE INTCHG)	P.E. (PHASE II) P.E. (CONSULTANT PLANS)	\$7,400,000	CHICAGO	4	2019
AT I-290 / CONGRESS PKWY (JANE BYRNE INTCHG)	P.E. (PHASE II) P.E. (CONSULTANT PLANS)	\$7,400,000	CHICAGO	1	2020-2024
	AT FOSTER AVE & LAWRENCE AVE TO OHIO ST (REHAB OF EXISTING KENNEDY EXPWY REVERSIBLE LANE) AT FOSTER AVE & LAWRENCE AVE TO OHIO ST (REHAB OF EXISTING KENNEDY EXPWY REVERSIBLE LANE) AT FOSTER AVE & LAWRENCE AVE TO OHIO ST (REHAB OF EXISTING KENNEDY EXPWY REVERSIBLE LANE) ILL 43 (HARLEM AVE) TO 1-94 (EDENS JCT) Miles = 3.51 RI) Rutting AADT Truck Pct NHS E 0.22 179,800 3.1 Y ILL 43 (HARLEM AVE) TO 1-94 (EDENS JCT) ILL 43 (HARLEM AVE) TO 1-94 (EDENS JCT) ILL 43 (HARLEM AVE) TO 1-94 (EDENS JCT) AT 1-290 / CONGRESS PKWY (JANE BYRNE INTCHG)	AT FOSTER AVE & LAWRENCE AVE TO OHIO ST (REHAB OF EXISTING KENNEDY EXPWY REVERSIBLE LANE) MISCELLANEOUS AT FOSTER AVE & LAWRENCE AVE TO OHIO ST (REHAB OF EXISTING KENNEDY EXPWY REVERSIBLE LANE) UTILITY ADJUSTMENT AT FOSTER AVE & LAWRENCE AVE TO OHIO ST (REHAB OF EXISTING KENNEDY EXPWY REVERSIBLE LANE) CONSTRUCTION ENGINEERING ILL 43 (HARLEM AVE) TO 1-94 (EDENS JCT) Miles = 3.51 RESURFACING DRAINAGE ILL 43 (HARLEM AVE) TO 1-94 (EDENS JCT) P.E. (PHASE II) ILL 43 (HARLEM AVE) TO 1-94 (EDENS JCT) P.E. (PHASE II) ILL 43 (HARLEM AVE) TO 1-94 (EDENS JCT) P.E. (PHASE II) ILL 43 (HARLEM AVE) TO 1-94 (EDENS JCT) P.E. (PHASE II) ILL 43 (HARLEM AVE) TO 1-94 (EDENS JCT) P.E. (PHASE II) ILL 43 (HARLEM AVE) TO 1-94 (EDENS JCT) P.E. (PHASE II) ILL 43 (HARLEM AVE) TO 1-94 (EDENS JCT) P.E. (PHASE II) ILL 43 (HARLEM AVE) TO 1-94 (EDENS JCT) P.E. (PHASE II) ILL 43 (HARLEM AVE) TO 1-94 (EDENS JCT) P.E. (PHASE II) AT 1-290 / CONGRESS PKWY (JANE BYRNE INTCHG) P.E. (PHASE II) AT 1-290 / CONGRESS PKWY (JANE BYRNE INTCHG) P.E. (PHASE II)	AT FOSTER AVE & LAWRENCE AVE TO OHIO ST (REHAB OF EXISTING KENNEDY EXPWY REVERSIBLE LANE) MISCELLANEOUS \$14,000,000 AT FOSTER AVE & LAWRENCE AVE TO OHIO ST (REHAB OF EXISTING KENNEDY EXPWY REVERSIBLE LANE) UTILITY ADJUSTMENT \$220,000 AT FOSTER AVE & LAWRENCE AVE TO OHIO ST (REHAB OF EXISTING KENNEDY EXPWY REVERSIBLE LANE) UTILITY ADJUSTMENT \$220,000 AT FOSTER AVE & LAWRENCE AVE TO OHIO ST (REHAB OF EXISTING KENNEDY EXPWY REVERSIBLE LANE) CONSTRUCTION ENGINEERING \$2,250,000 ILL 43 (HARLEM AVE) TO I-94 (EDENS JCT) RESURFACING DRAINAGE \$11,000,000 ILL 43 (HARLEM AVE) TO I-94 (EDENS JCT) P.E. (PHASE II) \$1,500,000 ILL 43 (HARLEM AVE) TO I-94 (EDENS JCT) P.E. (PHASE II) \$1,500,000 ILL 43 (HARLEM AVE) TO I-94 (EDENS JCT) P.E. (PHASE II) \$1,500,000 ILL 43 (HARLEM AVE) TO I-94 (EDENS JCT) P.E. (PHASE II) \$1,500,000 ILL 43 (HARLEM AVE) TO I-94 (EDENS JCT) P.E. (PHASE II) \$1,500,000 AT I-290 / CONGRESS PKWY (JANE BYRNE INTCHG) P.E. (PHASE II) \$7,400,000 AT I-290 / CONGRESS PKWY (JANE BYRNE INTCHG) P.E. (PHASE II) \$7,400,000	AT FOSTER AVE & LAWRENCE AVE TO OHIO ST (REHAB OF EXISTING KENNEDY EXPWY REVERSIBLE LANE) MISCELLANEOUS \$14,000,000 CHICAGO AT FOSTER AVE & LAWRENCE AVE TO OHIO ST (REHAB OF EXISTING KENNEDY EXPWY REVERSIBLE LANE) UTILITY ADJUSTMENT \$220,000 CHICAGO AT FOSTER AVE & LAWRENCE AVE TO OHIO ST (REHAB OF EXISTING KENNEDY EXPWY REVERSIBLE LANE) UTILITY ADJUSTMENT \$220,000 CHICAGO AT FOSTER AVE & LAWRENCE AVE TO OHIO ST (REHAB OF EXISTING KENNEDY EXPWY REVERSIBLE LANE) CONSTRUCTION ENGINEERING \$2,250,000 CHICAGO ILL 43 (HARLEM AVE) TO I-94 (EDENS JCT) Miles = 3.51 RESURFACING DRAINAGE \$11,000,000 CHICAGO ILL 43 (HARLEM AVE) TO I-94 (EDENS JCT) P.E. (PHASE II) \$1,500,000 CHICAGO ILL 43 (HARLEM AVE) TO I-94 (EDENS JCT) P.E. (PHASE II) \$1,500,000 CHICAGO ILL 43 (HARLEM AVE) TO I-94 (EDENS JCT) P.E. (PHASE II) \$1,500,000 CHICAGO ILL 43 (HARLEM AVE) TO I-94 (EDENS JCT) CONSTRUCTION ENGINEERING \$1,500,000 CHICAGO AT I-290 / CONGRESS PKWY (JANE BYRNE INTCHG) P.E. (PHASE II) \$7,400,000 CHICAGO AT I-290 / CONGRESS PKWY (JANE BYRNE INTCHG) P.E. (PHASE II) \$7,400,000 CHICAGO	Location Improvements Est. Cost City Pasi AT FOSTER AVE & LAWRENCE AVE TO OHIO ST (REHAB OF EXISTING KENNEDY EXPWY REVERSIBLE LANE) MISCELLANEOUS \$14,000,000 CHICAGO 3 AT FOSTER AVE & LAWRENCE AVE TO OHIO ST (REHAB OF EXISTING KENNEDY EXPWY REVERSIBLE LANE) UTILITY ADJUSTMENT \$220,000 CHICAGO 3 AT FOSTER AVE & LAWRENCE AVE TO OHIO ST (REHAB OF EXISTING KENNEDY EXPWY REVERSIBLE LANE) UTILITY ADJUSTMENT \$220,000 CHICAGO 3 AT FOSTER AVE & LAWRENCE AVE TO OHIO ST (REHAB OF EXISTING KENNEDY EXPWY REVERSIBLE LANE) CONSTRUCTION ENGINEERING \$2,250,000 CHICAGO 3 ILL 43 (HARLEM AVE) TO 1-94 (EDENS JCT) RESURFACING DRAINAGE \$11,000,000 CHICAGO 1 ILL 43 (HARLEM AVE) TO 1-94 (EDENS JCT) P.E. (PHASE II) \$1,500,000 CHICAGO 1 ILL 43 (HARLEM AVE) TO 1-94 (EDENS JCT) P.E. (PHASE II) \$1,500,000 CHICAGO 1 ILL 43 (HARLEM AVE) TO 1-94 (EDENS JCT) CONSTRUCTION ENGINEERING \$1,500,000 CHICAGO 1 ILL 43 (HARLEM AVE) TO 1-94 (EDENS JCT) CONSTRUCTION ENGINEERING \$1,500,000 CHICAGO 3 AT 1-290 / CON

					MYF	P Years
Location	Improvements	Est. Cost	City		Past	Current
AT I-290 / CONGRESS PKWY (JANE BYRNE INTCHG) - MISCELLANEOUS INTCHG RAMPS AT VARIOUS LOCATIONS Miles = 1.96	BRIDGE REPLACEMENT BRIDGE REHABILITATION RAMP REPAIR RECONSTRUCTION RETAINING WALL NOISE BARRIERS BRIDGE (NEW)	\$79,550,000	CHICAGO		1	2019
		Structure Informatio	n			
		AADT Truck F	ct Str Number	NHS	Rati	ng
		10,100 N/A	0162450	Y	5	-
		9,000 N/A	0162448	Y	5	
		79.800 1	0160461	Y	5	
				Y		
AT I-290 / CONGRESS PKWY (JANE BYRNE INTCHG) - MISCELLANEOUS INTCHG RAMPS AT VARIOUS LOCATIONS	CONSTRUCTION ENGINEERING	\$4,000,000	CHICAGO		1	2019
AT I-290 / CONGRESS PKWY (JANE BYRNE INTCHG) (UNDER VAN BUREN ST)	CONSTRUCTION ENGINEERING	\$1,500,000	CHICAGO		2	2019
AT I-290 / CONGRESS PKWY (JANE BYRNE INTCHG) - I-90/94 (NB): ROOSEVELT RD TO LAKE ST / MADISON ST	CONSTRUCTION ENGINEERING	\$4,900,000	CHICAGO		1 2	2020-2024
AT I-290 / CONGRESS PKWY (JANE BYRNE INTCHG) - I-90/94 (SB): ROOSEVELT RD TO LAKE ST / MADISON ST	CONSTRUCTION ENGINEERING	\$4,600,000	CHICAGO		1 2	2020-2024
I-290 / CONGRESS PKWY (JANE BYRNE INTCHG) - ADAMS ST OVER I-90/94 (DAN RYAN EXPWY)	CONSTRUCTION ENGINEERING	\$2,700,000	CHICAGO		1 2	2020-2024
	AT I-290 / CONGRESS PKWY (JANE BYRNE INTCHG) - MISCELLANEOUS INTCHG RAMPS AT VARIOUS LOCATIONS Miles = 1.96 AT I-290 / CONGRESS PKWY (JANE BYRNE INTCHG) - MISCELLANEOUS INTCHG RAMPS AT VARIOUS LOCATIONS AT I-290 / CONGRESS PKWY (JANE BYRNE INTCHG) (UNDER VAN BUREN ST) AT I-290 / CONGRESS PKWY (JANE BYRNE INTCHG) - I-90/94 (NB): ROOSEVELT RD TO LAKE ST / MADISON ST AT I-290 / CONGRESS PKWY (JANE BYRNE INTCHG) - I-90/94 (SB): ROOSEVELT RD TO LAKE ST / MADISON ST I-290 / CONGRESS PKWY (JANE BYRNE INTCHG) - I-90/94 (SB): ROOSEVELT RD TO LAKE ST / MADISON ST	Location Improvements AT I-290 / CONGRESS PKWY (JANE BYRNE INTCHG) - MISCELLANEOUS INTCHG RAMPS AT VARIOUS LOCATIONS BRIDGE REPLACEMENT BRIDGE REHABILITATION RAMP REPAIR RECONSTRUCTION RETAINING WALL NOISE BARRIERS BRIDGE (NEW) AT I-290 / CONGRESS PKWY (JANE BYRNE INTCHG) - MISCELLANEOUS INTCHG RAMPS AT VARIOUS LOCATIONS CONSTRUCTION ENGINEERING AT I-290 / CONGRESS PKWY (JANE BYRNE INTCHG) - MISCELLANEOUS INTCHG RAMPS AT VARIOUS LOCATIONS CONSTRUCTION ENGINEERING AT I-290 / CONGRESS PKWY (JANE BYRNE INTCHG) (UNDER VAN BUREN ST) CONSTRUCTION ENGINEERING AT I-290 / CONGRESS PKWY (JANE BYRNE INTCHG) - 190/94 (NB): ROOSEVELT RD TO LAKE ST / MADISON ST CONSTRUCTION ENGINEERING AT I-290 / CONGRESS PKWY (JANE BYRNE INTCHG) - 190/94 (SB): ROOSEVELT RD TO LAKE ST / MADISON ST CONSTRUCTION ENGINEERING I -290 / CONGRESS PKWY (JANE BYRNE INTCHG) - 190/94 (SB): ROOSEVELT RD TO LAKE ST / MADISON ST CONSTRUCTION ENGINEERING I -290 / CONGRESS PKWY (JANE BYRNE INTCHG) - 190/94 (SB): ROOSEVELT RD TO LAKE ST / MADISON CONSTRUCTION ENGINEERING I -290 / CONGRESS PKWY (JANE BYRNE INTCHG) - 190/94 (SB): ROOSEVELT RD TO LAKE ST / MADISON CONSTRUCTION ENGINEERING I -290 / CONGRESS PKWY (JANE BYRNE INTCHG) - 190/94 (SB): ROOSEVELT RD TO LAKE ST / MADISON CONSTRUCTION ENGINEERING	Location Improvements Est. Cost AT I-290 / CONGRESS PKWY (JANE BYRNE INTCHG)- MISCELLANEOUS INTCHG RAMPS AT VARIOUS LOCATIONS Miles = 1.96 BRIDGE REPLACEMENT BRIDGE REHABILITATION RAMP REPAIR RECONSTRUCTION RETAINING WALL NOISE BARRIERS BRIDGE (NEW) \$79,550,000 ADT Truck F 10,000 N/A	Location Improvements Est. Cost City AT 1-280 / CONGRESS PKWY (JANE BYRNE INTCHG)- MISCELLANEOUS INTCHG RAMPS AT VARIOUS LOCATIONS Miles = 1.96 BRIDGE REPLACEMENT BRIDGE REPAIR RECONSTRUCTION RAMP REPAIR RECONSTRUCTION RETAINING WALL NOISE BARRIERS BRIDGE (NEW) \$79,550,000 CHICAGO Structure Information ADDT Truck Pct Str Number 10,100 NA 0162450 9,000 NA 0162451 9,000 NA 0162452 AT 1-290 / CONGRESS PKWY (JANE BYRNE INTCHG)- ILOCATIONS CONSTRUCTION ENGINEERING \$4,000,000 CHICAGO AT 1-290 / CONGRESS PKWY (JANE BYRNE INTCHG)- (UNDER VAN BUREN ST) CONSTRUCTION ENGINEERING \$4,000,000 CHICAGO AT 1-290 / CONGRESS PKWY (JANE BYRNE INTCHG)- (UNDER VAN BUREN ST) CONSTRUCTION ENGINEERING \$1,500,000 CHICAGO AT 1-290 / CONGRESS PKWY (JANE BYRNE INTCHG)- (UNDER VAN BUREN ST) CONSTRUCTION ENGINEERING \$4,900,000 CHICAGO AT 1-290 / CONGRESS PKWY (JANE BYRNE INTCHG)- 1-90/94 (NB): ROOSEVELT RD TO LAKE ST / MADISON ST CONSTRUCTION ENGINEERING \$4,600,000 CHICAGO AT 1-290 / CONGRESS PKWY (JANE BYRNE INTCHG)- 1-90/94 (KB): ROOSEVELT RD TO LAKE ST / MADISON ST CONSTRUCTION ENGINEERING \$4,600,000	Location Improvements Est. Cost City AT I-290 / CONGRESS PKWY (JANE BYRNE INTCHG)- MISCELLANEOUS INTCHG RAMPS AT VARIOUS LOCATIONS Miles = 1.98 BRIDGE REPLACEMENT BRIDGE REPLAILITATION RAMP REPAIR RECONSTRUCTION RETAINING WALL NOISE BARRIERS BRIDGE (NEW) \$79,550,000 CHICAGO Structure Information ADT Truck Pct Str Number NHS AT I-290 / CONGRESS PKWY (JANE BYRNE INTCHG)- MISCELLANEOUS INTCHG RAMPS AT VARIOUS LOCATIONS CONSTRUCTION ENGINEERING \$4,000,000 CHICAGO AT I-290 / CONGRESS PKWY (JANE BYRNE INTCHG)- (UNDER VAN BUREN ST) CONSTRUCTION ENGINEERING \$4,000,000 CHICAGO AT I-290 / CONGRESS PKWY (JANE BYRNE INTCHG)- 1-9094 (NB): ROOSEVELT RD TO LAKE ST / MADISON ST CONSTRUCTION ENGINEERING \$4,900,000 CHICAGO AT I-290 / CONGRESS PKWY (JANE BYRNE INTCHG)- ST CONSTRUCTION ENGINEERING \$4,900,000 CHICAGO AT I-290 / CONGRESS PKWY (JANE BYRNE INTCHG)- ST CONSTRUCTION ENGINEERING \$4,900,000 CHICAGO AT I-290 / CONGRESS PKWY (JANE BYRNE INTCHG)- 1-9094 (BB): ROOSEVELT RD TO LAKE ST / MADISON ST CONSTRUCTION ENGINEERING \$4,800,000 CHICAGO I -290 / CONGRESS PKWY (JANE BYRNE INTCHG)- 1-9094 (BB): ROOSEVELT RD TO LAKE ST / MADISON CONSTRUCTION ENGINEERING \$4,800,000 CHICAGO <td>Improvements Est. Cost City Past AT I-280 / CONGRESS PKWY (JANE BYRNE INTCHG)- MISCELLANEOUS INTCHG RAMPS AT VARIOUS LOCATIONS BRIDGE REPLACEMENT BRIDGE REHABILITATION RAMP REPAIR RECONSTRUCTION RETAINING WALL NOISE BARRIERS BRIDGE (NEW) \$79,550,000 CHICAGO 1 Structure Information ADDT Truck Pct Structure Information \$79,000 NA 0162449 Y 5 MISE JANDON WALL NOISE BARRIERS BRIDGE (NEW) Structure Information NHS Ret Structure Information NHS Ret Structure Information AT I-290 / CONGRESS PKWY (JANE BYRNE INTCHG)- MISCELLANEOUS INTCHG RAMPS AT VARIOUS LOCATIONS CONSTRUCTION ENGINEERING \$4,000,000 CHICAGO 1 AT I-290 / CONGRESS PKWY (JANE BYRNE INTCHG)- (UNDER VAN BUREN ST) CONSTRUCTION ENGINEERING \$1,500,000 CHICAGO 2 AT I-290 / CONGRESS PKWY (JANE BYRNE INTCHG)- ST CONSTRUCTION ENGINEERING \$4,900,000 CHICAGO 1 AT I-290 / CONGRESS PKWY (JANE BYRNE INTCHG)- ST CONSTRUCTION ENGINEERING \$4,900,000 CHICAGO 1 AT I-290 / CONGRESS PKWY (JANE BYRNE INTCHG)- ST CONSTRUCTION ENGINEERING \$4,900,000 CHICAGO 1 2 AT I-290 / CONGRESS PKWY (J</td>	Improvements Est. Cost City Past AT I-280 / CONGRESS PKWY (JANE BYRNE INTCHG)- MISCELLANEOUS INTCHG RAMPS AT VARIOUS LOCATIONS BRIDGE REPLACEMENT BRIDGE REHABILITATION RAMP REPAIR RECONSTRUCTION RETAINING WALL NOISE BARRIERS BRIDGE (NEW) \$79,550,000 CHICAGO 1 Structure Information ADDT Truck Pct Structure Information \$79,000 NA 0162449 Y 5 MISE JANDON WALL NOISE BARRIERS BRIDGE (NEW) Structure Information NHS Ret Structure Information NHS Ret Structure Information AT I-290 / CONGRESS PKWY (JANE BYRNE INTCHG)- MISCELLANEOUS INTCHG RAMPS AT VARIOUS LOCATIONS CONSTRUCTION ENGINEERING \$4,000,000 CHICAGO 1 AT I-290 / CONGRESS PKWY (JANE BYRNE INTCHG)- (UNDER VAN BUREN ST) CONSTRUCTION ENGINEERING \$1,500,000 CHICAGO 2 AT I-290 / CONGRESS PKWY (JANE BYRNE INTCHG)- ST CONSTRUCTION ENGINEERING \$4,900,000 CHICAGO 1 AT I-290 / CONGRESS PKWY (JANE BYRNE INTCHG)- ST CONSTRUCTION ENGINEERING \$4,900,000 CHICAGO 1 AT I-290 / CONGRESS PKWY (JANE BYRNE INTCHG)- ST CONSTRUCTION ENGINEERING \$4,900,000 CHICAGO 1 2 AT I-290 / CONGRESS PKWY (J

						MYF	P Years
Route/Street	Location	Improvements	Est. Cost	City		Past	Current
I 90 I 94	AT I-290 / CONGRESS PKWY (JANE BYRNE INTCHG) - JACKSON BLVD OVER I-90/94	CONSTRUCTION ENGINEERING	\$2,200,000	CHICAGO		1	2020-2024
I 90 I 94	AT I-290 / CONGRESS PKWY (JANE BYRNE INTCHG) (EB) RAMP TO I-90/94 (NB) Miles = 1.96	RECONSTRUCTION RETAINING WALL LIGHTING SURVEILLANCE BRIDGE REPLACEMENT BRIDGE REHABILITATION	\$34,725,000	CHICAGO		1	2019
			Structure InformationAADTTruck P31,000N/A16,800N/A		NHS Y Y	Rati 4 5	
I 90 I 94	AT I-290 / CONGRESS PKWY (JANE BYRNE INTCHG) (EB) RAMP TO I-90/94 (NB)	CONSTRUCTION ENGINEERING	\$1,250,000	CHICAGO		1	2019
I 90 I 94	AT I-290 / CONGRESS PKWY (JANE BYRNE INTCHG) (EB) RAMP TO I-90/94 (NB)	CONSTRUCTION ENGINEERING	\$4,000,000	CHICAGO		1 :	2020-2024
I 90 I 94	AT I-290 / CONGRESS PKWY (JANE BYRNE INTCHG) (EB BRIDGE E OF DES PLAINES ST & I-290 EB BRIDGE OVER I-90/94)	CONSTRUCTION ENGINEERING	\$2,800,000	CHICAGO		2	2019
I 90 I 94	AT I-290 / CONGRESS PKWY (JANE BYRNE INTCHG) BRIDGE EB & WB (E OF DES PLAINES AVE) & I-290 WB BRIDGE OVER I-90/94	CONSTRUCTION ENGINEERING	\$300,000	CHICAGO		1 :	2020-2024
I 90 I 94	AT I-290 / CONGRESS PKWY (JANE BYRNE INTCHG)	INTERCHANGE RECONSTRUCTN	\$113,470,000	CHICAGO		3 2	2020-2024

					M	P Years
Route/Street	Location	Improvements	Est. Cost	City	Pas	t Current
I 90 I 94	AT I-290 / CONGRESS PKWY (JANE BYRNE INTCHG)	CONSTRUCTION ENGINEERING	\$2,652,000	CHICAGO	2	2019
I 90 I 94	AT I-290 / CONGRESS PKWY (JANE BYRNE INTCHG) - MISCELLANEOUS INTCHG RAMPS AT VARIOUS LOCATIONS	CONSTRUCTION ENGINEERING	\$8,000,000	CHICAGO	1	2020-2024
I 90 I 94	AT I-290 / CONGRESS PKWY (JANE BYRNE INTCHG) - HIGH MAST LIGHTING & INTELLIGENT TRANSPORTATION SYSTEMS	CONSTRUCTION ENGINEERING	\$2,200,000	CHICAGO	1	2020-2024
I 90 I 94	AT I-290 / CONGRESS PKWY (JANE BYRNE INTCHG) - GREEN SPACE CONTRACT AT VARIOUS LOCATIONS	LANDSCAPING MISCELLANEOUS	\$3,000,000	CHICAGO	3	2020-2024
I 90 I 94	AT I-290 / CONGRESS PKWY (JANE BYRNE INTCHG)	LANDSCAPING	\$200,000	CHICAGO	5	2019
I 90 I 94	AT I-290 / CONGRESS PKWY (JANE BYRNE INTCHG)	LANDSCAPING	\$200,000	CHICAGO	5	2020-2024
I 90 I 94	AT I-290 / CONGRESS PKWY (JANE BYRNE INTCHG) (WORKZONE SAFETY)	MISCELLANEOUS	\$3,000,000	CHICAGO	4	2019
90 94	AT I-290 / CONGRESS PKWY (JANE BYRNE INTCHG) (WORKZONE SAFETY)	MISCELLANEOUS	\$4,000,000	CHICAGO	4	2020-2024

г

					MYP Years	
Route/Street	Location	Improvements	Est. Cost	City	Pas	t Current
I 90 I 94 KENNEDY EXPWY	I-94 (EDENS EXPWY) TO HUBBARD ST	BRIDGE DECK OVERLAY	\$60,000,000	CHICAGO	3	2020-2024
	PRESERVATION PROJECT					
I 90 I 94 KENNEDY EXPWY	I-94 (EDENS EXPWY) TO HUBBARD ST	P.E. (PHASE I)	\$1,200,000	CHICAGO	2	2019
	PRESERVATION PROJECT					
I 90 I 94	I-94 (EDENS EXPWY) TO HUBBARD ST	P.E. (PHASE I)	\$600,000	CHICAGO	2	2020-2024
KENNEDY EXPWY	PRESERVATION PROJECT					
I 90 I 94 KENNEDY EXPWY	I-94 (EDENS EXPWY) TO HUBBARD ST	P.E. (PHASE II)	\$6,000,000	CHICAGO	3	2020-2024
	PRESERVATION PROJECT					
I 90 I 94 KENNEDY EXPWY	I-94 (EDENS EXPWY) TO HUBBARD ST	CONSTRUCTION ENGINEERING	\$6,000,000	CHICAGO	2	2020-2024
KENNEDT EXPWT	PRESERVATION PROJECT					
I 90 I 94 KENNEDY EXPWY	HUBBARDS CAVE TO I-290 (EISENHOWER EXPWY) & CIRCLE INTCHG RAMPS Miles = 3.01	RESURFACING RAMP REPAIR	\$6,100,000	CHICAGO	2	2020-2024
Roadway InformationMilesRoughness1.05ACCEPTA						

		COOK COUNTY		
				MYP Years
Route/Street	AT FOSTER AVE	Improvements BRIDGE REPLACEMENT DRAINAGE ADA IMPROVEMENTS	Est. Cost City \$14,638,000 CHICAGO	Past Current 2 2020-2024
			Structure InformationADTTruck PctStr Number18,10080161100	r <u>NHS Rating</u> N 4
I 90 KENNEDY EXPWY	AT FOSTER AVE	P.E. (PHASE II)	\$1,100,000 CHICAGO	2 2020-2024
I 90 KENNEDY EXPWY	AT FOSTER AVE	CONSTRUCTION ENGINEERING	\$1,600,000 CHICAGO	2 2020-2024
I 90 KENNEDY EXPWY	AT METRA & AT UP RR	BRIDGE PAINTING RR FLAGGER	\$1,250,000 CHICAGO	2 2020-2024
	PRESERVATION PROJECT			
I 94 US 41 VARIOUS	VARIOUS LOCATIONS	BRIDGE REPAIR	\$670,000 CHICAGO WILMETTE LINCOLNWOO NORTHBROOF MORTON GRO SKOKIE	<
I 94 EDENS EXPWY / TRI-ST CONNECTOR	AT PFINGSTEN RD	BRIDGE NEW DECK	\$1,750,000 DEERFIELD	2 2020-2024
			Structure InformationAADTTruck PctStr Number15,60060160547	r NHS Rating N 5

г

					MYP Years
Route/Street	Location	Improvements	Est. Cost	City	Past Current
I 94 US 41 EDENS EXPWY	AT ILL 68 (DUNDEE RD)	BRIDGE DECK OVERLAY BRIDGE JOINT REPAIR	\$1,500,000	NORTHBROOK	2 2020-2024
	PRESERVATION PROJECT				
I 94 US 41 EDENS EXPWY	AT WINNETKA RD	BRIDGE REHABILITATION RETAINING WALL	\$1,490,000	NORTHFIELD	21 2019
			Structure Information	Pct Str Number	NHS Rating N 5
l 94 US 41	AT SKOKIE RIVER	BRIDGE REPAIR	\$100,000	WILMETTE	1 2020-2024
I 94 EDENS EXPWY	AT OLD ORCHARD RD	BRIDGE SUPERSTRUCTURE DRAINAGE BRIDGE DECK OVERLAY BRIDGE REPAIR BRIDGE DECK REPAIRS	\$6,569,000	SKOKIE	9 2019
	IDOT PARTICIPATION IN PROJECT.	BRIDGE DECK REPAIRS			
			Structure InformationAADT10,9006		NHS Rating N 4
I 94 EDENS EXPWY	AT OLD ORCHARD RD	BRIDGE REMOVAL/DEMOLITION RETAINING WALL	\$963,000	SKOKIE	4 2019
	IDOT PARTICIPATION IN PROJECT.				
I 94 EDENS EXPWY	AT OLD ORCHARD RD	CONSTRUCTION ENGINEERING	\$700,000	SKOKIE	5 2019
	IDOT PARTICIPATION IN PROJECT.				

				MYP Years
Route/Street	Location	Improvements	Est. Cost City	Past Current
I 94 EDENS EXPWY	AT OAKTON ST	BRIDGE NEW DECK	\$1,300,000 SKOKIE	3 2020-2024
			Structure InformationADTTruck PctStr Number24,60090160827	NHS Rating N 4
I 94 EDENS EXPWY	AT DEVON AVE	BRIDGE NEW DECK	\$3,000,000 CHICAGO	2 2020-2024
			Structure InformationADTTruck PctStr Number24,70020160834	NHS Rating N 5
I 94 KENNEDY EXPWY	AT MONTROSE AVE	BRIDGE SUPERSTRUCTURE LIGHTING	\$11,380,000 CHICAGO	11 2020-2024
			Structure InformationADTTruck PctStr Number17,20060160852	NHS Rating N 4
I 94 KENNEDY EXPWY	AT MONTROSE AVE	P.E. (PHASE II)	\$640,000 CHICAGO	3 2019
I 94 KENNEDY EXPWY	AT MONTROSE AVE	UTILITY ADJUSTMENT	\$100,000 CHICAGO	7 2020-2024
I 94 KENNEDY EXPWY	AT MONTROSE AVE	CONSTRUCTION ENGINEERING	\$2,000,000 CHICAGO	3 2020-2024

					MYF	P Years
Route/Street	Location	Improvements	Est. Cost	City	Past	Current
I 94 I 90 KENNEDY EXPWY	AT HUBBARD ST	BRIDGE PAINTING	\$500,000	CHICAGO	1 2	2020-2024
I 94 I 90 KENNEDY EXPWY	KINZIE ST TO WAYMAN ST (HUBBARDS CAVE)	BRIDGE PAINTING	\$7,000,000	CHICAGO	1 2	2020-2024
	PRESERVATION PROJECT					
I 94 I 90 KENNEDY EXPWY	AT GREEN ST	BRIDGE PAINTING	\$500,000	CHICAGO	1 2	2020-2024
	PRESERVATION PROJECT					
I 94 I 90	AT FULTON ST	BRIDGE PAINTING	\$500,000	CHICAGO	1 2	2020-2024
KENNEDY EXPWY	PRESERVATION PROJECT					
I 94 I 90 DAN RYAN EXPWY	AT STEWART AVE	BRIDGE REPAIR	\$200,000	CHICAGO	1 2	2020-2024
I 94 I 90 DAN RYAN EXPWY	AT CTA STRUCTURES OVER I-90/94 S OF 55TH ST	BRIDGE PAINTING RR FLAGGER	\$1,000,000	CHICAGO	2 2	2020-2024
	PRESERVATION PROJECT					

						MYP Years
Route/Street	Location	Improvements	Est. Cost	City	Р	ast Current
I 94 BISHOP FORD EXPWY	W OF MARTIN LUTHER KING DR TO US 6 (159TH ST) Miles = 9.14	RESURFACING	\$16,600,000	CHICAGO CALUMET CITY DOLTON SOUTH HOLLAND	2	2 2020-2024
Miles Roughness(II 9.14 ACCEPTABL						
I 94 BISHOP FORD EXPWY	W OF MARTIN LUTHER KING DR TO US 6 (159TH ST)	P.E. (PHASE II)	\$1,000,000	CHICAGO CALUMET CITY DOLTON SOUTH HOLLAND		1 2020-2024
I 94 BISHOP FORD EXPWY	W OF MARTIN LUTHER KING DR TO US 6 (159TH ST)	CONSTRUCTION ENGINEERING	\$700,000	CHICAGO CALUMET CITY DOLTON SOUTH HOLLAND		1 2020-2024
I 94 BISHOP FORD EXPWY	W OF MARTIN LUTHER KING DR TO US 6 (159TH ST) (WORKZONE SAFETY)	MISCELLANEOUS	\$250,000	CHICAGO CALUMET CITY DOLTON SOUTH HOLLAND		1 2020-2024
I 94 BISHOP FORD EXPWY	STONY ISLAND AVE TO 168TH ST	RAMP MODIFICATIONS SKIDPROOFING MILLED RUMBLE STRIP GUARDRAIL GUARDRAIL END-SECT REPL SAFETY IMPROVEMENTS	\$1,050,000	CHICAGO CALUMET CITY DOLTON SOUTH HOLLAND		1 2020-2024
I 94 BISHOP FORD EXPWY	AT 111TH ST	BRIDGE SUPERSTRUCTURE	\$2,500,000	CHICAGO	2	4 2020-2024
			Structure InformationAADTTruck F15,30010		NHS N	Rating 5

		COOK COUNTY		
				MYP Years
Route/Street	Location	Improvements	Est. Cost City	Past Current
I 94 BISHOP FORD EXPWY	S OF 130TH ST TO DOLTON AVE	BRIDGE DECK OVERLAY BRIDGE JOINT REPAIR RR FLAGGER	\$18,000,000 CHICAGO CALUMET CITY	2 2020-2024
	PRESERVATION PROJECT			
I 94 BISHOP FORD EXPWY	S OF 130TH ST TO DOLTON AVE	P.E. (PHASE I)	\$1,000,000 CHICAGO	1 2019
	PRESERVATION PROJECT			
I 94 BISHOP FORD EXPWY	S OF 130TH ST TO DOLTON AVE	P.E. (PHASE II)	\$1,000,000 CHICAGO	1 2020-2024
	PRESERVATION PROJECT			
I 94 BISHOP FORD EXPWY	S OF 130TH ST TO DOLTON AVE (WORKZONE SAFETY)	MISCELLANEOUS	\$1,000,000 CHICAGO	1 2020-2024
	PRESERVATION PROJECT			
I 94 BISHOP FORD EXPWY	AT MICHIGAN CITY RD	BRIDGE SUPERSTRUCTURE	\$3,000,000 DOLTON	2 2020-2024
			Structure Information	
			AADT Truck Pct Str Number NH	
			9,300 3 0161068 N	1 5
I 94 BISHOP FORD EXPWY	AT MICHIGAN CITY RD	P.E. (PHASE II)	\$1,000,000 DOLTON	1 2020-2024
I 94 BISHOP FORD EXPWY	OVER GREENWOOD AVE	BRIDGE SUBSTRUCTURE BRIDGE DECK OVERLAY	\$2,600,000 DOLTON	3 2020-2024
			Structure Information 	HS Rating
			135,700 10 0160162 Y	

		COOK COUNTY			1		
Route/Street	Location	Improvements	Est. Cost	City			P Years Current
I 94 BISHOP FORD EXPWY	AT LITTLE CALUMET RIVER	BRIDGE DECK OVERLAY BRIDGE REPAIR	\$1,700,000	SOUTH HOLLAND			2020-2024
	PRESERVATION PROJECT						
I 94 BISHOP FORD EXPWY	AT US 6 (159TH ST) & AT 154TH ST	BRIDGE REHABILITATION	\$4,200,000	SOUTH HOLLAND DOLTON		4	2020-2024
			Structure Information	ct Str Number	NHS	Rat	ing
			17,400 2 7,200 2	0160388 0160914	Y N	3	
I 94 BISHOP FORD EXPWY	AT US 6 (159TH ST) & AT 154TH ST	P.E. (PHASE II)	\$600,000	SOUTH HOLLAND DOLTON		2	2019
I 290 EISENHOWER EXPWY	AT ST CHARLES RD	BRIDGE NEW DECK	\$3,100,000	BERKELEY		1	2020-2024
			Structure Information				
			<u>AADT</u> Truck P 18,000 6	ct Str Number 0161136	NHS N	Rat	
I 290 EISENHOWER EXPWY	US 12/20/45 (MANNHEIM RD) TO RACINE AVE	P.E. (PHASE I)	\$1,905,000	HILLSIDE WESTCHESTER BELLWOOD BROADVIEW MAYWOOD FOREST PARK OAK PARK CHICAGO		1	2019
I 290 EISENHOWER EXPWY	AT DES PLAINES RIVER	PUMP STATION WATER MAIN	\$46,000,000	FOREST PARK		21	2020-2024

г

				MYP Years
Route/Street	Location	Improvements	Est. Cost City	Past Current
I 290 EISENHOWER EXPWY	AT DES PLAINES RIVER	CONSTRUCTION ENGINEERING	\$7,000,000 FOREST PARK	7 2020-2024
I 290	W OF KOSTNER AVE TO E OF CENTRAL PARK AVE	LONGITUDINAL JOINT REPAIR CRACK & JOINT SEALING	\$1,000,000 CHICAGO	1 2020-2024
	PRESERVATION PROJECT			
I 290 EISENHOWER EXPWY	AT INDEPENDENCE BLVD	BRIDGE SUPERSTRUCTURE	\$7,000,000 CHICAGO	2 2020-2024
			12,700 16 0162070	NHS Rating N 5 N 4
I 290 EISENHOWER EXPWY	AT INDEPENDENCE BLVD	P.E. (PHASE II)	\$700,000 CHICAGO	2 2020-2024
I 290 EISENHOWER EXPWY	AT INDEPENDENCE BLVD	CONSTRUCTION ENGINEERING	\$1,000,000 CHICAGO	2 2020-2024
I 290 EISENHOWER EXPWY	AT CENTRAL PARK AVE	BRIDGE SUPERSTRUCTURE	\$4,000,000 CHICAGO	2 2020-2024
				NHS Rating N 4
I 290 EISENHOWER EXPWY	AT CENTRAL PARK AVE	P.E. (PHASE II)	\$400,000 CHICAGO	2 2020-2024

			MYP Years
Location	Improvements	Est. Cost City	Past Current
AT CENTRAL PARK AVE	CONSTRUCTION ENGINEERING	\$600,000 CHICAGO	2 2020-2024
CENTRAL PARK AVE TO I-90/94 Miles = 3.60	ULTRA-THIN BND WR COURSE	\$3,000,000 CHICAGO	1 2020-2024
PRESERVATION PROJECT			
AT SACRAMENTO AVE	BRIDGE SUPERSTRUCTURE	\$3,500,000 CHICAGO	2 2020-2024
		Structure Information	
		<u>AADT Truck Pct Str Number</u> 11,300 10 0160754	NHS Rating N 4
AT SACRAMENTO AVE	P.E. (PHASE II)	\$350,000 CHICAGO	2 2020-2024
AT SACRAMENTO AVE	CONSTRUCTION ENGINEERING	\$500,000 CHICAGO	2 2020-2024
AT PAULINA AVE	BRIDGE SUPERSTRUCTURE	\$7,500,000 CHICAGO	2 2020-2024
		Structure Information AADT Truck Pct Str Number 3,450 11 0160098	NHS Rating N 4
AT PAULINA AVE	P.E. (PHASE II)	\$750,000 CHICAGO	2 2020-2024
AT PAULINA AVE	CONSTRUCTION ENGINEERING	\$1,000,000 CHICAGO	2 2020-2024
	AT CENTRAL PARK AVE CENTRAL PARK AVE TO I-90/94 Miles = 3.60 PRESERVATION PROJECT AT SACRAMENTO AVE AT SACRAMENTO AVE AT SACRAMENTO AVE AT PAULINA AVE AT PAULINA AVE	AT CENTRAL PARK AVE CONSTRUCTION ENGINEERING CENTRAL PARK AVE TO I-90/94 ULTRA-THIN BND WR COURSE Miles = 3.60 PRESERVATION PROJECT AT SACRAMENTO AVE BRIDGE SUPERSTRUCTURE AT SACRAMENTO AVE P.E. (PHASE II) AT SACRAMENTO AVE CONSTRUCTION ENGINEERING AT SACRAMENTO AVE CONSTRUCTION ENGINEERING AT SACRAMENTO AVE P.E. (PHASE II) AT PAULINA AVE BRIDGE SUPERSTRUCTURE	AT CENTRAL PARK AVE CONSTRUCTION ENGINEERING \$600,000 CHICAGO CENTRAL PARK AVE TO I-90/94 ULTRA-THIN BND WR COURSE \$3,000,000 CHICAGO PRESERVATION PROJECT AT SACRAMENTO AVE BRIDGE SUPERSTRUCTURE \$3,500,000 CHICAGO AT SACRAMENTO AVE BRIDGE SUPERSTRUCTURE \$3,500,000 CHICAGO AT SACRAMENTO AVE P.E. (PHASE II) \$350,000 CHICAGO AT PAULINA AVE BRIDGE SUPERSTRUCTURE \$7,500,000 CHICAGO AT PAULINA AVE P.E. (PHASE II) \$750,000 CHICAGO

					ſ	MYP Years
Route/Street	Location	Improvements	Est. Cost	City	Pa	ast Current
US 6 159TH ST	94TH AVE TO ILL 50 (CICERO AVE) Miles = 5.79	RESURFACING ADA IMPROVEMENTS	\$2,380,000	ORLAND PARK ORLAND HILLS TINLEY PARK OAK FOREST	3	2019
Roadway InformationMilesRoughness(5.79ACCEPTAB						
US 6 159TH ST	AT KEDZIE AVE, PULASKI RD / CRAWFORD AVE, CENTRAL AVE & CENTRAL PARK AVE	INTERSECTION RECONSTN CHANNELIZATION TRAF SIGNAL MODERNIZATION ADA IMPROVEMENTS	\$8,600,000	MARKHAM OAK FOREST	6	5 2019
US 6 ILL 83 TORRENCE AVE	AT 170TH ST	LEFT TURN LANES TRAF SIGNAL MODERNIZATION ADA IMPROVEMENTS	\$800,000	LANSING	1	2020-2024
US 6 ILL 83 TORRENCE AVE	AT 170TH ST	LAND ACQUISITION	\$50,000	LANSING	1	2020-2024
US 6 159TH ST	OVER I-294 (TRI-STATE TOLLWAY)	BRIDGE NEW DECK	\$2,463,000	MARKHAM	2	2019
	IDOT PARTICIPATION IN PROJECT.		Structure Information AADT Truck P 28,700 8		NHS Y	Rating 4
US 6 ILL 83 TORRENCE AVE	AT LITTLE CALUMET RIVER	CONSTRUCTION ENGINEERING	\$1,090,000	LANSING	7	2019

				MYP Years
Route/Street	Location	Improvements	Est. Cost City	Past Curren
US 12 US 45 LEE ST / MANNHEIM RD	US 12 (RAND RD) TO I-90 (JANE ADDAMS MEMORIAL TOLLWAY) Miles = 3.60	RESURFACING ADA IMPROVEMENTS RR FLAGGER	\$2,450,000 DES PLAINES	3 2020-202
Miles Roughness(II 3.60 NOT ACCEPTA				
US 12 US 20 US 45 LA GRANGE RD	OVER SANTA FE DR, S & S CANAL, IM CANAL & ICG RR	BRIDGE NEW DECK BRIDGE REPAIR LIGHTING	\$22,100,000 WILLOW SPRINGS	2 2020-202
LA GRANGE RD	ILLINOIS MAJOR BRIDGE PROGRAM PROJECT.			
			Structure Information AADT Truck Pct Str Number 40,250 13 0162467 40,250 13 0162468	NHS Rating Y 4 Y 4
US 12 US 20 US 45 LA GRANGE RD	OVER SANTA FE DR, S & S CANAL, IM CANAL & ICG RR Miles = 0.80	RECONSTRUCTION	\$2,000,000 HODGKINS WILLOW SPRINGS	1 2020-202
Miles Roughness(I 0.80 NOT ACCEPTA				
US 12 US 20 US 45	OVER SANTA FE DR, S & S CANAL, IM CANAL & ICG RR	P.E. (PHASE II)	\$1,000,000 WILLOW SPRINGS HODGKINS	2 2019
LA GRANGE RD	ILLINOIS MAJOR BRIDGE PROGRAM PROJECT.			

					MYP Years			
Route/Street	Location	Improvements	Est. Cost	City	Past Current			
US 12 US 20 US 45	OVER SANTA FE DR, S & S CANAL, IM CANAL & ICG RR	P.E. (PHASE II)	\$1,000,000	WILLOW SPRINGS HODGKINS	2 2020-2024			
LA GRANGE RD	ILLINOIS MAJOR BRIDGE PROGRAM PROJECT.							
US 12 US 20 US 45	OVER SANTA FE DR, S & S CANAL, IM CANAL & ICG RR	CONSTRUCTION ENGINEERING	\$3,000,000	WILLOW SPRINGS HODGKINS	2 2020-2024			
LA GRANGE RD	ILLINOIS MAJOR BRIDGE PROGRAM PROJECT.							
US 12 US 20 95TH ST	WESTERN AVE TO ASHLAND AVE & LAFAYETTE AVE TO STONY ISLAND AVE Miles = 3.06	RESURFACING ADA IMPROVEMENTS	\$3,213,000	CHICAGO	10 2020-2024			
Roadway InformationMilesRoughness1.00NOT ACCEPT2.06NOT ACCEPT	ABLE 0.15 31,000 12.3 Y							
US 12 US 20 US 41	EWING AVE TO 106TH ST Miles = 1.00	RESURFACING ADA IMPROVEMENTS	\$1,490,000	CHICAGO	3 2020-2024			
INDIANAPOLIS AVE								
Roadway InformationMilesRoughness1.00NOT ACCEPT								

									MY	P Years
Route/Street		Loca	ation			Improvements	Est. Cost	City	Past	Current
US 14 NORTHWEST HWY	MAIN ST / LA Miles = 2.14	KE COOK	RD TO ELA	RD		RESURFACING ADA IMPROVEMENTS	\$1,460,000	INVERNESS BARRINGTON	3	2020-2024
Roadway Information Miles Roughness(I 2.14 ACCEPTABL		AADT 20,700	Truck Pct 6.9	<u>NHS</u> Y						
US 14 NORTHWEST HWY	ELA RD TO F Miles = 4.42	HICKS RD				RESURFACING ADA IMPROVEMENTS	\$3,040,000	PALATINE INVERNESS	3	2020-2024
Roadway InformationMilesRoughness(I4.06ACCEPTABI0.36ACCEPTABI	E 0.10	AADT 27,122 25,267	Truck Pct 6.0 8.4	NHS Y N						
US 14 NORTHWEST HWY	W OF ARLIN GRACE AVE Miles = 7.74				AVE &	RESURFACING ADA IMPROVEMENTS STORM SEWER (NEW) RETAINING WALL	\$10,040,000	ARLINGTON HEIGHTS MOUNT PROSPECT DES PLAINES PARK RIDGE NILES	8	2019
Roadway Information										
Miles Roughness(I 0.90 NOT ACCEPTA		AADT 16,089	Truck Pct 2.7	<u>NHS</u> N						
0.19 ACCEPTABL		16,300	2.7	N						
4.47 NOT ACCEPTA	-	12,881	4.1	N						
1.56 NOT ACCEPTA		34,079	4.1 8.4	N						
0.62 ACCEPTABI		42,200	6.7	N						
US 14 NORTHWEST HWY	W OF ARLIN WISCONSIN 12/45 (DES F	CENTRAL	& UP RR 0.	7 MI NW OF	US	CONSTRUCTION ENGINEERING	\$500,000	ARLINGTON HEIGHTS MOUNT PROSPECT DES PLAINES	2	2020-2024
US 14 NORTHWEST HWY	W OF ARLIN WISCONSIN 12/45 (DES F	CENTRAL	& UP RR 0.	7 MI NW OF	US	CONSTRUCTION ENGINEERING	\$2,000,000	ARLINGTON HEIGHTS MOUNT PROSPECT DES PLAINES	3	2019

T

					MY	P Years
Route/Street	Location	Improvements	Est. Cost	City	Past	Current
US 14 NORTHWEST HWY	AT MT. PROSPECT RD	LEFT TURN LANES TRAF SIGNAL MODERNIZATION PEDESTRIAN SIGNALS ADA IMPROVEMENTS	\$1,500,000	DES PLAINES	5	2020-2024
US 14 NORTHWEST HWY	AT MT. PROSPECT RD	UTILITY ADJUSTMENT	\$200,000	DES PLAINES	3	2020-2024
US 14 NORTHWEST HWY	AT MT. PROSPECT RD	RR FLAGGER	\$300,000	DES PLAINES	4	2020-2024
US 14 NORTHWEST HWY	AT ILL 58 (GOLF RD)	BRIDGE DECK OVERLAY BRIDGE JOINT REPAIR	\$475,000	DES PLAINES	2	2020-2024
	PRESERVATION PROJECT					
US 14 NORTHWEST HWY	AT BROADWAY ST	UTILITY ADJUSTMENT	\$200,000	DES PLAINES	3	2020-2024
US 14 MINER ST	AT PEARSON ST	MISCELLANEOUS	\$200,000	DES PLAINES	1	2020-2024
US 14 DEMPSTER ST	OZARK ST TO ILL 43 (WAUKEGAN RD)	DRAINAGE	\$5,000,000	MORTON GROVE	3	2020-2024
US 14 DEMPSTER ST	OZARK ST TO ILL 43 (WAUKEGAN RD)	LAND ACQUISITION	\$250,000	MORTON GROVE	3	2020-2024

					MY	'P Years
Route/Street Locat	tion	Improvements	Est. Cost	City	Pas	t Current
US 14 ILL 43 (WAUKEGAN RD) CALDWELL AVE Miles = 2.48	TO MENDOTA AVE	RESURFACING ADA IMPROVEMENTS	\$1,800,000	MORTON GROVE NILES	3	2020-2024
Roadway InformationMilesRoughness(IRI)RuttingAADT1.87NOT ACCEPTABLE0.1517,7590.61NOT ACCEPTABLE0.1917,600	Truck Pct NHS 7.6 Y 3.2 Y					
US 20 AT ILL 59 (SUTTON RD) LAKE ST		CONSTRUCTION ENGINEERING	\$800,000	BARTLETT	4	2019
ILLINOIS JOBS NOW! PF	ROJECT					
US 20 ILL 64 (NORTH AVE) TO LAKE ST Miles = 4.63	ILL 171 (FIRST AVE)	RESURFACING ADA IMPROVEMENTS	\$2,212,000	MELROSE PARK MAYWOOD NORTHLAKE	3	2020-2024
Roadway InformationMilesRoughness(IRI)RuttingAADT1.99NOT ACCEPTABLE0.1722,6002.64NOT ACCEPTABLE0.1616,457	Truck Pct NHS 16.3 Y 7.5 N					
US 30 ILL 43 (HARLEM AVE) TO LINCOLN HWY Miles = 2.99	D ILL 50 (CICERO AVE)	RESURFACING ADA IMPROVEMENTS	\$3,050,000	MATTESON	3	2020-2024
Roadway InformationMilesRoughness(IRI)RuttingAADT2.99ACCEPTABLE0.1521,808	Truck Pct NHS 6.1 Y					
US 30 AT ILL 50 (CICERO AVE) LINCOLN HWY		TRAF SIGNAL MODERNIZATION CHANNELIZATION	\$6,000,000	MATTESON	3	2020-2024
US 30 AT ILL 50 (CICERO AVE) LINCOLN HWY		P.E. (PHASE II)	\$300,000	MATTESON	3	2019

					M	P Years
Route/Street	Location	Improvements	Est. Cost	City	Pas	t Current
US 30 LINCOLN HWY	AT ILL 50 (CICERO AVE)	P.E. (PHASE II)	\$300,000	MATTESON	2	2020-2024
US 30 LINCOLN HWY	AT ILL 50 (CICERO AVE)	LAND ACQUISITION	\$310,000	MATTESON	3	2020-2024
US 30 14TH ST	AT THORN CREEK 0.2 MI W OF ILL 1	BRIDGE DECK OVERLAY BRIDGE JOINT REPAIR	\$430,000	CHICAGO HEIGHTS	2	2019
	PRESERVATION PROJECT					
US 30 LINCOLN HWY	EAST END AVE TO COTTAGE GROVE AVE Miles = 1.85	RESURFACING ADA IMPROVEMENTS	\$1,515,000	CHICAGO HEIGHTS FORD HEIGHTS	3	2020-2024
Roadway Information Miles Roughness(1.85 NOT ACCEPT/						
US 30 LINCOLN HWY	COTTAGE GROVE AVE TO INDIANA STATE LINE Miles = 4.31	RESURFACING ADA IMPROVEMENTS	\$4,225,000	SAUK VILLAGE FORD HEIGHTS LYNWOOD	3	2020-2024
Roadway Information Miles Roughness(4.31 NOT ACCEPT						
US 34 OGDEN AVE	E OF I-294 (TRI-STATE TOLLWAY) TO EDGEWOOD AVE Miles = 1.50	RESURFACING ADA IMPROVEMENTS	\$1,185,000	WESTERN SPRINGS LA GRANGE PARK LA GRANGE	3	2020-2024
Roadway Information Miles Roughness(1.50 NOT ACCEPT/						
US 34 OGDEN AVE	AT WOLF RD	TRAF SIGNAL MODERNIZATION PAVEMENT MARKING ADA IMPROVEMENTS	\$600,000	WESTERN SPRINGS	1	2020-2024

T

					MY	P Years
Route/Street	Location	Improvements	Est. Cost	City	Past	Current
US 34 OGDEN AVE	AT IHB RR PRESERVATION PROJECT	BRIDGE DECK OVERLAY BRIDGE JOINT REPAIR BRIDGE REPAIR RR FLAGGER	\$2,750,000	LA GRANGE	2	2019
US 41 SKOKIE RD Roadway Information	I-94 (EDENS EXPWY) TO S OF OLD GLENVIEW RD Miles = 2.26	RESURFACING ADA IMPROVEMENTS RAMP REPAIR	\$1,500,000	WILMETTE	3	2020-2024
Miles Roughness 1.52 NOT ACCEPT						
US 41 SKOKIE BLVD	0.1 MI N OF CNW RR	STORM SEWER REPAIR	\$150,000	SKOKIE	3	2020-2024
US 41 EWING AVE	HARBOR AVE TO AVE L Miles = 0.54	RESURFACING ADA IMPROVEMENTS	\$375,000	CHICAGO	3	2020-2024
Miles Roughness 0.54 NOT ACCEPT						
US 45 ILL 21 DES PLAINES RIVER RD	LAKE COOK RD TO US 12 (RAND RD) Miles = 7.70	RESURFACING ADA IMPROVEMENTS	\$5,260,000	DES PLAINES PROSPECT HEIGHTS MOUNT PROSPECT WHEELING	3	2020-2024
Miles Roughness 7.70 NOT ACCEPT						

					MY	P Years
Route/Street	Location	Improvements	Est. Cost	City	Past	Current
US 45 US 20 US 12 LA GRANGE RD	63RD ST TO CREEK RD	TRAF SIGNAL MODERNIZATION GUARDRAIL END-SECT REPL SIGN MAINTENANCE	\$890,000	HODGKINS COUNTRYSIDE WILLOW SPRINGS PALOS PARK	1	2020-2024
US 45 96TH AVE	N OF ILL 83 (CAL SAG RD) TO W CREEK RD Miles = 2.70	RESURFACING ADA IMPROVEMENTS RAMP REPAIR	\$3,100,000	PALOS PARK	3	2019
Miles Roughness(2.12 NOT ACCEPT/						
US 45 96TH AVE	AT CAL SAG CHANNEL	BRIDGE PAINTING	\$3,000,000		2	2020-2024
	PRESERVATION PROJECT					
US 45 96TH AVE	AT CAL SAG CHANNEL	BRIDGE REPAIR	\$500,000		2	2019
US 45 LA GRANGE RD	131ST ST TO 179TH ST	LAND ACQ FINAL JUDGMENT	\$3,000,000	PALOS PARK ORLAND PARK ORLAND HILLS TINLEY PARK	1	2019
ILL 1 HALSTED ST	VINCENNES AVE TO 99TH ST Miles = 1.61	RESURFACING ADA IMPROVEMENTS	\$1,690,000	CHICAGO	3	2020-2024
Roadway Information Miles Roughness(1.61 ACCEPTAB	IRI) Rutting AADT Truck Pct NHS LE 0.11 19,994 9.3 N					

		COOR COUNTY					
						MYP	Years
Route/Street	Location	Improvements	Est. Cost	City	P	Past	Current
ILL 1 HALSTED ST	N OF 99TH ST TO 123RD ST Miles = 3.04	RESURFACING ADA IMPROVEMENTS	\$3,195,000	CHICAGO		3 2	2020-2024
Roadway Information Miles Roughnessi 3.04 NOT ACCEPT							
ILL 1 HALSTED ST	N OF 130TH ST TO 159TH ST Miles = 3.96	RESURFACING ADA IMPROVEMENTS	\$3,129,000	RIVERDALE HARVEY		2 2	2020-2024
Roadway Information Miles Roughnessi 3.96 NOT ACCEPT	(IRI) Rutting AADT Truck Pct NHS TABLE 0.15 15,140 6.1 N						
ILL 1 HALSTED ST	OVER IHB RR & OVER CSX RR	BRIDGE SUBSTRUCTURE BRIDGE DECK OVERLAY BRIDGE JOINT REPAIR	\$4,135,000	RIVERDALE		3	2019
			AADT Truck F 16,100 5 16,100 5		NHS N N	Ratin 3 3	<u>ng</u>
ILL 1 HALSTED ST	OVER IHB RR & OVER CSX RR	CONSTRUCTION ENGINEERING	\$414,000	RIVERDALE		1	2019
ILL 1 HALSTED ST	OVER IHB RR & OVER CSX RR	RR FLAGGER	\$65,000	RIVERDALE		2	2019
ILL 1 HALSTED ST	AT ILL 83 (147TH ST)	TRAF SIGNAL MODERNIZATION ADA IMPROVEMENTS	\$550,000	HARVEY		12	2020-2024
ILL 1 HALSTED ST	AT ILL 83 (147TH ST)	LAND ACQUISITION	\$250,000	HARVEY		1 2	2020-2024

					MY	P Years		
Route/Street	Location	Improvements	Est. Cost	City	Past	Current		
	US 6 (159TH ST) TO RIDGE RD Miles = 2.62	RESURFACING ADA IMPROVEMENTS	\$2,230,000	HOMEWOOD EAST HAZEL CREST HARVEY	3	2020-2024		
Miles Roughness(IRI) 2.62 NOT ACCEPTABL								
ILL 1 (HALSTED ST	CAL UNION DITCH (161ST ST)	BRIDGE DECK OVERLAY	\$130,000	HARVEY	2	2020-2024		
	PRESERVATION PROJECT							
	151ST ST TO SOUTHWEST HWY Miles = 2.90	RESURFACING ADA IMPROVEMENTS	\$1,500,000	ORLAND PARK	3	2019		
Roadway InformationMilesRoughness(IRI)2.90ACCEPTABLE	Rutting AADT Truck Pct NHS 0.18 15,791 2.7 N							
	131ST ST TO 135TH ST Miles = 0.51	RECONSTRUCTION DRAINAGE DITCH CLEANING TRAF SIGNAL MODERNIZATION CULVERT REMOVAL CULVERT REPLACEMENT CULVERT (NEW)	\$7,700,000	PALOS PARK	3	2020-2024		
Miles Roughness(IRI) 0.51 GOOD	Rutting AADT Truck Pct NHS 0.08 14,300 1.5 N		Structure InformationAADTTruck8,4006	Pct Str Number NH		<u>ting</u> OTH		
ILL 7 · · · · · · · · · · · · · · · · · ·	131ST ST TO 135TH ST	LAND ACQUISITION	\$1,600,000	PALOS PARK	2	2019		

					MY	P Years
Route/Street	Location	Improvements	Est. Cost	City	Past	Current
ILL 7 SOUTHWEST HWY	AT ILL 43 (HARLEM AVE)	TRAF SIGNAL MODERNIZATION LEFT TURN LANES ADA IMPROVEMENTS	\$950,000	WORTH	1	2020-2024
ILL 7 SOUTHWEST HWY	ILL 43 (HARLEM AVE) TO 143RD ST Miles = 5.97	RESURFACING ADA IMPROVEMENTS	\$4,717,000	WORTH PALOS HILLS PALOS PARK ORLAND PARK	2	2020-2024
Roadway Information Miles Roughness(5.97 ACCEPTAB						
ILL 19 IRVING PARK RD	ILL 25 (LIBERTY ST) TO ILL 59 (SUTTON RD) Miles = 3.65	RESURFACING ADA IMPROVEMENTS	\$1,400,000	ELGIN STREAMWOOD	3	2020-2024
Roadway Information Miles Roughness(3.43 ACCEPTAB 0.22 NOT ACCEPTA	BLE 0.16 23,982 8.5 N					
ILL 19 IRVING PARK RD	AT BARRINGTON RD	INTERSECTION IMPROVEMENT TRAF SIGNAL MODERNIZATION	\$2,070,000	HANOVER PARK	1	2020-2024
ILL 19 IRVING PARK RD	AT BARRINGTON RD	LAND ACQUISITION	\$690,000	HANOVER PARK	1	2019
ILL 19 IRVING PARK RD	AT WISE RD	INTERSECTION IMPROVEMENT TRAF SIGNAL MODERNIZATION	\$1,410,000	SCHAUMBURG	1	2020-2024
ILL 19 IRVING PARK RD	AT WISE RD	LAND ACQUISITION	\$300,000	SCHAUMBURG	1	2019

Improvements RESURFACING ADA IMPROVEMENTS	Est. Cost	City		P Years
RESURFACING		City	Past	Current
	<u>.</u>			Current
	\$1,400,000	SCHAUMBURG	2	2020-2024
INTERSECTION RECONSTN	\$2,460,000	SCHILLER PARK	6	2020-2024
RESURFACING ADA IMPROVEMENTS	\$3,760,000	CHICAGO	3	2020-2024
INTERSECTION IMPROVEMENT RECONSTRUCTION TRAF SIGNAL MODERNIZATION SIGNAL TIMING/PROGRESSION ADDITIONAL LANES	\$7,250,000	GLENVIEW	21	2020-2024
P.E. (ROW)	\$225,000	GLENVIEW	16	2019
LAND ACQUISITION	\$4,000,000	GLENVIEW	16	2020-2024
CONSTRUCTION ENGINEERING	\$750,000	GLENVIEW	8	2020-2024
	RESURFACING ADA IMPROVEMENTS INTERSECTION IMPROVEMENT RECONSTRUCTION TRAF SIGNAL MODERNIZATION SIGNAL TIMING/PROGRESSION ADDITIONAL LANES P.E. (ROW) LAND ACQUISITION	RESURFACING ADA IMPROVEMENTS\$3,760,000INTERSECTION IMPROVEMENT RECONSTRUCTION TRAF SIGNAL MODERNIZATION SIGNAL TIMING/PROGRESSION ADDITIONAL LANES\$7,250,000P.E. (ROW)\$225,000LAND ACQUISITION\$4,000,000	RESURFACING ADA IMPROVEMENTS\$3,760,000CHICAGOINTERSECTION IMPROVEMENT RECONSTRUCTION TRAF SIGNAL MODERNIZATION SIGNAL TIMING/PROGRESSION ADDITIONAL LANES\$7,250,000GLENVIEWP.E. (ROW)\$225,000GLENVIEWLAND ACQUISITION\$4,000,000GLENVIEW	RESURFACING ADA IMPROVEMENTS\$3,760,000CHICAGO3INTERSECTION IMPROVEMENT RECONSTRUCTION TRAF SIGNAL MODERNIZATION SIGNAL TIMING/PROGRESSION ADDITIONAL LANES\$7,250,000GLENVIEW21P.E. (ROW)\$225,000GLENVIEW16LAND ACQUISITION\$4,000,000GLENVIEW16

				MYP Years
Route/Street Location	Improvements	Est. Cost	City	Past Current
ILL 21N OF SANDERS RD TO N OF GREGORY DRMILWAUKEE AVEMiles = 0.15	RESURFACING ADA IMPROVEMENTS	\$6,300,000 G	LENVIEW	2 2020-2024
Roadway InformationMilesRoughness(IRI)RuttingAADTTruck PctNHS0.15NOT ACCEPTABLE0.4031,6336.4Y				
ILL 43LAKE COOK RD TO I-94 (EB)WAUKEGAN RDMiles = 0.63	RESURFACING ADA IMPROVEMENTS		EERFIELD ORTHBROOK	3 2020-2024
Roadway InformationMilesRoughness(IRI)RuttingAADTTruck PctNHS0.63ACCEPTABLE0.1325,8002.7Y				
ILL 43 I-94 (EB) TO WILLOW RD WAUKEGAN RD Miles = 3.17	RESURFACING ADA IMPROVEMENTS RR FLAGGER		ORTHBROOK ORTHFIELD	3 2020-2024
Roadway InformationMilesRoughness(IRI)RuttingAADTTruck PctNHS3.17ACCEPTABLE0.1221,5792.6Y				
ILL 43 W FORK N BRANCH CHICAGO RIVER WAUKEGAN RD	BRIDGE NEW DECK	\$610,000 G	LENVIEW	3 2020-2024
		Structure InformationADTTruck Pct23,3002	Str Number 0160307	<u>NHS Rating</u> Y 5
ILL 43 MAIN ST TO OAKTON ST & HARLEM AVE TO US 14 WAUKEGAN RD (CALDWELL AVE) Miles = 1.15	RESURFACING ADA IMPROVEMENTS	\$990,000 NI	ILES	3 2020-2024
Roadway InformationMilesRoughness(IRI)RuttingAADTTruck PctNHS0.71NOT ACCEPTABLE0.149,9244.1Y0.44NOT ACCEPTABLE0.1625,0507.5N				

	COCKCOUNT					
					Ν	IYP Years
Route/Street	Location	Improvements	Est. Cost	City	Pa	st Current
ILL 43 HARLEM AVE	S OF CULLUM AVE TO N OF BERKELEY RD Miles = 7.92	RESURFACING ADA IMPROVEMENTS	\$7,205,000	NORRIDGE CHICAGO OAK PARK RIVER FOREST FOREST PARK BERWYN NORTH RIVERSIDE	2	2020-2024
Roadway Information Miles Roughness 7.92 NOT ACCEP						
ILL 43 HARLEM AVE	AT CERMAK RD / 22ND ST	TRAF SIGNAL MODERNIZATION LEFT TURN LANES ADA IMPROVEMENTS	\$2,350,000	BERWYN	5	2019
ILL 43 HARLEM AVE	47TH ST TO SANITARY & SHIP CANAL	STORM SEWER (NEW)	\$1,400,000	LYONS FOREST VIEW	3	2020-2024
ILL 43 HARLEM AVE	47TH ST TO SANITARY & SHIP CANAL	LAND ACQUISITION	\$200,000	LYONS FOREST VIEW	3	2020-2024
ILL 43 HARLEM AVE (NORTHBOUND)	OVER MWRDGC RR 0.2 MI N OF I-55 (STEVENSON EXPWY)	BRIDGE REPLACEMENT ADA IMPROVEMENTS RR FLAGGER	\$4,865,000	FOREST VIEW	11	2019
			Structure Informati AADT Truck 19,900 12	Pct Str Number 2 0160314	Y	Rating 3
			19,900 12	2 0160314	Y	3

		COOR COUNTY					
						MY	P Years
Route/Street	Location	Improvements	Est. Cost	City		Past	Current
ILL 43 HARLEM AVE	AT SANITARY & SHIP CANAL	BRIDGE REHABILITATION	\$12,909,000	FOREST VIEW		3	2020-2024
			Structure Information AADT Truck P	ct Str Number	NHS		ting
			19,9001219,90012	0160315 0160991	Y Y		4 3
ILL 43 HARLEM AVE	AT SANITARY & SHIP CANAL, AT I-55 (STEVENSON EXPWY) & 47TH ST TO SANITARY & SHIP CANAL	P.E. (PHASE I)	\$600,000	FOREST VIEW LYONS		1	2019
ILL 43 HARLEM AVE	AT SANITARY & SHIP CANAL	P.E. (PHASE II)	\$650,000	FOREST VIEW		3	2019
ILL 43 HARLEM AVE	AT SANITARY & SHIP CANAL	P.E. (PHASE II)	\$650,000	FOREST VIEW		3	2020-2024
ILL 43 HARLEM AVE	AT SANITARY & SHIP CANAL	CONSTRUCTION ENGINEERING	\$1,000,000	FOREST VIEW		3	2020-2024
ILL 43 HARLEM AVE	AT ARCHER AVE Miles = 0.01	TRAF SIGNAL MODERNIZATION LEFT TURN LANES RESURFACING MISCELLANEOUS ADA IMPROVEMENTS	\$1,350,000	CHICAGO		5	2020-2024
ILL 43 HARLEM AVE	63RD ST TO 65TH ST	P.E. (PHASE I)	\$570,000	BEDFORD PARK CHICAGO		1	2019
ILL 43 HARLEM AVE	78TH ST TO 90TH ST Miles = 1.52	TRAF SIGNAL MODERNIZATION ADA IMPROVEMENTS CORRIDOR IMPROVEMENT	\$3,000,000	BRIDGEVIEW		1	2020-2024

						MYF	P Years
Route/Street	Location	Improvements	Est. Cost	City	l	Past	Current
ILL 43 HARLEM AVE	78TH ST TO 90TH ST	LAND ACQUISITION	\$650,000	BRIDGEVIEW		1 :	2020-2024
ILL 43 HARLEM AVE	78TH ST TO US 6 (159TH ST) Miles = 10.21	RESURFACING ADA IMPROVEMENTS	\$6,500,000	BRIDGEVIEW CHICAGO RIDGE WORTH PALOS HEIGHTS ORLAND PARK		2 2	2020-2024
Roadway InformationMilesRoughnes10.21ACCEPTA	s(IRI) Rutting AADT Truck Pct NHS						
ILL 43 HARLEM AVE	OVER US 12/20 (95TH ST) 0.6 MI N OF I-294 (TRI-STATE TOLLWAY)	BRIDGE REHABILITATION BRIDGE WIDENING INTERCHANGE RECONSTRUCTN PUMP STATION LIGHTING BRIDGE DECK OVERLAY BRIDGE JOINT REPAIR	\$32,660,000	BRIDGEVIEW		20 2	2020-2024
			Structure Information	n			
			AADT Truck P		NHS	Rati	_
			43,800 14	0160320	Y	3	
			41,800 10 2,500 N/A	0160321 0161010	Y Y	6 5	
ILL 43 HARLEM AVE	OVER US 12/20 (95TH ST) 0.6 MI N OF I-294 (TRI-STATE TOLLWAY)	LAND ACQUISITION	\$10,000	BRIDGEVIEW		4	2020-2024
ILL 43 HARLEM AVE	OVER US 12/20 (95TH ST) 0.6 MI N OF I-294 (TRI-STATE TOLLWAY)	UTILITY ADJUSTMENT	\$500,000	BRIDGEVIEW		7	2020-2024
ILL 43 HARLEM AVE	OVER US 12/20 (95TH ST) 0.6 MI N OF I-294 (TRI-STATE TOLLWAY)	CONSTRUCTION ENGINEERING	\$4,250,000	BRIDGEVIEW		6	2020-2024

					MYP Years
Route/Street	Location	Improvements	Est. Cost	City	Past Current
ILL 43 HARLEM AVE	OVER US 12/20 (95TH ST) 0.6 MI N OF I-294 (TRI-STATE TOLLWAY)	RR FLAGGER RAILROAD ENGINEERING	\$500,000	BRIDGEVIEW	7 2020-2024
ILL 43 HARLEM AVE	AT CAL SAG CHANNEL	BRIDGE REPAIR	\$1,000,000	WORTH	2 2019
ILL 43	AT CAL SAG CHANNEL	BRIDGE PAINTING	\$1,500,000	WORTH	1 2020-2024
	PRESERVATION PROJECT				
ILL 43 HARLEM AVE	US 6 (159TH ST) TO US 30 (LINCOLN HWY) Miles = 6.68	RESURFACING ADA IMPROVEMENTS	\$6,804,000	TINLEY PARK MATTESON ORLAND PARK	3 2020-2024
Roadway Information Miles Roughness(IF 6.68 ACCEPTABL					
ILL 50 CICERO AVE	S OF 55TH ST TO 61ST ST Miles = 0.65	RESURFACING ADA IMPROVEMENTS	\$970,000	CHICAGO	2 2020-2024
Roadway Information Miles Roughness(IF 0.65 NOT ACCEPTA					
ILL 50 CICERO AVE	AT BRC RR	BRIDGE DECK OVERLAY BRIDGE JOINT REPAIR	\$3,530,000	CHICAGO	2 2020-2024
	PRESERVATION PROJECT				
ILL 50 CICERO AVE	AT BRC RR	P.E. (PHASE II)	\$1,000,000	CHICAGO	1 2019
	PRESERVATION PROJECT				

T

					M	YP Years
Route/Street	Location	Improvements	Est. Cost	City	Pas	st Current
ILL 50 ILL 83 CICERO AVE	AT MIDLOTHIAN TURNPIKE, AT 135TH ST & AT CAL SAG RD	INTERSECTION IMPROVEMENT TRAF SIGNAL MODERNIZATION RIGHT TURN LANE ADA IMPROVEMENTS	\$2,500,000	CRESTWOOD	6	2020-2024
ILL 50 ILL 83 CICERO AVE	AT MIDLOTHIAN TURNPIKE, AT 135TH ST & AT CAL SAG RD	LAND ACQUISITION	\$400,000	CRESTWOOD	4	2019
ILL 50 CICERO AVE	AT STEGER RD	TURNING LANES TRAF SIGNAL INSTALLATION LIGHTING	\$842,000	RICHTON PARK	5	2020-2024
ILL 53	LAKE-COOK RD TO ILL 68 (DUNDEE RD)	NOISE BARRIERS	\$5,200,000	ARLINGTON HEIGHTS	2	2020-2024
ILL 53	S OF US 12 (RAND RD) TO ILL 62 (ALGONQUIN RD)	BRIDGE REHABILITATION	\$35,720,000	ARLINGTON HEIGHTS	3	2020-2024
			Structure Informat AADT Truck 48,650 5 62,950 4 114,700 4 73,250 3 73,250 3	x Pct Str Number NH 5 0160371 Y 4 0160970 Y 4 0160372 Y 3 0160375 Y	<u>s r</u>	<u>ating</u> 5 5 5 5 5
ILL 53	S OF US 12 (RAND RD) TO ILL 62 (ALGONQUIN RD)	P.E. (PHASE I)	\$1,000,000	ARLINGTON HEIGHTS	2	2019
ILL 53	S OF US 12 (RAND RD) TO ILL 62 (ALGONQUIN RD)	P.E. (PHASE I)	\$1,000,000	ARLINGTON HEIGHTS	1	2020-2024

	COUNTY				
Route/Street	Location	Improvements	Est. Cost	City	MYP Years Past Current
ILL 53	S OF US 12 (RAND RD) TO ILL 62 (ALGONQUIN RD)	P.E. (PHASE II)	\$3,572,000	ARLINGTON HEIGHTS	3 2020-2024
ILL 53	S OF US 12 (RAND RD) TO ILL 62 (ALGONQUIN RD)	CONSTRUCTION ENGINEERING	\$4,650,000	ARLINGTON HEIGHTS	3 2020-2024
ILL 53 ROHLWING RD	BIESTERFIELD RD TO DUPAGE CO LINE Miles = 0.75	RESURFACING	\$550,000	ELK GROVE VILLAGE	2 2020-2024
Miles Roughness(If 0.75 NOT ACCEPTA					
ILL 53 BIESTERFIELD RD	ROHLWING RD TO E OF I-290 Miles = 0.37	RESURFACING ADA IMPROVEMENTS	\$300,000	ELK GROVE VILLAGE	3 2020-2024
Miles Roughness(II 0.37 NOT ACCEPTA					
ILL 58 SUMMIT ST	KANE CO LINE TO ILL 59 (SUTTON RD) Miles = 3.43	RESURFACING ADA IMPROVEMENTS	\$2,500,000	ELGIN HOFFMAN ESTATES	2 2020-2024
Miles Roughness(II 3.43 ACCEPTABL					
ILL 58 SUMMIT ST	AT SHADY OAKS DR	INTERSECTION RECONSTN TRAF SIGNAL INSTALLATION	\$2,000,000	ELGIN	2 2020-2024
ILL 58 GOLF RD	POPLAR CREEK TRIB	CULVERT REPAIR	\$200,000		2 2020-2024

					MY	P Years
Route/Street	Location	Improvements	Est. Cost	City	Past	Current
ILL 58 GOLF RD	ILL 59 (SUTTON RD) TO WINDSONG DR Miles = 3.21	RESURFACING ADA IMPROVEMENTS	\$2,300,000	HOFFMAN ESTATES SCHAUMBURG	2	2020-2024
Roadway Information Miles Roughness(I 3.21 ACCEPTABL						
ILL 58 GOLF RD	BASSWOOD ST TO I-290 / ILL 53 Miles = 1.92	RESURFACING ADA IMPROVEMENTS	\$3,300,000	SCHAUMBURG ROLLING MEADOWS	2	2020-2024
Roadway Information Miles Roughness(I) 1.92 ACCEPTABLE						
ILL 58 GOLF RD	W OF MEIJER DR TO ILL 62 (ALGONQUIN RD) & ILL 62 (ALGONQUIN RD) TO BROADWAY ST Miles = 4.70	RESURFACING ADA IMPROVEMENTS	\$4,418,000	MOUNT PROSPECT DES PLAINES ARLINGTON HEIGHTS ROLLING MEADOWS	6	2019
Roadway Information Miles Roughness(I 0.18 ACCEPTABI 4.52 NOT ACCEPTA	LE 0.13 31,700 2.0 Y					
ILL 58 GOLF RD	CUMBERLAND CIRCLE TO I-294 (TRI-STATE TOLLWAY) Miles = 2.25	RESURFACING ADA IMPROVEMENTS	\$2,500,000	DES PLAINES	2	2020-2024
Roadway Information Miles Roughness(I 2.25 NOT ACCEPTA						
ILL 58 GOLF RD	COLLEGE DR TO E RIVER RD	DRAINAGE	\$1,400,000	DES PLAINES	10	2020-2024
ILL 58 GOLF RD	COLLEGE DR TO E RIVER RD	LAND ACQUISITION	\$200,000	DES PLAINES	3	2019

		COURCOUNT				
					MY	P Years
Route/Street	Location	Improvements	Est. Cost	City	Past	Current
ILL 58 GOLF RD	PARKVIEW RD TO ILL 43 (WAUKEGAN RD) Miles = 0.52	RESURFACING ADA IMPROVEMENTS	\$700,000	MORTON GROVE	2	2020-2024
Roadway Information Miles Roughness 0.52 NOT ACCEPT						
ILL 58 DEMPSTER ST	ILL 43 (WAUKEGAN RD) TO US 41 (SKOKIE BLVD) Miles = 2.67	RESURFACING ADA IMPROVEMENTS	\$2,480,000	MORTON GROVE SKOKIE	3	2019
Roadway Information Miles Roughness 2.67 NOT ACCEPT	(IRI) Rutting AADT Truck Pct NHS TABLE 0.20 35,590 3.3 Y					
ILL 58 DEMPSTER ST	AT NILES CENTER RD & US 41 (SKOKIE BLVD)	INTERSECTION IMPROVEMENT CURB AND GUTTER DRAINAGE LIGHTING RIGHT TURN LANE LEFT TURN LANES TRAF SIGNAL MODERNIZATION ADA IMPROVEMENTS	\$3,800,000	SKOKIE	19	2020-2024
ILL 59 SUTTON RD	AT I-90 (JANE ADAMS TOLLWAY) PRESERVATION PROJECT	BRIDGE DECK OVERLAY BRIDGE JOINT REPAIR	\$2,100,000	HOFFMAN ESTATES	2	2020-2024
ILL 59 SUTTON RD	AT W BARTLETT RD	CHANNELIZATION TRAF SIGNAL MODERNIZATION ADA IMPROVEMENTS	\$2,600,000	BARTLETT	2	2020-2024
ILL 59 SUTTON RD	AT W BARTLETT RD	LAND ACQUISITION	\$570,000	BARTLETT	3	2019

					M	P Years
Route/Street	Location	Improvements	Est. Cost	City		t Current
ILL 62 ILL 68 ALGONQUIN RD	ILL 25 (KENNEDY DR) TO WESTLAKE DR Miles = 5.46	RESURFACING	\$1,800,000	BARRINGTON HILLS	3	2020-2024
Roadway InformationMilesRoughness(IF4.01NOT ACCEPTA1.45ACCEPTABL	BLE 0.18 26,914 7.2 Y					
ILL 62 Algonquin RD	ILL 25 (KENNEDY DR) TO ILL 68 (DUNDEE RD)	P.E. (PHASE I)	\$2,000,000	BARRINGTON HILLS	3	2019
ILL 62 ALGONQUIN RD	ILL 25 (KENNEDY DR) TO ILL 68 (DUNDEE RD)	P.E. (PHASE I)	\$2,000,000	BARRINGTON HILLS	3	2020-2024
ILL 62 ALGONQUIN RD	ILL 58 (GOLF RD) TO ILL 83 (ELMHURST RD) Miles = 3.18	RESURFACING ADA IMPROVEMENTS	\$2,825,000	ARLINGTON HEIGHTS ROLLING MEADOWS MOUNT PROSPECT	3	2019
Roadway Information Miles Roughness(IF 3.18 ACCEPTABL						
ILL 62 ALGONQUIN RD	AT SPRING CREEK 1.4 MI W OF ILL 59	BRIDGE REPLACEMENT	\$5,630,000	BARRINGTON HILLS	2	2020-2024
			Structure InformatioAADTTruck F27,0007			a <u>ting</u> 5

		COOR COUNTY				
					MYF	P Years
Route/Street	Location	Improvements	Est. Cost	City	Past	Current
ILL 64 NORTH AVE	I-294 (TRI-STATE TOLLWAY) TO ILL 43 (HARLEM AVE) Miles = 5.88	RESURFACING ADA IMPROVEMENTS	\$4,646,000	NORTHLAKE MELROSE PARK RIVER GROVE ELMWOOD PARK RIVER FOREST	2	2020-2024
Roadway Information Miles Roughness(IF 5.88 ACCEPTABL	RI) Rutting AADT Truck Pct NHS E 0.21 45,887 9.6 Y					
ILL 64 NORTH AVE	AT IHB RR W OF 25TH AVE	STORM SEWER (NEW) STORM SEWER REPAIR	\$710,000	MELROSE PARK	7	2020-2024
ILL 64 NORTH AVE	AT IHB RR W OF 25TH AVE	LAND ACQUISITION	\$100,000	MELROSE PARK	1	2020-2024
ILL 64 NORTH AVE	AT IHB RR W OF 25TH AVE	UTILITY ADJUSTMENT	\$20,000	MELROSE PARK	7	2020-2024
ILL 64 NORTH AVE	AT IHB RR W OF 25TH AVE	STORM SEWER (NEW)	\$2,000,000	MELROSE PARK	3 2	2020-2024
	IDOT PARTICIPATION IN PROJECT.					
ILL 64 NORTH AVE	AT IHB RR W OF 25TH AVE	LAND ACQUISITION	\$500,000	MELROSE PARK	3 2	2020-2024
	IDOT PARTICIPATION IN PROJECT.					
ILL 64 NORTH AVE	ILL 50 (CICERO AVE) TO DAMEN AVE Miles = 3.56	RESURFACING ADA IMPROVEMENTS	\$4,610,000	CHICAGO	3 2	2020-2024
Roadway Information Miles Roughness(IF 3.56 NOT ACCEPTA	RI) Rutting AADT Truck Pct NHS BLE 0.19 24,451 10.9 Y					

					M١	P Years
Route/Street	Location	Improvements	Est. Cost	City	Pas	t Current
ILL 64 EUGENIE ST	AT CLARK ST	INTERSECTION IMPROVEMENT TRAF SIGNAL MODERNIZATION	\$280,000	CHICAGO	10	2019
ILL 68 DUNDEE RD	AT S GROVE AVE	INTERSECTION RECONSTN ADA IMPROVEMENTS	\$2,710,000	BARRINGTON	18	2019
ILL 68 DUNDEE RD	E BRANCH SALT CREEK 0.6 MI E OF QUENTIN RD	CULVERT REPLACEMENT DRAINAGE	\$780,000	PALATINE	3	2020-2024
ILL 68 ILL 53 DUNDEE RD	US 12 (RAND RD) TO KENNEDY DR Miles = 0.60	INTERSECTION IMPROVEMENT NEW MEDIAN SIDEWALKS DRAINAGE RESURFACING	\$3,975,000	PALATINE	10	2020-2024
Roadway Information Miles Roughness 0.60 NOT ACCEPT						
ILL 68 ILL 53 DUNDEE RD	US 12 (RAND RD) TO KENNEDY DR Miles = 0.60	RESURFACING	\$2,121,000	PALATINE	1	2020-2024
Roadway Information Miles Roughnessi 0.60 NOT ACCEPT						
ILL 68 DUNDEE RD	E OF KENNICOTT AVE TO FIRST ST Miles = 4.26	RESURFACING ADA IMPROVEMENTS RR FLAGGER	\$3,385,000	ARLINGTON HEIGHTS BUFFALO GROVE WHEELING	3	2019
Roadway Information Miles Roughness 4.26 NOT ACCEPT						

					MY	P Years
Route/Street	Location	Improvements	Est. Cost	City	Past	t Current
ILL 72 HIGGINS RD	ILL 25 (DUNDEE AVE) TO ALMOND LN Miles = 10.60	RESURFACING ADA IMPROVEMENTS	\$8,109,000	HOFFMAN ESTATES SOUTH BARRINGTON SCHAUMBURG EAST DUNDEE	3	2019
Roadway InformationMilesRoughness(IF9.44ACCEPTABL1.16ACCEPTABL	E 0.10 27,624 4.0 Y					
ILL 72 ILL 83 OAKTON ST	ILL 72 (W JCT) TO ILL 72 (E JCT) & AT ILL 83	INTERSECTION IMPROVEMENT	\$4,600,000	ELK GROVE VILLAGE	7	2020-2024
ILL 72 ILL 83 OAKTON ST	ILL 72 (W JCT) TO ILL 72 (E JCT) & AT ILL 83	UTILITY ADJUSTMENT	\$500,000	ELK GROVE VILLAGE	3	2020-2024
ILL 72 HIGGINS RD	US 12/45 (MANNHEIM RD) TO DES PLAINES RIVER Miles = 1.60	RESURFACING ADA IMPROVEMENTS	\$1,360,000	ROSEMONT DES PLAINES	3	2019
Roadway Information Miles Roughness(IF 1.60 NOT ACCEPTA						
ILL 83 ELMHURST RD	ILL 68 (DUNDEE RD) TO S OF PALATINE RD Miles = 2.13	RESURFACING ADA IMPROVEMENTS	\$2,005,000	WHEELING PROSPECT HEIGHTS	1	2020-2024
Roadway Information Miles Roughness(IF 2.13 ACCEPTABL						

		COOR COUNTI				
					MY	P Years
Route/Street	Location	Improvements	Est. Cost	City	Past	Current
ILL 83 ELMHURST RD	N OF ILL 58 (GOLF RD) TO OAKTON ST Miles = 1.82	RESURFACING ADA IMPROVEMENTS	PRO	UNT PROSPECT DSPECT HEIGHTS S PLAINES	1	2020-2024
Roadway Information Miles Roughness(I 1.82 ACCEPTABL						
ILL 83 KINGERY HWY	AT SANITARY & SHIP CANAL (INCL I & M CANAL)	BRIDGE REPAIR	\$1,495,000		2	2020-2024
ILL 83 ILL 171 ARCHER AVE	AT CAL SAG CHANNEL	P.E. (PHASE II)	\$650,000		3	2020-2024
ILL 83 COLLEGE DR	AT NAVAJO CREEK W OF S NAGLE AVE	CULVERT REPLACEMENT	\$1,000,000 PAI	OS HEIGHTS	2	2020-2024
			Structure Information	Str Number NHS 0161027 Y		ting DTH
ILL 83 COLLEGE DR	AT NAVAJO CREEK W OF S NAGLE AVE	LAND ACQUISITION	\$20,000 PAI	LOS HEIGHTS	1	2020-2024
ILL 83 127TH ST	AT TINLEY CREEK INT ILL 83 (CAL SAG RD) & 127TH ST	BRIDGE REPLACEMENT INTERSECTION IMPROVEMENT ADA IMPROVEMENTS	\$4,460,000 ALS	SIP	3	2019
			Structure InformationAADTTruck Pct18,10012	Str Number NHS 0160569 Y		ting 5

COOR COONT					
Location	Improvements	Est. Cost City		'P Years t Current	
AT CAL SAG CHANNEL	BRIDGE REHABILITATION BRIDGE NEW DECK	\$10,000,000 ALSIP	-	2020-2024	
		Structure InformationADTTruck PctStr NumberNHS18,100120160570Y		ating 3	
AT CAL SAG CHANNEL	P.E. (PHASE II)	\$1,000,000 ALSIP	1	2019	
AT LITTLE CALUMET RIVER	BRIDGE REPAIR	\$100,000 DOLTON	1	2020-2024	
AT UP RR	BRIDGE DECK OVERLAY BRIDGE JOINT REPAIR BRIDGE REPAIR	\$1,750,000 DOLTON	1	2020-2024	
OVER CSX RR / INGREDION RR SPUR 0.1 MI S OF 63RD ST	BRIDGE SUPERSTRUCTURE	\$1,900,000 BEDFORD PARK	3	2019	
		Structure InformationADTTruck PctStr NumberNHS27,90070162544N		a <u>ting</u> 4	
OVER CSX RR / INGREDION RR SPUR 0.1 MI S OF 63RD ST	RR FLAGGER	\$600,000 BEDFORD PARK	2	2019	
	AT CAL SAG CHANNEL AT CAL SAG CHANNEL AT CAL SAG CHANNEL AT LITTLE CALUMET RIVER AT UP RR PRESERVATION PROJECT OVER CSX RR / INGREDION RR SPUR 0.1 MI S OF 63RD ST OVER CSX RR / INGREDION RR SPUR 0.1 MI S OF	Location Improvements AT CAL SAG CHANNEL BRIDGE REHABILITATION BRIDGE NEW DECK AT CAL SAG CHANNEL P.E. (PHASE II) AT CAL SAG CHANNEL P.E. (PHASE II) AT LITTLE CALUMET RIVER BRIDGE REPAIR AT UP RR BRIDGE DECK OVERLAY BRIDGE JOINT REPAIR BRIDGE JOINT REPAIR BRIDGE REPAIR OVER CSX RR / INGREDION RR SPUR 0.1 MI S OF GRD ST BRIDGE SUPERSTRUCTURE	Location Improvements Est. Cost City AT CAL SAG CHANNEL BRIDGE REHABILITATION BRIDGE NEW DECK \$10,000,000 ALSIP Structure Information AADT Truck Pct Str Number NHS AT CAL SAG CHANNEL P.E. (PHASE II) \$1,000,000 ALSIP AT CAL SAG CHANNEL P.E. (PHASE II) \$1,000,000 ALSIP AT CAL SAG CHANNEL P.E. (PHASE II) \$1,000,000 ALSIP AT LITTLE CALUMET RIVER BRIDGE REPAIR \$100,000 DOLTON AT UP RR BRIDGE DECK OVERLAY BRIDGE JOINT REPAIR BRIDGE REPAIR \$1,750,000 DOLTON OVER CSX RR / INGREDION RR SPUR 0.1 MI S OF GRD ST BRIDGE SUPERSTRUCTURE \$1,900,000 BEDFORD PARK OVER CSX RR / INGREDION RR SPUR 0.1 MI S OF RR FLAGGER \$600,000 BEDFORD PARK	Improvements Est. Cost City Pass AT CAL SAG CHANNEL BRIDGE REHABILITATION BRIDGE NEW DECK \$10,000,000 ALSIP 3 Structure Information 	

		COOK COUNTY	COOK COUNTY				
			54.044	0.1			P Years
Route/Street ILL 171 ARCHER AVE / 79TH ST (EASTBOUND)	Location AT US 12/20/45 (MANNHEIM RD)	Improvements BRIDGE REPLACEMENT	Est. Cost \$1,480,000	City WILLOW SPRINGS	<u> </u>		Current 2020-2024
(2.6.20010)			Structure Informatic	Pct Str Number	NHS Y	Rat 4	
ILL 171 FIRST AVE	DES PLAINES RIVER RD TO S OF 43RD ST Miles = 7.33	RESURFACING ADA IMPROVEMENTS	\$7,670,000	RIVER GROVE MELROSE PARK MAYWOOD NORTH RIVERSIDE BROOKFIELD RIVERSIDE LYONS		8	2020-2024
Roadway Information Miles Roughnee 7.33 NOT ACCENT	ss(IRI) Rutting AADT Truck Pct NHS						
ILL 171 ARCHER AVE	AT 95TH ST	INTERSECTION RECONSTN CULVERT REHABILITATION	\$8,510,000			15	2020-2024
ILL 171 ARCHER AVE	AT 95TH ST	LAND ACQUISITION	\$335,000			10	2019
ILL 171 ARCHER AVE	AT 95TH ST	LANDSCAPING	\$800,000			7	2020-2024
ILL 171 FIRST AVE	AT ROOSEVELT RD	TRAF SIGNAL MODERNIZATION CHANNELIZATION ADA IMPROVEMENTS	\$1,400,000	MAYWOOD		7	2020-2024

		COOK COUNTY					
	1	- 1	-	1		'P Years	
Route/Street	Location	Improvements	Est. Cost	City	Pas	t Current	
ILL 171 FIRST AVE	ROOSEVELT RD TO 22ND ST (CERMAK RD)	DRAINAGE	\$2,500,000	MAYWOOD NORTH RIVERSIDE	3	2020-2024	
	IDOT PARTICIPATION IN PROJECT.						
ILL 171 FIRST AVE	ROOSEVELT RD TO 22ND ST (CERMAK RD)	LAND ACQUISITION	\$400,000	MAYWOOD NORTH RIVERSIDE	3	2020-2024	
	IDOT PARTICIPATION IN PROJECT.						
ILL 171 ARCHER AVE	I-55 TO 55TH ST	BRIDGE PAINTING RR FLAGGER	\$4,949,000	LYONS MC COOK SUMMIT	5	2020-2024	
	PRESERVATION PROJECT						
ILL 171	AT JOLIET RD & BN RR	BRIDGE REPAIR	\$100,000	MC COOK	1	2020-2024	
ILL 171 CUMBERLAND AVE	BELLE PLAINE AVE TO I-90 (KENNEDY EXPWY) Miles = 1.35	RESURFACING ADA IMPROVEMENTS	\$820,000	PARK RIDGE CHICAGO	3	2020-2024	
Miles Roughness(I 1.35 NOT ACCEPT/							
ILL 394 BISHOP FORD EXPWY	AT GLENWOOD-DYER RD	BRIDGE DECK OVERLAY BRIDGE JOINT REPAIR	\$750,000	LYNWOOD	2	2020-2024	
	PRESERVATION PROJECT	BRIDGE REPAIR					
ILL 394 BISHOP FORD EXPWY	RAMPS AT GLENWOOD-DYER RD	TRAF SIGNAL REPLACEMENT	\$2,000,000	LYNWOOD	2	2020-2024	

		COOR COUNTY					
					MY	P Years	
Route/Street	Location	Improvements	Est. Cost	City	Past	t Current	
25TH AVE	I-290 (EISENHOWER EXPWY) TO 26TH ST Miles = 2.04	RESURFACING ADA IMPROVEMENTS	\$1,870,000	BROADVIEW	3	2020-2024	
Roadway Information Miles Roughness() 2.04 NOT ACCEPT							
31ST ST	I-294 (TRI-STATE TOLLWAY) TO DES PLAINES AVE Miles = 4.99	RESURFACING ADA IMPROVEMENTS	\$3,842,000	WESTCHESTER LA GRANGE PARK BROOKFIELD NORTH RIVERSIDE	3	2020-2024	
Roadway Information Miles Roughness(i 4.99 NOT ACCEPT/							
31ST ST	AT SALT CREEK	BRIDGE DECK OVERLAY BRIDGE JOINT REPAIR	\$650,000	WESTCHESTER	1	2020-2024	
	PRESERVATION PROJECT	BRIDGE REPAIR					
31ST ST	AT DES PLAINES RIVER	BRIDGE DECK OVERLAY BRIDGE JOINT REPAIR	\$850,000	NORTH RIVERSIDE	2	2020-2024	
	PRESERVATION PROJECT						
47TH ST	I-294 (TRI-STATE TOLLWAY) TO EAST AVE Miles = 2.71	RESURFACING ADA IMPROVEMENTS	\$2,000,000	WESTERN SPRINGS LA GRANGE	2	2020-2024	
Roadway Information Miles Roughness(2.71 NOT ACCEPT/							

		COOK COUNTY	COOR COUNTY					
D	I			0 14		YP Years		
Route/Street 47TH ST	Location PLAINFIELD RD TO ILL 43 (HARLEM AVE) Miles = 2.43	Improvements RESURFACING ADA IMPROVEMENTS	Est. Cost \$1,871,000	LYONS BROOKFIELD	9 Pas 3	2020-2024		
Roadway InformationMilesRoughness2.43NOT ACCEPT								
47TH ST	LARAMIE AVE TO ILL 50 (CICERO AVE) Miles = 0.51	RESURFACING ADA IMPROVEMENTS	\$355,000	CHICAGO	3	2020-2024		
Miles Roughness 0.51 NOT ACCEP	s(IRI) Rutting AADT Truck Pct NHS TABLE 0.07 11,300 0.0 N							
55TH ST	E OF I-294 (TRI-STATE TOLLWAY) TO JOLIET RD Miles = 3.44	RESURFACING ADA IMPROVEMENTS	\$2,408,000	COUNTRYSIDE WESTERN SPRINGS MC COOK	3	2020-2024		
Roadway Information Miles Roughness 3.44 NOT ACCEP								
55TH ST	WOLF RD TO BRAINARD RD & AT WILLOW SPRINGS RD	NEW MEDIAN INTERSECTION IMPROVEMENT	\$6,035,000	WESTERN SPRINGS COUNTRYSIDE	2	2020-2024		
55TH ST	WOLF RD TO BRAINARD RD & AT WILLOW SPRINGS RD	P.E. (PHASE II)	\$500,000	WESTERN SPRINGS COUNTRYSIDE	2	2019		
55TH ST	WOLF RD TO BRAINARD RD & AT WILLOW SPRINGS RD	LAND ACQUISITION	\$570,000	WESTERN SPRINGS COUNTRYSIDE	2	2019		

COOR								
					MY	P Years		
Route/Street	Location	Improvements	Est. Cost	City	Past	Current		
55TH ST	US 12/20/45 (LA GRANGE RD) TO EAST AVE & AT US 12/20/45 Miles = 0.49	WIDENING & RESURFACING INTERSECTION IMPROVEMENT ADA IMPROVEMENTS	\$9,015,000	COUNTRYSIDE	2	2020-2024		
Miles Roughness(0.49 NOT ACCEPT								
55TH ST	US 12/20/45 (LA GRANGE RD) TO EAST AVE & AT US 12/20/45	LAND ACQUISITION	\$1,700,000	COUNTRYSIDE	2	2020-2024		
79TH ST	OVER CSX RR	BRIDGE REPAIR	\$250,000	BRIDGEVIEW	2	2019		
95TH ST	ILL 171 (ARCHER AVE) TO US 45 (LAGRANGE RD / 96TH AVE) Miles = 2.54	RESURFACING ADA IMPROVEMENTS	\$1,000,000		2	2020-2024		
Roadway InformationMilesRoughness(2.54ACCEPTAB	IRI) Rutting AADT Truck Pct NHS LE 0.12 2,950 0.0 N							
106TH ST	TORRENCE AVE TO US 12/41 (INDIANAPOLIS AVE) Miles = 1.83	RESURFACING ADA IMPROVEMENTS	\$2,415,000	CHICAGO	3	2020-2024		
Roadway Information Miles Roughness(1.83 NOT ACCEPT								
111TH ST	PULASKI RD / CRAWFORD AVE TO SACRAMENTO AVE Miles = 1.25	RESURFACING ADA IMPROVEMENTS	\$765,000	CHICAGO	3	2020-2024		
Miles Roughness(1.25 NOT ACCEPT								

		COOK COUNTY				
Devite (Otro et	L costing	I	5 -4 04	Oth		P Years
Route/Street	Location VINCENNES AVE TO RACINE AVE Miles = 0.58	Improvements RESURFACING ADA IMPROVEMENTS	Est. Cost \$550,000	CHICAGO		Current 2020-2024
Miles Roughness(0.58 NOT ACCEPT						
111TH ST	COTTAGE GROVE AVE TO E OF I-94 (BISHOP FORD EXPWY) Miles = 0.65	RESURFACING ADA IMPROVEMENTS	\$475,000	CHICAGO	3	2020-2024
Roadway Information Miles Roughness(0.65 NOT ACCEPT						
115TH ST	PULASKI RD TO WESTERN AVE Miles = 2.04	RESURFACING ADA IMPROVEMENTS	\$3,000,000	ALSIP CHICAGO MERRIONETTE PARK	2	2020-2024
Roadway Information Miles Roughness(2.04 NOT ACCEPT						
119TH ST	US 45 (LAGRANGE RD) TO CAL SAG RD Miles = 1.94	RESURFACING ADA IMPROVEMENTS	\$1,400,000	PALOS PARK	2	2020-2024
Roadway Information Miles Roughness(1.94 NOT ACCEPT						
123RD ST	AT CREEK 0.3 MI E OF US 45	CULVERT REPLACEMENT	\$250,000	PALOS PARK	2	2020-2024
123RD ST	AT CREEK 0.3 MI E OF US 45	LAND ACQUISITION	\$10,000	PALOS PARK	1	2020-2024

					MY	'P Years
Route/Street	Location	Improvements	Est. Cost	City	Pas	t Current
123RD ST	W OF 90TH AVE	CULVERT REPLACEMENT	\$250,000	PALOS PARK	2	2020-2024
127TH ST	E OF I-294 (TRI-STATE TOLLWAY) TO ARTESIAN AVE Miles = 2.62	RESURFACING ADA IMPROVEMENTS	\$2,200,000	ALSIP BLUE ISLAND	3	2020-2024
Miles Roughness(I 2.62 NOT ACCEPTA						
130TH ST	INDIANA AVE TO E OF I-94 (BISHOP FORD EXPWY) Miles = 1.72	RESURFACING ADA IMPROVEMENTS	\$1,805,000	CHICAGO	3	2020-2024
Miles Roughness(I 1.72 NOT ACCEPTA						
135TH ST	AT ASHLAND AVE	BRIDGE REMOVAL/DEMOLITION SIDEWALKS RETAINING WALL	\$2,920,000	BLUE ISLAND	14	2019
143RD ST	AT CREEK CROSSING DR	INTERSECTION IMPROVEMENT TRAF SIGNAL INSTALLATION SIGNAL TIMING/PROGRESSION	\$1,050,000	ORLAND PARK	11	2020-2024
147TH ST	CAL SAG CHANNEL TRIB C 1.2 MI W OF ILL 50 AT MENARD AVE	CULVERT REPLACEMENT	\$300,000	OAK FOREST	3	2020-2024
147TH ST	CAL SAG CHANNEL TRIB C 1.2 MI W OF ILL 50 AT MENARD AVE	LAND ACQUISITION	\$200,000	OAK FOREST	3	2019

		COOR COUNTY				
					MY	P Years
Route/Street	Location	Improvements	Est. Cost	City	Past	Current
175TH ST	GOVERNORS HWY TO DIXIE HWY Miles = 0.81	RESURFACING ADA IMPROVEMENTS	\$689,000	HAZEL CREST HOMEWOOD EAST HAZEL CREST	3	2020-2024
Miles Roughness(I 0.81 NOT ACCEPTA						
183RD ST	AT CENTRAL AVE	CHANNELIZATION TRAF SIGNAL INSTALLATION	\$2,600,000		11	2020-2024
183RD ST	AT CENTRAL AVE	LAND ACQUISITION	\$500,000		2	2019
ADDISON ST	ILL 171 (CUMBERLAND AVE) TO FOREST PRESERVE DR Miles = 0.56	RESURFACING ADA IMPROVEMENTS	\$715,000	CHICAGO	12	2020-2024
Miles Roughness(I 0.56 NOT ACCEPTA						
ADDISON ST	AVONDALE AVE TO SACRAMENTO AVE Miles = 0.87	RESURFACING ADA IMPROVEMENTS	\$982,000	CHICAGO	3	2020-2024
Miles Roughness(I 0.87 NOT ACCEPTA						
ADDISON ST	CLARK ST TO US 41 (LAKE SHORE DR) Miles = 0.71	RESURFACING ADA IMPROVEMENTS	\$590,000	CHICAGO	3	2020-2024
Miles Roughness(I 0.71 NOT ACCEPTA						

								MY	P Years
Route/Street		Locat	ion		Improvements	Est. Cost	City	Past	Current
ALGONQUIN RD	ILL 83 (ELMHUI (TRI-STATE TO Miles = 2.26				RESURFACING ADA IMPROVEMENTS	\$1,745,000	DES PLAINES PARK RIDGE	3	2020-2024
Roadway Information Miles Roughness(I 1.63 NOT ACCEPTA 0.63 NOT ACCEPTA	BLE 0.15	AADT 10,931 10,395	<u>Truck Pct</u> 2.4 1.9	<u>NHS</u> N N					
ARCHER AVE	W OF ASHLANI Miles = 2.37 <i>PRESERVATI</i>				ULTRA-THIN BND WR COURSE GRINDING	\$950,000	CHICAGO	1	2019
ARLINGTON HEIGHTS RD	PALATINE RD Miles = 5.71	TO ILL 72 (HIGGINS	RD)	RESURFACING ADA IMPROVEMENTS	\$5,540,000	ARLINGTON HEIGHTS ELK GROVE VILLAGE	3	2020-2024
Roadway Information Miles Roughness(I 1.87 NOT ACCEPTA 3.84 NOT ACCEPTA	BLE 0.15	AADT 23,461 30,133	<u>Truck Pct</u> 3.9 4.7	NHS Y N					
ASHLAND AVE	CERMAK RD TO Miles = 1.00	O ARCHEF	RAVE		RESURFACING ADA IMPROVEMENTS	\$1,295,000	CHICAGO	3	2020-2024
Roadway Information Miles Roughness(I 1.00 NOT ACCEPTA		AADT 20,000	Truck Pct 10.3	NHS Y					
ASHLAND AVE	N OF 118TH ST Miles = 0.65	TOSOF	123RD ST		RESURFACING ADA IMPROVEMENTS	\$665,000	CHICAGO	3	2020-2024
Roadway InformationMilesRoughness(I0.40ACCEPTABL		AADT 7,300	Truck Pct 7.7	NHS N					

		COOK COUNTY			-	
Route/Street	Location	Improvemente	Est. Cost	City		P Years
ASHLAND AVE	AT CAL SAG CHANNEL	Improvements BRIDGE REPAIR	\$400,000	BLUE ISLAND		Current 2020-2024
ASHLAND AVE	AT CAL SAG CHANNEL	BRIDGE PAINTING	\$1,500,000	BLUE ISLAND	2	2020-2024
	PRESERVATION PROJECT					
AUSTIN AVE	GUNNISON AVE TO S OF ILL 19 (IRVING PARK RD) Miles = 1.13	RESURFACING ADA IMPROVEMENTS	\$1,495,000	CHICAGO	5	2020-2024
Roadway InformationMilesRoughness(IF1.13NOT ACCEPTA						
AVENUE L	US 12/20 (95TH ST) TO 100TH ST Miles = 0.62	RESURFACING ADA IMPROVEMENTS	\$790,000	CHICAGO	3	2020-2024
Miles Roughness(IF 0.62 NOT ACCEPTAL	RI) Rutting AADT Truck Pct NHS BLE 0.11 3,450 0.0 N					
AVONDALE AVE	N OGALLAH AVE TO BRYN MAWR AVE Miles = 1.96	RESURFACING ADA IMPROVEMENTS	\$1,600,000	CHICAGO PARK RIDGE	5	2020-2024
Miles Roughness(IF 1.96 NOT ACCEPTAL						
BALLARD RD	RAND RD TO GREENWOOD AVE Miles = 1.89	RESURFACING ADA IMPROVEMENTS	\$660,000	DES PLAINES NILES PARK RIDGE	3	2020-2024
Roadway InformationMilesRoughness(IF1.89ACCEPTABL	RI) Rutting AADT Truck Pct NHS E 0.11 12,324 2.8 N					

		COOK COUNTY			-	
Route/Street	Location	Improvements	Est. Cost	City		YP Years st Current
BALLARD RD	CREEK 0.5 MI E OF RAND RD	CULVERT REPLACEMENT	\$500,000	DES PLAINES		2020-2024
			Structure InformaticAADTTruck F8,1503		5 F	<u>Rating</u> OTH
BALLARD RD	DITCH W OF GREENWOOD AVE	CULVERT REPLACEMENT DRAINAGE	\$1,000,000	NILES	3	2020-2024
BARRINGTON RD	ILL 59 (HAWTHORNE RD) TO ILL 62 (ALGONQUIN RD) Miles = 3.35	RESURFACING	\$1,300,000	INVERNESS BARRINGTON HILLS BARRINGTON	3	2020-2024
Roadway InformationMilesRoughness3.35NOT ACCEP	s(IRI) Rutting AADT Truck Pct NHS TABLE 0.21 15,458 4.0 N					
BARRINGTON RD	S OF ILL 62 (ALGONQUIN RD) TO CENTRAL RD Miles = 1.54	ADDITIONAL LANES RECONSTRUCTION CULVERT REHABILITATION	\$15,375,000	SOUTH BARRINGTON	3	2020-2024
BARRINGTON RD	S OF ILL 62 (ALGONQUIN RD) TO CENTRAL RD	P.E. (PHASE II)	\$700,000	SOUTH BARRINGTON	2	2019
BARRINGTON RD	S OF ILL 62 (ALGONQUIN RD) TO CENTRAL RD	LAND ACQUISITION	\$2,200,000	SOUTH BARRINGTON	3	2019
BARRINGTON RD	S OF ILL 62 (ALGONQUIN RD) TO CENTRAL RD	UTILITY ADJUSTMENT	\$500,000	SOUTH BARRINGTON	3	2020-2024
BARRINGTON RD	S OF ILL 62 (ALGONQUIN RD) TO CENTRAL RD	CONSTRUCTION ENGINEERING	\$2,000,000	SOUTH BARRINGTON	3	2020-2024

		COOK COUNTY				<u></u>
Route/Street Location		Improvements	Est. Cost	City		(P Years t Current
BARRINGTON RD S OF ILL 72 TO N OF US 20 (LAI PRESERVATION PROJECT	KE ST)	CRACK & JOINT SEALING	\$250,000	HOFFMAN ESTATES STREAMWOOD SCHAUMBURG HANOVER PARK	1	2019
BELMONT AVE 25TH AVE TO DES PLAINES RIV Miles = 0.86	/ER	RESURFACING ADA IMPROVEMENTS	\$735,000	FRANKLIN PARK RIVER GROVE	3	2020-2024
Roadway InformationMilesRoughness(IRI)RuttingAADTTruck0.86NOT ACCEPTABLE0.1316,5056.5	Pct NHS N					
BRAINARD AVE W OF BURNHAM AVE TO STAT Miles = 1.13	E LINE AVE	RESURFACING ADA IMPROVEMENTS	\$893,000	BURNHAM	2	2020-2024
Roadway InformationMilesRoughness(IRI)RuttingAADTTruck0.07NOT ACCEPTABLE0.1112,2006.41.06NOT ACCEPTABLE0.1113,1005.5						
BRYN MAWR AVE ILL 72 (HIGGINS RD) TO ELSTO Miles = 2.71	N AVE	RESURFACING ADA IMPROVEMENTS	\$2,000,000	CHICAGO	8	2020-2024
Roadway InformationMilesRoughness(IRI)RuttingAADTTruck2.71NOT ACCEPTABLE0.116,9724.0	Pct NHS N					
BURNHAM AVE BRAINARD AVE TO RIVER OAK Miles = 3.08	SDR	RESURFACING ADA IMPROVEMENTS	\$2,095,000	BURNHAM CALUMET CITY	3	2020-2024
Roadway InformationMilesRoughness(IRI)RuttingAADTTruck1.46NOT ACCEPTABLE0.1314,2002.31.62NOT ACCEPTABLE0.1313,5832.9	Y					

	T		1	MYP Years
Route/Street Location BUSSE HWY US 14 (MINER ST) TO TOUHY AVE	Improvements RESURFACING	Est. Cost \$2,305,000	City DES PLAINES	Past Current 3 2020-2024
Miles = 3.18 Roadway Information Miles Roughness(IRI) Rutting AADT Truck Pct NHS 3.18 NOT ACCEPTABLE 0.12 6,963 3.5 N	ADA IMPROVEMENTS		PARK RIDGE	
BUSSE RD ILL 58 (GOLF RD) TO ILL 72/83 (HIGGINS RD / OAKTON ST) Miles = 1.78	RESURFACING ADA IMPROVEMENTS	\$1,495,000	MOUNT PROSPECT ELK GROVE VILLAGE	3 2020-2024
Roadway InformationMilesRoughness(IRI)RuttingAADTTruck PctNHS1.78NOT ACCEPTABLE0.1018,0429.6N				
CALIFORNIA AVE 19TH ST TO CERMAK RD Miles = 0.26	RESURFACING ADA IMPROVEMENTS	\$700,000	CHICAGO	5 2020-2024
Roadway InformationMilesRoughness(IRI)RuttingAADTTruck PctNHS0.26NOT ACCEPTABLE0.2312,8005.0N				
CALIFORNIA AVE 51ST ST TO 63RD ST Miles = 1.52	RESURFACING ADA IMPROVEMENTS	\$927,000	CHICAGO	5 2020-2024
Roadway InformationMilesRoughness(IRI)RuttingAADTTruck PctNHS1.52NOT ACCEPTABLE0.1312,0769.1N				
CARPENTER RD TOUHY AVE TO SCL OF SKOKIE Miles = 0.27	RESURFACING ADA IMPROVEMENTS	\$210,000	SKOKIE	3 2020-2024
Roadway InformationMilesRoughness(IRI)RuttingAADTTruck PctNHS0.27NOT ACCEPTABLE0.1517,2001.6N				

		COOR COUNTY				
					M	P Years
Route/Street	Location	Improvements	Est. Cost	City	Pas	t Current
CENTRAL AVE	47TH ST TO 53RD ST Miles = 0.76	RESURFACING ADA IMPROVEMENTS	\$577,000	FOREST VIEW CHICAGO	2	2020-2024
Roadway Information Miles Roughness(II 0.76 NOT ACCEPTA						
CENTRAL AVE	DEVON AVE TO ELSTON AVE Miles = 0.93	RESURFACING ADA IMPROVEMENTS	\$980,000	CHICAGO	3	2020-2024
Roadway Information Miles Roughness(II 0.93 NOT ACCEPTA						
CENTRAL AVE	63RD ST TO 87TH ST Miles = 3.81	CORRIDOR IMPROVEMENT	\$105,000,000	CHICAGO BEDFORD PARK BURBANK	22	2020-2024
CENTRAL AVE	63RD ST TO 87TH ST	P.E. (PHASE II)	\$30,000,000	CHICAGO BEDFORD PARK BURBANK	5	2020-2024
CENTRAL AVE	63RD ST TO 87TH ST	LAND ACQUISITION	\$5,400,000	CHICAGO BEDFORD PARK BURBANK	18	2020-2024
CENTRAL RD	WOLF RD TO I-294 (TRI-STATE TOLLWAY) Miles = 2.05	RESURFACING ADA IMPROVEMENTS	\$1,046,000	DES PLAINES MOUNT PROSPECT	1	2020-2024
Miles Roughness(II 2.05 ACCEPTABL						

						MYP Years
Route/Street	Location	Improvements	Est. Cost	City	Pa	ast Current
CENTRAL RD	AT DES PLAINES RIVER	BRIDGE DECK OVERLAY BRIDGE JOINT REPAIR	\$600,000	DES PLAINES	3	2020-2024
	PRESERVATION PROJECT					
CERMAK RD	OVER IHB RR & GARDNER RD, 25TH AVE, & ADDISON CREEK	BRIDGE NEW DECK BRIDGE SUPERSTRUCTURE	\$10,550,000	BROADVIEW	3	2020-2024
	ILLINOIS MAJOR BRIDGE PROGRAM PROJECT.					
			Structure Information AADT Truck P		NHS	Rating
			32,600 3	0160631	Ν	4
			35,300 3	0160632	Ν	4
			35,300 3	0160633	N	3
CERMAK RD	OVER IHB RR & GARDNER RD, 25TH AVE, & ADDISON CREEK	P.E. (PHASE II)	\$500,000	BROADVIEW	3	2019
	ILLINOIS MAJOR BRIDGE PROGRAM PROJECT.					
CERMAK RD	OVER IHB RR & GARDNER RD, 25TH AVE, & ADDISON CREEK	P.E. (PHASE II)	\$500,000	BROADVIEW	3	2020-2024
	ILLINOIS MAJOR BRIDGE PROGRAM PROJECT.					
CERMAK RD	OVER IHB RR & GARDNER RD, 25TH AVE, & ADDISON CREEK	CONSTRUCTION ENGINEERING	\$1,200,000	BROADVIEW	3	2020-2024
	ILLINOIS MAJOR BRIDGE PROGRAM PROJECT.					
CERMAK RD	OVER IHB RR & GARDNER RD, 25TH AVE, & ADDISON CREEK	RR FLAGGER	\$500,000	BROADVIEW	3	2020-2024
	ILLINOIS MAJOR BRIDGE PROGRAM PROJECT.					
CERMAK RD	BRC RR E OF 47TH AVE	IMPACT ATTENUATORS	\$300,000	CHICAGO	1	2020-2024

				MYP Years
Route/Street	Location	Improvements	Est. Cost City	Past Current
CERMAK RD	KEDZIE AVE TO DAMEN AVE & BLUE ISLAND AVE TO HALSTED ST Miles = 2.53	RESURFACING ADA IMPROVEMENTS	\$1,990,000 CHICAGO	3 2020-2024
Roadway Information Miles Roughness(II 1.52 NOT ACCEPTA 1.01 NOT ACCEPTA	BLE 0.12 15,472 4.7 N			
CHICAGO AVE	AT DES PLAINES RIVER E OF 1ST AVE	BRIDGE DECK OVERLAY BRIDGE JOINT REPAIR	\$650,000 RIVER FOREST	3 2020-2024
	PRESERVATION PROJECT			
CHICAGO HEIGHTS RD GLENWOOD RD	AT THORN CREEK	BRIDGE BEAM REPLACEMENT BRIDGE NEW DECK	\$1,400,000 GLENWOOD	14 2019
			Structure InformationAADTTruck PctStr NumberNI5,900130162417NI	H <u>S Rating</u> N 3
CHICAGO RD	HOLBROOK RD TO JOE ORR RD Miles = 1.29	RESURFACING ADA IMPROVEMENTS	\$660,000 CHICAGO HEIGHTS	3 2020-2024
Roadway Information Miles Roughness(II 1.29 ACCEPTABL				
CHICAGO RD	THORN CREEK TRIB 0.3 MI N OF ILL 1 CUTOFF	CULVERT REPLACEMENT	\$1,700,000 CHICAGO HEIGHTS	3 2020-2024

		COOR COUNTY			Г	MV	P Years
Route/Street	Location	Improvements	Est. Cost	City			Current
CONGRESS PKWY AT OLD PC	DST OFFICE	BRIDGE SUPERSTRUCTURE BRIDGE NEW DECK	\$20,000,000	CHICAGO			2020-2024
			AADT Truck F 79,800 1 79,800 1 79,800 1	Pct Str Number	NHS Y Y Y	Rat 5 5	5
CONGRESS PKWY AT OLD PC	DST OFFICE	P.E. (PHASE I)	\$1,200,000	CHICAGO		2	2019
CONGRESS PKWY AT OLD PC	OST OFFICE	P.E. (PHASE II)	\$2,000,000	CHICAGO		2	2020-2024
CONGRESS PKWY AT OLD PC	OST OFFICE	CONSTRUCTION ENGINEERING	\$2,800,000	CHICAGO		2	2020-2024
DEMPSTER ST RIDGE AVE Miles = 0.4	E TO CHICAGO AVE 1	RESURFACING ADA IMPROVEMENTS	\$246,000	EVANSTON		1	2020-2024
Miles Roughness(IRI) Rutting 0.41 NOT ACCEPTABLE 0.19							
DES PLAINES AVE 26TH ST TO Miles = 0.5		RESURFACING ADA IMPROVEMENTS	\$403,000	NORTH RIVERSIDE RIVERSIDE		1	2020-2024
Roadway Information Miles Roughness(IRI) Rutting 0.51 NOT ACCEPTABLE 0.16							

					м	YP Years
Route/Street	Location	Improvements	Est. Cost	City	Pa	st Current
DES PLAINES RIVER RD	N OF WINONA AVE	DRAINAGE EROSION CONTROL	\$200,000	SCHILLER PARK	2	2020-2024
DES PLAINES RIVER RD	N OF WINONA AVE	LAND ACQUISITION	\$50,000	SCHILLER PARK	1	2019
DES PLAINES RIVER RD Roadway Information <u>Miles</u> Roughness(I 3.82 NOT ACCEPT/	LAWRENCE AVE TO ILL 171 (FIRST AVE) Miles = 3.82 IRI) Rutting AADT Truck Pct NHS ABLE 0.18 25,865 3.9 N	RESURFACING ADA IMPROVEMENTS	\$3,018,000	SCHILLER PARK FRANKLIN PARK RIVER GROVE	1	2020-2024
DES PLAINES RIVER RD	AT ROBINSON RD	INTERSECTION RECONSTN	\$2,000,000	FRANKLIN PARK	11	2020-2024
DEVON AVE	AT DES PLAINES RIVER	BRIDGE REPLACEMENT	\$3,000,000	PARK RIDGE	2	2020-2024
			Structure Information		NHS R N	lating 6
DEVON AVE	N SPRINGFIELD AVE TO MCCORMICK BLVD Miles = 0.74	RESURFACING ADA IMPROVEMENTS	\$570,000	LINCOLNWOOD	3	2020-2024
Roadway Information Miles Roughness(I 0.74 NOT ACCEPT/						

						P Years
Route/Street	Location	Improvements	Est. Cost	City	Past	Current
DIVERSEY AVE	PULASKI RD TO CALIFORNIA AVE Miles = 1.50	RESURFACING ADA IMPROVEMENTS	\$1,555,000	CHICAGO	6	2020-2024
Roadway Informatio	ess(IRI) Rutting AADT Truck Pct NHS					
DIXIE HWY	AT DITCH 1 MI N OF US 6	BRIDGE REPLACEMENT	\$800,000	HARVEY	3	2020-2024
DIXIE HWY	0.2 MI N OF GOVERNORS HWY	CULVERT REPLACEMENT	\$400,000	EAST HAZEL CREST	3	2019
DIXIE HWY	AT IC RR	DRAINAGE	\$850,000	HOMEWOOD	3	2020-2024
DIXIE HWY	AT IC RR	LAND ACQUISITION	\$10,000	HOMEWOOD	1	2020-2024
DIXIE HWY	183RD ST TO ILL 1 (CHICAGO RD) Miles = 3.62	RESURFACING ADA IMPROVEMENTS	\$3,080,000	HOMEWOOD FLOSSMOOR CHICAGO HEIGHTS	3	2020-2024
Roadway Informatio	ess(IRI) Rutting AADT Truck Pct NHS					
DIXIE HWY	THORN CREEK TRIB 0.4 MI N OF ILL 1	CULVERT REPLACEMENT	\$1,000,000	CHICAGO HEIGHTS	2	2020-2024
DIXIE HWY	THORN CREEK TRIB 0.4 MI N OF ILL 1	LAND ACQUISITION	\$75,000	CHICAGO HEIGHTS	1	2020-2024

					M	YP Years
Route/Street	Location	Improvements	Est. Cost	City	Pas	t Current
DOTY AVE	110TH ST TO S OF KENSINGTON AVE (PS #27)	DREDGING	\$1,000,000	CHICAGO	3	2020-2024
DOTY AVE	110TH ST TO S OF KENSINGTON AVE (PS #27)	LAND ACQUISITION	\$50,000	CHICAGO	2	2019
EAST AVE	AT 47TH ST	TRAF SIGNAL INSTALLATION ADA IMPROVEMENTS LIGHTING DRAINAGE	\$8,000,000	MC COOK COUNTRYSIDE	3	2020-2024
EAST AVE	AT 47TH ST	P.E. (PHASE II)	\$400,000	MC COOK COUNTRYSIDE	1	2019
EAST AVE	AT 47TH ST	UTILITY ADJUSTMENT	\$100,000	MC COOK COUNTRYSIDE	3	2019
EAST AVE	47TH ST TO JOLIET RD Miles = 1.56 on	RESURFACING ADA IMPROVEMENTS	\$1,638,000	MC COOK COUNTRYSIDE	3	2020-2024
	ness(IRI) Rutting AADT Truck Pct NHS					
EAST AVE	55TH ST TO JOLIET RD	INTERSECTION RECONSTN RETAINING WALL DRAINAGE SLOPE STABILIZATION	\$9,905,000	MC COOK COUNTRYSIDE	2	2020-2024
EAST AVE	55TH ST TO JOLIET RD	CONSTRUCTION ENGINEERING	\$1,200,000	MC COOK COUNTRYSIDE	2	2020-2024

		COOK COUNT				
						P Years
Route/Street	Location	Improvements	Est. Cost	City	Past	Current
	US 12/45 (LEE ST / MANNHEIM RD) TO US 12 (RAND RD) Miles = 0.20	RESURFACING ADA IMPROVEMENTS	\$170,000	DES PLAINES	3	2020-2024
Roadway Information Miles Roughness(IRI 0.20 NOT ACCEPTAB						
	I-94 (EDENS EXPWY) TO CENTRAL PARK AVE Miles = 2.06	RESURFACING ADA IMPROVEMENTS	\$1,260,000	CHICAGO	5	2020-2024
Miles Roughness(IRI 2.06 NOT ACCEPTAB) Rutting AADT Truck Pct NHS LE 0.14 12,726 13.2 N					
FOREST AVE	AT DES PLAINES RIVER	BRIDGE DECK OVERLAY BRIDGE JOINT REPAIR	\$400,000	RIVERSIDE	2	2020-2024
	PRESERVATION PROJECT					
	ILL 68 (DUNDEE RD) TO WILLOW RD Miles = 2.98	RESURFACING ADA IMPROVEMENTS	\$1,180,000	GLENCOE WINNETKA	3	2020-2024
Miles Roughness(IRI 2.98 NOT ACCEPTAB) Rutting AADT Truck Pct NHS LE 0.13 2,800 0.0 N					
FOREST WAY DR	AT DITCH N OF WILLOW RD	CULVERT REPLACEMENT	\$1,000,000		1	2020-2024
			Structure Information AADT Truck 2,800 5			<u>ting</u> OTH

		COOK COUNTY				
					MY	P Years
Route/Street	Location	Improvements	Est. Cost	City	Past	Current
FOSTER AVE	AT N BRANCH CHICAGO RIVER	BRIDGE DECK OVERLAY BRIDGE JOINT REPAIR	\$800,000	CHICAGO	2	2020-2024
	PRESERVATION PROJECT					
FRANKLIN ST CONNECTOR	CERMAK RD TO I-90 Miles = 0.72	RESURFACING ADA IMPROVEMENTS	\$1,710,000	CHICAGO	3	2020-2024
Miles Roughness(0.72 NOT ACCEPT						
FULLERTON AVE	SARAH ST TO SILVER CREEK DR	DRAINAGE	\$500,000	FRANKLIN PARK	3	2020-2024
FULLERTON AVE	SARAH ST TO SILVER CREEK DR	LAND ACQUISITION	\$100,000	FRANKLIN PARK	3	2019
FULLERTON AVE	SACRAMENTO AVE TO MILWAUKEE AVE & ASHLAND AVE TO ORCHARD ST Miles = 1.23	RESURFACING ADA IMPROVEMENTS	\$1,245,000	CHICAGO	3	2020-2024
Roadway InformationMilesRoughness(0.11NOT ACCEPT1.00NOT ACCEPT0.12NOT ACCEPT	ABLE 0.12 21,700 10.7 N ABLE 0.25 14,600 9.6 Y					
GLENWOOD DYER RD	STONY ISLAND AVE TO ILL 83 (TORRENCE AVE) Miles = 1.16	WIDENING & RESURFACING BI-DIRECT LEFT TURN LANE ADA IMPROVEMENTS	\$3,065,000	LYNWOOD	5	2020-2024
Miles Roughness(1.16 NOT ACCEPT						

					MY	P Years
Route/Street	Location	Improvements	Est. Cost	City	Past	Current
GOLF RD	ILL 43 (WAUKEGAN RD) TO MCCORMICK BLVD Miles = 4.73	RESURFACING ADA IMPROVEMENTS	\$3,220,000	SKOKIE MORTON GROVE EVANSTON	3	2020-2024
Roadway Information Miles Roughness(4.73 NOT ACCEPT						
GOLF RD	OVERLOOK DR TO HARMS RD	TURNING LANES TRAF SIGNAL MODERNIZATION ADA IMPROVEMENTS MILLED RUMBLE STRIP GUARDRAIL	\$1,004,000	MORTON GROVE	3	2020-2024
GOLF RD	E & W FORK N BRANCH CHICAGO RIVER	BRIDGE DECK OVERLAY BRIDGE JOINT REPAIR	\$500,000	MORTON GROVE	2	2020-2024
	PRESERVATION PROJECT					
GRAND AVE	AT DES PLAINES RIVER	BRIDGE DECK OVERLAY BRIDGE JOINT REPAIR	\$650,000	RIVER GROVE	3	2020-2024
	PRESERVATION PROJECT					
GREEN BAY RD	S OF SCOTT AVE TO S OF KENILWORTH AVE Miles = 2.80	RESURFACING ADA IMPROVEMENTS	\$2,030,000	GLENCOE WINNETKA KENILWORTH	3	2020-2024
Roadway Information Miles Roughness(2.80 NOT ACCEPT						
HARLEM AVE	DEMPSTER ST TO OAKTON ST Miles = 1.00	RESURFACING ADA IMPROVEMENTS	\$770,000	NILES	3	2020-2024
Roadway Information Miles Roughness(1.00 NOT ACCEPT						

				MYP Years
Route/Street Location	Improvements	Est. Cost	City	Past Current
HICKS RD S OF US 14 (NORTHWEST HWY) TO KIRCHOFF RD Miles = 1.57	RESURFACING ADA IMPROVEMENTS	\$1,100,000	PALATINE ROLLING MEADOWS	2 2020-2024
Roadway InformationMilesRoughness(IRI)RuttingAADTTruck PctNHS1.57ACCEPTABLE0.128,41511.9N				
HYDE PARK BLVD WOODLAWN AVE TO LAKE PARK AVE Miles = 0.44	RESURFACING ADA IMPROVEMENTS	\$269,000	CHICAGO	3 2020-2024
Roadway InformationMilesRoughness(IRI)RuttingAADTTruck PctNHS0.44NOT ACCEPTABLE0.137,45011.1N				
I 290 W FR RD ILL 58 (GOLF RD) TO ILL 72 (HIGGINS RD) Miles = 0.74	RESURFACING	\$450,000	SCHAUMBURG	2 2020-2024
Roadway InformationMilesRoughness(IRI)RuttingAADTTruck PctNHS0.74ACCEPTABLE0.1420,6281.8N				
ILL 53 W FR RD US 12 (RAND RD) TO ANDERSON DR WILKE RD Miles = 0.98	RESURFACING	\$395,000	PALATINE	1 2020-2024
Roadway InformationMilesRoughness(IRI)RuttingAADTTruck PctNHS0.98ACCEPTABLE0.060.0N				
JOLIET RD AT FLAG CREEK	BRIDGE SUPERSTRUCTURE	\$2,800,000	INDIAN HEAD PARK	11 2020-2024
		Structure InformationAADTTruck11,75012	Pct Str Number NH	

						MY	P Years
Route/Street	Location	Improvements	Est. Cost	City		Past	Current
JOLIET RD	AT BRAINARD RD	INTERSECTION IMPROVEMENT	\$700,000	COUNTRYSIDE		2	2020-2024
JOLIET RD	AT CSXT & IHB RR	BRIDGE SUBSTRUCTURE BRIDGE JOINT REPAIR	\$250,000	MC COOK		1	2020-2024
			Structure InformationAADTTruck11,8006	Pct Str Number	NHS N	Rat	ing I
JOLIET RD (CLOSED)	55TH ST	INTERSECTION RECONSTN	\$1,380,000	MC COOK		2	2020-2024
JOLIET RD (CLOSED)	55TH ST	LAND ACQUISITION	\$100,000	MC COOK		2	2019
KEAN AVE	S OF US 12/20 (95TH ST) TO 111TH ST Miles = 1.78	RESURFACING ADA IMPROVEMENTS	\$784,000	PALOS HILLS		2	2020-2024
Miles Roughness(1.78 NOT ACCEPT							
KEAN RD	ILL 83 (CAL SAG RD) TO 119TH ST Miles = 0.64	RESURFACING ADA IMPROVEMENTS	\$282,000	PALOS PARK		2	2020-2024
Miles Roughness(0.64 NOT ACCEPT	IRI) Rutting AADT Truck Pct NHS ABLE 0.06 200 0.0 N						

	COOK COUNTY					
Davida (Odra ad	L K		5-4 04	0:5		P Years
Route/Street	Location 85TH ST TO 131ST ST Miles = 5.86	Improvements RESURFACING ADA IMPROVEMENTS	Est. Cost \$4,985,000	City EVERGREEN PARK CHICAGO MERRIONETTE PARK ALSIP BLUE ISLAND		t Current
Roadway Information Miles Roughness(5.86 NOT ACCEPT						
KEDZIE AVE	AT 119TH ST	INTERSECTION RECONSTN	\$850,000	MERRIONETTE PARK	5	2020-2024
KEDZIE AVE	AT CAL SAG CHANNEL	BRIDGE REPLACEMENT	\$10,560,000	ROBBINS	1	2020-2024
			Structure Information			iting 3
KEDZIE AVE	AT CAL SAG CHANNEL	BRIDGE PAINTING	\$1,500,000	ROBBINS	2	2020-2024
	PRESERVATION PROJECT					
KEDZIE AVE	AT CAL SAG CHANNEL	P.E. (PHASE I)	\$650,000	ROBBINS	1	2020-2024
KEDZIE AVE	AT CAL SAG CHANNEL	P.E. (PHASE II)	\$1,100,000	ROBBINS	1	2020-2024
KENSINGTON RD	FORREST AVE TO REGENCY DR W Miles = 0.44	RESURFACING ADA IMPROVEMENTS	\$1,900,000	ARLINGTON HEIGHTS	2	2020-2024

		COOK COUNTY				
					MY	P Years
Route/Street	Location	Improvements	Est. Cost	City	Past	t Current
KIMBALL AVE	WELLINGTON AVE TO DIVERSEY PKWY Miles = 0.25	RESURFACING ADA IMPROVEMENTS	\$180,000	CHICAGO	9	2020-2024
Roadway Information Miles Roughness(I 0.25 NOT ACCEPTA						
LAKE COOK RD	AT US 41 (EDENS EXPWY)	BRIDGE DECK OVERLAY BRIDGE JOINT REPAIR	\$1,335,000	NORTHBROOK	2	2020-2024
	PRESERVATION PROJECT					
LAWRENCE AVE	US 12/45 (MANNHEIM RD) TO FORSTER AVE Miles = 0.48	RESURFACING ADA IMPROVEMENTS STORM SEWER REPAIR DRAINAGE	\$1,075,000	SCHILLER PARK	3	2019
Roadway Information Miles Roughness(I 0.46 NOT ACCEPTA 0.02 NOT ACCEPTA	ABLE 0.15 17,509 8.7 Y					
LEHIGH AVE	OAKTON ST TO TOUHY AVE Miles = 1.07	RESURFACING	\$550,000	NILES	2	2020-2024
Miles Roughness(I 1.07 NOT ACCEPTA						
LEHIGH AVE	TOUHY AVE TO CENTRAL AVE Miles = 1.24	RESURFACING ADA IMPROVEMENTS	\$1,030,000	CHICAGO	3	2020-2024
Miles Roughness(I 1.24 NOT ACCEPTA						

			COOR COUNTY						
								MY	P Years
Route/Street		Loca	ation		Improvements	Est. Cost	City	Past	Current
LINCOLN AVE	LOTUS AVE Miles = 0.80	TO NILES (CENTER RE)	RESURFACING ADA IMPROVEMENTS	\$550,000	SKOKIE MORTON GROVE	3	2020-2024
Miles Roughness 0.80 NOT ACCEPT		AADT 6,644	Truck Pct 3.3	<u>NHS</u> N					
LINCOLN AVE	138TH ST TC Miles = 2.29	D ILL 83 (SI	BLEY BLVD)	RESURFACING ADA IMPROVEMENTS	\$1,170,000	DOLTON	3	2020-2024
Roadway InformationMilesRoughness2.29ACCEPTAE		AADT 7,433	Truck Pct 9.9	NHS N					
LINCOLN AVE	ILL 83 (SIBLE Miles = 0.89	EY BLVD) T	O 154TH S	Г	RESURFACING ADA IMPROVEMENTS	\$455,000	DOLTON CALUMET CITY	2	2020-2024
Roadway InformationMilesRoughness0.89ACCEPTAE		AADT 9,300	Truck Pct 3.4	NHS N					
MAIN ST	HART RD TC Miles = 2.52) ELA RD			RESURFACING ADA IMPROVEMENTS RR FLAGGER	\$1,500,000	BARRINGTON HILLS BARRINGTON DEER PARK	3	2020-2024
Roadway Information									
Miles Roughness 0.95 NOT ACCEPT		AADT 11,466	Truck Pct 6.6	<u>NHS</u> N					
0.93 NOT ACCEPT		11,400	9.2	Y					
1.36 NOT ACCEPT		16,000	5.4	N					
MAIN ST	ILLINOIS ST Miles = 3.26	TO ILL 83/*	171 (ARCHE	R AVE)	RESURFACING	\$2,220,000	LEMONT	3	2020-2024
Roadway InformationMilesRoughness3.26ACCEPTAE		AADT 7,817	Truck Pct 18.6	NHS N					

					M	P Years
Route/Street	Location	Improvements	Est. Cost	City	Pas	t Current
MAIN ST	WHEELER DR TO ILL 83/171 (ARCHER AVE)	CULVERT (NEW) DRAINAGE	\$4,350,000	LEMONT	2	2020-2024
MAIN ST	WHEELER DR TO ILL 83/171 (ARCHER AVE)	LAND ACQUISITION	\$10,000	LEMONT	1	2020-2024
MAPLE AVE	23RD ST TO 31ST ST Miles = 0.86	RESURFACING ADA IMPROVEMENTS	\$550,000	NORTH RIVERSIDE LA GRANGE PARK	3	2020-2024
Roadway Information Miles Roughness(0.86 NOT ACCEPT/						
MARQUETTE RD	W OF CENTRAL PARK AVE TO CALIFORNIA AVE Miles = 1.00	RESURFACING ADA IMPROVEMENTS	\$610,000	CHICAGO	3	2020-2024
Roadway Information Miles Roughness(1.00 NOT ACCEPT/						
MCCORMICK BLVD	DEMPSTER ST TO PRATT AVE Miles = 2.51	RESURFACING ADA IMPROVEMENTS	\$1,725,000	SKOKIE LINCOLNWOOD	3	2020-2024
Roadway Information Miles Roughness(2.51 ACCEPTAB						
MEACHAM RD	EMERSON AVE TO ILL 62 (ALGONQUIN RD) Miles = 1.16	RESURFACING ADA IMPROVEMENTS	\$665,000	ROLLING MEADOWS SCHAUMBURG	3	2020-2024
Roadway Information Miles Roughness(1.16 NOT ACCEPT						

COOR COUNTY				
			MYP Years	
Improvements	Est. Cost	City	Past Current	
RESURFACING ADA IMPROVEMENTS	\$5,315,000	CHICAGO	3 2020-2024	
RESURFACING ADA IMPROVEMENTS	\$720,000	CHICAGO	3 2020-2024	
RESURFACING ADA IMPROVEMENTS	\$1,885,000	SKOKIE	3 2020-2024	
RESURFACING ADA IMPROVEMENTS	\$2,650,000	PARK RIDGE DES PLAINES	3 2020-2024	
RR INTERCONNECT	\$425,000	CHICAGO	1 2020-2024	
RR INTERCONNECT	\$316,000	CHICAGO	1 2020-2024	
	Improvements RESURFACING ADA IMPROVEMENTS RESURFACING RESURFACING	ImprovementsEst. CostRESURFACING ADA IMPROVEMENTS\$5,315,000RESURFACING ADA IMPROVEMENTS\$720,000RESURFACING ADA IMPROVEMENTS\$1,885,000RESURFACING ADA IMPROVEMENTS\$1,885,000RESURFACING ADA IMPROVEMENTS\$2,650,000RESURFACING ADA IMPROVEMENTS\$2,650,000RESURFACING ADA IMPROVEMENTS\$2,650,000RESURFACING ADA IMPROVEMENTS\$2,650,000RESURFACING ADA IMPROVEMENTS\$2,650,000RESURFACING ADA IMPROVEMENTS\$2,650,000	ImprovementsEst. CostCityRESURFACING ADA IMPROVEMENTS\$5,315,000CHICAGORESURFACING ADA IMPROVEMENTS\$720,000CHICAGORESURFACING ADA IMPROVEMENTS\$1,885,000SKOKIERESURFACING ADA IMPROVEMENTS\$1,885,000SKOKIERESURFACING ADA IMPROVEMENTS\$2,650,000PARK RIDGE DES PLAINESRESURFACING ADA IMPROVEMENTS\$2,650,000PARK RIDGE DES PLAINESRESURFACING ADA IMPROVEMENTS\$2,650,000CHICAGORESURFACING ADA IMPROVEMENTS\$2,650,000CHICAGORESURFACING ADA IMPROVEMENTS\$2,650,000CHICAGO	

		COOR COUNTY		MYP Years		
Route/Street	Location	Improvements	Est. Cost	City	Past	Current
NORTHWEST HWY	AT BRYN MAWR AVE	RR INTERCONNECT	\$110,000	CHICAGO	1	2020-2024
Ν	LL 83 (ELMHURST RD) TO US 12/45 (LEE ST / /ANNHEIM RD) /liles = 2.38	RESURFACING ADA IMPROVEMENTS	\$2,120,000	DES PLAINES	3	2020-2024
Miles Roughness(IRI) 2.38 NOT ACCEPTABL						
	BUSSE HWY TO ILL 43 (HARLEM AVE) /liles = 2.58	RESURFACING ADA IMPROVEMENTS	\$1,990,000	PARK RIDGE NILES	3	2020-2024
Miles Roughness(IRI) 2.58 NOT ACCEPTABL						
	JS 14 (CALDWELL AVE) TO LONG AVE ⁄liles = 1.64	RESURFACING ADA IMPROVEMENTS	\$1,263,000	MORTON GROVE	1	2020-2024
Miles Roughness(IRI) 1.64 NOT ACCEPTABL						
	MARTIN LUTHER KING DR TO COTTAGE GROVE AVE Miles = 0.54	RESURFACING ADA IMPROVEMENTS	\$330,000	CHICAGO	3	2020-2024
Miles Roughness(IRI) 0.54 NOT ACCEPTABL						

					MY	P Years
Route/Street	Location	Improvements	Est. Cost	City	Past	Current
OHIO ST	I-90/94 (KENNEDY EXPWY) TO MICHIGAN AVE Miles = 1.46	RESURFACING ADA IMPROVEMENTS	\$2,260,000	CHICAGO	3	2020-2024
Roadway Information Miles Roughness(1.46 NOT ACCEPT						
OHIO ST	AT N BRANCH CHICAGO RIVER	BRIDGE DECK OVERLAY BRIDGE JOINT REPAIR BRIDGE REPAIR	\$10,700,000	CHICAGO	2	2020-2024
	PRESERVATION PROJECT					
OHIO ST	AT N BRANCH CHICAGO RIVER	P.E. (PHASE II)	\$1,070,000	CHICAGO	1	2019
	PRESERVATION PROJECT					
OHIO ST	AT N BRANCH CHICAGO RIVER	CONSTRUCTION ENGINEERING	\$1,391,000	CHICAGO	1	2020-2024
	PRESERVATION PROJECT					
OLD ARLINGTON HTS RD	ILL 68 (DUNDEE RD) TO ARLINGTON HEIGHTS RD Miles = 0.45	RESURFACING ADA IMPROVEMENTS	\$345,000	ARLINGTON HEIGHTS	3	2020-2024
Miles Roughness(0.45 NOT ACCEPT/	IRI) Rutting AADT Truck Pct NHS ABLE 0.11 2,700 0.0 N					
PALATINE RD	ILL 62 (ALGONQUIN RD) TO E OF ROSELLE RD Miles = 4.83	RESURFACING ADA IMPROVEMENTS	\$2,260,000	BARRINGTON HILLS SOUTH BARRINGTON HOFFMAN ESTATES INVERNESS PALATINE	3	2020-2024
Roadway Information Miles Roughness(4.83 ACCEPTAB						

		COOK COUNTY		
				MYP Years
Route/Street	Location	Improvements	Est. Cost City	Past Current
PALATINE RD	US 14 (NORTHWEST HWY) TO SANDE Miles = 8.12	S RD RESURFACING ADA IMPROVEMENTS	\$7,650,000 PALATINE ARLINGTON HEIGHTS PROSPECT HEIGHTS WHEELING	3 2020-2024
Miles Roughness(8.12 NOT ACCEPT				
PALATINE RD	AT SALT CREEK S OF WINSTON DR	CULVERT REPLACEMENT	\$1,000,000 PALATINE	1 2020-2024
			Structure InformationADTTruck PctStr NumberNH15,50050162653Y	
PALATINE RD SOUTH FRONTAGE RD	NORTH VERDE AVE TO PALATINE RD Miles = 0.75	RESURFACING ADA IMPROVEMENTS	\$370,000 ARLINGTON HEIGHTS	1 2020-2024
Roadway Information Miles Roughness(0.75 NOT ACCEPT		2		
PALATINE RD N FR RD	WILLIAMS DR TO ALISON DR Miles = 0.79	RESURFACING ADA IMPROVEMENTS	\$800,000 PALATINE	3 2020-2024
PALATINE RD N FR RD	WINDSOR DR TO CN RR Miles = 2.50	RESURFACING ADA IMPROVEMENTS	\$1,090,000 ARLINGTON HEIGHTS PROSPECT HEIGHTS WHEELING	3 2020-2024
Roadway InformationMilesRoughness(0.93NOT ACCEPT0.49NOT ACCEPT0.49NOT ACCEPT0.49NOT ACCEPT0.59ACCEPTAB	ABLE 0.05 0.0 I ABLE 0.07 0.0 I ABLE 0.06 0.0 I	2		

MYP Years

						r leais
Route/Street	Location	Improvements	Est. Cost	City	Past	t Current
PALATINE RD S FR RD	E OF US 12 (RAND RD) TO CN RR Miles = 2.88	RESURFACING ADA IMPROVEMENTS	\$1,020,000	ARLINGTON HEIGHTS PROSPECT HEIGHTS WHEELING	2	2020-2024
Roadway InformationMilesRoughness(I0.32NOT ACCEPTA0.99NOT ACCEPTA0.49NOT ACCEPTA0.49NOT ACCEPTA0.59ACCEPTABL	BLE 0.07 0.0 N BLE 0.05 0.0 N BLE 0.06 0.0 N BLE 0.08 0.0 N					
PERSHING RD	US 34 (OGDEN AVE) TO ILL 50 (CICERO AVE) Miles = 3.41	RESURFACING ADA IMPROVEMENTS	\$4,255,000	STICKNEY CICERO LYONS BERWYN	3	2020-2024
Roadway Information Miles Roughness(I 3.41 NOT ACCEPTA						
PERSHING RD	E OF ASHLAND AVE TO W OF WELLS ST Miles = 1.58	RESURFACING ADA IMPROVEMENTS	\$1,860,000	CHICAGO	3	2020-2024
Roadway Information Miles Roughness(I 1.58 NOT ACCEPTA						
PFINGSTEN RD	LAKE COOK RD TO E LAKE AVE Miles = 4.58	RESURFACING ADA IMPROVEMENTS	\$3,200,000	DEERFIELD NORTHBROOK GLENVIEW	3	2020-2024
Roadway Information Miles Roughness(I 4.58 ACCEPTABL						
PLAINFIELD RD	AT WILLOW SPRINGS RD	INTERSECTION IMPROVEMENT ADA IMPROVEMENTS	\$841,000	COUNTRYSIDE	3	2019

					MY	P Years
Route/Street	Location	Improvements	Est. Cost	City	Past	Current
PULASKI RD	DEVON AVE TO BARRY AVE & DIVERSEY AVE TO ILL 64 (NORTH AVE) Miles = 5.69	RESURFACING ADA IMPROVEMENTS	\$2,870,000	CHICAGO	3	2020-2024
Roadway InformationMilesRoughness(II4.14NOT ACCEPTA1.55NOT ACCEPTA	NBLE 0.12 16,932 8.5 N					
PULASKI RD	AT FORD CITY DR	INTERSECTION CONSTRUCTION BRIDGE REMOVAL/DEMOLITION	\$2,675,000	CHICAGO	9	2020-2024
PULASKI RD / CRAWFORD AVE	111TH ST TO 127TH ST Miles = 2.02	RESURFACING ADA IMPROVEMENTS	\$1,717,000	ALSIP CHICAGO	3	2020-2024
Miles Roughness(I 2.02 NOT ACCEPTA						
PULASKI RD / CRAWFORD AVE	I-80 TO GOVERNORS HWY Miles = 4.99	RESURFACING ADA IMPROVEMENTS	\$3,800,000	COUNTRY CLUB HILLS OLYMPIA FIELDS MATTESON	2	2020-2024
Miles Roughness(I 4.99 ACCEPTABL						
RAND RD	AT DES PLAINES RIVER	BRIDGE REPLACEMENT RETAINING WALL ADA IMPROVEMENTS	\$10,530,000	DES PLAINES	12	2020-2024
			Structure Information			ting 4
RAND RD	AT DES PLAINES RIVER	LAND ACQUISITION	\$1,750,000	DES PLAINES	5	2019

		COOK COUNTY				
				A #		P Years
Route/Street	Location DES PLAINES RIVER RD TO US 14 (NORTHWEST HWY) Miles = 0.97	Improvements RESURFACING ADA IMPROVEMENTS	Est. Cost \$750,000	City DES PLAINES		2020-2024
Miles Roughness(0.97 NOT ACCEPT						
RIDGE RD	WINNETKA AVE TO BIRCHWOOD AVE Miles = 1.22	RESURFACING ADA IMPROVEMENTS	\$525,000	WINNETKA WILMETTE	3	2020-2024
Miles Roughness(1.22 NOT ACCEPT/	IRI) Rutting AADT Truck Pct NHS ABLE 0.13 7,009 4.7 N					
RIEGEL RD	S OF LINDEN RD TO HOLBROOK RD Miles = 1.68	RESURFACING ADA IMPROVEMENTS	\$860,000	HOMEWOOD CHICAGO HEIGHTS	3	2020-2024
Roadway Information Miles Roughness(1.68 ACCEPTAB						
SACRAMENTO BLVD	N OF CARROLL AVE TO ROOSEVELT RD Miles = 1.52	RESURFACING ADA IMPROVEMENTS	\$1,100,000	CHICAGO	3	2020-2024
Roadway Information Miles Roughness(1.52 NOT ACCEPT/						
SHERIDAN RD	LAKE COOK RD TO MARY ST	DRAINAGE ADA IMPROVEMENTS	\$2,030,000	GLENCOE	2	2020-2024
SHERIDAN RD	LAKE COOK RD TO MARY ST	LAND ACQUISITION	\$100,000	GLENCOE	2	2020-2024

		COOK COUNTY				
Route/Street	Location	Improvements	Est. Cost	City		P Years
SHERIDAN RD	AT RAVINES 1, 2, 3 & LAKE COOK RD RAVINE	BRIDGE DECK OVERLAY BRIDGE JOINT REPAIR	\$1,500,000	HIGHLAND PARK	3	2020-2024
	PRESERVATION PROJECT					
SHERMER RD	WILLOW RD TO W LAKE AVE Miles = 1.15	RESURFACING ADA IMPROVEMENTS	\$485,000	GLENVIEW	3	2020-2024
Miles Roughness 1.15 NOT ACCEPT						
SOUTH CHICAGO AVE	69TH PL TO STONY ISLAND AVE Miles = 1.62	RESURFACING ADA IMPROVEMENTS	\$1,700,000	CHICAGO	3	2020-2024
Miles Roughness 1.62 NOT ACCEPT						
STATE ST	NCL OF SOUTH CHICAGO HTS TO STEGER RD Miles = 0.91	RESURFACING ADA IMPROVEMENTS	\$620,000	SOUTH CHICAGO HTS	3	2020-2024
Miles Roughness 0.91 ACCEPTAE						
STONY ISLAND AVE	79TH ST TO US 12/20 (95TH ST) Miles = 2.00	ULTRA-THIN BND WR COURSE	\$1,200,000	CHICAGO	1	2019
	PRESERVATION PROJECT					
TORRENCE AVE	CALUMET RIVER TO GRAND CALUMET RIVER Miles = 1.74	RESURFACING ADA IMPROVEMENTS	\$3,450,000	CHICAGO	3	2020-2024
Roadway Information Miles Roughness 1.74 NOT ACCEPT						

					MY	'P Years
Route/Street	Location	Improvements	Est. Cost	City	Past	t Current
TORRENCE AVE	GRAND CALUMET RIVER TO HARDING AVE Miles = 1.40	RESURFACING ADA IMPROVEMENTS	\$1,190,000	BURNHAM CALUMET CITY	3	2020-2024
Roadway InformationMilesRoughness(IF1.40NOT ACCEPTA						
TORRENCE AVE	OVER CSXT RR & IHB RR	BRIDGE REPAIR	\$750,000	BURNHAM	3	2020-2024
TOUHY AVE	ILL 72 (HIGGINS RD) TO US 14 (CALDWELL AVE) Miles = 5.49	RESURFACING ADA IMPROVEMENTS	\$3,060,000	DES PLAINES PARK RIDGE ROSEMONT CHICAGO NILES	3	2020-2024
Roadway InformationMilesRoughness(IF5.49NOT ACCEPTA						
TOUHY AVE	AT N BRANCH CHICAGO RIVER 0.6 MI E OF ILL 43	BRIDGE REPLACEMENT TRAF SIGNAL MODERNIZATION	\$2,900,000	NILES	10	2020-2024
			Structure Information	Pct Str Number		<u>ting</u> 4
TOUHY AVE	US 41 (LINCOLN AVE) TO LAWNDALE AVE Miles = 0.94	RESURFACING ADA IMPROVEMENTS	\$1,375,000	LINCOLNWOOD SKOKIE	3	2020-2024
Miles Roughness(IF 0.94 NOT ACCEPTA						
TOUHY AVE	AT HAMLIN AVE	CHANNELIZATION TRAF SIGNAL INSTALLATION	\$750,000	LINCOLNWOOD	11	2020-2024

					М	YP Years
Route/Street	Location	Improvements	Est. Cost	City	Pas	st Current
TOUHY AVE	AT HAMLIN AVE	LAND ACQUISITION	\$85,000	LINCOLNWOOD	5	2020-2024
VARIOUS	VARIOUS LOCATIONS (ADA RAMPS - S COOK)	ADA IMPROVEMENTS	\$1,000,000		7	2019
VARIOUS	VARIOUS BRIDGES IN DISTRICT ONE	BRIDGE DECK SEALING	\$387,000	JUSTICE LYONS	1	2019
	PRESERVATION PROJECT					
VARIOUS	VARIOUS EXPRESSWAY LOCATIONS	LIGHTING	\$1,372,000	MATTESON CHICAGO WAUKEGAN CRYSTAL LAKE	2	2019
VARIOUS	CENTRAL TRAFFIC MANAGEMENT SYSTEM	MISCELLANEOUS	\$7,982,000		1	2020-2024
VERMONT ST	WESTERN AVE TO ASHLAND AVE	STORM SEWER REPAIR	\$500,000	BLUE ISLAND CALUMET PARK	2	2020-2024
VINCENNES AVE	119TH ST TO 127TH ST Miles = 1.07	RESURFACING ADA IMPROVEMENTS	\$960,000	BLUE ISLAND	3	2020-2024
Roadway InformationMilesRoughnes1.07NOT ACCEP	s(IRI) Rutting AADT Truck Pct NHS					

	COOK COUNTY		
Route/Street Location	Improvements	Est. Cost City	MYP Years Past Current
WASHINGTON BLVD AT DES PLAINES RIVER	BRIDGE REPLACEMENT	\$3,500,000 RIVER FOREST	2 2020-2024
		Structure InformationAADTTruck PctStr Number6,05030160950	NHS Rating N 4
WASHINGTON BLVD AT DES PLAINES RIVER	P.E. (PHASE II)	\$1,000,000 RIVER FOREST	1 2020-2024
WASHINGTON BLVD AT DES PLAINES RIVER	LAND ACQUISITION	\$100,000 RIVER FOREST	1 2020-2024
WAUKEGAN RD ILL 43 (OAKTON ST) TO ILL 21 (MILWAUKEE AVE) Miles = 0.92	RESURFACING ADA IMPROVEMENTS	\$700,000 NILES	2 2020-2024
Roadway InformationMilesRoughness(IRI)RuttingAADTTruck PctNHS0.92NOT ACCEPTABLE0.1011,4458.0N			
WESTERN AVE 127TH ST TO 135TH PL Miles = 0.98	RESURFACING ADA IMPROVEMENTS	\$500,000 BLUE ISLAND	3 2020-2024
Roadway InformationMilesRoughness(IRI)RuttingAADTTruck PctNHS0.98NOT ACCEPTABLE0.158,3007.5Y			
WESTERN AVE AT CAL SAG CHANNEL	BRIDGE REHABILITATION ADA IMPROVEMENTS RR FLAGGER LIGHTING	\$10,703,000 BLUE ISLAND	12 2019
		Structure InformationADTTruck PctStr Number8,30070160777	NHS Rating Y 3

		COOR COUNTY			MYP Years
Route/Street	Location	Improvements	Est. Cost	City	Past Current
WESTERN AVE	AT CAL SAG CHANNEL	BRIDGE PAINTING	\$1,750,000	BLUE ISLAND	1 2020-2024
	PRESERVATION PROJECT				
WESTERN AVE	HUTCHISON RD TO STEGER RD Miles = 5.55	RESURFACING ADA IMPROVEMENTS	\$3,775,000	FLOSSMOOR OLYMPIA FIELDS CHICAGO HEIGHTS PARK FOREST	3 2020-2024
Roadway Information <u>Miles Roughness</u> 5.55 ACCEPTAE	(IRI) Rutting AADT Truck Pct NHS BLE 0.11 11,115 6.6 N				
WILLOW RD	E OF DES PLAINES RIVER TO WATERVIEW DR / PROTECTION PKWY Miles = 0.95	RECONSTRUCTION INTERSECTION IMPROVEMENT LIGHTING NOISE BARRIERS BRIDGE NEW DECK BRIDGE REPAIR ADDITIONAL LANES	\$17,000,000	PROSPECT HEIGHTS GLENVIEW	20 2020-2024
WILLOW RD	E OF DES PLAINES RIVER TO WATERVIEW DR / PROTECTION PKWY	LAND ACQUISITION	\$3,400,000	PROSPECT HEIGHTS GLENVIEW	3 2020-2024
WILLOW RD	E OF DES PLAINES RIVER TO WATERVIEW DR / PROTECTION PKWY	UTILITY ADJUSTMENT	\$500,000	PROSPECT HEIGHTS GLENVIEW	4 2020-2024
WILLOW RD	E OF DES PLAINES RIVER TO WATERVIEW DR / PROTECTION PKWY	CONSTRUCTION ENGINEERING	\$2,000,000	PROSPECT HEIGHTS GLENVIEW	15 2020-2024

					MY	P Years
Route/Street	Location	Improvements	Est. Cost City		Past	Current
WILLOW RD	AT W FORK N BRANCH CHICAGO RIVER	BRIDGE REPLACEMENT SIDEWALKS	\$5,400,000 NORTHBROOK GLENVIEW		2	2020-2024
			Structure InformationAADTTruck PctStr Number32,20090160534	NHS Y	Rat	ing 1
WILLOW RD	AT W FORK N BRANCH CHICAGO RIVER	P.E. (PHASE II)	\$1,000,000 NORTHBROOK GLENVIEW		1	2020-2024
WILLOW RD	AT PFINGSTEN RD	RIGHT TURN LANE ADA IMPROVEMENTS	\$1,100,000 GLENVIEW		3	2020-2024
WILLOW RD	OVER LEHIGH AVE / PATRIOT BLVD & SOO RR	BRIDGE NEW DECK BRIDGE WIDENING RR FLAGGER RETAINING WALL	\$5,949,000 GLENVIEW		14	2020-2024
			Structure Information			
			<u>AADT Truck Pct Str Number</u> 32,200 9 0160533	<u>NHS</u> Y	Rat	<u>ing</u> 1
			32,200 9 0100333		2	+
WILLOW RD	OVER LEHIGH AVE / PATRIOT BLVD & SOO RR	RR FLAGGER RAILROAD ENGINEERING	\$130,000 GLENVIEW		7	2020-2024
WILLOW SPRINGS RD	55TH ST TO ILL 171 (ARCHER AVE) Miles = 4.22	RESURFACING ADA IMPROVEMENTS	\$1,165,000 WILLOW SPRINGS COUNTRYSIDE		3	2020-2024
Roadway InformationMilesRoughness4.22ACCEPTAE						

г

					M	'P Years
Route/Street	Location	Improvements	Est. Cost	City	Pas	t Current
WINNETKA RD	AT SKOKIE RIVER E OF I-94 (EDENS EXPWY)	BRIDGE REHABILITATION ADA IMPROVEMENTS	\$2,150,000	NORTHFIELD	21	2019
			Structure Informatic AADT Truck F	Pct Str Number NH		iting
			8,950 2	0161162 N		4
WOLF RD	ILL 21 (MILWAUKEE AVE) TO N OF HINTZ RD Miles = 2.04	RECONSTRUCTION	\$13,500,000	WHEELING	20	2020-2024
Roadway InformationMilesRoughness(0.50NOT ACCEPT1.54NOT ACCEPT	ABLE 0.21 9,850 2.4 N					
WOLF RD	ILL 21 (MILWAUKEE AVE) TO N OF HINTZ RD	UTILITY ADJUSTMENT	\$110,000	WHEELING	6	2020-2024
WOLF RD	ILL 21 (MILWAUKEE AVE) TO N OF HINTZ RD	CONSTRUCTION ENGINEERING	\$1,300,000	WHEELING	7	2020-2024
WOLF RD	CAMP MCDONALD RD TO EUCLID AVE Miles = 0.52	RESURFACING ADA IMPROVEMENTS	\$300,000	PROSPECT HEIGHTS MOUNT PROSPECT	10	2020-2024
Miles Roughness(0.52 NOT ACCEPT						
WOLF RD	ILL 58 (GOLF RD) TO TOUHY AVE Miles = 2.91	RESURFACING ADA IMPROVEMENTS	\$2,265,000	DES PLAINES	3	2020-2024
Miles Roughness(2.91 NOT ACCEPT						

					MY	'P Years
Route/Street	Location	Improvements	Est. Cost	City	Pas	t Current
WOLF RD	AT WELLERS DITCH	DRAINAGE ADA IMPROVEMENTS BRIDGE DECK OVERLAY RIP RAP RETAINING WALL	\$535,000 D	ES PLAINES	14	2019
WOLF RD	FRANKLIN AVE TO WINTERS DR Miles = 1.33	RESURFACING ADA IMPROVEMENTS	\$586,000 FI	RANKLIN PARK	1	2020-2024
Miles Roughness 1.33 NOT ACCEPT	(IRI) Rutting AADT Truck Pct NHS ABLE 0.15 9,089 10.2 N					
WOLF RD	ILL 38 (ROOSEVELT RD) TO CERMAK RD Miles = 1.02	RESURFACING ADA IMPROVEMENTS	\$870,000 HI	ILLSIDE	3	2020-2024
Miles Roughness 1.02 NOT ACCEPT						
WOLF RD	US 6 (SOUTHWEST HWY) TO 187TH ST Miles = 1.62	RESURFACING ADA IMPROVEMENTS	\$705,000 O	RLAND PARK	2	2020-2024
Roadway Information Miles Roughness 1.12 NOT ACCEPT 0.50 NOT ACCEPT	ABLE 0.16 14,404 8.0 N					
WOLF RD	AT MARLEY CREEK S OF JCT US 6 (SOUTHWEST HWY)	CULVERT REPLACEMENT	\$250,000 O	RLAND PARK	2	2020-2024
			Structure Information AADT Truck Pct 13,400 9	Str Number 0161419		<u>ting</u> OTH

					MY	P Years
Route/Street	Location	Improvements	Est. Cost	City	Past	Current
WOLF RD	AT MARLEY CREEK S OF JCT US 6 (SOUTHWEST HWY)	LAND ACQUISITION	\$20,000	ORLAND PARK	1	2020-2024
WOOD ST	N OF LITTLE CALUMET RIVER TO S OF US 6 (159TH ST)	CONSTRUCTION ENGINEERING	\$6,375,000	BLUE ISLAND RIVERDALE DIXMOOR	1	2020-2024
	ILLINOIS JOBS NOW! PROJECT			HARVEY		

DUPAGE COUNTY

FY 2019-2024

PROPOSED HIGHWAY IMPROVEMENT PROGRAM

		DUPAGE COUNTY		— — — — — —
Route/Street	Location	Improvements	Est. Cost City	MYP Years Past Current
I 55	OVER LEMONT RD	BRIDGE REPLACEMENT	\$11,000,000 WOODRIDGE	12 2020-2024
	ILLINOIS MAJOR BRIDGE PROGRAM PROJECT.			
			Structure InformationAADTTruck PctStr Number147,600120220001	<u>NHS Rating</u> Y 4
I 55	OVER LEMONT RD	P.E. (PHASE II)	\$500,000 WOODRIDGE	2 2019
	ILLINOIS MAJOR BRIDGE PROGRAM PROJECT.			
I 55	OVER LEMONT RD	P.E. (PHASE II)	\$600,000 WOODRIDGE	3 2020-2024
	ILLINOIS MAJOR BRIDGE PROGRAM PROJECT.			
I 55	OVER LEMONT RD	UTILITY ADJUSTMENT	\$100,000 WOODRIDGE	4 2020-2024
	ILLINOIS MAJOR BRIDGE PROGRAM PROJECT.			
I 55	OVER LEMONT RD	CONSTRUCTION ENGINEERING	\$1,620,000 WOODRIDGE	4 2020-2024
	ILLINOIS MAJOR BRIDGE PROGRAM PROJECT.			
I 55	STREAM 0.9 MI E OF CASS AVE	CULVERT REPAIR	\$465,000	3 2020-2024
I 55	AT CLARENDON HILLS RD	BRIDGE REHABILITATION BRIDGE SUPERSTRUCTURE	\$2,000,000	2 2020-2024
			Structure InformationADTTruck PctStr Number2,85040220089	<u>NHS Rating</u> N 4

		DUPAGE COUNTY				
	- I	· · ·				MYP Years
Route/Street	OVER MADISON ST	Improvements BRIDGE SUBSTRUCTURE BRIDGE DECK OVERLAY BRIDGE JOINT REPAIR	Est. Cost \$1,250,000	City WILLOWBROOK		ast Current
			Structure Information ADT Truck 164,000 11	Pct Str Number	NHS Y	Rating 4
I 290	ILL 390 TO GRAND AVE & I-88 TO E OF AUSTIN AVE Miles = 13.22	ULTRA-THIN BND WR COURSE	\$7,000,000	ITASCA ADDISON WOOD DALE ELMHURST HILLSIDE WESTCHESTER BELLWOOD BROADVIEW MAYWOOD FOREST PARK OAK PARK	1	2020-2024
	PRESERVATION PROJECT			CHICAGO		
I 290	AT SALT CREEK	CONSTRUCTION ENGINEERING	\$1,300,000	ADDISON	Ę	5 2019
	ILLINOIS MAJOR BRIDGE PROGRAM PROJECT.					
I 290 US 20	AT EMROY AVE	BRIDGE DECK OVERLAY BRIDGE JOINT REPAIR	\$470,000	ELMHURST	2	2 2019
	PRESERVATION PROJECT					
I 355	I-290 TO ARMY TRAIL RD Miles = 2.75	ULTRA-THIN BND WR COURSE	\$2,500,000	ITASCA ADDISON	-	2020-2024
	PRESERVATION PROJECT					
US 20 LAKE ST	ELGIN-O'HARE EXPWY TO ROSEDALE AVE	P.E. (PHASE I)	\$2,400,000	ROSELLE HANOVER PARK BLOOMINGDALE	1	6 2020-2024

									M	'P Years
Route/St	treet		Loca	tion		Improvements	Est. Cost	City	Pas	t Current
US 20 LAKE ST		AT GARY AV	E			TRAF SIGNAL MODERNIZATION CHANNELIZATION SIGNING (NEW)	\$2,930,000	HANOVER PARK	3	2020-2024
US 20 LAKE ST		AT GARY AV	E			LAND ACQUISITION	\$1,100,000	HANOVER PARK	4	2020-2024
US 20 LAKE ST		W OF SUMMI MEMORIAL T Miles = 3.26		R TO W OF I-35	5 (VETERANS	RESURFACING ADA IMPROVEMENTS	\$3,720,000	ROSELLE BLOOMINGDALE ADDISON	3	2020-2024
	ormation Roughness(IR ACCEPTABLE		AADT 39,521	Truck Pct Nł 7.7	<u>1S</u> 7					
US 20 LAKE ST		N OF MAPLE Miles = 0.64	ст то s с	F CARDINAL S	г	RESURFACING ADA IMPROVEMENTS	\$620,000	ADDISON	3	2020-2024
	ormation Roughness(IR T ACCEPTAE		AADT 35,700	Truck Pct Nł 10.9 l	<u>15</u> N					
US 34 OGDEN AVE		KANE / KEND Miles = 1.94	OALL CO LI	NE TO VILLAGE	GREEN DR	RESURFACING ADA IMPROVEMENTS	\$1,600,000	AURORA	3	2020-2024
	ormation Roughness(IR ACCEPTABLE GOOD		AADT 32,729 36,416	-	<u>15</u> 7 7					
US 34 OGDEN AVE		FRONTENAC Miles = 1.82	ST TO SH	ANDREW DR		RESURFACING ADA IMPROVEMENTS	\$1,765,000	NAPERVILLE AURORA	3	2020-2024
Roadway InfoMilesR1.82A	ormation Roughness(IR ACCEPTABLE	I) Rutting 0.10	AADT 27,766	Truck Pct Nł 3.7	<u>15</u> 7					

T

					M	P Years
Route/Street	Location	Improvements	Est. Cost	City	Pas	t Current
US 34 OGDEN AVE	AT RICKERT DR	INTERSECTION IMPROVEMENT	\$1,500,000	NAPERVILLE	1	2020-2024
US 34 OGDEN AVE	AT ST JOSEPH CREEK 0.3 MI E OF ILL 53	BRIDGE DECK OVERLAY BRIDGE JOINT REPAIR	\$240,000	LISLE	2	2019
	PRESERVATION PROJECT					
US 34 OGDEN AVE	IVANHOE AVE TO E OF ILL 83 (KINGERY HWY) Miles = 6.10	RESURFACING ADA IMPROVEMENTS	\$5,890,000	LISLE DOWNERS GROVE WESTMONT CLARENDON HILLS HINSDALE	3	2020-2024
Roadway Information Miles Roughness 6.10 NOT ACCEPT						
ILL 19 IRVING PARK RD	0.3 MI W OF MITCHELL BLVD TO BAKER DR Miles = 3.40	RESURFACING ADA IMPROVEMENTS	\$2,890,000	SCHAUMBURG ROSELLE ITASCA	3	2020-2024
Roadway Information Miles Roughness	IRI) Rutting AADT Truck Pct NHS					
0.95 NOT ACCEPT						
0.68 NOT ACCEPT	ABLE 0.10 16,000 6.7 Y					
1.77 NOT ACCEPT	ABLE 0.14 15,548 5.0 N					
ILL 19 IRVING PARK RD	BAKER DR TO ILL 83	CRACK & JOINT SEALING	\$250,000	ITASCA WOOD DALE BENSENVILLE	1	2019
	PRESERVATION PROJECT					

		DUPAGE COUNTY				
					M	P Years
Route/Street	Location	Improvements	Est. Cost	City	Pas	t Current
ILL 38 ROOSEVELT RD	E OF TECHNOLOGY BLVD TO WINFIELD RD Miles = 5.00	RESURFACING ADA IMPROVEMENTS RR FLAGGER	\$4,266,000	WEST CHICAGO WINFIELD	3	2020-2024
Roadway InformationMilesRoughness(I5.00ACCEPTABL	RI) Rutting AADT Truck Pct NHS E 0.13 23,076 14.5 Y					
ILL 38 ROOSEVELT RD	AT WINFIELD RD	INTERSECTION RECONSTN	\$6,000,000	WINFIELD	18	2020-2024
ILL 38 ROOSEVELT RD	AT WINFIELD RD	LAND ACQUISITION	\$1,340,000	WINFIELD	9	2020-2024
ILL 38 ROOSEVELT RD	WINFIELD RD TO COUNTY FARM RD Miles = 0.93	WIDENING & RESURFACING	\$2,000,000	WINFIELD WHEATON	2	2020-2024
Roadway Information Miles Roughness(I 0.93 ACCEPTABL						
ILL 38 ROOSEVELT RD	WINFIELD RD TO COUNTY FARM RD	LAND ACQUISITION	\$900,000	WINFIELD WHEATON	1	2019
ILL 38 ROOSEVELT RD	COUNTY FARM RD TO PIERCE AVE Miles = 0.73	RESURFACING	\$577,000	WHEATON	1	2020-2024
Miles Roughness(I 0.73 ACCEPTABL						

		DUPAGE COUNTY		
		Γ		MYP Years
Route/Street	Location	Improvements	Est. Cost City	Past Current
ILL 38 ROOSEVELT RD	AT COUNTY FARM RD	INTERSECTION IMPROVEMENT BRIDGE REPLACEMENT	\$6,950,000 WHEATON	3 2020-2024
				I <u>HS Rating</u> Y 5
ILL 38 ROOSEVELT RD	AT COUNTY FARM RD	LAND ACQUISITION	\$2,600,000 WHEATON WINFIELD	3 2020-2024
ILL 38 ROOSEVELT RD	AT COUNTY FARM RD & WINFIELD RD TO COUNTY FARM RD	CONSTRUCTION ENGINEERING	\$1,350,000 WHEATON WINFIELD	2 2020-2024
ILL 38 N FR RD	AT SALT CREEK 0.3 MI E OF W BUTTERFIELD RD	BRIDGE DECK OVERLAY BRIDGE JOINT REPAIR	\$430,000 ELMHURST	2 2020-2024
	PRESERVATION PROJECT			
ILL 38 ROOSEVELT RD	AT SALT CREEK 0.5 MI W OF ILL 83	BRIDGE DECK OVERLAY BRIDGE JOINT REPAIR	\$1,200,000 ELMHURST	2 2020-2024
	PRESERVATION PROJECT			
ILL 53 ROHLWING RD	SIDNEY AVE TO ST. CHARLES RD Miles = 1.38	RESURFACING ADA IMPROVEMENTS	\$850,000 ADDISON LOMBARD	3 2020-2024
Roadway Information Miles Roughness 1.38 NOT ACCEPT				

		DUPAGE COUNTY					
						MY	P Years
Route/Street	Location	Improvements	Est. Cost	City		Past	Current
ILL 53 COLUMBINE AVE	OVER GREAT NORTHERN TRAIL 0.8 MI S OF ILL 64 (NORTH AVE)	BRIDGE REPLACEMENT	\$4,805,000	LOMBARD		2	2020-2024
			Structure InformationADTTruck Point19,0002		NHS Y	Rat	ting 4
ILL 53 COLUMBINE AVE	OVER GREAT NORTHERN TRAIL 0.8 MI S OF ILL 64 (NORTH AVE)	P.E. (PHASE II)	\$500,000	LOMBARD		1	2019
ILL 53 COLUMBINE AVE	OVER GREAT NORTHERN TRAIL 0.8 MI S OF ILL 64 (NORTH AVE)	LAND ACQUISITION	\$100,000	LOMBARD		1	2019
ILL 53 COLUMBINE AVE	ST. CHARLES RD TO BRYANT AVE Miles = 2.55	RESURFACING ADA IMPROVEMENTS	\$2,465,000	LOMBARD GLEN ELLYN		3	2019
Roadway Information Miles Roughness(I 2.55 ACCEPTABI							
ILL 53 COLUMBINE AVE	AT PARKVIEW BLVD / SURREY LN	CHANNELIZATION TRAF SIGNAL INSTALLATION	\$1,500,000	GLEN ELLYN		11	2020-2024
ILL 53	BRYANT AVE TO S OF PERSHING AVE Miles = 0.50	RESURFACING ADA IMPROVEMENTS	\$485,000	GLEN ELLYN		3	2019
Miles Roughness(1) 0.50 NOT ACCEPT/							

	DUFAGE COUNT				
				MYP Ye	ears
Route/Street Location	Improvements	Est. Cost	City	Past Cu	irrent
ILL 53 S OF PERSHING AVE TO S OF I-88 (RONALD F LINCOLN AVE MEMORIAL HWY) Miles = 3.85	REAGAN RESURFACING ADA IMPROVEMENTS	\$3,720,000	GLEN ELLYN DOWNERS GROVE LISLE	3 20	019
Roadway InformationMilesRoughness(IRI)RuttingAADTTruck PctNHS3.85ACCEPTABLE0.1021,3454.2Y					
ILL 53S OF I-88 (RONALD REAGAN MEMORIAL HWYLINCOLN AVESHORT ST Miles = 1.05) TO RESURFACING ADA IMPROVEMENTS	\$945,000	LISLE	3 2020	0-2024
Roadway InformationMilesRoughness(IRI)RuttingAADTTruck PctNHS1.05NOT ACCEPTABLE0.1626,0035.2Y					
ILL 53SHORT ST TO 59TH STLINCOLN AVEMiles = 1.15	RESURFACING ADA IMPROVEMENTS	\$1,105,000	LISLE	3 2020	0-2024
Roadway InformationMilesRoughness(IRI)RuttingAADTTruck PctNHS1.15ACCEPTABLE0.1328,7995.4Y					
ILL 56NAPERVILLE RD TO ILL 53BUTTERFIELD RDMiles = 2.63	RESURFACING ADA IMPROVEMENTS RR FLAGGER	\$1,401,000	WHEATON	9 20	019
Roadway InformationMilesRoughness(IRI)RuttingAADTTruck PctNHS2.63ACCEPTABLE0.1632,1001.5Y					

		DUPAGE COUNT I				
					MY	P Years
Route/Street	Location	Improvements	Est. Cost	City	Past	Current
ILL 56 BUTTERFIELD RD	W OF ILL 53 TO W OF I-355 & AT ILL 53 Miles = 2.12	RECONSTRUCTION INTERSECTION RECONSTN BRIDGE REHABILITATION ADA IMPROVEMENTS ADDITIONAL LANES NOISE BARRIERS RETAINING WALL	\$25,145,000	DOWNERS GROVE	17	2020-2024
ILL 56 BUTTERFIELD RD	W OF ILL 53 TO W OF I-355 & AT ILL 53	LAND ACQUISITION	\$1,800,000	DOWNERS GROVE	5	2019
ILL 56 BUTTERFIELD RD	W OF ILL 53 TO W OF I-355 & AT ILL 53	UTILITY ADJUSTMENT	\$500,000	DOWNERS GROVE	6	2020-2024
ILL 56 BUTTERFIELD RD	W OF ILL 53 TO W OF I-355 & AT ILL 53	CONSTRUCTION ENGINEERING	\$3,000,000	DOWNERS GROVE	3	2020-2024
ILL 56 BUTTERFIELD RD	AT I-355	BRIDGE DECK REPAIRS BRIDGE DECK WATERPROOFING	\$182,000	DOWNERS GROVE	1	2019
ILL 56 BUTTERFIELD RD Roadway Information <u>Miles Roughness(</u> 0.76 NOT ACCEPT		RESURFACING ADA IMPROVEMENTS RAMP REPAIR	\$1,300,000	DOWNERS GROVE	9	2020-2024
ILL 56 BUTTERFIELD RD Roadway Information Miles Roughness(0.1 MI W OF FAIRFIELD AVE TO 22ND ST Miles = 1.26 IRI) Rutting AADT Truck Pct NHS	RESURFACING ADA IMPROVEMENTS	\$1,900,000	OAK BROOK LOMBARD	3	2020-2024

		DUPAGE COUNTY				
					MY	P Years
Route/Street	Location	Improvements	Est. Cost	City	Past	Current
ILL 56 ILL 83	AT HIGHLAND AVE & AT ILL 56	BRIDGE REPAIR	\$275,000	OAKBROOK TERRACE DOWNERS GROVE	2	2020-2024
ILL 59 SUTTON RD	AT ARMY TRAIL RD	TRAF SIGNAL MODERNIZATION CHANNELIZATION RETAINING WALL NOISE BARRIERS ADA IMPROVEMENTS	\$2,900,000	BARTLETT	2	2020-2024
ILL 59 NELTNOR BLVD	ILL 64 (NORTH AVE) TO ILL 38 (ROOSEVELT RD) Miles = 4.00	RESURFACING ADA IMPROVEMENTS	\$3,765,000	WEST CHICAGO	3	2020-2024
Miles Roughness(1) 4.00 ACCEPTAB						
ILL 59 NELTNOR BLVD	AT JAMES AVE & AT JOLIET ST	TRAF SIGNAL MODERNIZATION INTERSECTION IMPROVEMENT	\$1,000,000	WEST CHICAGO	1	2020-2024
ILL 59 NELTNOR BLVD	AT JAMES AVE & AT JOLIET ST	LAND ACQUISITION	\$100,000	WEST CHICAGO	1	2020-2024
ILL 59 NELTNOR BLVD	FOREST AVE TO GLEN AVE	RETAINING WALL	\$200,000	WEST CHICAGO	2	2020-2024
ILL 59 NELTNOR BLVD	ILL 38 (ROOSEVELT RD) TO BATAVIA RD Miles = 2.29	RESURFACING ADA IMPROVEMENTS	\$2,395,000	WEST CHICAGO WARRENVILLE	3	2020-2024
Roadway Information Miles Roughness(2.29 ACCEPTAB						

-

					M	P Years
Route/Street	Location	Improvements	Est. Cost	City	Pas	t Current
ILL 59	AT GARY'S MILL RD	TRAF SIGNAL INSTALLATION CHANNELIZATION	\$750,000	WEST CHICAGO	1	2020-2024
ILL 59	MCCOY DR TO WILL CO LINE Miles = 2.10	RESURFACING ADA IMPROVEMENTS	\$2,395,000	NAPERVILLE	3	2020-2024
Roadway InformationMilesRoughness(III2.10ACCEPTABL						
ILL 64 NORTH AVE	ILL 59 (NELTNOR BLVD) TO GARY AVE Miles = 4.62	RESURFACING ADA IMPROVEMENTS	\$5,220,000	WEST CHICAGO CAROL STREAM	3	2020-2024
Roadway Information Miles Roughness(III 4.62 ACCEPTABL						
ILL 64 NORTH AVE	GARY AVE TO ILL 53 (ROHLWING RD) Miles = 4.57	RESURFACING ADA IMPROVEMENTS	\$6,600,000	CAROL STREAM GLENDALE HEIGHTS LOMBARD	9	2019
Roadway Information Miles Roughness(II 4.57 ACCEPTABL						
ILL 64	AT I-355	BRIDGE DECK REPAIRS BRIDGE DECK WATERPROOFING	\$107,000	LOMBARD	1	2019
ILL 64 NORTH AVE	VILLA AVE TO COOK CO LINE Miles = 2.49	RESURFACING ADA IMPROVEMENTS	\$2,840,000	VILLA PARK ELMHURST	3	2020-2024
Roadway Information Miles Roughness(IF 2.49 NOT ACCEPTA						

MYP Years

						r ieais
Route/Street	Location	Improvements	Est. Cost	City	Past	t Current
ILL 83 KINGERY HWY	THIRD AVE 1.3 MI N OF I-290 (EISENHOWER EXPWY) TO ILL 171 (ARCHER AVE / 107TH ST)	GUARDRAIL END-SECT REPL MILLED RUMBLE STRIP PAVEMENT MARKING RAMP REPAIR SAFETY IMPROVEMENTS SKIDPROOFING TRAF SIGNAL MODERNIZATION	\$1,630,000	ELMHURST VILLA PARK OAKBROOK TERRACE OAK BROOK WESTMONT HINSDALE CLARENDON HILLS WILLOWBROOK BURR RIDGE ADDISON	1	2020-2024
ILL 83 KINGERY HWY	DITCH AT ILL 38 (WB) RAMP	CULVERT REPLACEMENT DRAINAGE	\$800,000	OAKBROOK TERRACE	3	2020-2024
ILL 83 ILL 171 KINGERY HWY	ILL 56 (BUTTERFIELD RD) TO US 12/45 (96TH ST) PRESERVATION PROJECT	CRACK & JOINT SEALING	\$7,815,000	OAKBROOK TERRACE OAK BROOK WESTMONT HINSDALE CLARENDON HILLS WILLOWBROOK BURR RIDGE	1	2020-2024
ILL 83 KINGERY HWY	AT I-88 PRESERVATION PROJECT	BRIDGE DECK OVERLAY BRIDGE JOINT REPAIR	\$1,800,000	OAK BROOK	2	2020-2024
ILL 83 KINGERY HWY	OVER US 34 (OGDEN AVE) & AT BNSF RR PRESERVATION PROJECT	BRIDGE DECK OVERLAY BRIDGE JOINT REPAIR	\$850,000	HINSDALE	2	2020-2024
ILL 83 KINGERY HWY	DITCH 0.6 MI S OF 91ST ST	CULVERT REPLACEMENT	\$250,000		3	2020-2024

г

					M	YP Years
Route/Street	Location	Improvements	Est. Cost	City	Pas	t Current
ILL 83 KINGERY HWY	AT BLUFF RD	TRAF SIGNAL MODERNIZATION MEDIAN BARRIER	\$600,000		1	2020-2024
22ND ST	W OF ILL 83 TO I-294 (TRI-STATE TOLLWAY) Miles = 2.13	RESURFACING ADA IMPROVEMENTS	\$2,430,000	OAKBROOK TERRACE OAK BROOK	3	2020-2024
Miles Roughness 2.13 NOT ACCEPT						
GARY'S MILL RD	ILL 59 (NELTNOR BLVD) TO ILL 38 (ROOSEVELT RD) Miles = 0.69	RESURFACING ADA IMPROVEMENTS	\$305,000	WEST CHICAGO	2	2020-2024
Miles Roughness 0.69 NOT ACCEPT						
I 55 N FR RD	S ELM ST TO ILL 83 (KINGERY HWY) Miles = 1.66	RESURFACING ADA IMPROVEMENTS	\$775,000	WILLOWBROOK BURR RIDGE	9	2020-2024
I 55 S FR RD	LEMONT RD TO CASS AVE Miles = 2.59	RESURFACING ADA IMPROVEMENTS	\$1,125,000	WOODRIDGE DARIEN	3	2020-2024
Roadway Information Miles Roughness 2.59 NOT ACCEPT						
ILL 56 N FR RD	BOB-O-LINK RD TO BRIARCLIFF RD Miles = 0.15	RESURFACING ADA IMPROVEMENTS	\$70,000		2	2020-2024
Roadway Information Miles Roughness 0.15 N/A	(IRI) Rutting AADT Truck Pct NHS 0.00 0.0 N					

						NAX/	Veere
							P Years
Route/Street	Loca	tion	Improvements	Est. Cost	City	Past	Current
YORK RD	N OF BRUSH HILL RD TO Miles = 0.38	O FR RD N OF I-88	RESURFACING ADA IMPROVEMENTS	\$305,000	ELMHURST OAK BROOK	2	2020-2024
Roadway InformationMilesRoughness0.38NOT ACCEPT		Truck Pct NHS 6.5 N					

KANE COUNTY

FY 2019-2024

PROPOSED HIGHWAY IMPROVEMENT PROGRAM

					M	P Years
Route/Street	Location	Improvements	Est. Cost	City	Pas	t Current
US 20 GRANT HWY	DITCH 1.2 MI S OF I-90 (JANE ADDAMS MEMORIAL TOLLWAY) & HARMONY CREEK AT GETTY RD / MCHENRY CO LINE	CULVERT REPLACEMENT	\$2,500,000	HAMPSHIRE	3	2019
US 20 GRANT HWY	I-90 (JANE ADDAMS MEMORIAL TOLLWAY) TO HIGHLAND WOODS BLVD Miles = 9.21	RESURFACING	\$1,700,000	PINGREE GROVE ELGIN	3	2019
Roadway InformationMilesRoughness(IF5.07ACCEPTABLI4.14ACCEPTABLI	E 0.13 5,202 16.7 Y					
US 20	AT BIG TIMBER RD	INTERSECTION RECONSTN TRAF SIGNAL REPLACEMENT	\$2,000,000		2	2020-2024
US 20	AT BIG TIMBER RD	LAND ACQUISITION	\$200,000		2	2020-2024
US 20 LAKE ST	ILL 47 TO ONTARIOVILLE RD	TRAF SIGNAL INSTALLATION GUARDRAIL END-SECT REPL	\$265,000	PINGREE GROVE ELGIN BARTLETT STREAMWOOD HANOVER PARK	1	2020-2024
US 30	W OF DUGAN RD TO W OF ILL 47	P.E. (PHASE I) P.E. (PHASE II)	\$1,650,000	BIG ROCK SUGAR GROVE	4	2020-2024
US 30	ILL 47 TO ALBRIGHT RD	P.E. (ROW)	\$300,000	MONTGOMERY YORKVILLE	3	2020-2024

					MY	P Years
Route/Street	Location	Improvements	Est. Cost	City	Past	Current
US 30	ILL 47 TO GALENA RD Miles = 3.75	RESURFACING	\$1,275,000	YORKVILLE MONTGOMERY	3	2020-2024
Roadway Information Miles Roughness(I 3.75 ACCEPTABL						
US 30	AT RIVER ST	BRIDGE REPAIR	\$100,000	MONTGOMERY	1	2020-2024
US 30	AT HARVEY RD & AT TREASURE DR / GASTVILLE RD	INTERSECTION IMPROVEMENT TRAF SIGNAL INSTALLATION	\$870,000	OSWEGO	9	2019
ILL 25 ILL 25 A ST CHARLES ST	ILL 72 (HIGGINS RD) TO 0.5 MI N OF STEARNS RD Miles = 7.52	RESURFACING ADA IMPROVEMENTS	\$5,500,000	ELGIN EAST DUNDEE	9	2020-2024
Roadway Information Miles Roughness(I 7.52 ACCEPTABL						
ILL 25 LIBERTY ST	PAGE AVE TO DUNDEE AVE Miles = 0.19	RESURFACING ADA IMPROVEMENTS	\$100,000	ELGIN	3	2020-2024
Roadway Information Miles Roughness(I 0.19 NOT ACCEPTA						
ILL 25	AT MAY LN, CURRIER AVE & SEMINARY RD	CHANNELIZATION CULVERT REPLACEMENT	\$1,800,000		2	2020-2024
ILL 25	AT MAY LN, CURRIER AVE & SEMINARY RD	LAND ACQUISITION	\$300,000		4	2020-2024

				MYP Years
Route/Street	Location	Improvements	Est. Cost Cit	y Past Current
ILL 25 BROADWAY ST	HAZEL AVE TO KENDALL CO LINE Miles = 1.70	RESURFACING	\$1,550,000 AURORA MONTGOMEF	2 2020-2024 RY
Roadway InformationMilesRoughness(1.70ACCEPTAB	I <u>RI) Rutting AADT Truck Pct NHS</u> LE 0.12 10,173 6.1 N			
ILL 31 MAIN ST	AT MILLER RD	CHANNELIZATION LEFT TURN LANES CULVERT REPLACEMENT ADA IMPROVEMENTS	\$2,718,000	11 2019
ILL 31 S EIGHTH ST	STROM DR TO WEST RD (MENTAL HOSPITAL ENT) Miles = 5.64	RESURFACING ADA IMPROVEMENTS	\$2,150,000 WEST DUNDE ELGIN	EE 3 2020-2024
Roadway Information Miles Roughness(5.64 NOT ACCEPT				
ILL 31	AT US 20	BRIDGE REPLACEMENT	\$10,500,000 ELGIN	10 2020-2024
			Structure InformationADTTruck PctStr Number16,60080450017	e <u>r NHS Rating</u> N 4
ILL 31	AT US 20	P.E. (PHASE II)	\$370,000 ELGIN	4 2019
ILL 31	AT US 20	P.E. (PHASE II)	\$550,000 ELGIN	4 2020-2024
ILL 31	AT US 20	LAND ACQUISITION	\$615,000 ELGIN	4 2019

					MYF	P Years
Route/Street	Location	Improvements	Est. Cost	City	Past	Current
ILL 31	AT US 20	CONSTRUCTION ENGINEERING	\$1,200,000	ELGIN	2 2	2020-2024
ILL 31 LA FOX ST	DITCH 2.3 MI S OF US 20	CULVERT REPLACEMENT	\$480,000	SOUTH ELGIN	3 2	2020-2024
ILL 31	WILDROSE SPRING RD TO S OF THIRD ST Miles = 3.85	RESURFACING ADA IMPROVEMENTS	\$1,970,000	ST. CHARLES GENEVA	2 2	2020-2024
Roadway InformationMilesRoughness(I3.77ACCEPTABL0.08ACCEPTABL	E 0.11 11,004 3.5 N					
ILL 31 BATAVIA AVE	S OF FARGO BLVD	CULVERT REPAIR	\$500,000	GENEVA	1 2	2020-2024
ILL 31 BATAVIA AVE	S OF FARGO BLVD	LAND ACQUISITION	\$100,000	GENEVA	1 2	2020-2024
ILL 31 ILL 56 LINCOLN WAY	I-88 (RONALD REAGAN MEMORIAL TOLLWAY) TO ILL 31 Miles = 0.70	RESURFACING	\$400,000	NORTH AURORA	1 2	2020-2024
Roadway Information Miles Roughness(I 0.70 NOT ACCEPTA						

		KANE COUNT P					
							P Years
Route/Street	Location	Improvements	Est. Cost	City		Past	Current
ILL 31 LAKE ST	RATHBONE AVE TO WEBSTER ST / AUCUTT RD Miles = 1.22	RESURFACING	\$850,000	AURORA MONTGOMERY		2	2020-2024
Miles Roughness 1.22 NOT ACCEPT							
ILL 31	OVER BNSF RR S OF CATERPILLAR DR	BRIDGE DECK OVERLAY RR FLAGGER	\$2,116,000			3	2019
	PRESERVATION PROJECT						
ILL 38	OVER UP RR 0.4 MI E OF MEREDITH RD	BRIDGE NEW DECK BRIDGE SUPERSTRUCTURE	\$2,640,000			3	2019
			Structure Informati	on			
			AADT Truck	Pct Str Number	NHS	Ra	ting
			8,950 6	0450009	N		4
ILL 47 US 30	CROSS ST TO S OF GALENA BLVD Miles = 4.28	ADDITIONAL LANES CULVERT REPLACEMENT RECONSTRUCTION	\$61,596,000	SUGAR GROVE YORKVILLE		1	2020-2024
	SAFETEA-LU NATIONAL CORRIDOR INFRASTRUCTURE IM).				
ILL 47 US 30	CROSS ST TO S OF GALENA RD	P.E. (PHASE II)	\$1,800,000	SUGAR GROVE YORKVILLE		2	2019
	SAFETEA-LU NATIONAL CORRIDOR INFRASTRUCTURE IM	IPROVEMENT PROJECT. STATE MATCH REQUIRED).				
ILL 47 US 30	CROSS ST TO S OF GALENA RD	P.E. (PHASE II)	\$5,400,000	SUGAR GROVE YORKVILLE		2	2020-2024
	SAFETEA-LU NATIONAL CORRIDOR INFRASTRUCTURE IN	IPROVEMENT PROJECT. STATE MATCH REQUIRED	D.				

T

												ΜY	P Years
Route	/Street		Loca	tion			Improvements	Est. Co	ost	City	F	Past	Current
ILL 47 US 30		CROSS ST TC) S OF GAI	_ENA BLVD		<u> </u>	CONSTRUCTION ENGINEERING	\$7,800		SUGAR GROVE YORKVILLE		1	2020-2024
		SAFETEA-LU	J NATIONAL	CORRIDOR	INFRASTRUCTUR	RE IMPRO	VEMENT PROJECT. STATE MATCH REQUIR	RED.					
ILL 47		KREUTZER RI TOLLWAY) Miles = 2.16	D TO I-90 (JANE ADDA	MS MEMORIAL	_	RESURFACING ADA IMPROVEMENTS	\$2,600	,000	HUNTLEY		1	2020-2024
Roadway <u>Miles</u> 2.16	Information Roughness(IR ACCEPTABLE) Rutting 0.20	AADT 25,200	Truck Pct 11.5	NHS Y								
ILL 47 US 20 ILL 72		I-90 (JANE AD ILLINOIS PRAI Miles = 13.50			LLWAY) TO		RESURFACING	\$4,300		PINGREE GROVE LILY LAKE		9	2020-2024
Roadway Miles 13.50	Information Roughness(IR ACCEPTABLE		AADT 10,133	Truck Pct 11.2	NHS Y								
ILL 47		AT PLATO RD	1				INTERSECTION RECONSTN	\$3,040	,000			11	2019
ILL 47		AT MAIN ST S	OF ELBU	RN			INTERSECTION IMPROVEMENT TRAF SIGNAL INSTALLATION BRIDGE REPLACEMENT	\$8,100	,000			11	2019
		LOCAL FINA	NCIAL PART	TICIPATION R	EQUIRED.								
								Structure In <u>AADT</u> 8,300 2,600	formation Truck Pc 23 24		NHS Y Y		<u>ting</u> DTH 4
ILL 47		AT MAIN ST S	OF ELBU	RN			CONSTRUCTION ENGINEERING	\$500	,000			4	2020-2024

	KANE COUNTY						
							P Years
Route/Street	Location	Improvements	Est. Cost	City	I	Past	Current
ILL 47	SEAVEY RD TO BASELINE RD / KENDALL CO LINE Miles = 7.50	RESURFACING	\$2,550,000	SUGAR GROVE		3	2020-2024
Roadway InformationMilesRoughness7.50ACCEPTA	s(IRI) Rutting AADT Truck Pct NHS BLE 0.14 17,694 17.2 Y						
ILL 47	AT I-88 (RONALD REAGAN MEMORIAL TOLLWAY)	INTERCHANGE RECONSTRUCTN	\$3,590,000			6	2020-2024
	SAFETEA-LU NATIONAL CORRIDOR INFRASTRUCTURE IM	PROVEMENT PROJECT. STATE MATCH REQUI	RED.				
ILL 56	AT HANKES RD	BRIDGE REPLACEMENT REPROFILING	\$12,500,000			8	2019
	ILLINOIS MAJOR BRIDGE PROGRAM PROJECT.						
			Structure Information	n			
			AADT Truck P		NHS	Rat	_
			4,000 3	0450081	N	4	
			4,000 3	0453073	N	6	j
ILL 56	AT HANKES RD	UTILITY ADJUSTMENT	\$150,000			8	2019
	ILLINOIS MAJOR BRIDGE PROGRAM PROJECT.						
ILL 56	AT HANKES RD	CONSTRUCTION ENGINEERING	\$900,000			8	2019
	ILLINOIS MAJOR BRIDGE PROGRAM PROJECT.						
ILL 56	AT HANKES RD	CONSTRUCTION ENGINEERING	\$900,000			1	2020-2024
	ILLINOIS MAJOR BRIDGE PROGRAM PROJECT.						

					MYP	Years
Route/Street	Location	Improvements	Est. Cost	City	Past	Current
ILL 56 ILL 31 STATE ST	I-88 TO RIVER ST & E OF DOWEN DR / WAGNER RD TO INDIAN CREEK Miles = 1.46 RESURFACING ADA IMPROVEMENTS		\$500,000	NORTH AURORA AURORA	2 2	020-2024
Roadway Information Miles Roughness(I 1.07 NOT ACCEPTA 0.39 NOT ACCEPTA	ABLE 0.14 19,285 3.2 Y					
ILL 64 NORTH AVE	E OF ILL 47 TO E OF RANDALL RD Miles = 7.96 <i>PRESERVATION PROJECT</i>	RESURFACING	\$2,400,000	LILY LAKE CAMPTON HILLS ST. CHARLES	1	2019
Roadway InformationMilesRoughness(I7.96ACCEPTABL						
ILL 64 MAIN ST	15TH ST TO KAUTZ RD Miles = 3.71	RESURFACING ADA IMPROVEMENTS	\$2,550,000	ST. CHARLES	3 2	020-2024
Roadway Information Miles Roughness(I 3.71 ACCEPTABI						
ILL 72	DEKALB CO LINE TO ILL 47 Miles = 6.98	RESURFACING ADA IMPROVEMENTS	\$2,500,000	HAMPSHIRE PINGREE GROVE	2 2	020-2024
Roadway InformationMilesRoughness(I6.98ACCEPTABL						

					MYF	P Years
Route/Street	Location	Improvements	Est. Cost	City	Past	Current
ILL 72 OAK KNOLL DR	AT STATE ST / GETZELMAN RD	INTERSECTION RECONSTN DRAINAGE ADA IMPROVEMENTS CULVERT REPLACEMENT CULVERT (NEW)	\$3,105,000	HAMPSHIRE	7	2020-2024
ILL 72 OAK KNOLL DR	AT STATE ST / GETZELMAN RD	P.E. (PHASE II)	\$400,000	HAMPSHIRE	2	2019
ILL 72 OAK KNOLL DR	AT STATE ST / GETZELMAN RD	P.E. (PHASE II)	\$200,000	HAMPSHIRE	1 :	2020-2024
FOOTHILL RD	RANDALL RD TO AIRLITE ST Miles = 0.67	RESURFACING	\$350,000	ELGIN	1 3	2020-2024
Roadway Information Miles Roughness(I 0.67 ACCEPTABL	RI) Rutting AADT Truck Pct NHS E 0.12 0.0 N					
GALENA BLVD	ILL 47 TO W OF CANTERBURY AVE Miles = 3.31	RESURFACING	\$1,670,000	SUGAR GROVE AURORA	3 2	2020-2024
Roadway Information Miles Roughness(I 3.31 ACCEPTABL						
MCLEAN BLVD	SPRING ST TO S LANCASTER CIRCLE Miles = 1.05	RESURFACING ADA IMPROVEMENTS	\$750,000	SOUTH ELGIN	2 3	2020-2024
Roadway Information Miles Roughness(I 1.05 ACCEPTABL						

LAKE COUNTY

FY 2019-2024

PROPOSED HIGHWAY IMPROVEMENT PROGRAM

					MY	P Years
Route/Street	Location	Improvements	Est. Cost	City	Past	Current
US 12 RAND RD	AT NIPPERSINK LAKE CHANNEL	BRIDGE DECK OVERLAY BRIDGE JOINT REPAIR	\$1,705,000	FOX LAKE	4	2019
	PRESERVATION PROJECT					
US 12 RAND RD	AT PISTAKEE LAKE CHANNEL	BRIDGE DECK OVERLAY BRIDGE JOINT REPAIR	\$750,000	FOX LAKE	2	2019
	PRESERVATION PROJECT					
US 12 RAND RD	AT FISH CREEK 0.7 MI N OF ILL 120 (NB)	BRIDGE REPLACEMENT	\$1,000,000	VOLO	2	2020-2024
			Structure Information AADT Truck F 12,050 7		Rat	
US 12 ILL 53 RAND RD	ELA RD TO ILL 58 (GOLF RD)	CRACK & JOINT SEALING	\$700,000	DEER PARK LAKE ZURICH KILDEER PALATINE ARLINGTON HEIGHTS PROSPECT HEIGHTS MOUNT PROSPECT DES PLAINES	1	2019
	PRESERVATION PROJECT					
US 14 NORTHWEST HWY	MCHENRY CO LINE TO HART RD Miles = 2.81	RESURFACING ADA IMPROVEMENTS	\$1,970,000	LAKE BARRINGTON BARRINGTON	3	2020-2024
Miles Roughness(I 2.81 ACCEPTABL	RI) Rutting AADT Truck Pct NHS LE 0.09 25,045 7.9 Y					
US 14 NORTHWEST HWY	AT CUBA RD	TRAF SIGNAL INSTALLATION RR INTERCONNECT	\$1,000,000	LAKE BARRINGTON	1	2020-2024

					M	YP Years
Route/Street	Location	Improvements	Est. Cost	City	Pas	t Current
US 14 NORTHWEST HWY	AT CUBA RD	LAND ACQUISITION	\$20,000	LAKE BARRINGTON	1	2020-2024
US 41 SKOKIE HWY	N OF ILL 173 TO S OF W WESTLEIGH RD	CULVERT REPLACEMENT CULVERT REPAIR	\$1,000,000	WADSWORTH	3	2020-2024
US 41 SKOKIE HWY	DORCHESTER AVE TO N OF ILL 120 (BELVIDERE RD) Miles = 1.08	RESURFACING ADA IMPROVEMENTS	\$850,000	GURNEE PARK CITY	9	2020-2024
Miles Roughness(IF 1.08 NOT ACCEPTA						
US 41 SKOKIE HWY	ILL 120 (BELVIDERE RD) TO ILL 176 (ROCKLAND RD) Miles = 4.91	RESURFACING RR FLAGGER	\$5,061,000	NORTH CHICAGO LAKE BLUFF WAUKEGAN PARK CITY	3	2019
Roadway Information <u>Miles Roughness(IF</u> 4.91 ACCEPTABL						
US 41 SKOKIE HWY	0.5 MI N OF ILL 176 (ROCKLAND RD)	DRAINAGE STORM SEWER (NEW) GRADING	\$1,500,000	NORTH CHICAGO	3	2020-2024
US 41 SKOKIE HWY	0.5 MI N OF ILL 176 (ROCKLAND RD)	LAND ACQUISITION	\$400,000	NORTH CHICAGO	3	2020-2024
US 41 SKOKIE HWY	AT ILL 176 (ROCKLAND RD) (PS #37)	PUMP STATION STORM SEWER (NEW)	\$6,800,000	LAKE BLUFF	10	2020-2024

					M	YP Years
Route/Street	Location	Improvements	Est. Cost	City	Pas	t Current
US 41 SKOKIE HWY	AT ILL 176 (ROCKLAND RD)	RR FLAGGER	\$50,000	LAKE BLUFF	3	2020-2024
US 41 SKOKIE HWY Roadway Information <u>Miles Roughness</u> 6.88 ACCEPTAE		RESURFACING ADA IMPROVEMENTS	\$7,212,000	LAKE FOREST LAKE BLUFF HIGHLAND PARK	3	2019
US 41 SKOKIE HWY	AT DEERPATH RD	PUMP STATION DRAINAGE UTILITY ADJUSTMENT RETAINING WALL	\$9,080,000	LAKE FOREST	21	2020-2024
US 41 SKOKIE HWY	AT DEERPATH RD	LAND ACQUISITION	\$220,000	LAKE FOREST	3	2019
US 41 SKOKIE HWY	AT UP RR S OF ILL 60 (TOWNLINE RD)	DRAINAGE STORM SEWER (NEW) STORM SEWER INSPECTION	\$5,000,000	LAKE FOREST	2	2020-2024
US 41 SKOKIE HWY	AT UP RR S OF ILL 60 (TOWNLINE RD)	P.E. (PHASE II)	\$1,000,000	LAKE FOREST	1	2019
US 41 SKOKIE HWY	W PARK AVE TO CHANTILLY BLVD Miles = 1.88	RESURFACING ADA IMPROVEMENTS	\$1,490,000	HIGHLAND PARK	3	2020-2024
Roadway Information Miles Roughness 1.88 ACCEPTAR						

		LARE COUNTY				
					MY	'P Years
Route/Street	Location	Improvements	Est. Cost	City	Pas	t Current
US 41 SKOKIE HWY	S OF CHANTILLY BLVD TO LAKE COOK RD & RAMPS AT CLAVEY RD & SKOKIE VALLEY RD Miles = 1.82	RESURFACING ADA IMPROVEMENTS RAMP REPAIR	\$1,670,000	HIGHLAND PARK	3	2019
Roadway Information Miles Roughness(I 0.97 ACCEPTABL						
US 45 LAKE ST	AT ILL 173 (ROSECRANS RD)	INTERSECTION RECONSTN CHANNELIZATION	\$2,095,000		7	2020-2024
US 45 LAKE ST	AT ILL 173 (ROSECRANS RD)	LAND ACQUISITION	\$100,000		6	2019
US 45 MILBURN BYP	N OF MILBURN RD TO N OF GRASS LAKE RD	CONSTRUCTION ENGINEERING	\$500,000	OLD MILL CREEK	1	2019
US 45 LAKE ST	S OF MILBURN BYP TO N OF ILL 132	P.E. (PHASE II)	\$1,354,000	OLD MILL CREEK LINDENHURST	4	2020-2024
US 45 LAKE ST	WOODLAWN DR TO ILL 83 Miles = 1.73	RESURFACING ADA IMPROVEMENTS	\$1,660,000	MUNDELEIN	3	2020-2024
Roadway Information Miles Roughness(I 1.73 ACCEPTABL	RI) Rutting AADT Truck Pct NHS E 0.11 26,847 4.1 Y					
US 45 ILL 83 OLDE HALF DAY RD	ILL 60 (TOWNLINE RD) TO ILL 22 (HALF DAY RD)	LAND ACQUISITION	\$3,500,000	MUNDELEIN INDIAN CREEK VERNON HILLS LINCOLNSHIRE	10	2020-2024

					MY	P Years
Route/Street	Location	Improvements	Est. Cost	City	Past	Current
ILL 21 US 45 MILWAUKEE AVE	US 41 (SKOKIE HWY) TO N OF WASHINGTON ST, CHURCH ST TO ILL 60, & GLENVIEW RD TO HARTS RD	CRACK & JOINT SEALING	\$850,000	GURNEE LIBERTYVILLE VERNON HILLS LINCOLNSHIRE RIVERWOODS BUFFALO GROVE GLENVIEW NILES CHICAGO	1	2019
ILL 21 MILWAUKEE AVE	FINSTAD DR TO CHURCH ST Miles = 1.02	RESURFACING ADA IMPROVEMENTS RR FLAGGER	\$350,000	LIBERTYVILLE	2	2020-2024
Roadway Information Miles Roughness(1.02 NOT ACCEPT						
ILL 21 MILWAUKEE AVE	DITCH 1.4 MI N OF ILL 22	CULVERT REPLACEMENT ADA IMPROVEMENTS	\$250,000	VERNON HILLS	3	2019
ILL 22 HALF DAY RD	QUENTIN RD TO W OF ILL 83 (MUNDELEIN RD) Miles = 3.52	ADDITIONAL LANES RECONSTRUCTION CULVERT REPLACEMENT RETAINING WALL	\$46,000,000	KILDEER LONG GROVE	18	2020-2024
ILL 22 HALF DAY RD	QUENTIN RD TO W OF ILL 83 (MUNDELEIN RD)	UTILITY ADJUSTMENT	\$1,000,000	KILDEER LONG GROVE	7	2020-2024
ILL 22 HALF DAY RD	QUENTIN RD TO W OF ILL 83 (MUNDELEIN RD)	CONSTRUCTION ENGINEERING	\$5,200,000	KILDEER LONG GROVE	14	2020-2024

		LAKE COUNT I				
					MYP	Years
Route/Street	Location	Improvements	Est. Cost	City	Past	Current
ILL 22	E OF OLD MCHENRY RD TO E OF STONEHAVEN DR Miles = 1.11	RESURFACING ADA IMPROVEMENTS	\$680,000	LONG GROVE	3 2	020-2024
Roadway Information Miles Roughness(II 1.11 NOT ACCEPTA						
ILL 22 HALF DAY RD	US 45 / ILL 21 (MILWAUKEE AVE) TO LAKESIDE DR Miles = 2.48	RESURFACING ADA IMPROVEMENTS	\$1,960,000	LINCOLNSHIRE BANNOCKBURN	3 2	020-2024
Roadway Information Miles Roughness(II 2.48 NOT ACCEPTA						
ILL 43 WAUKEGAN RD	US 41 (SKOKIE HWY) TO S OF MCGAW RD / PULASKI DR Miles = 1.12	RESURFACING ADA IMPROVEMENTS	\$890,000	PARK CITY WAUKEGAN	3 2	020-2024
Miles Roughness(II 1.12 ACCEPTABL						
ILL 43 WAUKEGAN RD	AT ILLINOIS 120 (BELVIDERE RD)	BRIDGE DECK OVERLAY BRIDGE JOINT REPAIR	\$765,000	WAUKEGAN	2 2	020-2024
	PRESERVATION PROJECT					
ILL 43 WAUKEGAN RD	MARTIN LUTHER KING DR TO TALBOT AVE Miles = 2.15	RESURFACING ADA IMPROVEMENTS	\$2,495,000	NORTH CHICAGO	3 2	020-2024
Miles Roughness(II 2.15 ACCEPTABL						

						LARE COUNTY				
									MY	P Years
Route	e/Street		Locat	tion		Improvements	Est. Cost	City	Past	Current
ILL 43 WAUKEG	AN RD	NORTH AVE T Miles = 1.70	O N OF KA	TES RD		RESURFACING	\$737,000	DEERFIELD	1	2020-2024
Roadway <u>Miles</u> 1.70	Information Roughness(I ACCEPTABI		AADT 19,850	Truck Pct N 3.2	HS N					
ILL 53		AT OLD HICKS	S RD			CHANNELIZATION	\$1,359,000	LONG GROVE	11	2019
ILL 59		ILL 132 (GRAN Miles = 3.87	ID AVE) TC) LONGWOOD	DR	RESURFACING ADA IMPROVEMENTS	\$2,035,000	FOX LAKE	3	2020-2024
Roadway <u>Miles</u> 3.87	Information Roughness(I ACCEPTABI	RI) Rutting _E 0.13	AADT 12,347	Truck Pct N 5.2	HS Y					
ILL 59		DITCH AT SIG HONEY LAKE				CULVERT REPLACEMENT CULVERT REPAIR	\$500,000	NORTH BARRINGTON	3	2019
ILL 60 ILL 83		ILL 120 (BELV Miles = 6.86	IDERE RD)	TO ILL 176		RESURFACING ADA IMPROVEMENTS	\$2,410,000	VOLO ROUND LAKE ROUND LAKE PARK	3	2020-2024
Roadway <u>Miles</u> 6.86	Information Roughness(I ACCEPTABI		AADT 15,505	Truck Pct N 9.0	HS Y					
ILL 60		AT WILSON R	D			INTERSECTION IMPROVEMENT	\$950,000		9	2020-2024
ILL 60		AT WILSON R	D			LAND ACQUISITION	\$500,000		9	2019

					M	'P Years
Route/Street	Location	Improvements	Est. Cost	City	Pas	t Current
ILL 60	AT FREMONT CENTER RD	TRAF SIGNAL INSTALLATION CHANNELIZATION	\$1,350,000	·	2	2019
	IDOT PARTICIPATION IN PROJECT.					
ILL 60 ILL 83	ILL 176 TO 0.1 MI E OF CN RR Miles = 3.03	RESURFACING ADA IMPROVEMENTS RR FLAGGER	\$1,082,000	MUNDELEIN LONG GROVE	3	2020-2024
Roadway Information Miles Roughness(3.03 ACCEPTAB						
ILL 60 TOWN LINE RD	RIVERWOODS RD TO US 41 (SKOKIE HWY) Miles = 2.24	RESURFACING ADA IMPROVEMENTS	\$2,205,000	LAKE FOREST METTAWA	3	2020-2024
Roadway Information Miles Roughness(2.24 NOT ACCEPT						
ILL 83 BARRON BLVD	PETITE LAKE RD TO ILL 120 (BELVIDERE RD)	P.E. (PHASE II)	\$8,500,000	LAKE VILLA ROUND LAKE BEACH GRAYSLAKE	8	2020-2024
ILL 83 BARRON BLVD	N OF BRETONS DR TO N OF PETERSON RD Miles = 7.78	RESURFACING ADA IMPROVEMENTS RR FLAGGER	\$4,085,000	LAKE VILLA ROUND LAKE BEACH GRAYSLAKE	3	2020-2024
Roadway InformationMilesRoughness(7.78ACCEPTAB						

					LARE COUNTI				
								MY	'P Years
Route/Street		Loca	ation		Improvements	Est. Cost	City	Pas	t Current
ILL 83 ILL 137 BARRON BLVD	RD (STAGE 1 Miles = 1.14	B)		7 & AT ATKINSON	INTERSECTION RECONSTN RECONSTRUCTION NEW CONSTRUCTION ADA IMPROVEMENTS ECT HAS A SHORTFALL FOR CONSTRUCTION).	\$6,400,000	GRAYSLAKE	18	2020-2024
Roadway Information Miles Roughness(I 0.57 ACCEPTABL 0.32 GOOD 0.25 NOT ACCEPTA	E 0.13 0.12	AADT 5,539 13,400 3,200	<u>Truck Pct</u> 11.8 3.9 13.4	NHS Y N N					
ILL 83 BARRON BLVD	ILL 120 (BEL\ RD	/IDERE RD)) TO ILL 13	7 & AT ATKINSON	CONSTRUCTION ENGINEERING	\$2,000,000	GRAYSLAKE	1	2020-2024
ILL 83 IVANHOE RD	N OF WINCH Miles = 1.66	ESTER RD	TO ILL 60		RESURFACING ADA IMPROVEMENTS	\$585,000	MUNDELEIN	3	2020-2024
Roadway Information Miles Roughness(I 1.66 GOOD	RI) Rutting 0.12	AADT 11,100	Truck Pct 6.8	NHS Y					
ILL 83 IVANHOE RD	AT WINCHES	STER RD			TRAF SIGNAL INSTALLATION CHANNELIZATION	\$1,050,000		2	2020-2024
	IDOT PART	ICIPATION I	N PROJECT.						
ILL 83 IVANHOE RD	AT WINCHES	STER RD			LAND ACQUISITION	\$200,000		2	2019
	IDOT PART	ICIPATION I	N PROJECT.						

		LARE COUNTY					
					Γ	MYP	Years
Route/Street	Location	Improvements	Est. Cost	City	Pa	ast	Current
ILL 83 LAKE ST	US 45 TO N BUFFALO GROVE RD Miles = 5.82	RESURFACING ADA IMPROVEMENTS	\$4,525,000	LONG GROVE BUFFALO GROVE MUNDELEIN	9) 2	2020-2024
Roadway Information Miles Roughness(5.82 ACCEPTAB							
ILL 120 BELVIDERE RD	MCHENRY CO LINE TO E OF ILL 60 Miles = 2.61	RESURFACING ADA IMPROVEMENTS	\$2,065,000	VOLO	3	3 2	2020-2024
Roadway Information Miles Roughness(2.61 ACCEPTAB	I <mark>RI) Rutting AADT Truck Pct NHS</mark> ILE 0.10 22,241 8.5 Y						
ILL 120 BELVIDERE RD	AT DES PLAINES RIVER	BRIDGE NEW DECK	\$2,500,000	GURNEE	3	3 2	2020-2024
			Structure Informatio				
			AADT Truck F			Ratii	ng
			18,300 6	0490044	Y	5	
			18,300 6	0490045	Y	5	
			18,500 9	0490046	Y	4	
			18,500 9	0490047	Y	4	
ILL 120 BELVIDERE RD	AT O'PLAINE RD	TRAF SIGNAL MODERNIZATION CHANNELIZATION	\$1,000,000	GURNEE	4	1 2	2020-2024
ILL 120 BELVIDERE RD	AT O'PLAINE RD	LAND ACQUISITION	\$500,000	GURNEE	4	Ļ	2019
ILL 120	AT VARIOUS BRIDGES NEAR US 41 (WORKZONE SAFETY)	MISCELLANEOUS	\$250,000	WAUKEGAN PARK CITY	2	2	2019

					MY	P Years
Route/Street	Location	Improvements	Est. Cost	City	Past	Current
ILL 120 BELVIDERE RD	OVER US 41 (SKOKIE HWY), OLD SKOKIE RD, UP RR, CP RR, CMSTP&P RR, GREENLEAF AVE, & US 41 TO KNIGHT AVE	CONSTRUCTION ENGINEERING	\$1,250,000	WAUKEGAN PARK CITY	2	2019
ILL 120 BELVIDERE ST	KNIGHT AVE TO MARKET ST / PERSHING RD Miles = 2.71	RESURFACING ADA IMPROVEMENTS	\$2,245,000	WAUKEGAN	3	2020-2024
Roadway Information Miles Roughness(IF 2.71 NOT ACCEPTA						
ILL 131 GREEN BAY RD	29TH ST TO PROPOSED KENOSHA RD	INTERSECTION RECONSTN	\$3,000,000	BEACH PARK	4	2020-2024
ILL 131 GREEN BAY RD	S OF ILL 132 (GRAND AVE) TO EJ & E RR Miles = 5.42	RESURFACING ADA IMPROVEMENTS	\$4,349,000	WAUKEGAN NORTH CHICAGO	3	2020-2024
Roadway InformationMilesRoughness(IF5.42ACCEPTABL						
ILL 132 GRAND AVE	DRY LAND BRIDGE E OF CEDAR LAKE RD	BRIDGE REPLACEMENT RR FLAGGER ADA IMPROVEMENTS	\$6,957,000	LAKE VILLA	9	2020-2024

		LARE COUNT				
					M	P Years
Route/Street	Location	Improvements	Est. Cost	City	Pas	t Current
ILL 132 GRAND AVE	W OF SHEEHAN DR TO MUNN RD Miles = 0.80	BRIDGE REPLACEMENT CULVERT REPLACEMENT WIDENING & RESURFACING NEW MEDIAN LEFT TURN LANES CURB AND GUTTER DRAINAGE RESURFACING ADA IMPROVEMENTS	\$15,000,000	LINDENHURST LAKE VILLA	3	2020-2024
Miles Roughness(I 0.80 NOT ACCEPTA						
ILL 132 GRAND AVE	DEEP LAKE RD TO MUNN RD (DRY LAND BRIDGE)	CONSTRUCTION ENGINEERING	\$1,900,000	LINDENHURST	3	2020-2024
ILL 132 GRAND AVE	MUNN RD TO DEERPATH DR Miles = 1.66	WIDENING & RESURFACING TRAF SIGNAL MODERNIZATION ADA IMPROVEMENTS	\$13,889,000	LINDENHURST	9	2019
Miles Roughness(I 1.66 NOT ACCEPTA						
ILL 132 GRAND AVE	MUNN RD TO DEERPATH DR	UTILITY ADJUSTMENT	\$70,000	LINDENHURST	1	2019
ILL 132 GRAND AVE	MUNN RD TO DEERPATH DR	CONSTRUCTION ENGINEERING	\$1,550,000	LINDENHURST	2	2019
ILL 132 GRAND AVE	MUNN RD TO DEERPATH DR	CONSTRUCTION ENGINEERING	\$500,000	LINDENHURST	2	2020-2024

					MY	P Years
Route/Street	Location	Improvements	Est. Cost	City	Past	Current
ILL 137 SHERIDAN RD	RUSSELL RD TO JOE FAVERO DR Miles = 7.51	RESURFACING ADA IMPROVEMENTS	\$5,250,000	WINTHROP HARBOR ZION BEACH PARK WAUKEGAN	3	2020-2024
Roadway InformationMilesRoughness(IF7.51ACCEPTABL						
ILL 137 SHERIDAN RD	BULL CREEK 0.2 MI S OF WADSWORTH RD	CULVERT REPLACEMENT	\$5,000,000	BEACH PARK	2	2020-2024
ILL 137 SHERIDAN RD	BULL CREEK 0.2 MI S OF WADSWORTH RD	LAND ACQUISITION	\$10,000	BEACH PARK	1	2019
ILL 137 AMSTUTZ EXPWY	JOE FAVERO DR TO ILL 120 (BELVIDERE ST) Miles = 2.41	RESURFACING ADA IMPROVEMENTS	\$2,720,000	WAUKEGAN	3	2020-2024
Roadway InformationMilesRoughness(IF2.41ACCEPTABL						
ILL 137 GENESEE ST	BELVIDERE ST TO BUCKLEY RD Miles = 3.46	RESURFACING ADA IMPROVEMENTS PEDESTRIAN SIGNALS RR FLAGGER	\$2,850,000	WAUKEGAN NORTH CHICAGO	2	2020-2024
Roadway Information Miles Roughness(IF 3.46 ACCEPTABL						

					MY	P Years
Route/Street	Location	Improvements	Est. Cost	City	Past	Current
ILL 137 BUCKLEY RD	W OF FRONTENAC ST TO ILL 137 (BUCKLEY RD) Miles = 1.83	RESURFACING ADA IMPROVEMENTS RR FLAGGER	\$1,980,000	NORTH CHICAGO	3	2020-2024
Roadway InformationMilesRoughness1.83ACCEPTAN						
ILL 137 BUCKLEY RD	ILL 83 TO O'PLAINE RD	CRACK & JOINT SEALING	\$250,000	GREEN OAKS LIBERTYVILLE GRAYSLAKE	1	2019
	PRESERVATION PROJECT					
ILL 137 BUCKLEY RD	ILL 83 (IVANHOE RD) TO PETERSEN RD	P.E. (PHASE II)	\$2,510,000	LIBERTYVILLE GRAYSLAKE	6	2020-2024
ILL 173	E OF WINDSOR DALGAARD JR DR TO ORCHARD ST Miles = 1.48	RESURFACING ADA IMPROVEMENTS	\$505,000		2	2020-2024
Roadway InformationMilesRoughness1.48ACCEPTAN						
ILL 173	AT LAKE AVE	SIGNAL TIMING/PROGRESSION CHANNELIZATION TRAF SIGNAL INSTALLATION	\$1,520,000		11	2020-2024
ILL 173 ROSECRANS RD	W OF ILL 59 TO E OF US 41	P.E. (PHASE II)	\$5,000,000	ANTIOCH OLD MILL CREEK	4	2020-2024
ILL 173 ROSECRANS RD	AT GRIMM RD	LEFT TURN LANES	\$1,000,000	ANTIOCH	1	2020-2024

				MY	'P Years
Route/Street Location	Improvements	Est. Cost	City	Pas	t Current
ILL 173 AT GRIMM RD ROSECRANS RD	LAND ACQUISITION	\$250,000	ANTIOCH	1	2020-2024
ILL 173 BROWN AVE TO HUNT CLUB RD ROSECRANS RD Miles = 5.12	RESURFACING ADA IMPROVEMENTS	\$1,560,000	ANTIOCH OLD MILL CREEK	3	2020-2024
Roadway InformationMilesRoughness(IRI)RuttingAADTTruck Pct5.12ACCEPTABLE0.1615,7465.9	<u>IHS</u> Y				
ILL 173 HUNT CLUB RD TO ILL 131 (GREEN ROSECRANS RD Miles = 4.64	AY RD) RESURFACING ADA IMPROVEMENTS RR FLAGGER	\$1,625,000	OLD MILL CREEK WADSWORTH ZION	3	2020-2024
Roadway InformationMilesRoughness(IRI)RuttingAADTTruck Pct4.64ACCEPTABLE0.1611,6175.2	I <u>HS</u> Y				
ILL 173 ILL 131 (GREEN BAY RD) TO ILL 137 ROSECRANS RD Miles = 3.06	SHERIDAN RD) RESURFACING ADA IMPROVEMENTS	\$1,100,000	ZION	3	2020-2024
Roadway InformationMilesRoughness(IRI)RuttingAADTTruck Pct3.06ACCEPTABLE0.1710,3245.9	IHS Y				
ILL 173 0.5 MI E OF ILL 131 ROSECRANS RD	CULVERT REPLACEMENT	\$250,000	ZION	2	2020-2024
ILL 173 0.5 MI E OF ILL 131 ROSECRANS RD	LAND ACQUISITION	\$20,000	ZION	1	2020-2024
ILL 176 AT ROBERTS RD	CHANNELIZATION TRAF SIGNAL MODERNIZATION RETAINING WALL	\$1,055,000	ISLAND LAKE	3	2019

		LARE COUNT			_	
						MYP Years
Route/Street	Location AT BANG LAKE DRAINAGE DITCH	Improvements CULVERT REPLACEMENT	Est. Cost \$1,000,000	City WAUCONDA		Past Curren 1 2020-202
			Structure InformatioAADTTruck P16,5004		NHS Y	Rating OTH
LL 176 IBERTY ST	E OF HILLTOP TERRACE TO ILL 60/83 Miles = 1.18	RESURFACING ADA IMPROVEMENTS	\$620,000	MUNDELEIN		2 2020-202
Roadway Information Miles Roughness(I 1.18 ACCEPTABI						
LL 176 PARK AVE	CRESCENT KNOLL DR TO 0.1 MI E OF UP RR Miles = 2.75	RESURFACING ADA IMPROVEMENTS RR FLAGGER	\$2,193,000	LAKE BLUFF GREEN OAKS LAKE FOREST		11 2020-202
Miles Roughness(I 2.75 ACCEPTABL						
BARRINGTON RD	ILL 176 (LIBERTY ST) TO US 12 (RAND RD) Miles = 0.55	RESURFACING ADA IMPROVEMENTS	\$250,000	WAUCONDA		9 2020-202
Roadway Information Miles Roughness(1 0.55 NOT ACCEPT/						
DEERFIELD RD	OVER UP RR & OLD SKOKIE RD	BRIDGE NEW DECK	\$4,800,000	HIGHLAND PARK		4 2020-202
			Structure Informatio AADT Truck P 18,200 5		NHS N	Rating 5

		LAKE COUNT F			г	
Route/Street	Location	Improvements	Est. Cost	City		MYP Years Past Current
DEERFIELD RD	AT US 41 (SKOKIE HWY)	BRIDGE NEW DECK	\$2,100,000	HIGHLAND PARK		2 2020-2024
			Structure Information ADT Truck F 18,200 5		HS 1	Rating 5
GRAND AVE	ILL 131 (GREENBAY RD) TO ILL 137 (AMSTUTZ EXPWY) Miles = 2.86	RESURFACING ADA IMPROVEMENTS	\$2,260,000	WAUKEGAN		3 2020-2024
Miles Roughness(II 2.86 NOT ACCEPTA						
IVANHOE RD	ILL 120 (BELVIDERE RD) TO JCT ILL 83 (BARRON BLVD) & ILL 137 (BUCKLEY RD) Miles = 0.25	RESURFACING ADA IMPROVEMENTS	\$350,000	GRAYSLAKE		1 2020-2024
Miles Roughness(II 0.25 NOT ACCEPTA						
OLD SKOKIE RD	WISCONSIN STATE LINE TO US 41 (SKOKIE HWY) Miles = 1.63	RESURFACING ADA IMPROVEMENTS	\$1,145,000	WADSWORTH		2 2020-2024
Miles Roughness(I 1.63 ACCEPTABL						
PETERSON RD	DITCH 0.4 MI E OF US 45 (LAKE ST))	CULVERT REPAIR	\$250,000	LIBERTYVILLE		2 2020-2024

		LARE COUNTI				
						IYP Years
Route/Street	Location	Improvements	Est. Cost	City	Pa	st Current
SHERIDAN RD	MARTIN LUTHER KING JR DR / 22ND ST TO E SHERIDAN RD Miles = 3.46	RESURFACING ADA IMPROVEMENTS		NORTH CHICAGO LAKE BLUFF	2	2020-2024
Miles Roughness(IF 3.46 ACCEPTABLE						
SHERIDAN RD	CREEK 1 MI & 1.3 MI N OF LAKE COOK RD	CULVERT REPLACEMENT	\$2,000,000	HIGHLAND PARK	3	2020-2024
WASHINGTON ST	AT US 41 (SKOKIE HWY)	BRIDGE DECK OVERLAY	\$700,000	PARK CITY	1 2	2020-2024
	PRESERVATION PROJECT					
WASHINGTON ST	AT UP RR 0.1 MI E OF US 41	BRIDGE NEW DECK	\$2,000,000	PARK CITY	3	2020-2024
			Structure Information ADT Truck Pc 27,900 7	t Str Number I	NHS I N	Rating 4
WASHINGTON ST	AT UP RR 0.1 MI E OF US 41	RR FLAGGER	\$5,000	PARK CITY	2	2020-2024
WESTERN AVE	MCKINLEY RD TO DEERPATH RD Miles = 0.50	RESURFACING ADA IMPROVEMENTS RR FLAGGER	\$265,000	LAKE FOREST	2	2020-2024
Miles Roughness(IF 0.50 NOT ACCEPTAL						

MCHENRY COUNTY

FY 2019-2024

PROPOSED HIGHWAY IMPROVEMENT PROGRAM

	MCHENRY COUNTY					
					MYP	P Years
Route/Stree	et Location	Improvements	Est. Cost	City	Past	Current
US 12 MAIN ST	ILL 173 (KENOSHA ST) TO TRYON GROVE RD Miles = 2.00	RESURFACING ADA IMPROVEMENTS RR FLAGGER	\$890,000	RICHMOND	3 2	2020-2024
	nation Ighness(IRI) Rutting AADT Truck Pct NHS CEPTABLE 0.16 11,900 6.9 Y					
US 12	ILL 31 / TRYON GROVE RD TO LAKE CO LINE Miles = 6.79	RESURFACING	\$2,600,000	RICHMOND SPRING GROVE	1 2	2020-2024
	nation Ighness(IRI) Rutting AADT Truck Pct NHS CEPTABLE 0.11 12,868 10.7 Y					
US 12 ILL 173	US 12: WILMOT RD TO FOX LAKE RD & KUHN RD TO N SOLON RD; ILL 173: W OF LAKE AVE TO 7TH AVE	MILLED RUMBLE STRIP	\$529,000	RICHMOND	1 2	2020-2024
US 14 ILL 173 DIVISION ST	AT UP RR & MCCOMB ST	BRIDGE DECK OVERLAY BRIDGE JOINT REPAIR BRIDGE REPAIR	\$2,000,000	HARVARD	2 2	2020-2024
BINICION	PRESERVATION PROJECT					
US 14	BUNKER HILL RD TO ILL 47 Miles = 8.57	RESURFACING	\$2,995,000	WOODSTOCK	2 2	2020-2024
	nation Ighness(IRI) Rutting AADT Truck Pct NHS CEPTABLE 0.07 8,216 7.2 Y					
US 14	ILL 47 (EASTWOOD DR) TO LAKE SHORE DR Miles = 1.63	RESURFACING	\$1,110,000	WOODSTOCK	3 2	2020-2024
	nation Ighness(IRI) Rutting AADT Truck Pct NHS GOOD 0.05 13,125 5.8 Y					

					MY	P Years
Route/Street	Location	Improvements	Est. Cost	City	Past	Current
US 14 NORTHWEST HWY	TECKLER BLVD TO LAKE CO LINE Miles = 6.98	RESURFACING ADA IMPROVEMENTS	\$4,950,000	CRYSTAL LAKE CARY FOX RIVER GROVE	3	2020-2024
Roadway Information Miles Roughness 6.98 ACCEPTAR						
US 20 GRANT HWY	BOONE CO LINE TO I-90 (JANE ADDAMS M TOLLWAY) Miles = 14.36	IEMORIAL RESURFACING ADA IMPROVEMENTS	\$5,060,000	MARENGO HAMPSHIRE	3	2020-2024
Roadway Information Miles Roughness	(IRI) Rutting AADT Truck Pct NHS					
0.98 ACCEPTA						
13.38 ACCEPTA	BLE 0.19 9,190 15.0 Y					
US 20 GRANT HWY	AT WEST UNION RD & AT CORAL RD	CHANNELIZATION	\$1,300,000		6	2020-2024
US 20 GRANT HWY	AT CREEK 0.4 MI W OF BECK RD	CULVERT REPLACEMENT	\$1,426,000		9	2019
US 20 GRANT HWY	AT MARENGO-BECK RD / SOUTH UNION F	D INTERSECTION RECONSTN	\$3,240,000		9	2020-2024
US 20 GRANT HWY	AT HARMONY RD	INTERSECTION RECONSTN	\$2,350,000		9	2019
ILL 23 STATE ST	DRAINAGE DITCH 0.1 MI N OF ILL 176	CULVERT REPLACEMENT	\$500,000	MARENGO	3	2020-2024

					M	YP Years
Route/Street	Location	Improvements	Est. Cost	City	Pas	t Current
ILL 23 STATE ST	DRAINAGE DITCH 0.1 MI N OF ILL 176	LAND ACQUISITION	\$100,000	MARENGO	1	2019
ILL 31 RICHMOND RD	US 12 TO S OF JOHNSBURG RD Miles = 6.07	RESURFACING	\$2,040,000	RINGWOOD	1	2020-2024
Roadway Information Miles Roughness(I 6.07 GOOD	RI) Rutting AADT Truck Pct NHS 0.09 9,176 8.6 Y					
ILL 31 RICHMOND RD	DIAMOND DR TO MCCULLUM LAKE RD Miles = 0.94	RESURFACING	\$650,000	RINGWOOD MC HENRY	1	2020-2024
Roadway Information Miles Roughness(I 0.94 ACCEPTABL						
ILL 31 FRONT ST	S OF ILL 120 (BELVIDERE RD) TO N OF ILL 176 (TERRA COTTA AVE) & DRAINAGE DITCH 4 MI S OF US 12	P.E. (PHASE II)	\$5,800,000	MC HENRY PRAIRIE GROVE CRYSTAL LAKE	10	2020-2024
	SAFETEA-LU HIGH PRIORITY PROJECT. STATE AND/OR LO	CAL MATCH REQUIRED.		RINGWOOD		
ILL 31 FRONT ST	DRAINAGE DITCH 6 MI N OF ILL 176	CULVERT REPLACEMENT	\$770,000	MC HENRY	3	2019
ILL 31	CHARLES J MILLER / BULL VALLEY RD TO S OF GRACY RD Miles = 2.39	RESURFACING	\$850,000	MC HENRY PRAIRIE GROVE	3	2020-2024
Roadway Information Miles Roughness(I 2.39 ACCEPTABL						

				MYP Years
Route/Street	Location	Improvements	Est. Cost City	Past Current
ILL 31	N OF US 14 (NORTHWEST HWY) TO JAMES R. RAKOW RD Miles = 1.37	RESURFACING	\$850,000 CRYSTAL LAKE	1 2020-2024
Roadway InformationMilesRoughness1.37ACCEPTA	s(IRI) Rutting AADT Truck Pct NHS BLE 0.08 29,866 10.3 Y			
ILL 31 MAIN ST	HUNTINGTON DR TO KANE CO LINE Miles = 0.74	RESURFACING ADA IMPROVEMENTS	\$260,000 ALGONQUIN	3 2020-2024
Miles Roughness 0.74 NOT ACCEP				
ILL 47 MAIN ST	STATE LINE RD TO ILL 173 (MAPLE AVE) Miles = 1.86	RESURFACING ADA IMPROVEMENTS	\$695,000 HEBRON	3 2020-2024
Miles Roughness 1.86 ACCEPTA				
ILL 47	DRAINAGE DITCH W OF WILKE RD	CULVERT REPLACEMENT	\$1,000,000	2 2020-2024
				I <u>HS Rating</u> Y OTH
ILL 47	DRAINAGE DITCH W OF WILKE RD	LAND ACQUISITION	\$50,000	1 2020-2024
ILL 47 SEMINARY ST	CHARLES RD TO N OF ILL 120 (MCHENRY AVE)	P.E. (PHASE II)	\$1,075,000 WOODSTOCK	5 2020-2024

T

					Г	MYP	Years
Route/Street	Location	Improvements	Est. Cost	City	P	ast C	Current
ILL 47 EASTWOOD AVE	N OF ILL 120 (MCHENRY AVE) TO US 14	P.E. (PHASE II)	\$1,025,000	WOODSTOCK		5 20)20-2024
ILL 47 EASTWOOD AVE	ILL 120 (MCHENRY AVE) TO ILL 176 Miles = 4.66	RESURFACING ADA IMPROVEMENTS RR FLAGGER	\$2,850,000	WOODSTOCK		3 20)20-2024
Roadway Information Miles Roughne 4.66 ACCEPT	ss(IRI) Rutting AADT Truck Pct NHS						
ILL 47 ILL 176	US 14 TO S OF ILL 176	P.E. (PHASE II)	\$2,430,000	WOODSTOCK		5 20)20-2024
ILL 47 ILL 176	S OF ILL 176 TO REED RD	P.E. (PHASE II)	\$3,536,000	LAKEWOOD		5 20)20-2024
ILL 47	AT KISHWAUKEE RIVER	BRIDGE REPLACEMENT	\$6,500,000			6 20)20-2024
			Structure InformaticAADTTruck17,9006	Pct Str Number 0560025	NHS Y	Ratin 3	g
			17,900 6	0560025	Y	3	
ILL 47	AT KISHWAUKEE RIVER	CONSTRUCTION ENGINEERING	\$900,000			3 20)20-2024
ILL 62 ALGONQUIN RD	AT FOX RIVER	BRIDGE DECK OVERLAY BRIDGE JOINT REPAIR	\$1,350,000	ALGONQUIN		2 20)20-2024
	PRESERVATION PROJECT						

WASHINGTON ST ILL 120 CHARLES RD TO W OF 3RD ST & FOX RIVER TO LAKE CO LINE Miles = 10.00 RESURFACING RR FLAGGER \$7,400,000 MC HENRY LAKEMOOR 3 2020- Roadway Information Miles = 10.00 ADD Truck Pct< NHS 6.49 ACCEPTABLE 0.10 17,318 8.3 Y ACCEPTABLE 0.10 12,2112 9.3 Y ILL 173 ALDEN RD TO LAKE CO LINE Miles = 16.68 RESURFACING ADA IMPROVEMENTS RR FLAGGER \$5,840,000 HEBRON RICHMOND 2 2020- Resummation Miles = 10.68 ALDEN RD TO LAKE CO LINE Miles = 16.68 RESURFACING ADA IMPROVEMENTS RR FLAGGER \$5,840,000 HEBRON RICHMOND 2 2020- Resummation Miles = 10.11 5,212 9.0 Y ILL 173 AT N BRANCH NIPPERSINK (E OF HUNT CLUB RD) CULVERT REPAIR \$375,000 2 2020- ILL 173 AT N BRANCH NIPPERSINK (E OF HUNT CLUB RD) LAND ACQUISITION \$10,000 1 2020- ILL 173 AT N BRANCH NIPPERSINK (E OF HUNT CLUB RD) LAND ACQUISITION \$1,500,000 2 2020- ILL 173 AT SOLON RD & AT LAKEVIEW RD </th <th></th> <th></th> <th></th> <th></th> <th></th> <th>MY</th> <th>P Years</th>						MY	P Years
WASHINGTON ST LIL 120 CHARLES RD TO W OF 3RD ST & FOX RIVER TO LAKE CO LINE Miles = 10.00 RESURFACING RR FLAGGER \$7,400,000 MC HENRY LAKEMOOR 3 2020- Readway Information Miles = 10.00 ADT Truck Pct NHS RESURFACING RR FLAGGER \$7,400,000 MC HENRY LAKEMOOR 3 2020- Readway Information Miles = 10.00 ADT Truck Pct NHS S Y 3 2 2020- ILL 173 ALDEN RD TO LAKE CO LINE MaPLE AVE ALDEN RD TO LAKE CO LINE Miles = 16.68 RESURFACING ADA IMPROVEMENTS RR FLAGGER \$5,840,000 HEBRON RICHMOND 2 2020- ILL 173 ALDEN ND TO LAKE CO LINE Miles = 0.11 5.212 9.0 Y Y 2 2020- ILL 173 AT N BRANCH NIPPERSINK (E OF HUNT CLUB RD) CULVERT REPAIR \$375,000 2 2020- ILL 173 AT N BRANCH NIPPERSINK (E OF HUNT CLUB RD) LAND ACQUISITION \$10,000 1 2020- ILL 173 AT N BRANCH NIPPERSINK (E OF HUNT CLUB RD) CHANNELIZATION \$1,500,000 2 2020- ILL 173 AT SOLON RD & AT LAK	Route/Street	Location	Improvements	Est. Cost	City	Past	Current
ELM ST LAKE CO LINE Miles = 10.00 R FLAGGER LAKEMOOR Roadway Information Miles 3.52 Ruting ACCEPTABLE AADT 0.10 Truck Pct 2,112 NHS ILL 173 MAPLE AVE ALDEN RD TO LAKE CO LINE Miles = 16.68 AADT Truck Pct 0.10 NHS RESURFACING ADA IMPROVEMENTS RR FLAGGER \$5,840,000 HEBRON RICHMOND 2 2020- Roadway Information Miles = 16.68 Coughness(IR) 0.11 Ruting AADT Truck Pct Truck Pct NHS RESURFACING ADA IMPROVEMENTS RR FLAGGER \$5,840,000 HEBRON RICHMOND 2 2020- ILL 173 KENOSHA ST AT N BRANCH NIPPERSINK (E OF HUNT CLUB RD) CULVERT REPAIR \$375,000 2 2020- ILL 173 KENOSHA ST AT N BRANCH NIPPERSINK (E OF HUNT CLUB RD) LAND ACQUISITION \$10,000 1 2020- ILL 173 KENOSHA ST AT N BRANCH NIPPERSINK (E OF HUNT CLUB RD) LAND ACQUISITION \$10,000 1 2020- ILL 173 KENOSHA ST AT SOLON RD & AT LAKEVIEW RD CHANNELIZATION \$1,500,000 2 2020-		DITCH 1.2 MI E OF US 14	CULVERT REPLACEMENT	\$230,000	WOODSTOCK	3	2019
Miles Roughness(IR) Rutting AADT Truck Pct NHS 6.48 ACCEPTABLE 0.10 17,318 8.3 Y 3.52 ACCEPTABLE 0.10 12,318 8.3 Y ILL 173 ALDEN RD TO LAKE CO LINE RESURFACING ADA IMPROVEMENTS RR FLAGGER \$5,840,000 HEBRON RICHMOND 2 2020- Roadway Information Miles Roughness(IR) Rutting AADT Truck Pct NHS Resurfacing RCHMOND \$5,840,000 HEBRON RICHMOND 2 2020- ILL 173 ACCEPTABLE 0.11 5.212 9.0 Y Y 2 2020- ILL 173 AT N BRANCH NIPPERSINK (E OF HUNT CLUB RD) CULVERT REPAIR \$375,000 2 2020- ILL 173 AT N BRANCH NIPPERSINK (E OF HUNT CLUB RD) LAND ACQUISITION \$10,000 1 2020- ILL 173 AT N BRANCH NIPPERSINK (E OF HUNT CLUB RD) LAND ACQUISITION \$10,000 2 2020- ILL 173 AT SOLON RD & AT LAKEVIEW RD CHANNELIZATION \$1,500,000 2 2020- ILL 173 AT SOLON RD & AT LAKEVIEW RD	FLMST	LAKE CO LINE		\$7,400,000		3	2020-2024
MAPLE AVE Miles = 16.68 ADA IMPROVEMENTS RR FLAGGER RICHMOND Roadway Information <u>Miles Roughness(IRI)</u> Rutting AADT Truck Pct NHS 16.68 ACCEPTABLE 0.11 5,212 9.0 Y ILL 173 AT N BRANCH NIPPERSINK (E OF HUNT CLUB RD) CULVERT REPAIR \$375,000 2 2020- ILL 173 AT N BRANCH NIPPERSINK (E OF HUNT CLUB RD) LAND ACQUISITION \$10,000 1 2020- ILL 173 AT N BRANCH NIPPERSINK (E OF HUNT CLUB RD) LAND ACQUISITION \$10,000 1 2020- ILL 173 AT N DRANCH NIPPERSINK (E OF HUNT CLUB RD) LAND ACQUISITION \$10,000 1 2020- ILL 173 AT SOLON RD & AT LAKEVIEW RD CHANNELIZATION \$1,500,000 2 2020-	Miles Roughness(IRI 6.48 ACCEPTABLE	0.10 17,318 8.3 Y					
Miles Roughness(IRI) Rutting AADT Truck Pct NHS 16.68 ACCEPTABLE 0.11 5,212 9.0 Y ILL 173 AT N BRANCH NIPPERSINK (E OF HUNT CLUB RD) CULVERT REPAIR \$375,000 2 2020- ILL 173 AT N BRANCH NIPPERSINK (E OF HUNT CLUB RD) CULVERT REPAIR \$375,000 1 2020- ILL 173 AT N BRANCH NIPPERSINK (E OF HUNT CLUB RD) LAND ACQUISITION \$10,000 1 2020- ILL 173 AT N BRANCH NIPPERSINK (E OF HUNT CLUB RD) LAND ACQUISITION \$10,000 1 2020- ILL 173 AT SOLON RD & AT LAKEVIEW RD CHANNELIZATION \$1,500,000 2 2020-	-		ADA IMPROVEMENTS	\$5,840,000		2	2020-2024
ILL 173 AT N BRANCH NIPPERSINK (E OF HUNT CLUB RD) LAND ACQUISITION \$10,000 1 2020- ILL 173 AT SOLON RD & AT LAKEVIEW RD CHANNELIZATION \$1,500,000 2 2020-	Miles Roughness(IRI)						
KENOSHA ST IIL 173 AT SOLON RD & AT LAKEVIEW RD CHANNELIZATION \$1,500,000 2 2020- KENOSHA ST CHANNELIZATION \$1,500,000 2 2020-		AT N BRANCH NIPPERSINK (E OF HUNT CLUB RD)	CULVERT REPAIR	\$375,000		2	2020-2024
KENOSHA ST		AT N BRANCH NIPPERSINK (E OF HUNT CLUB RD)	LAND ACQUISITION	\$10,000		1	2020-2024
ILL 173 AT SOLON RD & AT LAKEVIEW RD LAND ACQUISITION \$100,000 2 2020-	-	AT SOLON RD & AT LAKEVIEW RD	CHANNELIZATION	\$1,500,000		2	2020-2024
KENOSHA ST	-	AT SOLON RD & AT LAKEVIEW RD	LAND ACQUISITION	\$100,000		2	2020-2024

					MYP Yea		
Route/Street	Location	Improvements	Est. Cost	City	Pas	t Current	
ILL 173 KENOSHA ST	DRAINAGE DITCH 1.7 MI E OF US 12 / ILL 31	CULVERT REPLACEMENT	\$250,000	·	2	2020-2024	
ILL 173 KENOSHA ST	DRAINAGE DITCH 1.7 MI E OF US 12 / ILL 31	LAND ACQUISITION	\$10,000		1	2020-2024	
ILL 173	AT WILMOT RD	CHANNELIZATION TRAF SIGNAL INSTALLATION	\$1,500,000		11	2019	
ILL 176 TELEGRAPH ST	DEERPASS RD TO DEAN ST	LEFT TURN LANES MILLED RUMBLE STRIP GUARDRAIL PAVEMENT WIDENING	\$6,800,000		6	2020-2024	
ILL 176	DEERPASS RD TO DEAN ST	LAND ACQUISITION	\$800,000		5	2020-2024	
ILL 176 TELEGRAPH ST	DITCH 1.1 MI W OF ILL 47 & DRAINAGE DITCH 8.6 MI E OF ILL 23	CULVERT REPLACEMENT	\$400,000		4	2020-2024	
ILL 176	AT HALIGUS RD / MT TABOR RD	INTERSECTION IMPROVEMENT TRAF SIGNAL INSTALLATION	\$3,500,000	CRYSTAL LAKE	7	2020-2024	
ILL 176	US 14 (VIRGINIA ST) TO ILL 31 Miles = 2.92	RESURFACING ADA IMPROVEMENTS RR FLAGGER	\$1,075,000	CRYSTAL LAKE	3	2020-2024	
Roadway Information Miles Roughnes 2.92 ACCEPTA	s(IRI) Rutting AADT Truck Pct NHS						

					MY	P Years
Route/Street	Location	Improvements	Est. Cost	City	Past	Current
ILL 176	US 14 (VIRGINIA ST) TO ILL 31	P.E. (PHASE I)	\$2,680,000	CRYSTAL LAKE	13	2020-2024
ILL 176	AT BUHL RD & AT BAY VIEW BEACH RD	LEFT TURN LANES	\$1,800,000		1	2020-2024
ILL 176	AT BUHL RD & AT BAY VIEW BEACH RD	LAND ACQUISITION	\$700,000		1	2020-2024
ILL 176	AT NISH RD	CHANNELIZATION TRAF SIGNAL INSTALLATION	\$1,720,000		11	2020-2024
ILL 176	AT NISH RD	LAND ACQUISITION	\$1,100,000		5	2019

WILL COUNTY

FY 2019-2024

PROPOSED HIGHWAY IMPROVEMENT PROGRAM

					MYP Years
Route/Street	Location	Improvements	Est. Cost	City	Past Current
I 55	AT ILL 113	BRIDGE REPAIR	\$750,000		2 2020-2024
I 55 I 55 E FR RD I 55 W FR RD	ILL 129 TO LORENZO RD Miles = 8.14	ADD AUXILIARY LANES WIDENING & RESURFACING RECONSTRUCTION	\$43,750,000		1 2020-2024
	I-55 ADD AUXILIARY LANES, WIDENING & RES	URFACING; E & W FRONTAGE ROADS RECONSTRUCTED.			
I 55	ILL 129 TO LORENZO RD	P.E. (PHASE II)	\$8,500,000		12 2020-2024
I 55	ILL 129 TO LORENZO RD	LAND ACQUISITION	\$7,000,000		12 2020-2024
I 55 I 55 E FR RD I 55 W FR RD	ILL 129 TO LORENZO RD	UTILITY ADJUSTMENT	\$1,000,000		6 2020-2024
I 55	ILL 129 TO LORENZO RD	CONSTRUCTION ENGINEERING	\$10,000,000		12 2020-2024
I 55	AT ILL 129	INTERCHANGE RECONSTRUCTN BRIDGE REPLACEMENT	\$46,000,000		12 2020-2024
I 55	AT ILL 129	UTILITY ADJUSTMENT	\$2,000,000		4 2020-2024
I 55	AT LORENZO RD	INTERCHANGE RECONSTRUCTN	\$23,000,000		12 2020-2024

					ΜΥΡ Υε	ars
Location	Improvements	Est. Cost	City		Past Cu	rrent
AT LORENZO RD	UTILITY ADJUSTMENT	\$1,000,000			4 2020)-2024
OVER BNSF RR & GRANT CREEK	BRIDGE NEW DECK	\$7,500,000			2 2	019
		Structure Information ADT Truck Pct		NHS	Rating]
		27,750 5 27,750 5	0990005 0990286	Y Y	4 4	
OVER BNSF RR & GRANT CREEK	MEDIAN CROSSOVER	\$1,000,000			1 20	019
OVER BNSF RR & GRANT CREEK	CONSTRUCTION ENGINEERING	\$500,000			1 20	019
OVER BNSF RR & GRANT CREEK	CONSTRUCTION ENGINEERING	\$500,000			1 2020)-2024
OVER BNSF RR & GRANT CREEK	RR FLAGGER	\$500,000			1 20	019
OVER BNSF RR & GRANT CREEK (WORKZONE SAFETY)	MISCELLANEOUS PROJECTS	\$2,500,000			1 20	019
OVER BNSF RR & GRANT CREEK (WORKZONE SAFETY)	MISCELLANEOUS PROJECTS	\$300,000			1 2020)-2024
	AT LORENZO RD OVER BNSF RR & GRANT CREEK OVER BNSF RR & GRANT CREEK (WORKZONE SAFETY) OVER BNSF RR & GRANT CREEK (WORKZONE	AT LORENZO RD UTILITY ADJUSTMENT OVER BNSF RR & GRANT CREEK BRIDGE NEW DECK OVER BNSF RR & GRANT CREEK MEDIAN CROSSOVER OVER BNSF RR & GRANT CREEK CONSTRUCTION ENGINEERING OVER BNSF RR & GRANT CREEK CONSTRUCTION ENGINEERING OVER BNSF RR & GRANT CREEK CONSTRUCTION ENGINEERING OVER BNSF RR & GRANT CREEK RR FLAGGER OVER BNSF RR & GRANT CREEK (WORKZONE MISCELLANEOUS PROJECTS OVER BNSF RR & GRANT CREEK (WORKZONE MISCELLANEOUS PROJECTS	AT LORENZO RD UTILITY ADJUSTMENT \$1,000,000 OVER BNSF RR & GRANT CREEK BRIDGE NEW DECK \$7,500,000 Structure Information AADT Truck Petter AADT Truck Petter \$27,750 5 OVER BNSF RR & GRANT CREEK MEDIAN CROSSOVER \$1,000,000 OVER BNSF RR & GRANT CREEK MEDIAN CROSSOVER \$1,000,000 OVER BNSF RR & GRANT CREEK CONSTRUCTION ENGINEERING \$500,000 OVER BNSF RR & GRANT CREEK CONSTRUCTION ENGINEERING \$500,000 OVER BNSF RR & GRANT CREEK CONSTRUCTION ENGINEERING \$500,000 OVER BNSF RR & GRANT CREEK RR FLAGGER \$500,000 OVER BNSF RR & GRANT CREEK MISCELLANEOUS PROJECTS \$2,500,000 OVER BNSF RR & GRANT CREEK (WORKZONE MISCELLANEOUS PROJECTS \$2,500,000	AT LORENZO RD UTILITY ADJUSTMENT \$1,000,000 OVER BNSF RR & GRANT CREEK BRIDGE NEW DECK \$7,500,000 Structure Information	AT LORENZO RD UTILITY ADJUSTMENT \$1,000,000 OVER BNSF RR & GRANT CREEK BRIDGE NEW DECK \$7,500,000 Structure Information AADT Truck Pct Str Number AAD T 72,750 \$0990304 Y OVER BNSF RR & GRANT CREEK MEDIAN CROSSOVER \$1,000,000 OVER BNSF RR & GRANT CREEK MEDIAN CROSSOVER \$1,000,000 OVER BNSF RR & GRANT CREEK CONSTRUCTION ENGINEERING \$500,000 OVER BNSF RR & GRANT CREEK CONSTRUCTION ENGINEERING \$500,000 OVER BNSF RR & GRANT CREEK CONSTRUCTION ENGINEERING \$500,000 OVER BNSF RR & GRANT CREEK RR FLAGGER \$500,000 OVER BNSF RR & GRANT CREEK RR FLAGGER \$2,500,000 OVER BNSF RR & GRANT CREEK (WORKZONE MISCELLANEOUS PROJECTS \$2,500,000	AT LORENZO RD UTILITY ADJUSTMENT \$1,000,000 4 2020 OVER BNSF RR & GRANT CREEK BRIDGE NEW DECK \$7,500,000 2 2 Structure Information ADT Truck Pct Str Number NHS Rating 27,750 5 0990005 Y 4 2 2 OVER BNSF RR & GRANT CREEK MEDIAN CROSSOVER \$1,000,000 1 2 OVER BNSF RR & GRANT CREEK MEDIAN CROSSOVER \$1,000,000 1 2 OVER BNSF RR & GRANT CREEK CONSTRUCTION ENGINEERING \$500,000 1 2 OVER BNSF RR & GRANT CREEK CONSTRUCTION ENGINEERING \$500,000 1 2 OVER BNSF RR & GRANT CREEK CONSTRUCTION ENGINEERING \$500,000 1 2 OVER BNSF RR & GRANT CREEK RR FLAGGER \$500,000 1 2 OVER BNSF RR & GRANT CREEK MISCELLANEOUS PROJECTS \$2,500,000 1 2 OVER BNSF RR & GRANT CREEK (WORKZONE MISCELLANEOUS PROJECTS \$300,000 1 2

—

					MY	P Years
Route/Street	Location	Improvements	Est. Cost	City	Past	Current
I 55	DES PLAINES RIVER TO WEBER RD	PATCHING	\$1,500,000	CHANNAHON SHOREWOOD JOLIET ROMEOVILLE	1	2019
I 55	S OF I-80 TO S OF WEBER RD Miles = 13.45	RESURFACING	\$23,500,000	CHANNAHON SHOREWOOD JOLIET ROMEOVILLE	1	2020-2024
Roadway InformationMilesRoughness13.45GOOD	(IRI) Rutting AADT Truck Pct NHS 0.14 89,672 14.1 Y					
I 55	I-80 TO US 52 (JEFFERSON ST)	P.E. (PHASE I)	\$1,000,000	SHOREWOOD	2	2019
	PROJECT CONTINGENT UPON LOCAL PARTICIPATION.					
I 55	US 52 (JEFFERSON ST) TO BLACK RD	NOISE BARRIERS	\$1,900,000	JOLIET	5	2020-2024
	IDOT PARTICIPATION IN PROJECT.					
I 55 STEVENSON EXPWY	US 30 (LINCOLN HWY) TO ILL 126 (MAIN ST)	BRIDGE DECK OVERLAY BRIDGE JOINT REPAIR	\$4,700,000	JOLIET	1	2020-2024
	PRESERVATION PROJECT					
I 55 STEVENSON EXPWY	WEBER RD TO WILLOW SPRINGS RD	CRACK & JOINT SEALING	\$6,000,000	JOLIET BOLINGBROOK DARIEN WILLOWBROOK BURR RIDGE WOODRIDGE ROMEOVILLE INDIAN HEAD PARK COUNTRYSIDE	1	2020-2024
	PRESERVATION PROJECT			COUNTRISIDE		

						P rears
Route/Street	Location	Improvements	Est. Cost	City	Past	Current
I 55 I 90 I 94	I-55: PULASKI RD TO WEBER RD & I-90/94: HALSTED ST TO ROOSEVELT RD	RAMP MODIFICATIONS	\$3,520,000	ROMEOVILLE JOLIET BOLINGBROOK WOODRIDGE BURR RIDGE INDIAN HEAD PARK COUNTRYSIDE HODGKINS SUMMIT FOREST VIEW STICKNEY CHICAGO DARIEN WILLOWBROOK	3	2020-2024
I 55	AT ILL 53	BRIDGE DECK OVERLAY	\$3,050,000	BOLINGBROOK	1	2020-2024
	PRESERVATION PROJECT					
I 55	AT JOLIET RD EXIT	BRIDGE NEW DECK	\$3,050,000	BOLINGBROOK	4	2020-2024
			Structure Informatio AADT Truck F 93,400 16	Pct Str Number NHS		<u>ting</u> 3
I 57	STEGER RD TO KANKAKEE CO LINE Miles = 13.10	RESURFACING	\$14,500,000	MONEE UNIVERSITY PARK	1	2020-2024
	on ness(IRI) Rutting AADT Truck Pct NHS DOD 0.17 36,459 20.4 Y					

MYP Years

Route/Street	Location	Immunute	Est. Cost City	MYP Years
I 57	Location AT PAULING RD	Improvements BRIDGE NEW DECK	Est. Cost City \$1,000,000 \$1,000,000	Past Current 2 2020-2024
				NHS Rating N 4
I 80	RIDGE RD TO US 30 (LINCOLN HWY)	P.E. (PHASE II)	\$3,085,000 JOLIET NEW LENOX MINOOKA	10 2019
1 80	RIDGE RD TO US 30 (LINCOLN HWY)	P.E. (PHASE II)	\$7,000,000 JOLIET NEW LENOX MINOOKA	11 2020-2024
I 80	KENDALL CO LINE TO E OF HOUBOLT RD Miles = 5.69	RESURFACING	\$6,400,000 JOLIET	2 2020-2024
Roadway InformationMilesRoughnes5.69GOOI	ss(IRI) Rutting AADT Truck Pct NHS			
I 80	KENDALL CO LINE TO DES PLAINES RIVER	PATCHING	\$1,500,000 JOLIET	1 2019
1 80	AT RIVER RD	BRIDGE REPLACEMENT	\$2,700,000	16 2020-2024
				N 4
I 80	AT RIVER RD	LAND ACQUISITION	\$100,000	1 2019

г

						MYP	Years
Route/Street	Location	Improvements	Est. Cost	City		Past	Current
I 80	AT ROCK RUN CREEK	BRIDGE REPLACEMENT BRIDGE WIDENING	\$4,100,000	JOLIET		2 2	2020-2024
			Structure Informatic	Pct Str Number	NHS	Rati	
			30,9502430,95024		Y Y	5 5	
I 80	AT HOUBOLT RD	INTERCHANGE RECONSTRUCTN	\$10,000,000	JOLIET		1	2019
I 80	E OF HOUBOLT RD TO WHEELER AVE Miles = 3.26	RESURFACING RR FLAGGER	\$3,170,000	JOLIET		3 2	2020-2024
Roadway Information							
Miles Roughnes							
I 80	OVER JOLIET JUNCTION TRAIL (ABANDONED RR)	BRIDGE REPLACEMENT	\$4,300,000	JOLIET		2 2	2020-2024
			Structure Information	Pct Str Number	NHS	Ratii	ng
			30,0502330,05023		Y Y	4	
I 80	AT CENTER ST / MEADOW ST INTCHG	BRIDGE SUPERSTRUCTURE BRIDGE NEW DECK	\$3,150,000	JOLIET		14 2	2020-2024
			Structure Information				
			AADT Truck I		NHS	Rati	ng
			1,200 5 1,400 11	0990074 0990075	Y Y	4	
			3,600 6	0990075	r N	4 4	
			3,600 6	0990188	N	4	
			0,000			0	

		1						P Years
Route/Street	Location	Improvements	Est. Cost		City		Past	Current
80	ILL 53 (CHICAGO ST) TO ROWELL AVE (GROUP A STRUCTURES EB) Miles = 1.05	BRIDGE SUPERSTRUCTURE BRIDGE REPLACEMENT BRIDGE NEW DECK BRIDGE WIDENING RECONSTRUCTION BRIDGE PAINTING RR FLAGGER BRIDGE REPAIR	\$41,176,000) J(OLIET		6	2019
Roadway Information			Structure Inform					
Miles Roughness(I 1.05 ACCEPTABL				uck Pct	Str Number	NHS	Rat	-
1.05 ACCEPTABL	E 0.11 72,445 23.6 Y		42,700	18	0990059	Y	5	
			36,900 36,900	23 23	0990060 0990062	Y Y	3 5	
			36,900	23	0990062	Y	5	
			35,550	23	0990066	Y	5	
80	ILL 53 (CHICAGO ST) TO ROWELL AVE (GROUP A STRUCTURES EB)	BRIDGE FABRICATION	\$5,719,000) Jo	OLIET		1	2019
80	ENT RAMP (EB) & EXIT RAMP (NB) AT ILL 53 / US 52 / CHICAGO ST	RAMP REPAIR	\$200,000) Jo	OLIET		3	2020-2024
80	ILL 53 (CHICAGO ST) TO ROWELL AVE (GROUP A STRUCTURES EB)	CONSTRUCTION ENGINEERING	\$2,500,000) Jo	OLIET		2	2019
80	ILL 53 (CHICAGO ST) TO ROWELL AVE (GROUP A STRUCTURES EB)	CONSTRUCTION ENGINEERING	\$1,250,000) J(OLIET		2	2020-2024

		1		1			Years
Route/Street	Location	Improvements	Est. Cost	City		Past	Curren
80	ILL 53 (CHICAGO ST) TO ROWELL AVE (GROUP A STRUCTURES WB) Miles = 1.05	BRIDGE REPLACEMENT BRIDGE SUPERSTRUCTURE BRIDGE WIDENING BRIDGE NEW DECK BRIDGE REHABILITATION RECONSTRUCTION BRIDGE REPAIR RR FLAGGER	\$35,130,000	JOLIET		62	2020-202
Roadway Information			Structure Informatio	n			
Miles Roughness(IRI) Rutting AADT Truck Pct NHS		AADT Truck F		NHS	Ratir	ng
1.05 ACCEPTAB	LE 0.09 72,445 23.6 Y		42,700 18		Y	4	
			36,900 23	0990061	Y	3	
			36,900 23	0990063	Y	5	
			35,550 23	0990067	Y	3	
80	ILL 53 (CHICAGO ST) TO ROWELL AVE (GROUP A STRUCTURES WB)	CONSTRUCTION ENGINEERING	\$2,500,000	JOLIET		12	2020-202
80	ILL 53 (CHICAGO ST) TO ROWELL AVE (GROUP A STRUCTURES WB)	CONSTRUCTION ENGINEERING	\$2,800,000	JOLIET		1 2	2020-2024
80	E OF ROWELL AVE TO US 30 Miles = 3.39	RESURFACING	\$3,800,000	NEW LENOX		1 2	2020-2024
Roadway Information Miles Roughness(3.39 ACCEPTAB	I <u>RI) Rutting AADT Truck Pct NHS</u> LE 0.10 68,542 25.1 Y						
80	AT BRIGGS ST	BRIDGE REPLACEMENT	\$3,500,000			2 2	2020-2024
			Structure Informatio		NHS N	Ratir	ng

				MYP Years
Route/Street	Location	Improvements	Est. Cost City	Past Current
I 80	AT GOUGAR RD	BRIDGE NEW DECK BRIDGE WIDENING	\$1,000,000 NEW LENOX	2 2020-2024
				I <u>HS Rating</u> N 4
I 80	RIDGE RD TO US 30 (LINCOLN HWY) (GROUP A STRUCTURES WB)	UTILITY ADJUSTMENT	\$1,100,000 JOLIET NEW LENOX MINOOKA	4 2020-2024
I 80	RIDGE RD TO US 30 (LINCOLN HWY) (GROUP A STRUCTURES WB) (WORK ZONE SAFETY)	MISCELLANEOUS	\$1,344,000 JOLIET	2 2020-2024
I 80	RIDGE RD TO US 30 (LINCOLN HWY) (GROUP A STRUCTURES WB)	RR FLAGGER	\$901,000 JOLIET NEW LENOX MINOOKA	4 2020-2024
I 80	AT FRANCIS RD	BRIDGE REPLACEMENT	\$3,000,000	2 2020-2024
				I <u>HS Rating</u> N 2
I 80 (EASTBOUND)	I-355 RAMP OVER I-80	BRIDGE REPAIR BRIDGE JOINT REPAIR BRIDGE DECK SEALING	\$104,000 NEW LENOX	1 2019

						MY	P Years
Route/Street	Location	Improvements	Est. Cost	City		Past	Current
I 80	AT WOLF RD	BRIDGE NEW DECK SUBSTRUCTURE WIDENING BIKEWAY DRAINAGE SHOULDER RECONSTRUCTION CURB AND GUTTER	\$3,305,000	MOKENA		2	2020-2024
			Structure Information				
			AADT Truck		NHS	Rat	-
			16,800 5	0990192	N	4	4
I 80	AT WOLF RD	P.E. (PHASE II)	\$1,000,000	MOKENA		1	2020-2024
US 6 CHANNAHON RD	HOUBOLT RD TO SW OF MCCLINTOCK RD Miles = 0.93	RESURFACING ADA IMPROVEMENTS	\$385,000	JOLIET		3	2020-2024
Roadway Information Miles Roughness 0.93 ACCEPTA							
US 6 MAPLE RD	AT GOUGAR RD	INTERSECTION RECONSTN LIGHTING LANDSCAPING DRAINAGE ADA IMPROVEMENTS	\$3,120,000	NEW LENOX		7	2019
US 6 MAPLE RD	OVER I-355	BRIDGE DECK SEALING BRIDGE JOINT REPAIR BRIDGE REPAIR	\$105,000	NEW LENOX		1	2019
	PRESERVATION PROJECT						

WILL COONT							
						MY	P Years
Route/Street	Location	Improvements	Est. Cost	City		Past	Current
US 6 SOUTHWEST HWY	E OF CEDAR RD TO WILL-COOK RD Miles = 3.06	RECONSTRUCTION RESURFACING BRIDGE REPLACEMENT ADA IMPROVEMENTS	\$17,000,000	HOMER GLEN NEW LENOX		14	2020-2024
Roadway Information			Structure Informatio		NUIO	D -4	
Miles Roughness(II 3.06 NOT ACCEPTA			AADT Truck F 7,650 5	Pct Str Number 0990148	<u>NHS</u> N	Rat 6	
			7,650 5	0990149	N	5	
US 6 SOUTHWEST HWY	E OF CEDAR RD TO WILL-COOK RD	TREE REMOVAL	\$250,000	HOMER GLEN NEW LENOX		1	2019
US 6 SOUTHWEST HWY	E OF CEDAR RD TO WILL-COOK RD	CONSTRUCTION ENGINEERING	\$2,200,000	HOMER GLEN NEW LENOX		2	2020-2024
US 6 SOUTHWEST HWY	AT MARLEY CREEK 0.3 & 1.1 MI W OF COOK CO LINE & W OF HAAS RD TO E OF SPRING MEADOWS DR	P.E. (PHASE II)	\$200,000	HOMER GLEN		5	2019
US 30	OVER CN RR	BRIDGE DECK OVERLAY BRIDGE JOINT REPAIR	\$2,500,000	JOLIET		2	2019
	PRESERVATION PROJECT						
US 30 CASS ST	AT DES PLAINES RIVER	BRIDGE REHABILITATION	\$10,000,000	JOLIET		1	2020-2024
			Structure Information		NHS Y	Rat 2	

						MYF	P Years
Route/Street	Location	Improvements	Est. Cost	City		Past	Current
US 30 CASS ST	AT SPRING CREEK 0.4 MI E OF ILL 171	BRIDGE DECK OVERLAY BRIDGE JOINT REPAIR	\$145,000	JOLIET		2	2019
	PRESERVATION PROJECT						
US 30 A CASS ST	AT DES PLAINES RIVER	BRIDGE REHABILITATION	\$10,000,000	JOLIET		2	2020-2024
			Structure Information		NHS Y	Rati 4	
US 30 A CASS ST	AT DES PLAINES RIVER	P.E. (PHASE I)	\$300,000	JOLIET		2	2019
US 30 A CASS ST	AT DES PLAINES RIVER	P.E. (PHASE II)	\$1,000,000	JOLIET		2 2	2020-2024
US 30 A CASS ST	AT DES PLAINES RIVER	CONSTRUCTION ENGINEERING	\$1,500,000	JOLIET		2	2020-2024
US 45 96TH AVE / LAGRANGE RD	COLORADO AVE TO NEBRASKA AVE Miles = 1.29	RESURFACING ADA IMPROVEMENTS	\$1,536,000	FRANKFORT		3 2	2020-2024
Roadway InformationMilesRoughnes1.29ACCEPTA	s(IRI) Rutting AADT Truck Pct NHS						

					MY	P Years
Route/Street	Location	Improvements	Est. Cost	City	Past	Current
US 52 JEFFERSON ST	EDEN LN TO JOYCE RD Miles = 1.36	RESURFACING ADA IMPROVEMENTS	\$1,280,000	JOLIET	1	2020-2024
Roadway Information Miles Roughness(1.36 NOT ACCEPT/	IRI) Rutting AADT Truck Pct NHS ABLE 0.18 25,500 10.7 Y					
US 52 RAYNOR AVE	US 52 (JEFFERSON ST) TO US 52 (MCDONOUGH ST) Miles = 0.53	RESURFACING ADA IMPROVEMENTS	\$250,000	JOLIET	2	2020-2024
Roadway Information Miles Roughness(0.53 NOT ACCEPT/						
US 52 CEDAR RD	AT DITCH N OF FORKED CREEK 2.9 MI S OF HOFF RD	CULVERT REPLACEMENT	\$250,000		2	2020-2024
US 52 CEDAR RD	AT DITCH 2.9 MI S OF HOFF RD	CULVERT REPAIR	\$50,000		1	2019
US 52 CEDAR RD	AT DITCH N OF FORKED CREEK 2.9 MI S OF HOFF RD	LAND ACQUISITION	\$50,000		1	2020-2024
US 52 JOLIET RD	AT FORKED CREEK 1.3 MI W OF US 45	BRIDGE DECK OVERLAY BRIDGE JOINT REPAIR	\$200,000		2	2019
	PRESERVATION PROJECT					
ILL 1 MAIN ST	UNION AVE TO ILL 1 Miles = 3.97	RESURFACING ADA IMPROVEMENTS RR FLAGGER	\$2,460,000	CRETE	2	2020-2024
Roadway InformationMilesRoughness(3.97ACCEPTAB						

T

					MYP Yea	irs
Route/Street	Location	Improvements	Est. Cost	City	Past Curr	ent
ILL 1 MAIN ST	DEER CREEK S OF CHICAGO RD	BRIDGE REPLACEMENT ADA IMPROVEMENTS CULVERT (NEW)	\$900,000	CRETE	4 2020-2	2024
			Structure Informatic AADT Truck F 11,300 4		<u>8 Rating</u> 4	
ILL 1 DIXIE HWY	CHURCH RD TO COUNTY LINE RD Miles = 4.03	RESURFACING ADA IMPROVEMENTS	\$1,775,000	BEECHER	2 2020-2	2024
Roadway Information Miles Roughness(I 4.03 ACCEPTAB	IRI) Rutting AADT Truck Pct NHS LE 0.20 7,105 24.8 Y					
ILL 7 THEODORE ST	N LARKIN AVE TO ILL 53 (BROADWAY ST) Miles = 1.96	RESURFACING ADA IMPROVEMENTS	\$825,000	CREST HILL	3 2020-2	2024
Roadway InformationMilesRoughness(I1.96ACCEPTAB	IRI) Rutting AADT Truck Pct NHS LE 0.10 13,163 3.3 Y					
ILL 7 ILL 53 BROADWAY ST	W CATON FARM RD TO ILL 7 (THEODORE ST) Miles = 0.99	RESURFACING RR FLAGGER	\$710,000	CREST HILL	3 2020-2	2024
Roadway InformationMilesRoughness()0.99ACCEPTAB						
ILL 7 9TH ST	DITCH 0.8 MI E OF ILL 171 (STATE ST)	CULVERT REPLACEMENT	\$250,000	LOCKPORT	2 2020-2	2024

	WILL COUNTY					
					MY	P Years
Route/Street	Location	Improvements	Est. Cost	City	Past	Current
GOVERNORS HWY	S OF ILL 50 (CICERO AVE) TO MANHATTAN-MONEE RD Miles = 1.24	RESURFACING ADA IMPROVEMENTS RR FLAGGER	\$1,100,000	UNIVERSITY PARK	2	2020-2024
Miles Roughness(IRI) 1.24 ACCEPTABLE	RuttingAADTTruck PctNHS0.178,05012.1Y					
ILL 50 F GOVERNORS HWY	ROCK CREEK S OF PAULING RD	BRIDGE DECK OVERLAY BRIDGE JOINT REPAIR	\$980,000		2	2020-2024
	PRESERVATION PROJECT					
ILL 53 A	AT WALTER STRAWN DR	CHANNELIZATION PAVEMENT MARKING SAFETY IMPROVEMENTS SHOULDER RECONSTRUCTION MISC TRAFFIC CONTROL MISCELLANEOUS	\$390,000		2	2020-2024
ILL 53 C	GRANT CREEK 0.6 MI S OF W HOFF RD	CULVERT REPLACEMENT	\$1,000,000		3	2020-2024
ILL 53 C	GRANT CREEK 0.6 MI S OF W HOFF RD	LAND ACQUISITION	\$10,000		1	2020-2024
	JOLIET RD TO BELMONT DR Miles = 1.70	RESURFACING	\$1,200,000	ROMEOVILLE	3	2020-2024
Miles Roughness(IRI) 1.70 ACCEPTABLE	Rutting AADT Truck Pct NHS 0.39 31,944 10.7 Y					

				MYP Years
Route/Street Location	Improvements	Est. Cost	City	Past Current
ILL 53REMINGTON BLVD TO OLD CHICAGO DRBOLINGBROOK DRMiles = 0.49	RESURFACING ADA IMPROVEMENTS	\$465,000	BOLINGBROOK	3 2020-2024
Roadway InformationMilesRoughness(IRI)RuttingAADTTruck PctNHS0.19ACCEPTABLE0.1536,5008.2Y0.30NOT ACCEPTABLE0.1710,95015.1Y				
ILL 53 S OF MURPHY DR TO TO ILL 7 (RENWICK RD) INDEPENDENCE BLVD	NEW SHOULDERS	\$972,000	ROMEOVILLE LOCKPORT	5 2020-2024
ILL 59 DUPAGE CO LINE TO ENGLISH ROWS AVE Miles = 2.26	RESURFACING ADA IMPROVEMENTS	\$2,000,000	NAPERVILLE	3 2020-2024
Roadway InformationMilesRoughness(IRI)RuttingAADTTruck PctNHS2.26ACCEPTABLE0.0848,5137.3Y				
ILL 59 AT CHAMPION DR	TRAF SIGNAL INSTALLATION CHANNELIZATION ADA IMPROVEMENTS	\$2,000,000	NAPERVILLE	2 2020-2024
ILL 59 AT CHAMPION DR	LAND ACQUISITION	\$200,000	NAPERVILLE	2 2020-2024
ILL 102 RYAN ST TO KANKAKEE CO LINE WATER ST Miles = 9.67	RESURFACING ADA IMPROVEMENTS RR FLAGGER	\$4,945,000	WILMINGTON	2 2020-2024
Roadway InformationMilesRoughness(IRI)RuttingAADTTruck PctNHS3.71ACCEPTABLE0.154,4259.6Y5.96ACCEPTABLE0.163,1399.5N				

				MYP Years
Route/Street	Location	Improvements	Est. Cost C	City Past Current
ILL 102	AT RAYN'S CREEK 6 MI S OF ILL 53	BRIDGE REPLACEMENT	\$1,047,000	9 2019
			Structure InformationAADTTruck PctStr Num2,10011099017	
ILL 113 MAIN ST	DIVISION ST TO RAILROAD ST Miles = 0.67	RESURFACING ADA IMPROVEMENTS	\$295,000 BRAIDWOC	DD 1 2020-2024
Roadway Information Miles Roughnes 0.67 NOT ACCEP	s(IRI) Rutting AADT Truck Pct NHS			
ILL 126	AT COUNTY LINE RD	CHANNELIZATION	\$1,975,000	5 2020-2024
ILL 126	AT COUNTY LINE RD	LAND ACQUISITION	\$200,000	5 2020-2024
ILL 126	AT COUNTY LINE RD	UTILITY ADJUSTMENT	\$200,000	3 2020-2024
ILL 126 PLAINFIELD RD	AT ESSINGTON AVE 0.1 MI W OF I-55	INTERSECTION RECONSTN	\$1,500,000	11 2020-2024
ILL 126 PLAINFIELD RD	AT ESSINGTON AVE 0.1 MI W OF I-55	BRIDGE WIDENING	\$500,000	1 2020-2024
			Structure InformationADTTruck PctStr Num14,80017099026	

				M	P Years
Route/Street Location	Improvements	Est. Cost	City	Pas	t Current
ILL 126 AT ESSINGTON AVE 0.1 MI W OF I-55 PLAINFIELD RD	UTILITY ADJUSTMENT	\$200,000	•	3	2020-2024
ILL 129 AT STRIP MINE RD WASHINGTON ST	INTERSECTION RECONSTN	\$750,000		11	2020-2024
ILL 129 AT STRIP MINE RD WASHINGTON ST	LAND ACQUISITION	\$180,000		5	2020-2024
ILL 129 AT COAL CITY RD WASHINGTON ST	INTERSECTION RECONSTN	\$1,500,000	WILMINGTON	11	2020-2024
ILL 129 AT COAL CITY RD WASHINGTON ST	LAND ACQUISITION	\$180,000	WILMINGTON	5	2019
ILL 129 S OF COAL CITY RD TO GRUNDY CO LINE WASHINGTON ST (KANKAKEE ST) Miles = 4.33 Miles Roadway Information Miles Miles Roughness(IRI) Roadway N 4.33 ACCEPTABLE 0.14 1,825 0.0	RESURFACING ADA IMPROVEMENTS	\$1,515,000	BRAIDWOOD GODLEY	2	2020-2024
ILL 171 SW OF BOULA AVE TO I-355 (VETERANS MEMORIAL ARCHER AVE TOLLWAY) Miles = 0.87 Roadway Information Miles Roughness(IRI) Rutting AADT Truck Pct NHS 0.87 NOT ACCEPTABLE 0.12 11,808 13.5 Y	RESURFACING ADA IMPROVEMENTS	\$475,000		3	2020-2024

г

			MYP Years
Route/Street Location	Improvements	Est. Cost City	Past Current
BLODGETT RD KELLY RD TO I-55 W FR RD Miles = 1.91	RESURFACING	\$500,000	1 2019
Roadway InformationMilesRoughness(IRI)RuttingAADTTruck PctNHS1.69NOT ACCEPTABLE0.166257.5N0.22NOT ACCEPTABLE0.133759.1N			
BRANDON RD AT DES PLAINES RIVER	BRIDGE REPAIR	\$700,000 JOLIET	2 2020-2024
CENTER ST N OF WORTMAN AVE TO S PLEASANT ST Miles = 0.75	RESURFACING ADA IMPROVEMENTS	\$300,000 JOLIET	2 2020-2024
Roadway InformationMilesRoughness(IRI)RuttingAADTTruck PctNHS0.75NOT ACCEPTABLE0.105,7127.2N			
CENTER ST AT US 52 (MCDONOUGH ST)	BRIDGE NEW DECK BRIDGE SUPERSTRUCTURE	\$2,600,000 JOLIET	3 2020-2024
		Structure InformationADTTruck PctStr Number9,20050990186	NHS Rating N 4
I 55 E FR RD TAYLOR RD TO LOCKPORT ST Miles = 1.11	RESURFACING ADA IMPROVEMENTS	\$400,000 ROMEOVILLE	2 2020-2024
Miles Roughness(IRI) Rutting AADT Truck Pct NHS 1.11 NOT ACCEPTABLE 0.17 3,350 0.0 N			

						M	YP Years
Route/Street	Location		Improvements	Est. Cost	City	Pas	t Current
I 55 E FR RD	BOLINGBROOK DR TO W OF BEA Miles = 2.20	UDIN RD	RESURFACING ADA IMPROVEMENTS	\$905,000	BOLINGBROOK	2	2020-2024
Roadway InformationMilesRoughness(IF1.71ACCEPTABLI0.49NOT ACCEPTAR	E 0.07 3,200 19.5	NHS N N					
I 55 W FR RD	BLUFF RD TO US 6 (EAMES ST) Miles = 1.48		RESURFACING ADA IMPROVEMENTS	\$460,000) CHANNAHON	1	2020-2024
Miles Roughness(IF 1.48 ACCEPTABLE	RI) Rutting AADT Truck Pct E 0.12 0.0	NHS N					
JACKSON ST	AT DES PLAINES RIVER		BRIDGE REHABILITATION	\$3,450,000) JOLIET	1	2020-2024
				Structure Inform AADT Tr 8,050		<u>NHS R</u> N	ating 4
JACKSON ST	AT DES PLAINES RIVER		P.E. (PHASE I)	\$350,000) JOLIET	1	2020-2024
JACKSON ST	AT DES PLAINES RIVER		P.E. (PHASE II)	\$350,000) JOLIET	1	2020-2024
JOLIET RD	I-55 TO SHERMAN RD Miles = 1.60		RESURFACING RR FLAGGER ADA IMPROVEMENTS	\$1,245,000) BOLINGBROOK ROMEOVILLE	3	2020-2024
Miles Roughness(IF 1.60 ACCEPTABLE		<u>NHS</u> N					

				MYP Years
Route/Street	Location	Improvements	Est. Cost City	Past Current
MONEE-MANHATTAN RD	BRYNN DR TO CENTER RD	NEW SHOULDERS MILLED RUMBLE STRIP	\$2,840,000	1 2020-2024
MONEE-MANHATTAN RD	DITCHES 0.3 MI & 3 MI W OF US 45	CULVERT REPLACEMENT	\$500,000	4 2020-2024
NEW AVE	135TH ST TO ILL 171 (STATE ST) Miles = 2.73	RESURFACING	\$975,000 ROMEOVILLE LOCKPORT	2 2020-2024
Roadway Information Miles Roughness(IF 2.73 NOT ACCEPTA				
OLD CHICAGO RD	WESLEY TOWNSHIP LINE TO ILL 102 Miles = 3.50	RESURFACING ADA IMPROVEMENTS	\$1,310,000	2 2020-2024
Roadway Information Miles Roughness(IF 3.50 NOT ACCEPTA				
RICHARDS ST	AT HICKORY CREEK N OF I-80	BRIDGE SUPERSTRUCTURE	\$3,190,000 JOLIET	14 2020-2024
			Structure InformationAADTTruck PctStr Number8,800100990123	NHS Rating N 4
VARIOUS	MOVABLE BRIDGES IN JOLIET AREA	BRIDGE ELECTRICAL WORK	\$2,500,000 JOLIET	1 2019

DISTRICT-WIDE

FY 2019-2024

PROPOSED HIGHWAY IMPROVEMENT PROGRAM

					M	YP Years
Route/Street	Location	Improvements	Est. Cost	City	Pas	t Current
VARIOUS	VARIOUS LOCATIONS	BRIDGE DECK WATERPROOFING	\$2,000,000		2	2020-2024
	PRESERVATION PROJECT					
VARIOUS	BUREAU OF MATERIALS - VARIOUS QUALITY ASSURANCE TESTING	CE QA/MATERIALS TESTING	\$500,000		2	2019
VARIOUS	BUREAU OF MATERIALS - VARIOUS QUALITY ASSURANCE TESTING	CE QA/MATERIALS TESTING	\$500,000		1	2020-2024
VARIOUS	CHANGE ORDER RESERVE	CHANGE ORDERS	\$1,000,000		1	2019
VARIOUS	BUREAU OF CONSTRUCTION - VARIOUS CONSTRUCTION ENGINEERING	CONSTRUCTION ENGINEERING	\$1,500,000		2	2019
VARIOUS	BUREAU OF CONSTRUCTION - VARIOUS CONSTRUCTION ENGINEERING	CONSTRUCTION ENGINEERING	\$500,000		4	2020-2024
VARIOUS	BUREAU OF TRAFFIC - ELECTRICAL MAINTENANCE & INSPECTION	CONSTRUCTION ENGINEERING	\$250,000		2	2019
VARIOUS	BUREAU OF MAINTENANCE - VARIOUS LANDSCAPE ARCHITECTURAL SERVICES	CONSTRUCTION ENGINEERING	\$1,000,000		4	2019
VARIOUS	BUREAU OF MAINTENANCE - VARIOUS LANDSCAPE ARCHITECTURAL SERVICES	CONSTRUCTION ENGINEERING	\$750,000		4	2020-2024

					MY	'P Years
Route/Street	Location	Improvements	Est. Cost	City	Pas	t Current
VARIOUS	VARIOUS LOCATIONS - SOUTH AREA	DRAINAGE	\$400,000		2	2020-2024
VARIOUS	VARIOUS LOCATIONS - CENTRAL AREA	DRAINAGE	\$400,000		2	2020-2024
VARIOUS	VARIOUS HIGH MAST LIGHTING REPLACEMENT	LIGHTING	\$3,500,000		3	2019
VARIOUS	DISTRICT MISCELLANEOUS	MISCELLANEOUS PROJECTS	\$2,000,000		4	2019
VARIOUS	DISTRICT MISCELLANEOUS	MISCELLANEOUS PROJECTS	\$4,000,000		4	2020-2024
VARIOUS	VARIOUS PH I SURVEYS	P.E. SURVEYS (PHASE I)	\$500,000		2	2019
VARIOUS	BUREAU OF PROGRAMMING - PROJECT STUDIES	P.E. (PHASE I)	\$6,700,000		4	2019
VARIOUS	BUREAU OF PROGRAMMING - PROJECT STUDIES	P.E. (PHASE I)	\$1,500,000		4	2020-2024
VARIOUS	BUREAU OF PROGRAMMING - VARIOUS DRAINAGE STUDIES & HYDRAULIC REPORTS	P.E. (PHASE I)	\$150,000		1	2019
VARIOUS		P.E. (PHASE I)	\$150,000		1	2

T

					M	'P Years
Route/Street	Location	Improvements	Est. Cost	City	Pas	t Current
VARIOUS	BUREAU OF PROGRAMMING - VARIOUS ENVIRONMENTAL STUDIES PROJECT MANAGEMENT	P.E. (PHASE I)	\$300,000		2	2019
VARIOUS	BUREAU OF PROGRAMMING - VARIOUS ENVIRONMENTAL STUDIES PROJECT MANAGEMENT	P.E. (PHASE I)	\$600,000		3	2020-2024
VARIOUS	BUREAU OF PROGRAMMING - VARIOUS ENVIRONMENTAL STUDIES MANAGEMENT	P.E. (PHASE I)	\$300,000		4	2019
VARIOUS	BUREAU OF PROGRAMMING - VARIOUS ENVIRONMENTAL STUDIES MANAGEMENT	P.E. (PHASE I)	\$300,000		1	2020-2024
VARIOUS	BUREAU OF TRAFFIC - SCAT STUDIES	P.E. (PHASE II)	\$800,000		2	2019
VARIOUS	BUREAU OF TRAFFIC - TRAFFIC STUDIES	P.E. (PHASE II)	\$400,000		2	2019
VARIOUS	BUREAU OF TRAFFIC - TRAFFIC STUDIES PROGRAM MANAGEMENT	P.E. (PHASE II)	\$500,000		2	2019
VARIOUS	BUREAU OF TRAFFIC - TRAFFIC STUDIES PROGRAM MANAGEMENT	P.E. (PHASE II)	\$500,000		1	2020-2024
VARIOUS	BUREAU OF ELECTRICAL - VARIOUS ITS	P.E. (PHASE II)	\$800,000		2	2020-2024

					M	P Years
Route/Street	Location	Improvements	Est. Cost	City	Pas	t Current
VARIOUS	BUREAU OF ELECTRICAL - VARIOUS PUMP STATIONS	P.E. (PHASE II)	\$800,000		2	2020-2024
VARIOUS	BUREAU OF DESIGN - PLAN PREPARATION	P.E. (PHASE II)	\$1,750,000		2	2019
VARIOUS	BUREAU OF DESIGN - PLAN PREPARATION	P.E. (PHASE II)	\$2,700,000		2	2020-2024
VARIOUS	BUREAU OF DESIGN - PLAN PREPARATION - STRUCTURES	P.E. (PHASE II)	\$2,000,000		2	2019
VARIOUS	BUREAU OF DESIGN - PLAN PREPARATION - STRUCTURES	P.E. (PHASE II)	\$3,000,000		2	2020-2024
VARIOUS	BUREAU OF DESIGN - PROJECT SUPPORT	P.E. (PHASE II)	\$2,675,000		2	2019
VARIOUS	BUREAU OF DESIGN - PROJECT SUPPORT	P.E. (PHASE II)	\$675,000		2	2020-2024
VARIOUS	BUREAU OF DESIGN - WASTE ASSESMENT	P.E. (PHASE II)	\$4,500,000		2	2019
VARIOUS	BUREAU OF DESIGN - WASTE ASSESMENT	P.E. (PHASE II)	\$8,500,000		2	2020-2024

					MY	P Years
Route/Street	Location	Improvements	Est. Cost	City	Pas	t Current
VARIOUS	BUREAU OF DESIGN - VALUE ENGINEERING	P.E. (PHASE II)	\$375,000		2	2019
VARIOUS	BUREAU OF DESIGN - VARIOUS SUBSURFACE UTILITY ENGINEERING	P.E. (PHASE II)	\$4,000,000		2	2020-2024
VARIOUS	BUREAU OF DESIGN - VARIOUS LOCATIONS	P.E. SURVEYS (PHASE II)	\$600,000		1	2019
VARIOUS	BUREAU OF OPERATIONS - SIGN STRUCTURE & HIGH MAST TOWER STRUCTURAL INSPECTIONS	P.E. (PHASE II)	\$500,000		2	2020-2024
VARIOUS	BUREAU OF MAINTENANCE - VARIOUS BRIDGE INSPECTIONS	P.E. (PHASE II)	\$350,000		4	2019
VARIOUS	BUREAU OF MAINTENANCE - VARIOUS BRIDGE INSPECTIONS	P.E. (PHASE II)	\$350,000		2	2020-2024
VARIOUS	BUREAU OF MATERIALS - VARIOUS GEOTECHNICAL	P.E. (PHASE II)	\$500,000		4	2019
VARIOUS	LOCAL ROADS CONSULTANT	P.E. PROJECT MANAGERS	\$750,000		1	2019
VARIOUS	LOCAL ROADS CONSULTANT	P.E. PROJECT MANAGERS	\$4,250,000		1	2020-2024

					MYF	P Years
Route/Street	Location	Improvements	Est. Cost	City	Past	Current
VARIOUS	PRE-LAND ACQUISITION ACTIVITY	PRE-ACQUISITION ACTIVITY	\$500,000		4	2019
VARIOUS	POST-LAND ACQUISITION ACTIVITY	POST-ACQUISITION ACTIVITY	\$500,000		4	2019

DISTRICT 1

FY 2019-2022

PROPOSED LOCAL PROJECTS

					M	P Years
Route/Street	Location	Improvements	Est. Cost	City	Pas	t Current
US 6 ILL 7	143RD ST TO 167TH ST Miles = 3.00	ADDITIONAL LANES	\$37,000,000	ORLAND PARK	3	2020-2024
US 6 ILL 7	143RD ST TO 167TH ST	CONSTRUCTION ENGINEERING	\$1,000,000	ORLAND PARK	3	2020-2024
US 30 LINCOLN HWY	RIDGELAND AVE TO CENTRAL AVE	LIGHTING	\$906,000	MATTESON	6	2020-2024
ILL 7 143RD ST	WOLF RD TO US 45 (LAGRANGE RD) Miles = 1.99	WIDENING & RESURFACING	\$14,000,000	ORLAND PARK	16	2019
ILL 7 143RD ST	WOLF RD TO US 45 (LAGRANGE RD)	CONSTRUCTION ENGINEERING	\$980,000	ORLAND PARK	12	2019
ILL 50 CICERO AVE	N OF 205TH ST TO US 30 (LINCOLN HWY)	LIGHTING	\$155,000	MATTESON	4	2020-2024
ILL 50 ILL 83 CICERO AVE	128TH ST TO 143RD ST	SAFETY IMPROVEMENTS	\$1,168,000	CRESTWOOD	4	2020-2024
9TH AVE	AT SILVER CREEK	BRIDGE REPLACEMENT	\$1,760,000	MELROSE PARK	2	2020-2024
	ILLINOIS MAJOR BRIDGE PROGRAM LOCAL PROJECT;	CONTINGENT UPON LOCAL AGENCY PROVIDING M.	ATCHING FUNDS.			
17TH AVE	AT SILVER CREEK	P.E. (PHASE II)	\$124,000	MELROSE PARK	2	2019

					M	'P Years
Route/Street	Location	Improvements	Est. Cost	City	Pas	t Current
17TH AVE	AT SILVER CREEK	BRIDGE REMOVAL/DEMOLITION	\$1,750,000	MELROSE PARK	2	2020-2024
17TH AVE	AT SILVER CREEK	CONSTRUCTION ENGINEERING	\$140,000	MELROSE PARK	2	2020-2024
31ST ST	OVER CN RR & METRA ELECTRIC RR	BRIDGE REPLACEMENT	\$12,134,000	CHICAGO	13	2019
	ILLINOIS MAJOR BRIDGE PROGRAM LOCAL PROJECT; COI	NTINGENT UPON LOCAL AGENCY PROVIDING M	ATCHING FUNDS.			
31ST ST	OVER CN RR & METRA ELECTRIC RR	CONSTRUCTION ENGINEERING	\$1,348,000	CHICAGO	11	2019
	ILLINOIS MAJOR BRIDGE PROGRAM LOCAL PROJECT; COI	NTINGENT UPON LOCAL AGENCY PROVIDING M	ATCHING FUNDS.			
71ST ST	AT ILL 43 (HARLEM AVE)	CHANNELIZATION	\$315,000	BEDFORD PARK	3	2020-2024
71ST ST	AT SAYRE AVE	CHANNELIZATION	\$100,000	BEDFORD PARK	3	2020-2024
71ST ST	STONY ISLAND AVE TO JEFFERY BLVD	LANDSCAPING	\$1,980,000	CHICAGO	1	2020-2024
71ST ST	STONY ISLAND AVE TO JEFFERY BLVD	CONSTRUCTION ENGINEERING	\$220,000	CHICAGO	1	2020-2024
76TH AVE	131ST ST TO 135TH ST Miles = 0.47	RESURFACING	\$358,000	PALOS HEIGHTS	2	2020-2024

					MYP Years		
Route/Street	Location	Improvements	Est. Cost	City	Past	t Current	
76TH AVE	131ST ST TO 135TH ST	CONSTRUCTION ENGINEERING	\$36,000	PALOS HEIGHTS	2	2020-2024	
79TH ST N FR RD	GARDEN LN TO OAK GROVE AVE	SIDEWALKS	\$133,000	JUSTICE	2	2019	
79TH ST N FR RD	GARDEN LN TO OAK GROVE AVE	CONSTRUCTION ENGINEERING	\$7,000	JUSTICE	2	2019	
80TH AVE	151ST ST TO 0.2 MI S OF WHEELER DR	CHANNELIZATION	\$2,320,000	TINLEY PARK ORLAND PARK	1	2020-2024	
80TH AVE	151ST ST TO 0.2 MI S OF WHEELER DR	CONSTRUCTION ENGINEERING	\$240,000	TINLEY PARK ORLAND PARK	1	2020-2024	
84TH AVE	159TH ST TO 171ST ST Miles = 1.52	RESURFACING	\$980,000	TINLEY PARK	7	2019	
84TH AVE	159TH ST TO 171ST ST	CONSTRUCTION ENGINEERING	\$67,000	TINLEY PARK	4	2019	
99TH ST	AT RIDGELAND AVE	P.E. (PHASE II)	\$29,000	CHICAGO RIDGE OAK LAWN	3	2019	
111TH ST	COTTAGE GROVE AVE TO NS RR Miles = 0.24	RESURFACING	\$1,800,000	CHICAGO	1	2019	

					MYP Years	
Route/Street	Location	Improvements	Est. Cost	City	Past	Current
111TH ST	COTTAGE GROVE AVE TO NS RR	CONSTRUCTION ENGINEERING	\$200,000	CHICAGO	1	2019
111TH ST	RIDGELAND AVE TO CENTRAL AVE Miles = 1.01	RESURFACING	\$523,000	CHICAGO RIDGE	1	2019
111TH ST	RIDGELAND AVE TO CENTRAL AVE	CONSTRUCTION ENGINEERING	\$42,000	CHICAGO RIDGE	1	2019
123RD ST 86TH AVE	123RD ST: S 87TH AVE TO ILL 7; 86TH AVE: 122ND PL TO ILL 7	P.E. (PHASE I)	\$53,000	PALOS PARK	5	2019
123RD ST 86TH AVE	123RD ST: S 87TH AVE TO ILL 7; 86TH AVE: 122ND PL TO ILL 7	P.E. (PHASE II)	\$53,000	PALOS PARK	4	2020-2024
123RD ST 86TH AVE	123RD ST: S 87TH AVE TO ILL 7; 86TH AVE: 122ND PL TO ILL 7	CHANNELIZATION	\$613,000	PALOS PARK	6	2020-2024
123RD ST 86TH AVE	123RD ST: S 87TH AVE TO ILL 7; 86TH AVE: 122ND PL TO ILL 7	CONSTRUCTION ENGINEERING	\$53,000	PALOS PARK	6	2020-2024
123RD ST	76TH AVE TO HARLEM AVE Miles = 0.50	RECONSTRUCTION	\$1,530,000	PALOS HEIGHTS	3	2019
123RD ST	76TH AVE TO HARLEM AVE	CONSTRUCTION ENGINEERING	\$184,000	PALOS HEIGHTS	3	2019

					MY	'P Years
Route/Street	Location	Improvements	Est. Cost	City	Pas	t Current
124TH ST	ASHLAND AVE TO HALSTED ST	LIGHTING	\$240,000	CALUMET PARK	4	2020-2024
124TH ST	ASHLAND AVE TO HALSTED ST	CONSTRUCTION ENGINEERING	\$12,000	CALUMET PARK	4	2020-2024
131ST ST	DERBY RD TO BELL RD	P.E. (PHASE II)	\$96,000	LEMONT	4	2019
131ST ST	DERBY RD TO BELL RD	BIKEWAY	\$1,100,000	LEMONT	4	2020-2024
131ST ST	DERBY RD TO BELL RD	CONSTRUCTION ENGINEERING	\$120,000	LEMONT	4	2020-2024
131ST ST	PULASKI RD TO KEDZIE AVE	P.E. (PHASE II)	\$240,000	ALSIP	3	2019
131ST ST	PULASKI RD TO KEDZIE AVE Miles = 0.99	PAVING	\$5,373,000	ALSIP	3	2020-2024
131ST ST	PULASKI RD TO KEDZIE AVE	CONSTRUCTION ENGINEERING	\$240,000	ALSIP	3	2020-2024
135TH ST	LARAMIE BLVD TO CICERO AVE	BIKEWAY	\$1,175,000	CRESTWOOD	2	2020-2024

T

					M	P Years
Route/Street	Location	Improvements	Est. Cost	City	Pas	t Current
135TH ST	LARAMIE BLVD TO CICERO AVE	CONSTRUCTION ENGINEERING	\$132,000	CRESTWOOD	2	2020-2024
143RD ST	WILL-COOK RD TO WOLF RD Miles = 1.00	WIDENING & RESURFACING	\$4,265,000	ORLAND PARK	8	2020-2024
143RD ST	WILL-COOK RD TO WOLF RD	CONSTRUCTION ENGINEERING	\$462,000	ORLAND PARK	8	2020-2024
151ST ST	WEST AVE TO US 45 (LAGRANGE RD) Miles = 0.50	WIDENING & RESURFACING	\$5,784,000	ORLAND PARK	4	2019
151ST ST	AT WEST AVE Miles = 0.01	RECONSTRUCTION	\$750,000	ORLAND PARK	4	2019
151ST ST	AT WEST AVE	CONSTRUCTION ENGINEERING	\$80,000	ORLAND PARK	4	2019
154TH ST	9TH AVE TO STATE ST Miles = 0.37	RESURFACING	\$190,000	SOUTH HOLLAND PHOENIX	4	2020-2024
154TH ST	9TH AVE TO STATE ST	CONSTRUCTION ENGINEERING	\$14,000	SOUTH HOLLAND PHOENIX	4	2020-2024
171ST ST	PARK AVE TO ASHLAND AVE	LAND ACQUISITION	\$70,000	EAST HAZEL CREST	2	2020-2024

					M	P Years
Route/Street	Location	Improvements	Est. Cost	City	Pas	t Current
172ND ST WESTVIEW AVE	HALSTED ST TO THORNTON CL Miles = 0.47	RESURFACING	\$500,000	SOUTH HOLLAND	1	2020-2024
172ND ST WESTVIEW AVE	HALSTED ST TO THORNTON CL	CONSTRUCTION ENGINEERING	\$54,000	SOUTH HOLLAND	1	2020-2024
187TH ST	AT CHICAGO HEIGHTS-GLENWOOD RD	P.E. (PHASE II)	\$280,000	GLENWOOD	4	2019
187TH ST	AT CHICAGO HEIGHTS-GLENWOOD RD	INTERSECTION IMPROVEMENT	\$4,000,000	GLENWOOD	7	2019
187TH ST	AT CHICAGO HEIGHTS-GLENWOOD RD	CONSTRUCTION ENGINEERING	\$210,000	GLENWOOD	7	2019
AUSTIN BLVD	CERMAK RD TO 29TH ST Miles = 0.80	RESURFACING	\$1,651,000	CICERO	2	2020-2024
AUSTIN BLVD	CERMAK RD TO 29TH ST	CONSTRUCTION ENGINEERING	\$149,000	CICERO	2	2020-2024
BALMORAL AVE	E OF I-294 (TRI-STATE TOLLWAY)	P.E. (PHASE I)	\$400,000	ROSEMONT	3	2019
BALMORAL AVE	ROOSEVELT RD TO CANTERBURY ST Miles = 0.50	RECONSTRUCTION	\$1,155,000	WESTCHESTER	1	2019

.....

					MYP Years	
Route/Street	Location	Improvements	Est. Cost	City	Past	Current
BRAGA DR W 16TH ST S 21ST AVE W 19TH ST	BRAGA DR: S 25TH AVE TO W 16TH ST; W 16TH ST: BRAGA DR TO S 21ST AVE; S 21ST AVE: W 16TH ST TO W 19TH ST; W 19TH ST: S 21ST AVE TO S 17TH AVE Miles = 0.75	RECONSTRUCTION	\$3,800,000	BROADVIEW	1	2019
BRAGA DR W 16TH ST S 21ST AVE W 19TH ST	BRAGA DR: S 25TH AVE TO W 16TH ST; W 16TH ST: BRAGA DR TO S 21ST AVE; S 21ST AVE: W 16TH ST TO W 19TH ST; W 19TH ST: S 21ST AVE TO S 17TH AVE	CONSTRUCTION ENGINEERING	\$515,000	BROADVIEW	1	2019
BRICKVALE DR	AT WILLOW CREEK	P.E. (PHASE II)	\$56,000	ELK GROVE VILLAGE	3	2019
BRICKVALE DR	AT WILLOW CREEK	LAND ACQUISITION	\$8,000	ELK GROVE VILLAGE	3	2019
BRICKVALE DR	AT WILLOW CREEK	CULVERT REPLACEMENT	\$520,000	ELK GROVE VILLAGE	3	2019
BRICKVALE DR	AT WILLOW CREEK	CONSTRUCTION ENGINEERING	\$40,000	ELK GROVE VILLAGE	3	2019
BROADWAY ST / 19TH AVE	AT SILVER CREEK	P.E. (PHASE II)	\$96,000	MELROSE PARK	2	2019
BROADWAY ST / 19TH AVE	AT SILVER CREEK	BRIDGE REPLACEMENT	\$1,200,000	MELROSE PARK	2	2019

					MYP Year	
Route/Street	Location	Improvements	Est. Cost	City	Pas	t Current
BROADWAY ST / 19TH AVE	AT SILVER CREEK	CONSTRUCTION ENGINEERING	\$96,000	MELROSE PARK	2	2019
BROOKFIELD AVE	AT SALT CREEK	P.E. (PHASE II)	\$96,000	BROOKFIELD	3	2019
BROOKFIELD AVE	AT SALT CREEK	BRIDGE REPLACEMENT	\$1,570,000	BROOKFIELD	3	2020-2024
BROOKFIELD AVE	AT SALT CREEK	CONSTRUCTION ENGINEERING	\$96,000	BROOKFIELD	3	2020-2024
BURNHAM AVE	SIBLEY BLVD TO E 154TH ST	LIGHTING	\$546,000	CALUMET CITY	6	2020-2024
BURNHAM AVE	SIBLEY BLVD TO E 154TH ST	CONSTRUCTION ENGINEERING	\$38,000	CALUMET CITY	6	2020-2024
CENTRAL AVE	BURLINGTON AVE TO 47TH ST Miles = 0.27	RECONSTRUCTION	\$2,719,000	WESTERN SPRINGS	2	2020-2024
CENTRAL AVE	BURLINGTON AVE TO 47TH ST	CONSTRUCTION ENGINEERING	\$228,000	WESTERN SPRINGS	2	2020-2024
CENTRAL AVE	GREEN BAY RD TO SHERIDAN RD	P.E. (PHASE II)	\$352,000	WILMETTE	2	2019

				P Years		
Route/Street	Location	Improvements	Est. Cost	City	Past	Current
CENTRAL AVE	GREEN BAY RD TO SHERIDAN RD Miles = 1.10	RECONSTRUCTION	\$5,912,000	WILMETTE	2	2019
CENTRAL AVE	GREEN BAY RD TO SHERIDAN RD	CONSTRUCTION ENGINEERING	\$409,000	WILMETTE	2	2019
CENTRAL AVE	US 30 (LINCOLN HWY) TO CN RR	P.E. (PHASE I)	\$91,000	MATTESON	4	2020-2024
CENTRAL AVE	US 30 (LINCOLN HWY) TO CN RR	P.E. (PHASE II)	\$189,000	MATTESON	7	2020-2024
CENTRAL AVE	US 30 (LINCOLN HWY) TO CN RR Miles = 1.00	RECONSTRUCTION	\$2,300,000	MATTESON	7	2020-2024
CENTRAL ST	AT N SHORE CHANNEL	P.E. (PHASE II)	\$320,000	EVANSTON	2	2019
CENTRAL ST	AT N SHORE CHANNEL	BRIDGE REPLACEMENT	\$5,500,000	EVANSTON	2	2020-2024
CENTRAL ST	AT N SHORE CHANNEL	CONSTRUCTION ENGINEERING	\$440,000	EVANSTON	2	2020-2024
CHERRY ST	AT METRA / UP RR	P.E. (PHASE II)	\$80,000	WINNETKA	3	2019

					M	P Years
Route/Street	Location	Improvements	Est. Cost	City	Pas	t Current
CHERRY ST	AT METRA / UP RR	BRIDGE REPLACEMENT	\$1,200,000	WINNETKA	3	2020-2024
CHERRY ST	AT METRA / UP RR	CONSTRUCTION ENGINEERING	\$96,000	WINNETKA	3	2020-2024
CHICAGO AVE	AT CHICAGO RIVER	BRIDGE REHABILITATION	\$7,200,000	CHICAGO	13	2019
	ILLINOIS MAJOR BRIDGE PROGRAM LOCAL PROJECT; CON	ITINGENT UPON LOCAL AGENCY PROVIDING M.	ATCHING FUNDS.			
COUNTY LINE RD	60TH ST TO LONGWOOD DR	BIKEWAY	\$379,000	BURR RIDGE	4	2019
CUSTER AVE	OGDEN AVE TO 47TH ST Miles = 0.74	RESURFACING	\$1,651,000	LYONS	3	2019
CUSTER AVE	OGDEN AVE TO 47TH ST	CONSTRUCTION ENGINEERING	\$188,000	LYONS	3	2019
DEVON AVE	LINCOLN AVE TO MCCORMICK BLVD	LANDSCAPING	\$3,800,000	LINCOLNWOOD	2	2020-2024
DEVON AVE	LINCOLN AVE TO MCCORMICK BLVD	CONSTRUCTION ENGINEERING	\$200,000	LINCOLNWOOD	2	2020-2024
DIVISION ST	VERMONT ST TO BROADWAY ST Miles = 0.34	RESURFACING	\$636,000	BLUE ISLAND	1	2019

					MY	'P Years
Route/Street	Location	Improvements	Est. Cost	City	Pas	t Current
DIVISION ST	VERMONT ST TO BROADWAY ST	CONSTRUCTION ENGINEERING	\$76,000	BLUE ISLAND	1	2019
FORESTVIEW AVE 134TH ST	HALSTED ST TO S PERRY AVE	P.E. (PHASE II)	\$88,000	RIVERDALE	7	2019
FORESTVIEW AVE 134TH ST	HALSTED ST TO S PERRY AVE Miles = 0.85	RECONSTRUCTION	\$1,430,000	RIVERDALE	8	2020-2024
FORESTVIEW AVE 134TH ST	HALSTED ST TO S PERRY AVE	CONSTRUCTION ENGINEERING	\$97,000	RIVERDALE	8	2020-2024
FRANKLIN AVE	RUNGE ST TO MANNHEIM RD	P.E. (PHASE II)	\$1,080,000	FRANKLIN PARK	1	2019
GLADSTONE ST	AT ADDISON CREEK	P.E. (PHASE II)	\$56,000	WESTCHESTER	3	2019
GLADSTONE ST	AT ADDISON CREEK	BRIDGE REPLACEMENT	\$700,000	WESTCHESTER	3	2020-2024
GLADSTONE ST	AT ADDISON CREEK	CONSTRUCTION ENGINEERING	\$56,000	WESTCHESTER	3	2020-2024
GROSS POINT RD	OLD ORCHARD RD TO GOLF RD Miles = 0.69	RELOCATION	\$3,566,000	SKOKIE	9	2019

					MY	P Years
Route/Street	Location	Improvements	Est. Cost	City	Past	Current
GROSS POINT RD	OLD ORCHARD RD TO GOLF RD	CONSTRUCTION ENGINEERING	\$519,000	SKOKIE	1	2019
HARRISON ST	OVER UNION STATION RR TRACKS	BRIDGE REHABILITATION	\$9,216,000	CHICAGO	11	2019
	ILLINOIS MAJOR BRIDGE PROGRAM LOCAL PROJEC	CT; CONTINGENT UPON JOINT FUNDING AGREEMENT B	ETWEEN IDOT, ICC, RA	ILROAD AND LOCAL AGENCY.		
HARRISON ST	OVER UNION STATION RR TRACKS	CONSTRUCTION ENGINEERING	\$1,024,000	CHICAGO	11	2019
	ILLINOIS MAJOR BRIDGE PROGRAM LOCAL PROJEC	CT; CONTINGENT UPON JOINT FUNDING AGREEMENT B	ETWEEN IDOT, ICC, RA	ILROAD AND LOCAL AGENCY.		
HOWARD ST	MILWAUKEE AVE TO LEHIGH AVE	LIGHTING	\$4,321,000	NILES	5	2020-2024
HOWARD ST	MILWAUKEE AVE TO LEHIGH AVE	CONSTRUCTION ENGINEERING	\$343,000	NILES	5	2020-2024
ILLINOIS ST	ORCHARD DR TO WESTERN AVE Miles = 0.68	RESURFACING	\$1,447,000	PARK FOREST CHICAGO HEIGHTS	2	2020-2024
ILLINOIS ST	ORCHARD DR TO WESTERN AVE	CONSTRUCTION ENGINEERING	\$111,000	PARK FOREST CHICAGO HEIGHTS	2	2020-2024
JOE ORR RD	BURNHAM AVE TO INDIANA STATE LINE	P.E. (PHASE II)	\$114,000	LYNWOOD	4	2019
JOE ORR RD	BURNHAM AVE TO INDIANA STATE LINE	LAND ACQUISITION	\$256,000	LYNWOOD	4	2019

					M	'P Years
Route/Street	Location	Improvements	Est. Cost	City	Pas	t Current
JOE ORR RD	BURNHAM AVE TO INDIANA STATE LINE Miles = 0.26	NEW CONSTRUCTION	\$2,042,000	LYNWOOD	17	2020-2024
JOLIET AVE	39TH ST TO 47TH ST Miles = 1.02	RESURFACING	\$720,000	LYONS	1	2019
JOLIET AVE	39TH ST TO 47TH ST	CONSTRUCTION ENGINEERING	\$48,000	LYONS	1	2019
LAKE ST	HARLEM AVE TO AUSTIN BLVD Miles = 1.60	RECONSTRUCTION	\$15,000,000	OAK PARK	2	2020-2024
LAKE ST	HARLEM AVE TO AUSTIN BLVD	CONSTRUCTION ENGINEERING	\$960,000	OAK PARK	2	2020-2024
LAKE ST	AT BROADWAY AVE (N 19TH AVE)	TRAF SIGNAL REPLACEMENT	\$140,000	MELROSE PARK	4	2020-2024
LAKE ST	AT BROADWAY AVE (N 19TH AVE)	CONSTRUCTION ENGINEERING	\$13,000	MELROSE PARK	4	2020-2024
MAIN ST BUTLER ST	E END AVE TO 21ST ST Miles = 0.42	RECONSTRUCTION	\$1,620,000	CHICAGO HEIGHTS	7	2019
MAIN ST BUTLER ST	E END AVE TO 21ST ST	CONSTRUCTION ENGINEERING	\$170,000	CHICAGO HEIGHTS	7	2019

					MY	P Years
Route/Street	Location	Improvements	Est. Cost	City	Past	Current
MAIN ST BICYCLE SIDE PATH	ILLINOIS ST TO ILL 83	P.E. (PHASE II)	\$128,000	LEMONT	4	2019
MAIN ST BICYCLE SIDE PATH	ILLINOIS ST TO ILL 83	BIKEWAY	\$1,600,000	LEMONT	4	2020-2024
MAIN ST BICYCLE SIDE PATH	ILLINOIS ST TO ILL 83	CONSTRUCTION ENGINEERING	\$192,000	LEMONT	4	2020-2024
MATTESON AVE	AT ILL 50 (CICERO AVE)	TRAF SIGNAL INSTALLATION	\$364,000	MATTESON	7	2020-2024
MCCARTHY RD	ILLINOIS ST TO WALKER RD	BIKEWAY	\$1,557,000	LEMONT	4	2019
MCCARTHY RD	ILLINOIS ST TO WALKER RD	CONSTRUCTION ENGINEERING	\$138,000	LEMONT	4	2019
MIDLOTHIAN TURNPIKE	CENTRAL AVE TO PULASKI RD	BIKEWAY	\$1,650,000	CRESTWOOD MIDLOTHIAN	1	2019
MUSEUM DR	AT US 12 (95TH ST)	P.E. (PHASE II)	\$53,000	OAK LAWN	4	2019
MUSEUM DR	AT US 12 (95TH ST)	TRAF SIGNAL INSTALLATION	\$4,148,000	OAK LAWN	5	2019

					MY	P Years
Route/Street	Location	Improvements	Est. Cost	City	Past	Current
MUSEUM DR	AT US 12 (95TH ST)	CONSTRUCTION ENGINEERING	\$272,000	OAK LAWN	5	2019
N SMITH ST	ILL 68 TO WILSON ST Miles = 1.84	RESURFACING	\$1,500,000	PALATINE	1	2019
N SMITH ST	ILL 68 TO WILSON ST	CONSTRUCTION ENGINEERING	\$120,000	PALATINE	1	2019
NATIONAL PKWY	PLUM GROVE RD TO ILL 58	BIKEWAY	\$5,544,000	SCHAUMBURG	3	2019
OAKWOOD DR	175TH ST TO STONEBRIDGE DR Miles = 0.59	RESURFACING	\$374,000	HAZEL CREST	5	2020-2024
OLD ORCHARD RD	HARMS RD TO US 41 (SKOKIE BLVD)	SIGNAL TIMING/PROGRESSION	\$800,000	SKOKIE	6	2019
	SAFETEA-LU HIGH PRIORITY PROJECT. STATE AND	D/OR LOCAL MATCH REQUIRED.				
OLD RIVER RD	AT ILL 19 (IRVING PARK RD)	INTERSECTION IMPROVEMENT	\$827,000	SCHILLER PARK	3	2020-2024
OLD RIVER RD	AT ILL 19 (IRVING PARK RD)	CONSTRUCTION ENGINEERING	\$79,000	SCHILLER PARK	3	2020-2024
PULASKI RD / CRAWFORD AVE	AT 183RD ST Miles = 0.01	WIDENING & RESURFACING	\$3,122,000	COUNTRY CLUB HILLS	7	2019

T

					MY	P Years
Route/Street	Location	Improvements	Est. Cost	City	Past	Current
PULASKI RD / CRAWFORD AVE	AT 183RD ST	CONSTRUCTION ENGINEERING	\$298,000	COUNTRY CLUB HILLS	7	2019
ROBERTS RD	79TH ST TO 87TH ST	P.E. (PHASE I) P.E. (PHASE II)	\$5,000	BRIDGEVIEW JUSTICE HICKORY HILLS	14	2020-2024
ROBERTS RD	AT 111TH ST	INTERSECTION IMPROVEMENT	\$1,300,000	PALOS HILLS	1	2019
ROBERTS RD	AT 111TH ST	CONSTRUCTION ENGINEERING	\$80,000	PALOS HILLS	1	2019
SAUK TRAIL	RICHTON SQUARE RD TO CENTRAL PARK AVE	P.E. (PHASE I)	\$9,000	RICHTON PARK	1	2019
SAUK TRAIL	RICHTON SQUARE RD TO CENTRAL PARK AVE	P.E. (PHASE II)	\$10,000	RICHTON PARK	1	2019
SHERIDAN RD BROADWAY ST	DEVON AVE TO HOLLYWOOD AVE	TRAF SIGNAL INSTALLATION	\$828,000	CHICAGO	4	2019
	SAFETEA-LU HIGH PRIORITY PROJECT. STATE AND/OR L THIS EARMARK WILL BE FUNDED SEPARATELY.	OCAL MATCH REQUIRED.				
SHERIDAN RD BROADWAY ST	DEVON AVE TO HOLLYWOOD AVE	CONSTRUCTION ENGINEERING	\$92,000	CHICAGO	4	2019
	SAFETEA-LU HIGH PRIORITY PROJECT. STATE AND/OR L THIS EARMARK WILL BE FUNDED SEPARATELY.	OCAL MATCH REQUIRED.				

					MY	P Years
Route/Street	Location	Improvements	Est. Cost	City	Past	Current
STONEBRIDGE DR	OAKWOOD DR TO KEDZIE AVE Miles = 0.23	RESURFACING	\$173,000	HAZEL CREST	5	2020-2024
VAN DAM RD	AT US 6	LAND ACQUISITION	\$112,000	SOUTH HOLLAND	4	2019
VARIOUS	ADA RAMP IMPROVEMENT PROJECT (56 & 60 - CENTRAL)	SIDEWALKS	\$5,400,000	CHICAGO	3	2019
VARIOUS	ADA RAMP IMPROVEMENT PROJECT (56 & 60 - CENTRAL)	CONSTRUCTION ENGINEERING	\$600,000	CHICAGO	3	2019
VARIOUS	ARTERIAL ST RESURFACING (#83 NORTH)	RESURFACING	\$7,200,000	CHICAGO	4	2019
VARIOUS	ARTERIAL ST RESURFACING (#83 NORTH)	CONSTRUCTION ENGINEERING	\$800,000	CHICAGO	4	2019
VARIOUS	ARTERIAL ST RESURFACING (#84 CENTRAL)	RESURFACING	\$7,200,000	CHICAGO	4	2019
VARIOUS	ARTERIAL ST RESURFACING (#84 CENTRAL)	CONSTRUCTION ENGINEERING	\$800,000	CHICAGO	4	2019
VARIOUS	ARTERIAL ST RESURFACING (#85 SOUTH)	RESURFACING	\$7,200,000	CHICAGO	4	2019

					M	P Years
Route/Street	Location	Improvements	Est. Cost	City	Pas	t Current
VARIOUS	ARTERIAL ST RESURFACING (#85 SOUTH)	CONSTRUCTION ENGINEERING	\$800,000	CHICAGO	4	2019
VARIOUS	ARTERIAL ST RESURFACING (#86 FAR SOUTH)	RESURFACING	\$7,200,000	CHICAGO	4	2019
VARIOUS	ARTERIAL ST RESURFACING (#86 FAR SOUTH)	CONSTRUCTION ENGINEERING	\$800,000	CHICAGO	4	2019
VARIOUS	ARTERIAL ST RESURFACING (#87 NORTH)	RESURFACING	\$7,200,000	CHICAGO	3	2020-2024
VARIOUS	ARTERIAL ST RESURFACING (#87 NORTH)	CONSTRUCTION ENGINEERING	\$800,000	CHICAGO	3	2020-2024
VARIOUS	ARTERIAL ST RESURFACING (#88 CENTRAL)	RESURFACING	\$7,200,000	CHICAGO	3	2020-2024
VARIOUS	ARTERIAL ST RESURFACING (#88 CENTRAL)	CONSTRUCTION ENGINEERING	\$800,000	CHICAGO	3	2020-2024
VARIOUS	ARTERIAL ST RESURFACING (#89 SOUTH)	RESURFACING	\$7,200,000	CHICAGO	3	2020-2024
VARIOUS	ARTERIAL ST RESURFACING (#89 SOUTH)	CONSTRUCTION ENGINEERING	\$800,000	CHICAGO	3	2020-2024

					MYP Years
Route/Street	Location	Improvements	Est. Cost	City	Past Current
VARIOUS	ARTERIAL ST RESURFACING (#90 FAR SOUTH)	RESURFACING	\$7,200,000	CHICAGO	3 2020-2024
VARIOUS	ARTERIAL ST RESURFACING (#90 FAR SOUTH)	CONSTRUCTION ENGINEERING	\$800,000	CHICAGO	3 2020-2024
VARIOUS	ARTERIAL ST RESURFACING (#91 NORTH)	RESURFACING	\$7,200,000	CHICAGO	2 2020-2024
VARIOUS	ARTERIAL ST RESURFACING (#91 NORTH)	CONSTRUCTION ENGINEERING	\$800,000	CHICAGO	2 2020-2024
VARIOUS	ARTERIAL ST RESURFACING (#92 CENTRAL)	RESURFACING	\$7,200,000	CHICAGO	2 2020-2024
VARIOUS	ARTERIAL ST RESURFACING (#92 CENTRAL)	CONSTRUCTION ENGINEERING	\$800,000	CHICAGO	2 2020-2024
VARIOUS	ARTERIAL ST RESURFACING (#93 SOUTH)	RESURFACING	\$7,200,000	CHICAGO	2 2020-2024
VARIOUS	ARTERIAL ST RESURFACING (#93 SOUTH)	CONSTRUCTION ENGINEERING	\$800,000	CHICAGO	2 2020-2024
VARIOUS	ARTERIAL ST RESURFACING (#94 FAR SOUTH)	RESURFACING	\$7,200,000	CHICAGO	2 2020-2024

					MYP Years
Route/Street	Location	Improvements	Est. Cost	City	Past Current
VARIOUS	ARTERIAL ST RESURFACING (#94 FAR SOUTH)	CONSTRUCTION ENGINEERING	\$800,000	CHICAGO	2 2020-2024
VARIOUS	ARTERIAL ST RESURFACING (#95 NORTH)	RESURFACING	\$7,200,000	CHICAGO	1 2020-2024
VARIOUS	ARTERIAL ST RESURFACING (#95 NORTH)	CONSTRUCTION ENGINEERING	\$800,000	CHICAGO	1 2020-2024
VARIOUS	ARTERIAL ST RESURFACING (#96 CENTRAL)	RESURFACING	\$7,200,000	CHICAGO	1 2020-2024
VARIOUS	ARTERIAL ST RESURFACING (#96 CENTRAL)	CONSTRUCTION ENGINEERING	\$800,000	CHICAGO	1 2020-2024
VARIOUS	ARTERIAL ST RESURFACING (#97 SOUTH)	RESURFACING	\$7,200,000	CHICAGO	1 2020-2024
VARIOUS	ARTERIAL ST RESURFACING (#97 SOUTH)	CONSTRUCTION ENGINEERING	\$800,000	CHICAGO	1 2020-2024
VARIOUS	ARTERIAL ST RESURFACING (#98 FAR SOUTH)	RESURFACING	\$7,200,000	CHICAGO	1 2020-2024
VARIOUS	ARTERIAL ST RESURFACING (#98 FAR SOUTH)	CONSTRUCTION ENGINEERING	\$800,000	CHICAGO	1 2020-2024

					M	P Years
Route/Street	Location	Improvements	Est. Cost	City	Pas	t Current
VARIOUS	BRIDGE INSPECTION SERVICES #2	P.E. (BRIDGE INSPECTION)	\$5,760,000	CHICAGO	2	2020-2024
VARIOUS	BRIDGE INSPECTION SERVICES #2	CONSTRUCTION ENGINEERING	\$640,000	CHICAGO	2	2020-2024
VARIOUS	BRIDGE / VIADUCT PAINTING - PROJECT #11	BRIDGE PAINTING	\$1,080,000	CHICAGO	4	2019
VARIOUS	BRIDGE / VIADUCT PAINTING - PROJECT #11	CONSTRUCTION ENGINEERING	\$120,000	CHICAGO	4	2019
VARIOUS	BRIDGE / VIADUCT PAINTING - PROJECT #12	BRIDGE PAINTING	\$1,080,000	CHICAGO	4	2019
VARIOUS	BRIDGE / VIADUCT PAINTING - PROJECT #12	CONSTRUCTION ENGINEERING	\$120,000	CHICAGO	4	2019
VARIOUS	BRIDGE / VIADUCT PAINTING - PROJECT #13	BRIDGE PAINTING	\$1,080,000	CHICAGO	3	2020-2024
VARIOUS	BRIDGE / VIADUCT PAINTING - PROJECT #13	CONSTRUCTION ENGINEERING	\$120,000	CHICAGO	3	2020-2024
VARIOUS	BRIDGE / VIADUCT PAINTING - PROJECT #14	BRIDGE PAINTING	\$1,080,000	CHICAGO	3	2020-2024

					MYP Years
Route/Street	Location	Improvements	Est. Cost	City	Past Current
VARIOUS	BRIDGE / VIADUCT PAINTING - PROJECT #14	CONSTRUCTION ENGINEERING	\$120,000	CHICAGO	3 2020-2024
VARIOUS	BRIDGE / VIADUCT PAINTING - PROJECT #15	BRIDGE PAINTING	\$1,080,000	CHICAGO	2 2020-2024
VARIOUS	BRIDGE / VIADUCT PAINTING - PROJECT #15	CONSTRUCTION ENGINEERING	\$120,000	CHICAGO	2 2020-2024
VARIOUS	BRIDGE / VIADUCT PAINTING - PROJECT #16	BRIDGE PAINTING	\$1,080,000	CHICAGO	2 2020-2024
VARIOUS	BRIDGE / VIADUCT PAINTING - PROJECT #16	CONSTRUCTION ENGINEERING	\$120,000	CHICAGO	2 2020-2024
VARIOUS	BRIDGE / VIADUCT PAINTING - PROJECT #17	BRIDGE PAINTING	\$1,080,000	CHICAGO	1 2020-2024
VARIOUS	BRIDGE / VIADUCT PAINTING - PROJECT #17	CONSTRUCTION ENGINEERING	\$120,000	CHICAGO	1 2020-2024
VARIOUS	BRIDGE / VIADUCT PAINTING - PROJECT #18	BRIDGE PAINTING	\$1,080,000	CHICAGO	1 2020-2024
VARIOUS	BRIDGE / VIADUCT PAINTING - PROJECT #18	CONSTRUCTION ENGINEERING	\$120,000	CHICAGO	1 2020-2024

					MY	P Years
Route/Street	Location	Improvements	Est. Cost	City	Past	Current
VARIOUS	SYSTEM WIDE-BRIDGE ANNUAL INSPECTIONS PROGRAM	P.E. (BRIDGE INSPECTION)	\$6,400,000	CHICAGO	2	2019
VINCENNES RD	OLD VINCENNES RD (152ND ST) TO US 6 Miles = 0.97	RESURFACING	\$186,000	SOUTH HOLLAND	4	2020-2024
VINCENNES RD	OLD VINCENNES RD (152ND ST) TO US 6	CONSTRUCTION ENGINEERING	\$13,000	SOUTH HOLLAND	4	2020-2024
VINCENNES RD	US 6 (162ND ST) TO ARMORY DR Miles = 1.12	RESURFACING	\$1,080,000	SOUTH HOLLAND	1	2020-2024
VINCENNES RD	US 6 (162ND ST) TO ARMORY DR	CONSTRUCTION ENGINEERING	\$76,000	SOUTH HOLLAND	1	2020-2024
WALNUT LN	SCHAUMBURG RD TO WEATHERSFIELD WAY Miles = 0.50	RECONSTRUCTION	\$2,880,000	SCHAUMBURG	1	2020-2024
WALNUT LN	SCHAUMBURG RD TO WEATHERSFIELD WAY	CONSTRUCTION ENGINEERING	\$256,000	SCHAUMBURG	1	2020-2024
WASHINGTON BLVD	21ST ST TO S 1ST AVE	P.E. (PHASE II)	\$60,000	MAYWOOD	11	2020-2024
WENTWORTH AVE	BERNICE RD TO RIDGE RD Miles = 1.06	RESURFACING	\$576,000	LANSING	1	2020-2024

					MY	'P Years
Route/Street	Location	Improvements	Est. Cost	City	Pas	t Current
WENTWORTH AVE	BERNICE RD TO RIDGE RD	CONSTRUCTION ENGINEERING	\$54,000	LANSING	1	2020-2024
WILLOW RD	WINNETKA WCL TO PROVIDENT AVE	P.E. (PHASE II)	\$207,000	WINNETKA	6	2019
WILLOW RD	WINNETKA WCL TO PROVIDENT AVE Miles = 1.10	RECONSTRUCTION	\$3,134,000	WINNETKA	9	2020-2024
WILLOW RD	WINNETKA WCL TO PROVIDENT AVE	CONSTRUCTION ENGINEERING	\$219,000	WINNETKA	9	2020-2024
WOLF RD	AT 183RD ST	P.E. (PHASE II)	\$9,000	ORLAND PARK	4	2019
WOLF RD	AT 183RD ST	TRAF SIGNAL MODERNIZATION	\$200,000	ORLAND PARK	4	2020-2024
WOLF RD	AT 183RD ST	CONSTRUCTION ENGINEERING	\$6,000	ORLAND PARK	4	2020-2024
WOLF RD	BEMIS BIKE TRAIL TO OGDEN AVE	BIKEWAY	\$15,000	WESTERN SPRINGS	2	2019
WOODFIELD RD	MEACHAM RD TO ILL 53 E FR RD	P.E. (PHASE II)	\$240,000	SCHAUMBURG	4	2019

					MY	P Years
Route/Street	Location	Improvements	Est. Cost	City	Past	Current
WOODFIELD RD	MEACHAM RD TO ILL 53 E FR RD Miles = 0.82	RECONSTRUCTION	\$6,400,000	SCHAUMBURG	4	2020-2024
WOODFIELD RD	MEACHAM RD TO MARTINGALE RD Miles = 0.50	PAVING	\$5,600,000	SCHAUMBURG	3	2020-2024

					MYP Years		
Route/Street	Location	Improvements	Est. Cost	City	Past	Current	
ILL 19 IRVING PARK RD	E OF EICKLEMANN DR TO RUSH ST	SAFETY IMPROVEMENTS	\$611,000	ITASCA	2	2019	
ILL 59 W BRANCH DUPAGE RIVER TRAIL	W DUPAGE WOODS FOREST PRESERVE TO BLACKWELL FOREST PRESERVE	BIKEWAY	\$778,000	WEST CHICAGO	2	2020-2024	
31ST ST	HIGHLAND AVE TO MEYERS RD	BIKEWAY	\$699,000	DOWNERS GROVE OAK BROOK	6	2020-2024	
75TH ST	LYMAN AVE TO S WILLIAMS ST Miles = 0.99	WIDENING & RESURFACING	\$2,437,000	DOWNERS GROVE	1	2020-2024	
83RD ST	OVER I-355	BRIDGE REHABILITATION	\$400,000	WOODRIDGE LISLE	1	2019	
ARLINGTON DR	AT W BRANCH DUPAGE RIVER	BRIDGE REPLACEMENT	\$2,000,000	HANOVER PARK	3	2019	
ARLINGTON DR	AT W BRANCH DUPAGE RIVER	CONSTRUCTION ENGINEERING	\$120,000	HANOVER PARK	3	2019	
ARLINGTON HEIGHTS RD	PIERCE RD TO THORNDALE RD Miles = 0.31	RECONSTRUCTION	\$418,000	ITASCA	1	2019	
CH 35 55TH ST	DUNHAM RD TO CLARENDON HILLS RD Miles = 3.27	WIDENING & RESURFACING	\$2,291,000	DOWNERS GROVE WESTMONT CLARENDON HILLS	3	2019	

					M	P Years
Route/Street	Location	Improvements	Est. Cost	City	Pas	t Current
DIEHL RD	E OF DAVID PKWY TO WINFIELD RD	CHANNELIZATION	\$750,000	WARRENVILLE	2	2019
EOLA RD ILLINOIS PRAIRIE PATH	N OF FERRY RD TO I-88 (RONALD REAGAN MEMORIAL TOLLWAY)	BIKEWAY	\$1,653,000		3	2020-2024
GENEVA RD	AT W BRANCH DUPAGE RIVER	BRIDGE REPLACEMENT	\$3,773,000		1	2020-2024
	ILLINOIS MAJOR BRIDGE PROGRAM LOCAL PROJECT; CON	NTINGENT UPON LOCAL AGENCY PROVIDING N	NATCHING FUNDS.			
GENEVA RD	AT W BRANCH DUPAGE RIVER	CONSTRUCTION ENGINEERING	\$296,000		1	2020-2024
	ILLINOIS MAJOR BRIDGE PROGRAM LOCAL PROJECT; CON	NTINGENT UPON LOCAL AGENCY PROVIDING N	IATCHING FUNDS.			
GREENBROOK BLVD	LAKE ST TO ARLINGTON DR Miles = 0.61	RECONSTRUCTION	\$1,990,000	HANOVER PARK	19	2020-2024
HARRISON AVE	GARY AVE TO COLLEGE AVE Miles = 1.64	RESURFACING	\$709,000	WHEATON	1	2019
HARRISON AVE	GARY AVE TO COLLEGE AVE	CONSTRUCTION ENGINEERING	\$25,000	WHEATON	1	2019
KUHN RD	ARMY TRAIL RD TO 0.1 MI S OF LIES RD	BIKEWAY	\$367,000	CAROL STREAM	3	2019
LIES RD	GARY AVE TO SCHMALE RD	BIKEWAY	\$513,000	CAROL STREAM	3	2020-2024

					MY	'P Years
Route/Street	Location	Improvements	Est. Cost	City	Pas	t Current
MACK RD	ILL 59 TO BLACKWELL MCKEE MARCH PARKING LOT	BIKEWAY	\$683,000	WARRENVILLE	1	2019
MACK RD	ILL 59 TO BLACKWELL MCKEE MARCH PARKING LOT	CONSTRUCTION ENGINEERING	\$52,000	WARRENVILLE	1	2019
MAIN ST	CHURCH RD TO YORK RD Miles = 0.47	RECONSTRUCTION	\$838,000	BENSENVILLE	16	2020-2024
MAIN ST	S OF LINDEN ST TO S OF PENNSYLVANIA AVE Miles = 0.40	RESURFACING	\$289,000	GLEN ELLYN	3	2019
N CENTRAL DUPAGE REGIONAL TRAIL ARMY TRAIL RD	ILLINOIS PRARIE PATH TO FOREST PRESERVE DR	BIKEWAY	\$1,800,000	WAYNE	2	2019
N CENTRAL DUPAGE REGIONAL TRAIL ARMY TRAIL RD	ILLINOIS PRARIE PATH TO FOREST PRESERVE DR	CONSTRUCTION ENGINEERING	\$150,000	WAYNE	1	2019
PRESIDENT ST BLANCHARD ST	ILL 38 TO S OF TARA CT Miles = 1.43	RESURFACING	\$791,000	WHEATON	1	2019
S SCHMALE RD GUNDERSON DR S PRESIDENT ST	S SCHMALE RD: N OF GUNDERSON RD TO MAIN PL; GUNDERSON RD: S SCHMALE RD TO S PRESIDENT ST; S PRESIDENT ST: GREAT WESTERN TRAIL TO GUNDERSON DR & COMMUNITY PK TO GENEVA RD	BIKEWAY	\$1,021,000	CAROL STREAM	2	2020-2024
SPRINGFIELD DR	LAKE ST TO SCHICK RD Miles = 1.13	RESURFACING	\$535,000	BLOOMINGDALE	2	2019

					MY	P Years
Route/Street	Location	Improvements	Est. Cost	City	Past	Current
ST CHARLES RD	AT SALT CREEK	BRIDGE REHABILITATION	\$2,596,000	VILLA PARK	3	2019
	ILLINOIS MAJOR BRIDGE PROGRAM LOCAL PROJECT; CON	TINGENT UPON LOCAL AGENCY PROVIDING M	ATCHING FUNDS.			
ST CHARLES RD	AT SALT CREEK	CONSTRUCTION ENGINEERING	\$311,000	VILLA PARK	3	2019
	ILLINOIS MAJOR BRIDGE PROGRAM LOCAL PROJECT; CON	TINGENT UPON LOCAL AGENCY PROVIDING M	ATCHING FUNDS.			
VARIOUS	DUPAGE RIVER TRAIL - BENEDICTINE CONNECTOR	BIKEWAY	\$2,670,000		6	2020-2024
WARRENVILLE RD BATAVIA RD RIVER RD	WARRENVILLE RD: BEHRS CIRCLE DR E TO WINFIELD RD; BATAVIA RD: 0.1 MI S OF MAIN ST TO WARRENVILLE RD; RIVER RD: 0.1 MI N OF ROGERS AVE TO WARRENVILLE RD	CHANNELIZATION	\$787,000	WARRENVILLE	5	2020-2024
WARRENVILLE RD CH 3	AT E BRANCH DUPAGE RIVER	BRIDGE REPLACEMENT	\$2,500,000	LISLE	2	2020-2024
	ILLINOIS MAJOR BRIDGE PROGRAM LOCAL PROJECT; CON	TINGENT UPON LOCAL AGENCY PROVIDING M	ATCHING FUNDS.			
WARRENVILLE RD CH 3	AT E BRANCH DUPAGE RIVER	CONSTRUCTION ENGINEERING	\$240,000	LISLE	2	2020-2024
	ILLINOIS MAJOR BRIDGE PROGRAM LOCAL PROJECT; CON	TINGENT UPON LOCAL AGENCY PROVIDING M	ATCHING FUNDS.			
WASHINGTON ST	AT W BRANCH DUPAGE RIVER	P.E. (PHASE II)	\$304,000	NAPERVILLE	3	2019
WASHINGTON ST	AT W BRANCH DUPAGE RIVER	BRIDGE REPLACEMENT	\$5,420,000	NAPERVILLE	3	2020-2024

					MYI	P Years
Route/Street	Location	Improvements	Est. Cost	City	Past	Current
WASHINGTON ST	AT W BRANCH DUPAGE RIVER	CONSTRUCTION ENGINEERING	\$434,000	NAPERVILLE	3	2020-2024
WASHINGTON ST	CN / UP RR TO ARBOR AVE Miles = 0.27	RESURFACING	\$603,000	WEST CHICAGO	3	2019
YORK RD HARGER RD	YORK RD: BRUSH HILL RD TO HARGER RD; HARGER RD: I-88 RAMP (WB) TO YORK RD Miles = 0.42	RECONSTRUCTION WIDENING & RESURFACING	\$3,300,000	OAK BROOK ELMHURST	1	2020-2024
YORK RD HARGER RD	YORK RD: BRUSH HILL RD TO HARGER RD; HARGER RD: I-88 RAMP (WB) TO YORK RD	CONSTRUCTION ENGINEERING	\$182,000	OAK BROOK ELMHURST	1	2020-2024

					M	YP Years
Route/Street	Location	Improvements	Est. Cost	City	Pas	t Current
COOMBS RD	OVER DM&E RR	BRIDGE REHABILITATION	\$1,890,000		2	2019
COOMBS RD	OVER DM&E RR	CONSTRUCTION ENGINEERING	\$71,000		2	2019
HOPPS RD	AT RANDALL RD	INTERSECTION IMPROVEMENT	\$1,465,000	ELGIN SOUTH ELGIN	7	2020-2024
KIRK RD	OVER UP RR 0.3 MI S OF ILL 38 (ROOSEVELT RD)	LAND ACQUISITION	\$80,000		3	2019
KIRK RD	OVER UP RR 0.3 MI S OF ILL 38 (ROOSEVELT RD)	BRIDGE REHABILITATION	\$19,000,000		3	2019
KIRK RD	OVER UP RR 0.3 MI S OF ILL 38 (ROOSEVELT RD)	CONSTRUCTION ENGINEERING	\$608,000		3	2019
LONGMEADOW PKWY / BOLZ RD	E OF ILL 31 TO E OF ILL 25	INTERSECTION IMPROVEMENT	\$45,923,000	CARPENTERSVILLE BARRINGTON HILLS	4	2020-2024
LONGMEADOW PKWY / BOLZ RD	E OF ILL 31 TO E OF ILL 25	CONSTRUCTION ENGINEERING	\$1,827,000	CARPENTERSVILLE BARRINGTON HILLS	4	2020-2024
MAIN ST	AT DEERPATH RD	INTERSECTION IMPROVEMENT	\$2,803,000	BATAVIA	4	2020-2024

					MYP Years		
Route/Street	Location	Improvements	Est. Cost	City	Past	Current	
MAIN ST	VAN NORTWICK AVE TO WATER ST Miles = 0.59	RECONSTRUCTION	\$4,293,000	BATAVIA	7	2020-2024	
MAIN ST	VAN NORTWICK AVE TO WATER ST	CONSTRUCTION ENGINEERING	\$50,000	BATAVIA	7	2020-2024	
MONTGOMERY RD	AT WAUBONSIE CREEK	BRIDGE REPLACEMENT	\$1,100,000	AURORA	2	2020-2024	
MONTGOMERY RD	AT WAUBONSIE CREEK	CONSTRUCTION ENGINEERING	\$79,000	AURORA	2	2020-2024	
MUIRHEAD RD	OVER CN RR	P.E. (PHASE II)	\$120,000		1	2019	
MUIRHEAD RD	OVER CN RR	LAND ACQUISITION	\$32,000		1	2019	
MUIRHEAD RD	OVER CN RR	BRIDGE REHABILITATION	\$1,500,000		1	2020-2024	
MUIRHEAD RD	OVER CN RR	CONSTRUCTION ENGINEERING	\$120,000		1	2020-2024	
PRAIRIE ST	WILSON ST TO PINE ST Miles = 0.46	RECONSTRUCTION	\$1,669,000	BATAVIA	2	2020-2024	

					MYF	P Years
Route/Street	Location	Improvements	Est. Cost	City	Past	Current
PRAIRIE ST	WILSON ST TO PINE ST	CONSTRUCTION ENGINEERING	\$188,000	BATAVIA	2	2020-2024
RURAL ST	AT INDIAN CREEK	BRIDGE REPLACEMENT	\$1,000,000		3	2019
RURAL ST	AT INDIAN CREEK	CONSTRUCTION ENGINEERING	\$96,000		3	2019
SILVER GLEN RD	AT OTTER CREEK	BRIDGE REHABILITATION	\$1,625,000	SOUTH ELGIN	2	2019
SILVER GLEN RD	AT OTTER CREEK	CONSTRUCTION ENGINEERING	\$180,000	SOUTH ELGIN	2	2019

					MY	P Years
Route/Street	Location	Improvements	Est. Cost	City	Past	Current
14TH ST	GREEN BAY RD TO SHERIDAN RD Miles = 1.68	RECONSTRUCTION	\$10,700,000		2	2020-2024
14TH ST	GREEN BAY RD TO SHERIDAN RD	CONSTRUCTION ENGINEERING	\$1,288,000		2	2020-2024
ATKINSON RD	AT MIDDLEFORK N BRANCH 0.2 MI E OF I-94	BRIDGE REHABILITATION	\$450,000	GREEN OAKS	8	2020-2024
ATKINSON RD	AT MIDDLEFORK N BRANCH 0.2 MI E OF I-94	CONSTRUCTION ENGINEERING	\$40,000	GREEN OAKS	4	2020-2024
BELVIDERE ST	OVER CNW RR & ILL 137	P.E. (PHASE I) P.E. (PHASE II)	\$177,000	WAUKEGAN	5	2019
BELVIDERE ST	OVER CNW RR & ILL 137	BRIDGE REHABILITATION	\$3,810,000	WAUKEGAN	10	2020-2024
BELVIDERE ST	OVER CNW RR & ILL 137	CONSTRUCTION ENGINEERING	\$240,000	WAUKEGAN	10	2020-2024
BRADLEY RD RIVERWOODS BLVD	I-94 TO ILL 60 Miles = 1.76	RECONSTRUCTION	\$1,951,000	METTAWA	6	2020-2024
BRADLEY RD RIVERWOODS BLVD	I-94 TO ILL 60	CONSTRUCTION ENGINEERING	\$137,000	METTAWA	6	2020-2024

					MY	P Years
Route/Street	Location	Improvements	Est. Cost	City	Past	Current
BRANDYWYN LN	PRAIRIE RD TO DEERFIELD PKWY	P.E. (PHASE II)	\$124,000	BUFFALO GROVE	2	2019
BRANDYWYN LN	PRAIRIE RD TO DEERFIELD PKWY Miles = 2.10	RECONSTRUCTION	\$1,769,000	BUFFALO GROVE	2	2020-2024
BRANDYWYN LN	PRAIRIE RD TO DEERFIELD PKWY	CONSTRUCTION ENGINEERING	\$266,000	BUFFALO GROVE	2	2020-2024
CASEY RD	US 45 TO ILL 20 (MILWAUKEE AVE) Miles = 2.25	RECONSTRUCTION	\$1,110,000		2	2020-2024
CASEY RD	US 45 TO ILL 20 (MILWAUKEE AVE)	CONSTRUCTION ENGINEERING	\$88,000		2	2020-2024
CENTRAL AVE	AT UNNAMED RAVINE 0.1 MI W OF LAKE MICHIGAN	P.E. (PHASE II)	\$97,000	HIGHLAND PARK	3	2019
CENTRAL AVE	AT UNNAMED RAVINE 0.1 MI W OF LAKE MICHIGAN	BRIDGE REPLACEMENT	\$1,210,000	HIGHLAND PARK	3	2020-2024
CENTRAL AVE	AT UNNAMED RAVINE 0.1 MI W OF LAKE MICHIGAN	CONSTRUCTION ENGINEERING	\$116,000	HIGHLAND PARK	3	2020-2024
CLAVEY RD	AT SKOKIE DITCH	P.E. (PHASE II)	\$160,000	HIGHLAND PARK	3	2019

					M	P Years
Route/Street	Location	Improvements	Est. Cost	City	Pas	t Current
CLAVEY RD	AT SKOKIE DITCH	BRIDGE REHABILITATION	\$10,000,000	HIGHLAND PARK	3	2020-2024
CLAVEY RD	AT SKOKIE DITCH	CONSTRUCTION ENGINEERING	\$760,000	HIGHLAND PARK	3	2020-2024
DEERFIELD RD	MILWAUKEE AVE TO SAUNDERS RD	P.E. (PHASE II)	\$1,536,000	RIVERWOODS	3	2019
DEERFIELD RD	MILWAUKEE AVE TO SAUNDERS RD	LAND ACQUISITION	\$2,400,000	RIVERWOODS	3	2019
DEERFIELD RD	MILWAUKEE AVE TO SAUNDERS RD Miles = 2.00	ADDITIONAL LANES	\$24,000,000	RIVERWOODS	3	2020-2024
DIVISION ST	METRA STATION / CN RR	BRIDGE (NEW)	\$500,000	MUNDELEIN	1	2019
DUGDALE RD	14TH ST TO ARGONNE DR Miles = 0.61	RECONSTRUCTION	\$945,000	NORTH CHICAGO	8	2020-2024
DUGDALE RD	14TH ST TO ARGONNE DR	CONSTRUCTION ENGINEERING	\$95,000	NORTH CHICAGO	8	2020-2024
E CUBA RD	S KRUEGER RD TO OLD MCHENRY RD Miles = 2.02	RECONSTRUCTION	\$1,505,000	LONG GROVE	3	2020-2024

					MYP Years		
Route/Street	Location	Improvements	Est. Cost	City	Pas	t Current	
E CUBA RD	S KRUEGER RD TO OLD MCHENRY RD	CONSTRUCTION ENGINEERING	\$144,000	LONG GROVE	3	2020-2024	
EVERETT RD	AT ILL 43 (WAUKEGAN RD)	CHANNELIZATION	\$2,519,000	LAKE FOREST	1	2019	
FISH LAKE RD	NIPPERSINK RD TO ILL 120	INTERSECTION RECONSTN	\$1,364,000	VOLO	3	2020-2024	
FISH LAKE RD	NIPPERSINK RD TO ILL 120	CONSTRUCTION ENGINEERING	\$96,000	VOLO	3	2020-2024	
GREEN BAY RD	CENTRAL AVE TO CLAVEY RD	P.E. (PHASE II)	\$560,000	HIGHLAND PARK	2	2019	
GREEN BAY RD	CENTRAL AVE TO CLAVEY RD Miles = 1.99	RECONSTRUCTION	\$8,800,000	HIGHLAND PARK	2	2020-2024	
GREEN BAY RD	CENTRAL AVE TO CLAVEY RD	CONSTRUCTION ENGINEERING	\$448,000	HIGHLAND PARK	2	2020-2024	
LAKE RD	AT UNNAMED RAVINE	P.E. (PHASE I)	\$62,000	LAKE FOREST	3	2019	
LAKE RD	AT UNNAMED RAVINE	BRIDGE REHABILITATION	\$1,400,000	LAKE FOREST	7	2020-2024	

					MYP Years
Route/Street	Location	Improvements	Est. Cost	City	Past Current
LAKE RD	AT UNNAMED RAVINE	CONSTRUCTION ENGINEERING	\$148,000	LAKE FOREST	7 2020-2024
LAKE ST	ST PETER ST TO ILL 83 (MAIN ST) Miles = 0.38	RESURFACING	\$300,000	ANTIOCH	16 2020-2024
LAKE ST	ST PETER ST TO ILL 83 (MAIN ST)	CONSTRUCTION ENGINEERING	\$22,000	ANTIOCH	16 2020-2024
LAKE ZURICH RD	CITIZENS PARK DR TO US 14	INTERSECTION RECONSTN	\$3,839,000	BARRINGTON	2 2020-2024
LAKE ZURICH RD	CITIZENS PARK DR TO US 14	CONSTRUCTION ENGINEERING	\$350,000	BARRINGTON	2 2020-2024
LAKEVIEW PKWY	HAWTHORN PKWY TO FAIRWAY DR Miles = 0.55	WIDENING & RESURFACING	\$4,137,000	VERNON HILLS	7 2020-2024
LAKEVIEW PKWY	HAWTHORN PKWY TO FAIRWAY DR	CONSTRUCTION ENGINEERING	\$413,000	VERNON HILLS	7 2020-2024
N KRUEGER RD	GILMER RD TO ILL 22 Miles = 1.13	RECONSTRUCTION	\$1,002,000	LONG GROVE	3 2020-2024
N KRUEGER RD	GILMER RD TO ILL 22	CONSTRUCTION ENGINEERING	\$96,000	LONG GROVE	3 2020-2024

OAK SPRING RD AT DES PLAINES RIVER P.E. (PHASE II) \$50,000 3 24 OAK SPRING RD AT DES PLAINES RIVER BRIDGE REHABILITATION \$625,000 3 2020 OAK SPRING RD AT DES PLAINES RIVER BRIDGE REHABILITATION \$625,000 3 2020 OAK SPRING RD AT DES PLAINES RIVER CONSTRUCTION ENGINEERING \$50,000 3 2020 OAK SPRING RD AT DES PLAINES RIVER CONSTRUCTION ENGINEERING \$50,000 3 2020 ORCHARD LN MONAVILLE RD TO ROLLINS RD RECONSTRUCTION \$1,200,000 ROUND LAKE BEACH 3 24 ORCHARD LN MONAVILLE RD TO ROLLINS RD CONSTRUCTION ENGINEERING \$84,000 ROUND LAKE BEACH 3 24 PARK AVE W AT SKOKIE DITCH P.E. (PHASE II) \$240,000 HIGHLAND PARK 1 24 PARK AVE W AT SKOKIE DITCH BRIDGE REPLACEMENT \$4,004,000 HIGHLAND PARK 5 2020 ILLINOIS MAJOR BRIDGE PROGRAM LOCAL PROJECT: CONTINGENT UPON LOCAL AGENCY PROVIDING MATCHING FUNDS. ILLINOIS MAJOR BRIDGE PROGRAM LOCAL PROJECT; CONTINGENT UPON LOCAL AGENCY PROVIDING MATCHING FUNDS. 2020 ILLINOIS MAJOR BR						MY	'P Years
OAK SPRING RD AT DES PLAINES RIVER BRIDGE REHABILITATION \$625,000 3 2020 OAK SPRING RD AT DES PLAINES RIVER CONSTRUCTION ENGINEERING \$50,000 3 2020 ORCHARD LN MONAVILLE RD TO ROLLINS RD RECONSTRUCTION \$1,200,000 ROUND LAKE BEACH 3 20 ORCHARD LN MONAVILLE RD TO ROLLINS RD RECONSTRUCTION ENGINEERING \$84,000 ROUND LAKE BEACH 3 20 ORCHARD LN MONAVILLE RD TO ROLLINS RD CONSTRUCTION ENGINEERING \$84,000 ROUND LAKE BEACH 3 20 PARK AVE W AT SKOKIE DITCH P.E. (PHASE II) \$240,000 HIGHLAND PARK 1 20 PARK AVE W AT SKOKIE DITCH BRIDGE REPLACEMENT \$4,004,000 HIGHLAND PARK 5 2020 PARK AVE W AT SKOKIE DITCH BRIDGET. CONTINGENT UPON LOCAL AGENCY PROVIDING MATCHING FUNDS. 5 2020 PARK AVE W AT SKOKIE DITCH CONSTRUCTION ENGINEERING \$320,000 HIGHLAND PARK 4 2020 ILLINGIS MAJOR BRIDGE PROGRAM LOCAL PROJECT. CONTINGENT UPON LOCAL AGENCY PROVIDING MATCHING FUNDS. ILLINGIS MAJOR BRIDGE PROGRAM LOCAL PROJECT. CONTRUCTION ENGINEERING \$320,000<	Route/Street	Location	Improvements	Est. Cost	City	Pas	t Current
OAK SPRING RD AT DES PLAINES RIVER CONSTRUCTION ENGINEERING \$50,000 ROUND LAKE BEACH 3 200 ORCHARD LN MONAVILLE RD TO ROLLINS RD RECONSTRUCTION \$1,200,000 ROUND LAKE BEACH 3 20 ORCHARD LN MONAVILLE RD TO ROLLINS RD CONSTRUCTION ENGINEERING \$84,000 ROUND LAKE BEACH 3 20 PARK AVE W AT SKOKIE DITCH P.E. (PHASE II) \$240,000 HIGHLAND PARK 1 200 PARK AVE W AT SKOKIE DITCH BRIDGE REPLACEMENT \$4,004,000 HIGHLAND PARK 5 2020 PARK AVE W AT SKOKIE DITCH BRIDGE REPLACEMENT \$4,004,000 HIGHLAND PARK 5 2020 PARK AVE W AT SKOKIE DITCH BRIDGE REPLACEMENT \$4,004,000 HIGHLAND PARK 5 2020 PARK AVE W AT SKOKIE DITCH CONSTRUCTION ENGINEERING \$320,000 HIGHLAND PARK 4 2020 ILLINOIS MAJOR BRIDGE PROGRAM LOCAL PROJECT. CONTINGENT UPON LOCAL AGENCY PROVIDING MATCHING FUNDS. 1 2020 ROBERT PARKER AT BUFFALO CREEK P.E. (PHASE II) \$60,000 LONG GROVE 3 2020 <td>OAK SPRING RD</td> <td>AT DES PLAINES RIVER</td> <td>P.E. (PHASE II)</td> <td>\$50,000</td> <td></td> <td>3</td> <td>2019</td>	OAK SPRING RD	AT DES PLAINES RIVER	P.E. (PHASE II)	\$50,000		3	2019
ORCHARD LN MONAVILLE RD TO ROLLINS RD RECONSTRUCTION \$1,200,000 ROUND LAKE BEACH 3 20 ORCHARD LN MONAVILLE RD TO ROLLINS RD CONSTRUCTION ENGINEERING \$84,000 ROUND LAKE BEACH 3 20 PARK AVE W AT SKOKIE DITCH P.E. (PHASE II) \$240,000 HIGHLAND PARK 1 20 PARK AVE W AT SKOKIE DITCH BRIDGE REPLACEMENT \$4,004,000 HIGHLAND PARK 5 2020 PARK AVE W AT SKOKIE DITCH BRIDGE REPLACEMENT \$4,004,000 HIGHLAND PARK 5 2020 PARK AVE W AT SKOKIE DITCH CONSTRUCTION ENGINEERING \$320,000 HIGHLAND PARK 5 2020 PARK AVE W AT SKOKIE DITCH CONSTRUCTION ENGINEERING \$320,000 HIGHLAND PARK 4 2020 PARK AVE W AT SKOKIE DITCH CONSTRUCTION ENGINEERING \$320,000 HIGHLAND PARK 4 2020 ILLINOIS MAJOR BRIDGE PROGRAM LOCAL PROJECT; CONTINGENT UPON LOCAL AGENCY PROVIDING MATCHING FUNDS. 1 2020 1 ROBERT PARKER AT BUFFALO CREEK P.E. (PHASE II) \$60,000 LONG GROVE 3 20 <td>OAK SPRING RD</td> <td>AT DES PLAINES RIVER</td> <td>BRIDGE REHABILITATION</td> <td>\$625,000</td> <td></td> <td>3</td> <td>2020-2024</td>	OAK SPRING RD	AT DES PLAINES RIVER	BRIDGE REHABILITATION	\$625,000		3	2020-2024
Miles = 1.36 ORCHARD LN MONAVILLE RD TO ROLLINS RD CONSTRUCTION ENGINEERING \$84,000 ROUND LAKE BEACH 3 20 PARK AVE W AT SKOKIE DITCH P.E. (PHASE II) \$240,000 HIGHLAND PARK 1 20 PARK AVE W AT SKOKIE DITCH BRIDGE REPLACEMENT \$4,004,000 HIGHLAND PARK 5 2020 PARK AVE W AT SKOKIE DITCH BRIDGE REPLACEMENT \$4,004,000 HIGHLAND PARK 5 2020 ILLINOIS MAJOR BRIDGE PROGRAM LOCAL PROJECT: CONTINGENT UPON LOCAL AGENCY PROVIDING MATCHING FUNDS. IIGHLAND PARK 4 2020 PARK AVE W AT SKOKIE DITCH CONSTRUCTION ENGINEERING \$320,000 HIGHLAND PARK 4 2020 ILLINOIS MAJOR BRIDGE PROGRAM LOCAL PROJECT: CONTINGENT UPON LOCAL AGENCY PROVIDING MATCHING FUNDS. I 2020 ROBERT PARKER AT BUFFALO CREEK P.E. (PHASE II) \$60,000 LONG GROVE 3 24	OAK SPRING RD	AT DES PLAINES RIVER	CONSTRUCTION ENGINEERING	\$50,000		3	2020-2024
PARK AVE W AT SKOKIE DITCH P.E. (PHASE II) \$240,000 HIGHLAND PARK 1 20 PARK AVE W AT SKOKIE DITCH BRIDGE REPLACEMENT \$4,004,000 HIGHLAND PARK 5 2020 ILLINOIS MAJOR BRIDGE PROGRAM LOCAL PROJECT; CONTINGENT UPON LOCAL AGENCY PROVIDING MATCHING FUNDS. 1 2020 PARK AVE W AT SKOKIE DITCH CONSTRUCTION ENGINEERING \$320,000 HIGHLAND PARK 4 2020 PARK AVE W AT SKOKIE DITCH CONSTRUCTION ENGINEERING \$320,000 HIGHLAND PARK 4 2020 ILLINOIS MAJOR BRIDGE PROGRAM LOCAL PROJECT; CONTINGENT UPON LOCAL AGENCY PROVIDING MATCHING FUNDS. 4 2020 ROBERT PARKER AT BUFFALO CREEK P.E. (PHASE II) \$60,000 LONG GROVE 3 20	ORCHARD LN		RECONSTRUCTION	\$1,200,000	ROUND LAKE BEACH	3	2019
PARK AVE W AT SKOKIE DITCH BRIDGE REPLACEMENT \$4,004,000 HIGHLAND PARK 5 2020 ILLINOIS MAJOR BRIDGE PROGRAM LOCAL PROJECT; CONTINGENT UPON LOCAL AGENCY PROVIDING MATCHING FUNDS. IIGHLAND PARK 4 2020 PARK AVE W AT SKOKIE DITCH CONSTRUCTION ENGINEERING \$320,000 HIGHLAND PARK 4 2020 ILLINOIS MAJOR BRIDGE PROGRAM LOCAL PROJECT; CONTINGENT UPON LOCAL AGENCY PROVIDING MATCHING FUNDS. IIGHLAND PARK 4 2020 ROBERT PARKER AT BUFFALO CREEK P.E. (PHASE II) \$60,000 LONG GROVE 3 20	ORCHARD LN	MONAVILLE RD TO ROLLINS RD	CONSTRUCTION ENGINEERING	\$84,000	ROUND LAKE BEACH	3	2019
ILLINOIS MAJOR BRIDGE PROGRAM LOCAL PROJECT; CONTINGENT UPON LOCAL AGENCY PROVIDING MATCHING FUNDS. PARK AVE W AT SKOKIE DITCH CONSTRUCTION ENGINEERING \$320,000 HIGHLAND PARK 4 2020 ILLINOIS MAJOR BRIDGE PROGRAM LOCAL PROJECT; CONTINGENT UPON LOCAL AGENCY PROVIDING MATCHING FUNDS. ROBERT PARKER AT BUFFALO CREEK P.E. (PHASE II) \$60,000 LONG GROVE 3 20	PARK AVE W	AT SKOKIE DITCH	P.E. (PHASE II)	\$240,000	HIGHLAND PARK	1	2019
PARK AVE W AT SKOKIE DITCH CONSTRUCTION ENGINEERING \$320,000 HIGHLAND PARK 4 2020 ILLINOIS MAJOR BRIDGE PROGRAM LOCAL PROJECT; CONTINGENT UPON LOCAL AGENCY PROVIDING MATCHING FUNDS. ILLINOIS MAJOR BRIDGE PROGRAM LOCAL PROJECT; CONTINGENT UPON LOCAL AGENCY PROVIDING MATCHING FUNDS. 3 20 ROBERT PARKER AT BUFFALO CREEK P.E. (PHASE II) \$60,000 LONG GROVE 3 20	PARK AVE W	AT SKOKIE DITCH	BRIDGE REPLACEMENT	\$4,004,000	HIGHLAND PARK	5	2020-2024
ILLINOIS MAJOR BRIDGE PROGRAM LOCAL PROJECT; CONTINGENT UPON LOCAL AGENCY PROVIDING MATCHING FUNDS. ROBERT PARKER AT BUFFALO CREEK P.E. (PHASE II) \$60,000 LONG GROVE 3 20		ILLINOIS MAJOR BRIDGE PROGRAM LOCAL PRO	JECT; CONTINGENT UPON LOCAL AGENCY PROVIDING MA	TCHING FUNDS.			
ROBERT PARKER AT BUFFALO CREEK P.E. (PHASE II) \$60,000 LONG GROVE 3 20	PARK AVE W	AT SKOKIE DITCH	CONSTRUCTION ENGINEERING	\$320,000	HIGHLAND PARK	4	2020-2024
		ILLINOIS MAJOR BRIDGE PROGRAM LOCAL PRO	JECT; CONTINGENT UPON LOCAL AGENCY PROVIDING MA	TCHING FUNDS.			
		AT BUFFALO CREEK	P.E. (PHASE II)	\$60,000	LONG GROVE	3	2019

Location AT BUFFALO CREEK	Improvements	Est. Cost	City	Dee	
AT BUFFALO CREEK			City	Pas	t Current
	BRIDGE REPLACEMENT	\$650,000	LONG GROVE	3	2020-2024
AT BUFFALO CREEK	CONSTRUCTION ENGINEERING	\$52,000	LONG GROVE	3	2020-2024
LL 21 (MILWAUKEE AVE) TO DES PLAINES RIVER /iles = 0.68	RECONSTRUCTION	\$3,106,000	LIBERTYVILLE	2	2019
AT DES PLAINES RIVER	P.E. (PHASE II)	\$208,000	LIBERTYVILLE	1	2019
AT DES PLAINES RIVER	BRIDGE REHABILITATION	\$2,890,000	LIBERTYVILLE	2	2020-2024
AT DES PLAINES RIVER	CONSTRUCTION ENGINEERING	\$347,000	LIBERTYVILLE	2	2020-2024
DES PLAINES RIVER TO ST MARYS RD /liles = 0.76	RECONSTRUCTION	\$2,500,000	LIBERTYVILLE GREEN OAKS	2	2019
DES PLAINES RIVER TO ST MARYS RD	CONSTRUCTION ENGINEERING	\$200,000	LIBERTYVILLE GREEN OAKS	2	2019
AT WAUKEGAN RIVER S OF W WATER ST	BRIDGE REHABILITATION	\$3,210,000	WAUKEGAN	10	2020-2024
	liles = 0.68 T DES PLAINES RIVER T DES PLAINES RIVER T DES PLAINES RIVER ES PLAINES RIVER TO ST MARYS RD liles = 0.76 ES PLAINES RIVER TO ST MARYS RD	Tilles = 0.68 T DES PLAINES RIVER P.E. (PHASE II) T DES PLAINES RIVER BRIDGE REHABILITATION T DES PLAINES RIVER CONSTRUCTION ENGINEERING ES PLAINES RIVER TO ST MARYS RD RECONSTRUCTION ENGINEERING ES PLAINES RIVER TO ST MARYS RD CONSTRUCTION ENGINEERING	Itiles = 0.68 P.E. (PHASE II) \$208,000 T DES PLAINES RIVER BRIDGE REHABILITATION \$2,890,000 T DES PLAINES RIVER BRIDGE REHABILITATION \$2,890,000 T DES PLAINES RIVER CONSTRUCTION ENGINEERING \$347,000 ES PLAINES RIVER TO ST MARYS RD RECONSTRUCTION \$2,500,000 Ides = 0.76 SUBRICE TO ST MARYS RD \$2,500,000 ES PLAINES RIVER TO ST MARYS RD CONSTRUCTION ENGINEERING \$200,000	Itiles = 0.68 T DES PLAINES RIVER P.E. (PHASE II) \$208,000 LIBERTYVILLE T DES PLAINES RIVER BRIDGE REHABILITATION \$2,890,000 LIBERTYVILLE T DES PLAINES RIVER CONSTRUCTION ENGINEERING \$347,000 LIBERTYVILLE ES PLAINES RIVER TO ST MARYS RD RECONSTRUCTION \$2,500,000 LIBERTYVILLE ES PLAINES RIVER TO ST MARYS RD CONSTRUCTION ENGINEERING \$200,000 LIBERTYVILLE ES PLAINES RIVER TO ST MARYS RD CONSTRUCTION ENGINEERING \$200,000 LIBERTYVILLE	Itilies = 0.68 T DES PLAINES RIVER P.E. (PHASE II) \$208,000 LIBERTYVILLE 1 T DES PLAINES RIVER BRIDGE REHABILITATION \$2,890,000 LIBERTYVILLE 2 T DES PLAINES RIVER CONSTRUCTION ENGINEERING \$347,000 LIBERTYVILLE 2 ES PLAINES RIVER TO ST MARYS RD RECONSTRUCTION \$2,500,000 LIBERTYVILLE 2 ES PLAINES RIVER TO ST MARYS RD CONSTRUCTION ENGINEERING \$200,000 LIBERTYVILLE 2 ES PLAINES RIVER TO ST MARYS RD CONSTRUCTION ENGINEERING \$200,000 LIBERTYVILLE 2

					MYP Years	
Route/Street	Location	Improvements	Est. Cost	City	Pas	t Current
S GENESEE ST	AT WAUKEGAN RIVER S OF W WATER ST	CONSTRUCTION ENGINEERING	\$206,000	WAUKEGAN	10	2020-2024
SAYTON RD	S OF HONING RD TO ROLLINS RD Miles = 0.33	PAVING	\$560,000	FOX LAKE	3	2019
SAYTON RD	S OF HONING RD TO ROLLINS RD	CONSTRUCTION ENGINEERING	\$27,000	FOX LAKE	3	2019
THOMPSON BLVD	ARLINGTON HEIGHTS RD TO WEILAND RD	P.E. (PHASE II)	\$163,000	BUFFALO GROVE	2	2019
THOMPSON BLVD	ARLINGTON HEIGHTS RD TO WEILAND RD Miles = 2.07	RECONSTRUCTION	\$3,400,000	BUFFALO GROVE	2	2020-2024
THOMPSON BLVD	ARLINGTON HEIGHTS RD TO WEILAND RD	CONSTRUCTION ENGINEERING	\$408,000	BUFFALO GROVE	2	2020-2024
VARIOUS	VARIOUS LOCATIONS IN BARRINGTON	SIDEWALKS	\$62,000		1	2019

					MYP Years	
Route/Street	Location	Improvements	Est. Cost	City	Past	Current
LAKEVIEW DR	AT ISLAND LAKE	BRIDGE REPLACEMENT	\$1,000,000	ISLAND LAKE	7	2020-2024
LAKEVIEW DR	AT ISLAND LAKE	CONSTRUCTION ENGINEERING	\$80,000	ISLAND LAKE	7	2020-2024
MAIN ST	AT CRYSTAL LAKE AVE Miles = 0.01	RECONSTRUCTION	\$1,694,000	CRYSTAL LAKE	6	2020-2024
MAIN ST	AT CRYSTAL LAKE AVE	CONSTRUCTION ENGINEERING	\$145,000	CRYSTAL LAKE	6	2020-2024
MAIN ST	CRYSTAL LAKE AVE TO US 14	RR CROSSING IMPROVEMENT	\$235,000	CRYSTAL LAKE	1	2020-2024
N MAIN ST	ILL 176 TO UP RR Miles = 0.32	RECONSTRUCTION	\$2,733,000	CRYSTAL LAKE	3	2020-2024
S MADISON ST	AT SOUTH ST	INTERSECTION IMPROVEMENT	\$1,125,000	WOODSTOCK	2	2019
S MADISON ST	AT SOUTH ST	CONSTRUCTION ENGINEERING	\$100,000	WOODSTOCK	2	2019

					MY	P Years
Route/Street	Location	Improvements	Est. Cost	City	Past	Current
ILL 50 CICERO AVE	UNIVERSITY PKWY TO MONEE NCL	LIGHTING	\$1,000,000	UNIVERSITY PARK	4	2019
ILL 50 CICERO AVE	UNIVERSITY PKWY TO MONEE NCL	CONSTRUCTION ENGINEERING	\$50,000	UNIVERSITY PARK	4	2019
ABE ST	AT SPRING CREEK	P.E. (PHASE II)	\$80,000	JOLIET	4	2019
ABE ST	AT SPRING CREEK	LAND ACQUISITION	\$16,000	JOLIET	4	2019
ABE ST	AT SPRING CREEK	BRIDGE REHABILITATION	\$2,500,000	JOLIET	4	2020-2024
ABE ST	AT SPRING CREEK	CONSTRUCTION ENGINEERING	\$200,000	JOLIET	4	2020-2024
BAKER RD	AT JACKSON CREEK	BRIDGE REPLACEMENT	\$1,000,000		3	2020-2024
BAKER RD	AT JACKSON CREEK	CONSTRUCTION ENGINEERING	\$120,000		3	2020-2024
CEDAR RD	AT LARAWAY RD	INTERSECTION IMPROVEMENT	\$5,033,000	NEW LENOX	2	2019

Route/Street	Location	Improvements	Est. Cost	City	Past	Current
CORNING AVE	RATHJE RD TO ILL 50 (HARLEM AVE) Miles = 1.00	RESURFACING	\$500,000	PEOTONE	1	2019
CORNING AVE	RATHJE RD TO ILL 50 (HARLEM AVE)	CONSTRUCTION ENGINEERING	\$36,000	PEOTONE	1	2019
CRETE RD	RICHTON RD TO EXCHANGE ST Miles = 0.86	PAVING	\$1,528,000	CRETE	3	2019
DANNE RD	AT PLUM CREEK BRANCH 0.7 MI E OF KLEMME RD	BRIDGE REPLACEMENT	\$1,500,000		1	2019
DANNE RD	AT PLUM CREEK BRANCH 0.7 MI E OF KLEMME RD	CONSTRUCTION ENGINEERING	\$120,000		1	2019
EXCHANGE ST	CRETE RD TO ILL 394	P.E. (PHASE I)	\$35,000	CRETE	4	2019
EXCHANGE ST	CRETE RD TO ILL 394	P.E. (PHASE II)	\$25,000	CRETE	7	2019
EXCHANGE ST	CRETE RD TO ILL 394 Miles = 1.65	RECONSTRUCTION	\$883,000	CRETE	7	2019
EXCHANGE ST	CRETE RD TO ILL 394	CONSTRUCTION ENGINEERING	\$37,000	CRETE	7	2019

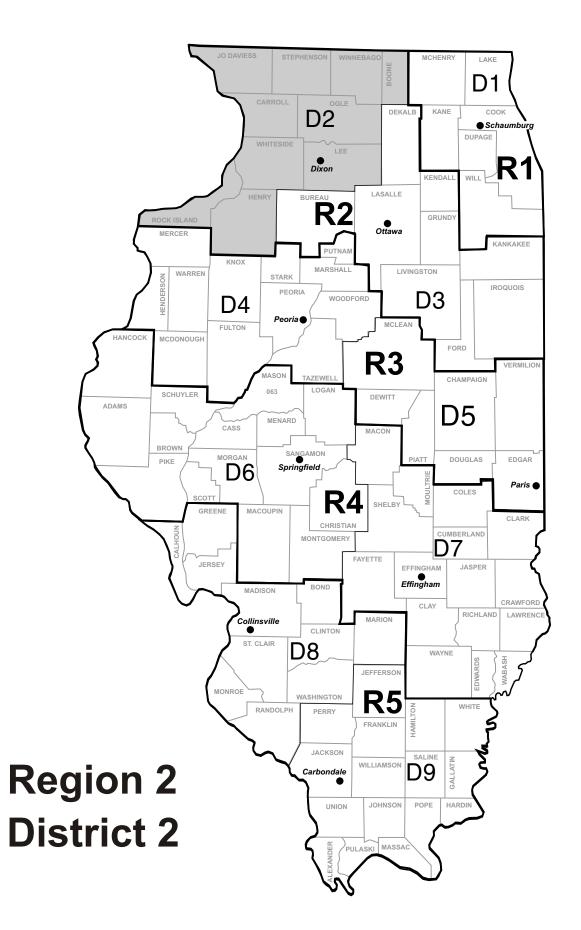
					M	P Years
Route/Street	Location	Improvements	Est. Cost	City	Pas	t Current
FARRELL RD	AT SPRING CREEK	BRIDGE REPLACEMENT	\$575,000	JOLIET	5	2020-2024
FARRELL RD	AT SPRING CREEK	CONSTRUCTION ENGINEERING	\$68,000	JOLIET	5	2020-2024
GARNSEY AVE	AT SPRING CREEK	BRIDGE REPLACEMENT	\$2,085,000	JOLIET	8	2019
	ILLINOIS MAJOR BRIDGE PROGRAM LOCAL PROJEC	CT; CONTINGENT UPON LOCAL AGENCY PROVIDING MA	TCHING FUNDS.			
GARNSEY AVE	AT SPRING CREEK	CONSTRUCTION ENGINEERING	\$160,000	JOLIET	8	2019
	ILLINOIS MAJOR BRIDGE PROGRAM LOCAL PROJEC	CT; CONTINGENT UPON LOCAL AGENCY PROVIDING MA	TCHING FUNDS.			
INDIAN BOUNDARY RD	AT SPRING HOLE CREEK	BRIDGE REHABILITATION	\$1,400,000	PLAINFIELD	1	2019
INDIAN BOUNDARY RD	AT SPRING HOLE CREEK	CONSTRUCTION ENGINEERING	\$134,000	PLAINFIELD	1	2019
KANKAKEE ST	AT FORKED CREEK 0.3 MI N OF ILL 53	BRIDGE REHABILITATION	\$994,000	WILMINGTON	7	2019
KANKAKEE ST	AT FORKED CREEK 0.3 MI N OF ILL 53	CONSTRUCTION ENGINEERING	\$48,000	WILMINGTON	6	2019
LILY CACHE RD	AT LILY CACHE CREEK	BRIDGE REMOVAL/DEMOLITION	\$770,000		3	2019

						P Years
Route/Street	Location	Improvements	Est. Cost	City	Pas	t Current
LILY CACHE RD	AT LILY CACHE CREEK	CONSTRUCTION ENGINEERING	\$92,000	·	3	2019
MONEE-MANHATTAN RD	HAMILTON AVE TO CLEVELAND AVE Miles = 0.06	RESURFACING	\$2,500,000	MONEE	3	2019
MONEE-MANHATTAN RD	HAMILTON AVE TO CLEVELAND AVE	CONSTRUCTION ENGINEERING	\$200,000	MONEE	3	2019
PENFIELD ST	GOULD ST TO ILL 1 Miles = 0.56	RECONSTRUCTION	\$3,320,000	BEECHER	2	2020-2024
PENFIELD ST	GOULD ST TO ILL 1	CONSTRUCTION ENGINEERING	\$354,000	BEECHER	2	2020-2024
RODEO DR	AT KINGS RD	CHANNELIZATION	\$1,269,000	BOLINGBROOK	1	2019
RODEO DR	AT KINGS RD	CONSTRUCTION ENGINEERING	\$48,000	BOLINGBROOK	1	2019
SMITH RD	AT LONG RUN CREEK	BRIDGE REPLACEMENT	\$2,106,000		4	2020-2024
	ILLINOIS MAJOR BRIDGE PROGRAM LOCAL PROJEC	T; CONTINGENT UPON LOCAL AGENCY PROVIDING MA	TCHING FUNDS.			
SMITH RD	AT US 52	CHANNELIZATION	\$1,000,000	MANHATTAN	2	2020-2024

			-	IVI Y	P Years	
Route/Street	Location	Improvements	Est. Cost	City	Past	Current
SMITH RD	AT US 52	CONSTRUCTION ENGINEERING	\$120,000	MANHATTAN	2	2020-2024
ST LOUIS ST	MISSISSIPPI AVE TO ILL 53 Miles = 0.12	RELOCATION	\$2,900,000	ELWOOD	9	2020-2024
ST LOUIS ST	MISSISSIPPI AVE TO ILL 53	CONSTRUCTION ENGINEERING	\$302,000	ELWOOD	9	2020-2024

FY 2019-2022 Highway Improvement Program District 1 Local Highways DISTRICT-WIDE

					MYP Years
Route/Street	Location	Improvements	Est. Cost	City	Past Current
VARIOUS	DISTRICTWIDE CMAQ PROJECTS	MISCELLANEOUS	\$90,141,000		3 2019
VARIOUS	DISTRICTWIDE CMAQ PROJECTS	MISCELLANEOUS	\$258,236,000		3 2020-2024



TRANSPORTATION PROGRAM SUMMARY ILLINOIS DEPARTMENT OF TRANSPORTATION REGION 2, DISTRICT 2, DIXON

<u>Overview</u>

Highway District 2 encompasses 10 counties in northwestern Illinois and includes the cities of Rockford, Rock Island-Moline, Geneseo, Rochelle, Dixon, Freeport, Belvidere, Kewanee and Sterling-Rock Falls, plus many smaller communities which serve as satellites for the larger employment centers or as focal points of this farming area. The state highway system in District 2 consists of 1,605 miles of highways and 833 bridges, supporting 10.3 million vehicle miles of travel daily.

State Program

The program for state and local highways will average \$1.84 billion annually for the FY 2019-2024 period. Approximately \$560 million will be provided during FY 2019-2024 for improvements to state highways in District 2. The following table summarizes anticipated accomplishments on the state highway system in District 2 during this time frame.

FY 2019-2024 Programmed Improvements

Roadway Maintenance	
Interstate NHS (miles)	22
Non-Interstate NHS (miles)	72
Non-NHS Marked (miles)	4
Non-NHS Unmarked (miles)	4
<u>Bridges</u>	
Interstate NHS (Sq. Ft.)	696,829
Non-Interstate NHS (Sq. Ft.)	294,545
Non-NHS Marked (Sq. Ft.)	30,223
Non-NHS Unmarked (Sq. Ft.)	19,904
Safety/System Modernization	
Interstate NHS (miles)	0
Non-Interstate NHS (miles)	2
Non-NHS Marked (miles)	1
Non-NHS Unmarked (miles)	0
Safety Locations (number)	10
System Expansion	
Interstate NHS (miles)	0
Non-Interstate NHS (miles)	1
Non-NHS Marked (miles)	1
Non-NHS Unmarked (miles)	0
New Bridges (Sq. Ft.)	1,029
Preservation	
Roads & Bridges (\$M)	14.905

Major Highway projects of interest that are tentatively scheduled during the FY 2019-2024 time frame include:

• Interstate 39/US 20/US 51 from 0.4 mile north of Baxter Road to Interstate 90 0.3 mile north of Harrison Avenue Interchange in Winnebago County. Resurfacing on 6.6 miles is programmed during FY 2020-2024 at a cost of \$22 million.

- Interstate 74/US 6 (new bridge) over the Mississippi River in Moline. Iowa is the lead agency on the project, and Illinois will reimburse Iowa as projects are let for construction and work is completed. The Central Section of the new bridge was split into multiple construction contracts: two contracts for the river bridge, three contracts on the Illinois side and multiple contracts on the Iowa side. The reimbursement to Iowa for the Central Section for construction of the new bridges across the Mississippi River including lighting and construction engineering is programmed during FY 2019-2024 at a cost of \$164.6 million. Of this total, \$82.1 million is programmed in FY 2019. In addition, there is one additional Illinois contract for landscaping programmed during FY 2020-2024 at a cost of \$1.5 million. *Provides for efficient freight movement*.
- Interstate 74 from 0.4 mile south of Illinois 81 to 0.2 mile north of Illinois 17 in Henry County. Resurfacing, patching and cold milling on 7.3 miles are programmed during FY 2020-2024 at a cost of \$14 million.
- Interstate 80 from Rock River to US 6 in Henry County. Resurfacing and patching on 3.1 miles and a new bridge deck are programmed during FY 2020-2024 at a cost of \$9.5 million.
- Interstate 280 at the Mississippi River southwest of Rock Island in Rock Island County. A new bridge deck, bridge rehabilitation, bridge painting and engineering for contract plans are programmed during FY 2019-2024 at a cost of \$39 million. Of this total, engineering for contract plans is programmed in FY 2019 at a cost of \$3 million. *Illinois is the lead agency for this project with Iowa sharing equally in the costs.*
- US 20 (Rockford Bypass) from Simpson Road to Rock River and Illinois 2 from south of Southrock Drive to south of US 20 Interchange in Rockford. Interchange reconstruction including a bridge replacement, reconstruction of 1.9 miles, traffic signal installation and lighting are programmed in FY 2019 at a cost of \$26 million.
- Illinois 2 over the Rock River in Rockton. A bridge replacement, median crossover, engineering for contract plans and construction engineering are programmed during FY 2020-2024 at a cost of \$16.4 million. This project has been approved for Illinois Major Bridge Program funding.
- Illinois 251 over the Union Pacific Railroad 2.5 miles south of Illinois 75 and over Rockton Road 2.6 miles south of Illinois 75. Replacement of four bridges, engineering for contract plans, land acquisition and utility adjustments are programmed during FY 2020-2024 at a cost of \$13 million.

					MYP Years
Route/Street	Location	Improvements	Est. Cost	County	Past Curren
I 39 US 51	LEE CO LINE TO 0.4 MI N OF BAXTER RD	CRACK & JOINT SEALING	\$750,000	OGLE WINNEBAGO	2 2020-202
	PRESERVATION PROJECT				
l 39 US 20 US 51	0.4 MI N OF BAXTER RD TO I-90 0.3 MI N OF HARRISON AVE INTCHG Miles = 6.62	RESURFACING	\$22,000,000	WINNEBAGO	3 2020-202
Roadway Information Miles Roughness(I 6.62 GOOD	RI) Rutting AADT Truck Pct NHS 0.09 38,105 29.9 Y				
I 39 US 20 US 51 ROCKFORD BYP HARRISON AVE	I-39: 0.8 MI N OF BLACKHAWK RD TO I-90 & US 20: I-39 TO 0.3 MI E OF KISHWAUKEE RIVER & HARRISON AVE: BELL SCHOOL RD TO I-39	P.E. (PHASE II)	\$12,000,000	WINNEBAGO	3 2020-202
I 39 US 20 ROCKFORD BYP	UNDER PERRYVILLE RD SE OF ROCKFORD	BRIDGE REPLACEMENT	\$4,350,000	WINNEBAGO	6 2020-202
			Structure InformatioAADTTruck F7,1005		NHS Rating N 4
I 39 US 20 ROCKFORD BYP	UNDER PERRYVILLE RD SE OF ROCKFORD	LAND ACQUISITION	\$100,000	WINNEBAGO	6 2019
I 39 US 20 ROCKFORD BYP	UNDER PERRYVILLE RD SE OF ROCKFORD	UTILITY ADJUSTMENT	\$20,000	WINNEBAGO	6 2020-202

					·	MYF	Years
Route/S	treet Location	Improvements	Est. Cost	County		Past	Current
I 74 US 6	MISSISSIPPI RIVER	BRIDGE REPLACEMENT LIGHTING MISCELLANEOUS CONSTRUCTION ENGINEERING	\$82,097,000	ROCK ISLAND		6	2019
			Structure Informatio		NHS	Rati	ng
			38,350 4	0819901	Y	5	
			38,350 4	0819902	Y	5	
I 74 US 6	MISSISSIPPI RIVER	BRIDGE REPLACEMENT BRIDGE REMOVAL/DEMOLITION LIGHTING MISCELLANEOUS CONSTRUCTION ENGINEERING	\$82,500,000	ROCK ISLAND		5 2	2020-2024
	IOWA LEAD AGENCY; ILLINOIS' SHARE OF THE COST.	CONSTRUCTION ENGINEERING					
I 74 US 6	MISSISSIPPI RIVER TO 0.9 MI S OF AVENUE OF THE CITIES IN MOLINE	LANDSCAPING	\$1,530,000	ROCK ISLAND		4 2	2020-2024
74	0.4 MI S OF ILL 81 TO 0.2 MI N OF ILL 17 Miles = 7.32	RESURFACING PATCHING COLD MILLING	\$14,000,000	HENRY		7 2	2020-2024
	formation Roughness(IRI) Rutting AADT Truck Pct NHS ACCEPTABLE 0.11 15,300 32.7 Y						
I 80	MISSISSIPPI RIVER, ILL 84, & RR (PROJECT AND ENVIRONMENTAL LINKAGE STUDY)	PRELIMINARY ENGINEERING	\$1,000,000	ROCK ISLAND		1	2019
	ILLINOIS LEAD AGENCY; IOWA AND ILLINOIS WILL SHARE C	COST EQUALLY.					

					MYP Years
Route/Street	Location	Improvements	Est. Cost County		Past Current
I 80	ROCK RIVER TO US 6 Miles = 3.13	RESURFACING PATCHING BRIDGE NEW DECK	\$9,500,000 HENRY		3 2020-2024
Roadway Information			Structure Information		
Miles Roughnes			AADT Truck Pct Str Number	NHS	
			14,400 32 0370023 14,400 32 0370024	Y Y	5
1.36 GOOI	O 0.10 28,800 33.0 Y		14,400 32 0370024	r Y	5
			14,400 32 0370027	Y	5 5
			14,400 32 0370029	Y	5
I 80 ILL 110	UNDER US 6 IN COLONA PRESERVATION PROJECT	BRIDGE DECK REPAIRS BRIDGE JOINT REPAIR BRIDGE DECK OVERLAY	\$900,000 HENRY		1 2019
	PRESERVATION PROJECT				
I 80	AT I-74	BRIDGE REHABILITATION	\$3,200,000 HENRY		4 2020-2024
			Structure Information AADT Truck Pct Str Number 10,050 40 0370031 10,050 40 0370032	NHS Y Y	Rating 5 5
I 80	AT I-74	P.E. (PHASE I)	\$300,000 HENRY		2 2019
I 80	AT I-74	P.E. (PHASE II)	\$300,000 HENRY		2 2020-2024
I 80	0.5 MI E OF I-74/80 INTCHG TO 0.5 MI W OF ILL 82	CRACK & JOINT SEALING	\$400,000 HENRY		1 2020-2024
	PRESERVATION PROJECT				

					Γ	MY	P Years
Route/Street	Location	Improvements	Est. Cost	County	F	Past	Current
I 80	0.5 MI W OF ILL 82 TO BUREAU CO LINE	CRACK & JOINT SEALING	\$675,000	HENRY		2	2020-2024
	PRESERVATION PROJECT						
I 88	0.1 MI E OF SAND RD TO 0.6 MI W OF ILL 78	DRAINAGE	\$250,000	WHITESIDE		1 :	2020-2024
I 88 ILL 110 (EASTBOUND)	0.6 MI W OF ILL 78 TO ELKHORN CREEK Miles = 10.92	ULTRA-THIN BND WR COURSE	\$1,400,000	WHITESIDE		1	2019
	PRESERVATION PROJECT						
I 280	MISSISSIPPI RIVER SW OF ROCK ISLAND	BRIDGE NEW DECK BRIDGE REHABILITATION	\$34,000,000	ROCK ISLAND		9	2020-2024
	ILLINOIS LEAD AGENCY; IOWA AND ILLINOIS WILL SH	ARE COST EQUALLY.					
			Structure Informati AADT Truck 28,000 25	Pct Str Number	NHS Y	Rat 3	
I 280	MISSISSIPPI RIVER SW OF ROCK ISLAND	P.E. (CONSULTANT PLANS) P.E. (PHASE II)	\$3,000,000	ROCK ISLAND		3	2019
	ILLINOIS LEAD AGENCY; IOWA AND ILLINOIS WILL SH	ARE COST EQUALLY.					
I 280	MISSISSIPPI RIVER SW OF ROCK ISLAND	BRIDGE PAINTING	\$2,000,000	ROCK ISLAND		1	2020-2024
	ILLINOIS LEAD AGENCY; IOWA AND ILLINOIS WILL SH PRESERVATION PROJECT	ARE COST EQUALLY.					

					MY	'P Years
Route/Street	Location	Improvements	Est. Cost	County	Past	t Current
I 280	MISSISSIPPI RIVER TO E OF ILL 92 INTCHG Miles = 1.26	RESURFACING PATCHING COLD MILLING	\$4,300,000	ROCK ISLAND	1	2020-2024
Roadway InformationMilesRoughness1.26GOOD						
280	E OF ILL 92 INTCHG TO 0.4 MI E OF AIRPORT RD IN MILAN Miles = 4.13	RESURFACING PATCHING COLD MILLING	\$6,300,000	ROCK ISLAND	5	2020-2024
Roadway InformationMilesRoughness4.13GOOD						
US 20	MISSISSIPPI RIVER IN EAST DUBUQUE (FENCING)	MISCELLANEOUS	\$240,000	JO DAVIESS	2	2020-2024
	IOWA LEAD AGENCY; ILLINOIS' SHARE OF THE COST.					
US 20	NW OF HILL ST IN EAST DUBUQUE	DEMOLITION	\$40,000	JO DAVIESS	1	2019
US 20 ILL 84	AT ILL 84 (N) (W INTCHG)	DEMOLITION	\$40,000	JO DAVIESS	1	2019
US 20 ILL 84	GEAR ST TO MAIN ST IN GALENA Miles = 1.06	RECONSTRUCTION STORM SEWER (NEW) SANITARY SEWER WATER MAIN CULVERT REMOVAL RETAINING WALL ADA IMPROVEMENTS	\$18,000,000	JO DAVIESS	15	2020-2024
Miles Roughness 1.06 NOT ACCEPT						

					N	IYP Years
Route/Street	Location	Improvements	Est. Cost	County	Pa	st Current
US 20 ILL 84	GEAR ST TO MAIN ST IN GALENA	LAND ACQUISITION	\$400,000	JO DAVIESS	3	2019
US 20 ILL 84	GEAR ST TO MAIN ST IN GALENA	UTILITY ADJUSTMENT	\$100,000	JO DAVIESS	15	2020-2024
US 20 ILL 84 Roadway Information <u>Miles Roughness</u> 1.17 ACCEPTAE		RESURFACING COLD MILLING ADA IMPROVEMENTS	\$600,000	JO DAVIESS	2	2019
US 20 ILL 84	0.5 MI E TO 1.3 MI E OF POWDER HOUSE HILL RD	DRAINAGE	\$450,000	JO DAVIESS	3	2020-2024
US 20 ILL 84	MT HOPE RD TO TIPPETT RD Miles = 4.39	RESURFACING COLD MILLING PATCHING	\$2,800,000	JO DAVIESS	2	2019
Roadway InformationMilesRoughness4.39ACCEPTAE						
US 20	0.2 MI W OF LOGEMANN RD TO RUSH ST IN STOCKTON Miles = 4.07	RECONSTRUCTION BRIDGE REPLACEMENT HORIZONTAL REALIGNMENT VERTICAL REALIGNMENT CULVERT REPLACEMENT CULVERT REMOVAL CULVERT (NEW) TRUCK CLIMBING LANE	\$22,900,000	JO DAVIESS	14	2020-2024
Roadway InformationMilesRoughness4.07ACCEPTAE			Structure Information	Pct Str Number	NHS F Y	Rating 6

											MY	'P Years
Rou	ite/Street	Location 0.2 MI W OF LOGEMANN RD TO RUSH ST IN		Location Improvements Est. Cost County					County	Pas	t Current	
US 20		0.2 MI W STOCKT		OGEMAN	N RD TO R	USH ST IN		UTILITY ADJUSTMENT	\$350,000	JO DAVIESS	14	2020-2024
US 20		0.2 MI W STOCKT		OGEMANN	N RD TO R	USH ST IN		LAND ACQUISITION	\$400,000	JO DAVIESS	3	2020-2024
US 20 ILL 73			II N TO		73 TO 1 MI OF US 20	E (REES RD) &	k ILL	INTERSECTION RECONSTN RECONSTRUCTION TURNING LANES TRAF SIGNAL INSTALLATION CULVERT (NEW) CULVERT REPLACEMENT	\$6,100,000	STEPHENSON	9	2020-2024
Roadwa	ay Information											
<u>Miles</u>	Roughness(IF GOOD	RI) Rutt 0.		AADT	Truck Pct 19.4	t <u>NHS</u> Y						
0.39	NOT ACCEPTA	-		6,400 3,450	19.4 8.1	Y N						
0.39	GOOD	BLE 0. 0.		3,450 2,300	19.4	N						
US 20 ILL 73					73 TO 1 MI OF US 20	E (REES RD) &	& ILL	UTILITY ADJUSTMENT	\$400,000	STEPHENSON	3	2020-2024
US 20		0.2 MI W FALCON Miles = 7	ER RD		CA RD TO	0.2 MI W OF		RESURFACING COLD MILLING	\$8,000,000	WINNEBAGO	2	2020-2024
Roadwa Miles 7.46	ay Information Roughness(IF ACCEPTABL		ing 12	AADT 16,687	Truck Pct 15.9	t <u>NHS</u> Y						

					•	MYF	Years
Route/Street	Location	Improvements	Est. Cost	County		Past	Current
US 20 ILL 2 ROCKFORD BYP S MAIN ST	US 20: SIMPSON RD TO ROCK RIVER & ILL 2: S OF SOUTHROCK DR TO S OF US 20 INTCHG Miles = 1.93	RECONSTRUCTION INTERCHANGE RECONSTRUCTN BRIDGE REPLACEMENT TRAF SIGNAL INSTALLATION LIGHTING	\$26,000,000	WINNEBAGO		14	2019
Roadway InformationMilesRoughness(IF1.34GOOD0.59ACCEPTABL	0.12 26,663 11.8 Y		AADT Truck F 11,200 12 17,150 11		NHS Y Y	Rati 4 4	<u>ng</u>
US 20 ROCKFORD BYP	ROCK RIVER TO I-39 / US 51 IN ROCKFORD Miles = 4.14	RESURFACING COLD MILLING	\$8,700,000	WINNEBAGO		2 2	2020-2024
Roadway InformationMilesRoughness(IF4.14GOOD	RI) Rutting AADT Truck Pct NHS 0.12 34,965 13.1 Y						
US 20 ROCKFORD BYP	UNDER 20TH ST 0.7 MI E OF ILL 251 IN ROCKFORD	BRIDGE REPLACEMENT BRIDGE APPROACH ROADWAY	\$2,100,000	WINNEBAGO		14 2	2020-2024
			Structure InformatioAADTTruck F4,5007		NHS N	Rati 5	ng
US 20 BUS GALENA AVE	PARK BLVD TO ILL 26 IN FREEPORT Miles = 0.85	RESURFACING ADA IMPROVEMENTS TRAF SIGNAL MODERNIZATION COLD MILLING	\$1,300,000	STEPHENSON		2 2	2020-2024
Roadway InformationMilesRoughness(IF0.85ACCEPTABL							

					M	P Years
Route/Street	Location	Improvements	Est. Cost	County	Pas	t Current
US 20 BUS W STATE ST	MERIDIAN RD TO SPRINGFIELD AVE IN ROCKFORD Miles = 1.39	RESURFACING ADA IMPROVEMENTS	\$1,275,000	WINNEBAGO	3	2020-2024
Roadway InformationMilesRoughness(I1.39ACCEPTABI						
US 20 BUS W STATE ST	DAY AVE TO INDEPENDENCE AVE IN ROCKFORD Miles = 0.58 SAFETEA-LU HIGH PRIORITY PROJECT. STATE AND/OR LOG	RECONSTRUCTION TRAF SIGNAL MODERNIZATION INTERSECTION IMPROVEMENT LANDSCAPING ADA IMPROVEMENTS ADDITIONAL LANES CAL MATCH REQUIRED. PROJECT MAY REQUIR	\$8,000,000 RE ADDITIONAL STATE AN	WINNEBAGO ID OR LOCAL FUNDS TO IMI	9 PLEMENT.	2020-2024
US 20 BUS W STATE ST	DAY AVE TO INDEPENDENCE AVE IN ROCKFORD	UTILITY ADJUSTMENT	\$200,000	WINNEBAGO	9	2020-2024
	SAFETEA-LU HIGH PRIORITY PROJECT. STATE AND/OR LOG	CAL MATCH REQUIRED. PROJECT MAY REQUIR	RE ADDITIONAL STATE AN	ID OR LOCAL FUNDS TO IM	PLEMENT.	
US 20 BUS E STATE ST	BELL SCHOOL RD TO I-90 EXIT RAMP (WB) Miles = 0.32	ADDITIONAL LANES	\$775,000	WINNEBAGO	2	2019
US 30	MISSISSIPPI RIVER 1 MI W OF ILL 84	BRIDGE REHABILITATION	\$800,000	WHITESIDE	7	2019
	ILLINOIS LEAD AGENCY; IOWA AND ILLINOIS WILL SHARE C	COST EQUALLY.				
			Structure Information	Pct Str Number I	<u>NHS Ra</u> Y	ating 5
US 30	MISSISSIPPI RIVER 1 MI W OF ILL 84	BRIDGE DECK SEALING	\$60,000	WHITESIDE	2	2020-2024
	ILLINOIS LEAD AGENCY; IOWA AND ILLINOIS WILL SHARE C PRESERVATION PROJECT	COST EQUALLY.				

US 30 FRENCH CREEK E OF MORRISON TO EMERSON RD RESURFACING PATCHING COLD MILLING Roadway information Resurfacing cold Milling \$2,300,000 WHITESIDE 2 2 Miles Roadness(IRI) Ruting AADT Truck Pet NHS 2 2 US 30 IAM FEEDER CANAL 0.3 MI E OF ILL 40 IN ROCK BRIDGE REHABILITATION \$750,000 WHITESIDE 3 2 US 30 IAM FEEDER CANAL 0.3 MI E OF ILL 40 IN ROCK BRIDGE REHABILITATION \$750,000 WHITESIDE 3 2 US 30 0.1 MI W OF ATKINSON RD CULVERT REPLACEMENT \$500,000 LEE 2 2 US 30 0.1 MI W OF ATKINSON RD LAND ACQUISITION \$20,000 LEE 2 2 US 30 0.1 MI W OF ATKINSON RD LAND ACQUISITION \$20,000 LEE 2 2 US 30 0.1 MI W OF ATKINSON RD LAND ACQUISITION \$20,000 CARROLL 2 2 US 30 0.1 MI W OF ATKINSON RD LAND ACQUISITION \$2,000 CARROLL 2 2 US 52 MISSISSIPPI RIVER & BNSF RR IN SAVANNA <th></th> <th></th> <th></th> <th></th> <th></th> <th>]</th> <th>MYF</th> <th>Years</th>]	MYF	Years
Miles = 6.51 PATCHING COLD MILLING Radway Information <u>Miles = Roughness(IRI) Rutting AADT Truck Pct NHS 6.51 ACCEPTABLE 0.09 3.851 26.5 Y US 30 ISM FEEDER CANAL 0.3 MI E OF ILL 40 IN ROCK FALLS BRIDGE REHABILITATION \$750,000 WHITESIDE 3 2 US 30 0.1 MI W OF ATKINSON RD CULVERT REPLACEMENT \$500,000 LEE 2 2 US 30 0.1 MI W OF ATKINSON RD LAND ACQUISITION \$20,000 LEE 2 2 US 52 MISSISSIPPI RIVER & BNSF RR IN SAVANNA BRIDGE DECK OVERLAY \$1,200,000 CARROLL 2 2 US 52 MISSISSIPPI RIVER & BNSF RR IN SAVANNA BRIDGE DECK OVERLAY \$1,200,000 CARROLL 2 2 US 52 MISSISSIPPI RIVER & BNSF RR IN SAVANNA BRIDGE DECK OVERLAY \$1,200,000 CARROLL 2 2 </u>	Route/Street	Location	Improvements	Est. Cost	County		Past	Current
Miles Roughness(IR) Rutting AADT Truck Pct NHS 6.51 ACCEPTABLE 0.09 3.851 26.5 Y US 30 I&M FEEDER CANAL 0.3 MI E OF ILL 40 IN ROCK BRIDGE REHABILITATION \$750,000 WHITESIDE 3 20 Structure Information AADT Truck Pct Str Number NHS Ratin 6,700 9 0980098 N 5 US 30 0.1 MI W OF ATKINSON RD CULVERT REPLACEMENT \$500,000 LEE 2 20 US 30 0.1 MI W OF ATKINSON RD LAND ACQUISITION \$20,000 LEE 2 20 US 30 0.1 MI W OF ATKINSON RD LAND ACQUISITION \$20,000 LEE 2 20 US 52 MISSISSIPPI RIVER & BNSF RR IN SAVANNA BRIDGE DECK OVERLAY \$1,200,000 CARROLL 2 20 ULINOIS LEAD AGENCY, IOWA AND ILLINOIS WILL SHARE COST EQUALLY. PRESERVATION PROJECT PRESERVATION PROJECT 2 20	US 30		PATCHING	\$2,300,000	WHITESIDE		2	2020-2024
FALLS Structure Information ADD Truck Pct Str Number NHS Ratin 6,700 9 0980098 N 5 US 30 0.1 MI W OF ATKINSON RD CULVERT REPLACEMENT \$500,000 LEE 2 2 US 30 0.1 MI W OF ATKINSON RD LAND ACQUISITION \$20,000 LEE 2 2 US 30 0.1 MI W OF ATKINSON RD LAND ACQUISITION \$20,000 LEE 2 2 US 52 MISSISSIPPI RIVER & BNSF RR IN SAVANNA BRIDGE DECK OVERLAY \$1,200,000 CARROLL 2 2 LLE 64 ILLINOIS LEAD AGENCY; IOWA AND ILLINOIS WILL SHARE COST EQUALLY. PRESERVATION PROJECT 2 2	Miles Roughnes	ss(IRI) Rutting AADT Truck Pct NHS						
AADT Truck Pct Str Number NHS Rating 0.1 MI W OF ATKINSON RD CULVERT REPLACEMENT \$500,000 LEE 2 2 US 30 0.1 MI W OF ATKINSON RD LAND ACQUISITION \$20,000 LEE 2 2 US 30 0.1 MI W OF ATKINSON RD LAND ACQUISITION \$20,000 LEE 2 2 US 52 MISSISSIPPI RIVER & BNSF RR IN SAVANNA BRIDGE DECK OVERLAY \$1,200,000 CARROLL 2 2 ILL 64 ILLINOIS LEAD AGENCY; IOWA AND ILLINOIS WILL SHARE COST EQUALLY. PRESERVATION PROJECT SHARE COST EQUALLY. \$1,200,000 CARROLL 2 2	US 30		BRIDGE REHABILITATION	\$750,000	WHITESIDE		3 2	2020-2024
US 30 0.1 MI W OF ATKINSON RD LAND ACQUISITION \$20,000 LEE 2 20 US 52 MISSISSIPPI RIVER & BNSF RR IN SAVANNA BRIDGE DECK OVERLAY \$1,200,000 CARROLL 2 20 ILLINOIS LEAD AGENCY; IOWA AND ILLINOIS WILL SHARE COST EQUALLY. PRESERVATION PROJECT				AADT Truck Pct				
US 52 MISSISSIPPI RIVER & BNSF RR IN SAVANNA BRIDGE DECK OVERLAY \$1,200,000 CARROLL 2 20 ILL 64 ILLINOIS LEAD AGENCY; IOWA AND ILLINOIS WILL SHARE COST EQUALLY. PRESERVATION PROJECT	US 30	0.1 MI W OF ATKINSON RD	CULVERT REPLACEMENT	\$500,000	LEE		2 :	2020-2024
ILL 64 ILLINOIS LEAD AGENCY; IOWA AND ILLINOIS WILL SHARE COST EQUALLY. PRESERVATION PROJECT	US 30	0.1 MI W OF ATKINSON RD	LAND ACQUISITION	\$20,000	LEE		2 2	2020-2024
PRESERVATION PROJECT		MISSISSIPPI RIVER & BNSF RR IN SAVANNA	BRIDGE DECK OVERLAY	\$1,200,000	CARROLL		2 2	2020-2024
			COST EQUALLY.					
US 52 0.5 MI E OF N GRANGE RD E OF LANARK CULVERT REPLACEMENT \$300,000 CARROLL 3 20 ILL 64	US 52 ILL 64	0.5 MI E OF N GRANGE RD E OF LANARK	CULVERT REPLACEMENT	\$300,000	CARROLL		3 2	2020-2024
US 52 0.5 MI E OF N GRANGE RD E OF LANARK LAND ACQUISITION \$20,000 CARROLL 3 20 ILL 64		0.5 MI E OF N GRANGE RD E OF LANARK	LAND ACQUISITION	\$20,000	CARROLL		3 2	2020-2024

						MY	P Years
Route/S	Street Location	Improvements	Est. Cost	County		Past	t Current
US 52	ELKHORN CREEK 0.5 MI S OF ILL 64	BRIDGE REPLACEMENT	\$2,055,000	OGLE		3	2020-2024
			Structure Information	Pct Str Number	NHS N		<u>ting</u> 4
US 52	ELKHORN CREEK 0.5 MI S OF ILL 64	LAND ACQUISITION	\$20,000	OGLE		3	2020-2024
US 52	ELKHORN CREEK 0.5 MI S OF ILL 64	UTILITY ADJUSTMENT	\$20,000	OGLE		3	2020-2024
US 52 ILL 26	WILSON ST IN POLO TO 0.1 MI N OF LIBERTY CT IN DIXON Miles = 9.85	RESURFACING PATCHING COLD MILLING	\$4,500,000	OGLE LEE		2	2020-2024
3.24	formationRoughness(IRI)RuttingAADTTruck PctNHSACCEPTABLE0.054,17515.1YACCEPTABLE0.053,50116.8Y						
US 52	0.3 MI S OF US 30 N OF AMBOY	CULVERT REPLACEMENT	\$600,000	LEE		2	2020-2024
US 52	0.3 MI S OF US 30 N OF AMBOY	LAND ACQUISITION	\$20,000	LEE		2	2020-2024
US 67	AT 3RD ST W IN MILAN	TRAF SIGNAL MODERNIZATION	\$150,000	ROCK ISLAND		3	2019

					MYP Years
Route/Street	Location	Improvements	Est. Cost	County	Past Current
ILL 2 PALMYRA AVE EVERETT ST	W OF PAGE DR TO US 52 / ILL 26 IN DIXON Miles = 0.83	RESURFACING COLD MILLING PATCHING ADA IMPROVEMENTS TRAF SIGNAL MODERNIZATION	\$940,000	LEE	2 2020-2024
Miles Roughness(I 0.83 NOT ACCEPTA					
ILL 2	N OF PINES RD TO JEFFERSON ST IN OREGON Miles = 0.71	RESURFACING PATCHING COLD MILLING	\$550,000	OGLE	2 2020-2024
Roadway Information Miles Roughness(I 0.71 NOT ACCEPTA					
ILL 2	0.1 MI N OF LUTHER DR IN BYRON TO 0.1 MI S OF BELTLINE RD S OF ROCKFORD	GUARDRAIL	\$1,500,000	OGLE WINNEBAGO	3 2020-2024
ILL 2 ILL 75	0.8 MI N OF ROSCOE RD TO PRAIRIE HILL RD IN SOUTH BELOIT Miles = 3.81	RESURFACING PATCHING COLD MILLING	\$6,500,000	WINNEBAGO	2 2020-2024
Roadway Information Miles Roughness(I 3.81 ACCEPTABI					
ILL 2	ROCK RIVER IN ROCKTON	BRIDGE REPLACEMENT MEDIAN CROSSOVER	\$14,000,000	WINNEBAGO	4 2020-2024
	ILLINOIS MAJOR BRIDGE PROGRAM PROJECT.				
			Structure InformatiAADTTruck4,15044,1504	Pct Str Number 1010125	<u>NHS Rating</u> Y 5 Y 5

					Γ	MYP Years
Route/Street	Location	Improvements	Est. Cost	County	P	ast Current
ILL 2	ROCK RIVER IN ROCKTON	P.E. (PHASE II)	\$1,000,000	WINNEBAGO		4 2020-2024
	ILLINOIS MAJOR BRIDGE PROGRAM PROJECT.					
ILL 2	ROCK RIVER IN ROCKTON	CONSTRUCTION ENGINEERING	\$1,400,000	WINNEBAGO		4 2020-2024
	ILLINOIS MAJOR BRIDGE PROGRAM PROJECT.					
ILL 2 ILL 75	PRAIRIE HILL RD TO WISCONSIN STATE LINE IN SOUTH BELOIT	P.E. (PHASE I)	\$1,000,000	WINNEBAGO		2 2020-2024
ILL 5 JOHN DEERE RD	0.3 MI E OF 70TH ST IN MOLINE TO COLONA RD IN CARBON CLIFF Miles = 2.45	RESURFACING	\$3,000,000	ROCK ISLAND		3 2020-2024
Roadway Information Miles Roughness(I 2.45 ACCEPTABI						
ILL 5 ILL 92	IAIS RR 0.2 MI NE OF ILL 84 JCT	BRIDGE REHABILITATION BRIDGE PAINTING	\$2,000,000	ROCK ISLAND		1 2020-2024
			Structure Informatio ADT Truck F 16,400 16	Pct Str Number	NHS Y	<u>Rating</u> 5
ILL 26	CEDAR CREEK N OF CEDARVILLE	BRIDGE NEW DECK	\$1,000,000	STEPHENSON		1 2020-2024
			Structure Informatio AADT Truck F 5,350 12	Pct Str Number	NHS Y	Rating 4
ILL 26	CEDAR CREEK N OF CEDARVILLE	P.E. (PHASE I)	\$100,000	STEPHENSON		1 2019

				Ī	MY	P Years
Route/Street	Location	Improvements	Est. Cost County		Past	Current
ILL 26	CEDAR CREEK N OF CEDARVILLE	P.E. (PHASE II)	\$100,000 STEPHENSON		1	2020-2024
ILL 26	CEDAR CREEK AT NCL OF CEDARVILLE TO 0.3 MI N OF FAIRVIEW RD Miles = 3.38	RESURFACING COLD MILLING ADA IMPROVEMENTS	\$1,600,000 STEPHENSON		2	2020-2024
Roadway Information Miles Roughness(3.38 ACCEPTAB						
ILL 26	BLOODY GULCH RD IN DIXON TO US 30 Miles = 4.70	RESURFACING	\$2,000,000 LEE		2	2020-2024
Roadway InformationMilesRoughness(4.70ACCEPTAB						
ILL 40	0.3 MI E OF STRANSKY RD E OF CHADWICK	CULVERT REPLACEMENT	\$300,000 CARROLL		5	2019
ILL 40	0.3 MI E OF STRANSKY RD E OF CHADWICK	LAND ACQUISITION	\$30,000 CARROLL		5	2019
ILL 75 STEPHENSON ST	0.2 MI E TO 0.4 MI E OF TOWER RD IN FREEPORT Miles = 0.23	CULVERT REPLACEMENT RESURFACING	\$1,100,000 STEPHENSON		3	2020-2024
			Structure InformationADTTruck PctStr Number2,650110891047	NHS N		ting OTH
ILL 75 STEPHENSON ST	0.2 MI E TO 0.4 MI E OF TOWER RD IN FREEPORT	LAND ACQUISITION	\$40,000 STEPHENSON		3	2020-2024

						MY	P Years
Route/Street	Location	Improvements	Est. Cost	County		Past	Current
ILL 75 STEPHENSON ST	0.2 MI E TO 0.4 MI E OF TOWER RD IN FREEPORT	UTILITY ADJUSTMENT	\$40,000	STEPHENSON		3	2020-2024
ILL 78	PLUM RIVER 6.3 MI S OF US 20	BRIDGE REPLACEMENT	\$3,300,000	JO DAVIESS		6	2020-2024
			Structure Information	Pct Str Number	NHS N	Rat 2	ting 2
ILL 78	PLUM RIVER 6.3 MI S OF US 20	UTILITY ADJUSTMENT	\$20,000	JO DAVIESS		6	2020-2024
ILL 78	CARROLL CO LINE TO US 30 (VARIOUS CULVERTS)	CULVERT REPLACEMENT CULVERT EXTENSION	\$3,200,000	WHITESIDE		9	2020-2024
ILL 78	CARROLL CO LINE TO US 30 (VARIOUS CULVERTS)	LAND ACQUISITION	\$40,000	WHITESIDE		9	2020-2024
ILL 78	CARROLL CO LINE TO US 30 (VARIOUS CULVERTS)	UTILITY ADJUSTMENT	\$40,000	WHITESIDE		9	2020-2024
ILL 84	1 MI N OF BLACKJACK RD & 0.9 MI NW OF WHITTON RD	CULVERT REPLACEMENT	\$700,000	JO DAVIESS		2	2020-2024
ILL 84	1 MI N OF BLACKJACK RD & 0.9 MI NW OF WHITTON RD	LAND ACQUISITION	\$30,000	JO DAVIESS		2	2020-2024

					MY	P Years
Route/Street	Location	Improvements	Est. Cost	County	Past	Current
ILL 84	0.1 MI N TO 0.1 MI S OF QUARRY ST IN PORT BYRON	SLOPE STABILIZATION CULVERT REPLACEMENT CULVERT EXTENSION DEMOLITION	\$1,100,000	ROCK ISLAND	2	2019
ILL 172	0.5 MI S OF HAHNAMAN RD	CULVERT REPLACEMENT	\$300,000	WHITESIDE	2	2020-2024
ILL 172	0.5 MI S OF HAHNAMAN RD	LAND ACQUISITION	\$20,000	WHITESIDE	2	2020-2024
ILL 173	0.1 MI W OF WINNEBAGO CO LINE TO 0.2 MI W OF ILL 76 Miles = 4.36	RESURFACING PATCHING ADA IMPROVEMENTS	\$1,900,000	BOONE WINNEBAGO	3	2019
Roadway InformationMilesRoughn4.32NOT ACC0.04ACCEP	ness(IRI) Rutting AADT Truck Pct NHS EPTABLE 0.30 5,784 8.6 Y					
ILL 173	0.2 MI & 0.4 MI W OF CALEDONIA RD	CULVERT REPLACEMENT	\$750,000	BOONE	4	2019
ILL 173	0.2 MI E OF ILL 76	CULVERT (NEW)	\$500,000	BOONE	2	2020-2024
ILL 173	0.2 MI E OF ILL 76	LAND ACQUISITION	\$100,000	BOONE	2	2020-2024

						Γ	MYF	P Years
Route	e/Street	Location	Improvements	Est. Cost	County	í	Past	Current
ILL 173		0.4 MI E OF ILL 76 TO MCHENRY CO LINE Miles = 7.97	RESURFACING ADA IMPROVEMENTS CULVERT REPLACEMENT	\$11,500,000	BOONE		3 2	2020-2024
Roadway <u>Miles</u> 7.97	Information Roughness(IF ACCEPTABL							
ILL 173		0.4 MI E OF ILL 76 TO MCHENRY CO LINE	P.E. (PHASE II)	\$850,000	BOONE		3 2	2020-2024
ILL 173		0.4 MI E OF ILL 76 TO MCHENRY CO LINE	LAND ACQUISITION	\$1,500,000	BOONE		3 2	2020-2024
ILL 173		0.4 MI E OF ILL 76 TO MCHENRY CO LINE	UTILITY ADJUSTMENT	\$300,000	BOONE		3 2	2020-2024
ILL 251		UP RR 2.5 MI S OF ILL 75 & ROCKTON RD 2.6 MI S OF ILL 75	BRIDGE REPLACEMENT	\$12,000,000	WINNEBAGO		3 2	2020-2024
				Structure Information AADT Truck 7,300 6 7,300 6 8,700 9 8,700 9		NHS Y Y Y Y	Rati 4 4 5 5	
ILL 251		UP RR 2.5 MI S OF ILL 75 & ROCKTON RD 2.6 MI S OF ILL 75	P.E. (PHASE II)	\$900,000	WINNEBAGO		3 2	2020-2024
ILL 251		UP RR 2.5 MI S OF ILL 75 & ROCKTON RD 2.6 MI S OF ILL 75	LAND ACQUISITION	\$75,000	WINNEBAGO		3 2	2020-2024

													MYI	P Years
Rou	te/Street			Loca	tion			Improvements	Est. Co	st	County		Past	Current
ILL 251		UP F ILL 7		S OF ILL 7	5 & ROCKT	ON RD 2.6 N	II S OF	UTILITY ADJUSTMENT	\$50,0	000	WINNEBAGO		3	2020-202
ILL 251 ILL 251 F	RRDS	0.2 N		andy hol Lackhaw		NROCKFOR	о то	RESURFACING COLD MILLING	\$4,400,0	000	WINNEBAGO		8	2020-202
Roadwa Miles 1.91	y Information Roughness(IR ACCEPTABLE		Rutting 0.16	AADT 10,422	Truck Pct 10.5	NHS N								
0.07	ACCEPTABLE		0.10	13,200	11.0	Y								
1.85	NOT ACCEPTAB	LE	0.18	952	15.8	N								
1.58	NOT ACCEPTAB	LE	0.24	1,073	0.0	N								
0.30	NOT ACCEPTAB	LE	0.09	350	0.0	N								
ILL 251		DRA	INAGE DI	ITCH 1.5 M	ISOFUS2	20 IN ROCKF	ORD	BRIDGE REPLACEMENT CULVERT REPLACEMENT	\$1,700,0	000	WINNEBAGO		12 202	
									Structure Info AADT	ormation Truck Pct	Str Number	NHS	Rat	ing
									3,875	7	1010009	N	5	
									3,875	7	1010010	Ν	5	
									1,050	16	1012001	Ν	C	отн
									2,050	20	1012002	Ν	C	ОТН
ILL 251		DRA	INAGE DI	ITCH 1.5 M	ISOFUS2	20 IN ROCKF	ORD	UTILITY ADJUSTMENT	\$20,0	000	WINNEBAGO		12	2020-2024
ILL 251		SOC) LINE RR	0.1 MI S C	0F ILL 72			BRIDGE NEW DECK BRIDGE REPAIR	\$1,500,0	000 (DGLE		3 20	2020-202
										Truck Pct	Str Number	NHS	Rat	
									3,700	6	0710001	N	5)

					MYP Years
Route/Street	Location	Improvements	Est. Cost	County	Past Curren
ILL 251 ILL 38	ILL 251: 0.3 MI N OF FLAGG RD TO 0.2 MI S OF ILL 38 (E) & ILL 38: ILL 251 TO 0.1 MI E IN ROCHELLE Miles = 1.09	RECONSTRUCTION BI-DIRECT LEFT TURN LANE STORM SEWER (NEW) BIKEWAY ADA IMPROVEMENTS ADDITIONAL LANES	\$9,000,000	OGLE	15 2020-202
ILL 251 ILL 38	ILL 251: 0.3 MI N OF FLAGG RD TO 0.2 MI S OF ILL 38 (E) & ILL 38: ILL 251 TO 0.1 MI E IN ROCHELLE	LAND ACQUISITION	\$1,500,000	OGLE	8 2020-202
ILL 251 ILL 38	ILL 251: 0.3 MI N OF FLAGG RD TO 0.2 MI S OF ILL 38 (E) & ILL 38: ILL 251 TO 0.1 MI E IN ROCHELLE	UTILITY ADJUSTMENT	\$100,000	OGLE	15 2020-202
ILL 251 7TH ST	N OF LAKEVIEW DR TO 0.1 MI S OF VETERANS PKWY IN ROCHELLE Miles = 0.61	RESURFACING	\$275,000	OGLE	3 2019
Roadway Information Miles Roughness(IF 0.61 NOT ACCEPTAR					
FREEPORT RD	JORDON CREEK 0.4 MI N OF LEE / WHITESIDE CO LINE	CULVERT (NEW)	\$400,000	OGLE WHITESIDE	9 2020-202
	ISOLATED STRUCTURE THAT WILL BE NEGOTIATED FOR TH	RANSFER WITH FUTURE ROADWAY IMPROVEMEN	Τ.		
FREEPORT RD	JORDON CREEK 0.4 MI N OF LEE / WHITESIDE CO LINE	LAND ACQUISITION	\$20,000	OGLE WHITESIDE	10 2020-202
	ISOLATED STRUCTURE THAT WILL BE NEGOTIATED FOR TH	RANSFER WITH FUTURE ROADWAY IMPROVEMEN	Τ.		
FREEPORT RD	JORDON CREEK 0.4 MI N OF LEE / WHITESIDE CO LINE	UTILITY ADJUSTMENT	\$20,000	OGLE WHITESIDE	9 2020-202
	ISOLATED STRUCTURE THAT WILL BE NEGOTIATED FOR TH	RANSFER WITH FUTURE ROADWAY IMPROVEMEN	Τ.		

						MYP	Years
Route/Street	Location	Improvements	Est. Cost	County	I	Past	Current
FREEPORT RD	JORDON CREEK 6 MI N OF STERLING	BRIDGE REPLACEMENT	\$400,000	WHITESIDE		92	020-2024
	ISOLATED STRUCTURE THAT WILL BE NEGOTIATED FO	R TRANSFER WITH FUTURE ROADWAY IMPROV	EMENT.				
			Structure Information	Pct Str Number	NHS N	Ratir 5	<u>19</u>
			1,000 0	0300043	11	5	
FREEPORT RD	JORDON CREEK 6 MI N OF STERLING	LAND ACQUISITION	\$20,000	WHITESIDE		10 2	020-2024
	ISOLATED STRUCTURE THAT WILL BE NEGOTIATED FO	R TRANSFER WITH FUTURE ROADWAY IMPROV	EMENT.				
FREEPORT RD	JORDON CREEK 6 MI N OF STERLING	UTILITY ADJUSTMENT	\$20,000	WHITESIDE		92	020-2024
	ISOLATED STRUCTURE THAT WILL BE NEGOTIATED FO	R TRANSFER WITH FUTURE ROADWAY IMPROV	EMENT.				
GARDEN PLAIN RD	0.3 MI NE OF MILLARD RD	RIP RAP	\$30,000	WHITESIDE		1 2	020-2024
GARDEN PLAIN RD	0.3 MI NE OF MILLARD RD	LAND ACQUISITION	\$10,000	WHITESIDE		1	2019
VARIOUS	HIGHWAY SAFETY IMPROVEMENT PROGRAM PROJECTS	SAFETY IMPROVEMENTS	\$4,611,000	DISTRICT-WIDE		5	2019
VARIOUS	HIGHWAY SAFETY IMPROVEMENT PROGRAM PROJECTS	SAFETY IMPROVEMENTS	\$23,685,000	DISTRICT-WIDE		6 2	020-2024
VARIOUS	DISTRICT MISCELLANEOUS	MISCELLANEOUS PROJECTS	\$500,000	DISTRICT-WIDE		6	2019

					MY	P Years
Route/Street	Location	Improvements	Est. Cost	County	Past	Current
VARIOUS	DISTRICT MISCELLANEOUS	MISCELLANEOUS PROJECTS	\$2,500,000	DISTRICT-WIDE	5	2020-2024
VARIOUS	VARIOUS LOCATIONS (ADA RAMPS)	ADA IMPROVEMENTS	\$600,000	DISTRICT-WIDE	3	2019
VARIOUS	VARIOUS LOCATIONS (ADA RAMPS)	ADA IMPROVEMENTS	\$5,000,000	DISTRICT-WIDE	3	2020-2024
VARIOUS	MISCELLANEOUS LAND ACQUISITION FOR ADA RAMPS	LAND ACQUISITION	\$50,000	DISTRICT-WIDE	3	2019
VARIOUS	MISCELLANEOUS LAND ACQUISITION FOR ADA RAMPS	LAND ACQUISITION	\$250,000	DISTRICT-WIDE	3	2020-2024
VARIOUS	PRESERVATION PROJECTS	MISCELLANEOUS PROJECTS	\$4,400,000	DISTRICT-WIDE	1	2020-2024
VARIOUS	BRIDGE DECK SEALING	BRIDGE DECK SEALING	\$670,000	DISTRICT-WIDE	1	2019
	PRESERVATION PROJECT					
VARIOUS	BRIDGE DECK SEALING	BRIDGE DECK SEALING	\$3,350,000	DISTRICT-WIDE	1	2020-2024
	PRESERVATION PROJECT					
VARIOUS	PRE-LAND ACQUISITION ACTIVITY	PRE-ACQUISITION ACTIVITY	\$100,000	DISTRICT-WIDE	6	2019

DISTRICT 2

FY 2019-2022

PROPOSED LOCAL PROJECTS

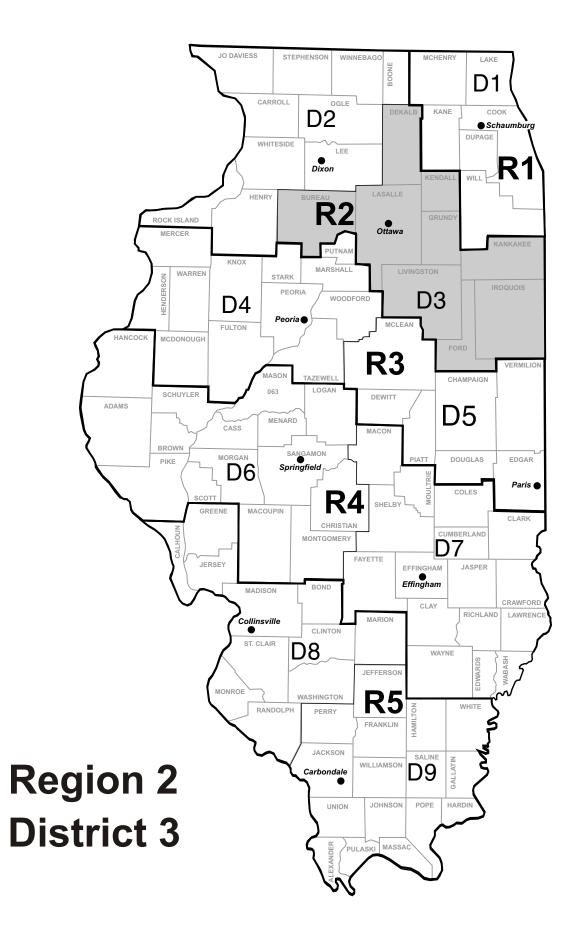
					MY	'P Years
Route/Street	Location	Improvements	Est. Cost	County	Past	t Current
VARIOUS	PRE-LAND ACQUISITION ACTIVITY	PRE-ACQUISITION ACTIVITY	\$525,000	DISTRICT-WIDE	5	2020-2024
VARIOUS	POST-LAND ACQUISITION ACTIVITY	POST-ACQUISITION ACTIVITY	\$100,000	DISTRICT-WIDE	6	2019
VARIOUS	POST-LAND ACQUISITION ACTIVITY	POST-ACQUISITION ACTIVITY	\$500,000	DISTRICT-WIDE	5	2020-2024
VARIOUS	SURVEY & RIGHT-OF-WAY DOCUMENTS	P.E. (ROW) P.E. SURVEYS (ROW)	\$500,000	DISTRICT-WIDE	1	2019
VARIOUS	ON-CALL ENGINEERING STRUCTURES	P.E. (PHASE II)	\$500,000	DISTRICT-WIDE	2	2019
VARIOUS	ON-CALL ENGINEERING	P.E. (PHASE I) P.E. (PHASE II) P.E. (CONSULTANT PLANS)	\$2,500,000	DISTRICT-WIDE	3	2019
VARIOUS	ON-CALL ENGINEERING	P.E. (PHASE I) P.E. (PHASE II) P.E. (CONSULTANT PLANS)	\$1,500,000	DISTRICT-WIDE	1	2020-2024
VARIOUS	CONSTRUCTION ENGINEERING	CONSTRUCTION ENGINEERING	\$500,000	DISTRICT-WIDE	3	2019
VARIOUS	CHANGE ORDER RESERVE	CHANGE ORDERS	\$850,000	DISTRICT-WIDE	1	2019

					MY	P Years
Route/Street	Location	Improvements	Est. Cost	County	Past	Current
18TH AVE	17TH ST TO 46TH ST Miles = 1.78	RESURFACING	\$3,500,000	ROCK ISLAND	6	2019
38TH ST	7TH AVE TO BLACKHAWK RD Miles = 2.63	RESURFACING	\$2,500,000	ROCK ISLAND	2	2019
CH 5 MASSBACH RD	AT SCRUB CREEK 6 MI SE OF DERINDA CENTER	BRIDGE REPLACEMENT	\$500,000	JO DAVIESS	6	2019
CH 6 WILLOW RD	AT MUDDY PLUM RIVER 5.5 MI SE OF STOCKTON	BRIDGE REPLACEMENT	\$500,000	JO DAVIESS	6	2019
CH 7 KNOXVILLE RD	0.2 MI S OF 78TH AVE TO 0.1 MI S OF 134TH AVE	PATCHING GRINDING	\$500,000	ROCK ISLAND	1	2019
CH 8 IDEAL RD	OVER BNSF RR 2 MI NW OF MILLEDGEVILLE	UTILITY ADJUSTMENT	\$100,000	CARROLL	1	2019
CH 8 IDEAL RD	OVER BNSF RR 2 MI NW OF MILLEDGEVILLE	BRIDGE REPLACEMENT	\$7,084,000	CARROLL	17	2019
	ILLINOIS MAJOR BRIDGE PROGRAM LOCAL PROJECT; COL	NTINGENT UPON JOINT FUNDING AGREEMENT	BETWEEN IDOT, ICC, RAI	LROAD AND LOCAL AGENCY.		
CH 8 IDEAL RD	OVER BNSF RR 2 MI NW OF MILLEDGEVILLE	CONSTRUCTION ENGINEERING	\$650,000	CARROLL	15	2019
	ILLINOIS MAJOR BRIDGE PROGRAM LOCAL PROJECT; CO	NTINGENT UPON JOINT FUNDING AGREEMENT	BETWEEN IDOT, ICC, RAI	LROAD AND LOCAL AGENCY.		
CH 12 FREEPORT RD	ILL 26 TO LANARK RD Miles = 4.12	RESURFACING	\$650,000	OGLE	1	2020-2024

					M	P Years
Route/Street	Location	Improvements	Est. Cost	County	Pas	t Current
CH 12 FREEPORT RD	LANARK RD TO US 52 Miles = 4.76	RESURFACING	\$725,000	OGLE	1	2019
CH 15 HARMON RD	AT FIVE MILE BRANCH CREEK 7 MI SW OF DIXON	BRIDGE REPLACEMENT	\$400,000	LEE	1	2019
CH 15 LORAN RD	AT FIVE MILE BRANCH CREEK 7 MI SW OF DIXON Miles = 4.18	COLD IN-PLACE RECYCLING BIT SURFACE TREATMENT-A2	\$626,000	STEPHENSON	1	2019
CH 16 MERIDIAN RD	ILL 72 TO ILL 64 Miles = 7.03	RESURFACING	\$800,000	OGLE	1	2020-2024
CH 18 FULFS RD	COLETA RD TO ILL 40	COLD IN-PLACE RECYCLING	\$1,100,000	WHITESIDE	1	2019
CH 19 MCCONNELL RD	ILL 26 TO AFOLKEY RD	COLD IN-PLACE RECYCLING	\$4,940,000	STEPHENSON	1	2019
CH 35 MT MORRIS RD	ILL 72 TO NCL OF MT MORRIS Miles = 4.41	RESURFACING	\$770,000	OGLE	1	2020-2024
CH 44 N ALPINE RD	AT FOREST HILLS RD 0.2 MI S OF WINDSOR RD	BRIDGE REHABILITATION	\$2,970,000	WINNEBAGO	2	2020-2024
	ILLINOIS MAJOR BRIDGE PROGRAM LOCAL PROJECT; CO	NTINGENT UPON LOCAL AGENCY PROVIDING	MATCHING FUNDS.			
E STAGECOACH TRAIL	AT CLEAR CREEK 1 MI W OF WARREN	BRIDGE REPLACEMENT	\$500,000	JO DAVIESS	4	2019

					MY	P Years
Route/Street	Location	Improvements	Est. Cost	County	Past	Current
GLEASMAN RD	AT UNNAMED CREEK 0.2 MI E OF ROCKTON AVE & AT UNNAMED CREEK 0.1 MI E OF RIVERVIEW TRAIL	CULVERT REPLACEMENT	\$630,000	WINNEBAGO	1	2019
LE FEVRE RD	L AVE TO ILL 40 Miles = 0.69	RECONSTRUCTION	\$1,200,000	WHITESIDE	2	2019
MILL RD	OVER BNSF RR 2 MI NE OF ARGO FAY RD	BRIDGE REPLACEMENT	\$1,700,000	CARROLL	4	2019
PARK CT	AT YELLOW CREEK AT KRAPE PARK	BRIDGE REPLACEMENT	\$1,300,000	STEPHENSON	1	2019
POPLAR GROVE RD	AT KISHWAUKEE RIVER ECL OF BELVIDERE	BRIDGE REPLACEMENT	\$3,509,000	BOONE	1	2020-2024
	ILLINOIS MAJOR BRIDGE PROGRAM LOCAL PROJECT; CON	TINGENT UPON LOCAL AGENCY PROVIDING M	ATCHING FUNDS.			
POPLAR GROVE RD	AT KISHWAUKEE RIVER ECL OF BELVIDERE	CONSTRUCTION ENGINEERING	\$240,000	BOONE	1	2020-2024
	ILLINOIS MAJOR BRIDGE PROGRAM LOCAL PROJECT; CON	TINGENT UPON LOCAL AGENCY PROVIDING M	ATCHING FUNDS.			
PRAIRIE HILL RD	AT ROCK RIVER 0.4 MI W OF ILL 2	BRIDGE REPLACEMENT	\$5,026,000	WINNEBAGO	2	2020-2024
	ILLINOIS MAJOR BRIDGE PROGRAM LOCAL PROJECT; CON	TINGENT UPON LOCAL AGENCY PROVIDING M	ATCHING FUNDS.			
PRAIRIE HILL RD	AT ROCK RIVER 0.4 MI W OF ILL 2	CONSTRUCTION ENGINEERING	\$402,000	WINNEBAGO	2	2020-2024
	ILLINOIS MAJOR BRIDGE PROGRAM LOCAL PROJECT; CON	TINGENT UPON LOCAL AGENCY PROVIDING M	ATCHING FUNDS.			
SCHAPVILLE RD	AT MILL CREEK 6 MI N OF ELIZABETH	BRIDGE REHABILITATION	\$300,000	JO DAVIESS	6	2019

					MYI	P Years
Route/Street	Location	Improvements	Est. Cost	County	Past	Current
SCHOOL ST	AT CEDAR CREEK SCL OF WINSLOW	BRIDGE REPLACEMENT	\$400,000	STEPHENSON	1	2019



TRANSPORTATION PROGRAM SUMMARY ILLINOIS DEPARTMENT OF TRANSPORTATION REGION 2, DISTRICT 3, OTTAWA

<u>Overview</u>

Highway District 3 encompasses 9 counties in east central Illinois and includes the cities of DeKalb, Kankakee, LaSalle-Peru, Mendota, Morris, Oswego, Ottawa, Pontiac, Princeton, Streator and Watseka, plus many smaller communities which serve as satellites for the larger employment centers or as focal points of this farming area. The state highway system in District 3 consists of 1,691 miles of highways and 788 bridges, supporting 11.2 million vehicle miles of travel daily.

State Program

The program for state and local highways will average \$1.84 billion annually for the FY 2019-2024 period. Approximately \$464 million will be provided during FY 2019-2024 for improvements to state highways in District 3. The following table summarizes anticipated accomplishments on the state highway system in District 3 during this time frame.

FY 2019-2024 Programmed Improvements

Roadway Maintenance	
Interstate NHS (miles)	61
Non-Interstate NHS (miles)	50
Non-NHS Marked (miles)	34
Non-NHS Unmarked (miles)	0
<u>Bridges</u>	
Interstate NHS (Sq. Ft.)	281,358
Non-Interstate NHS (Sq. Ft.)	63,648
Non-NHS Marked (Sq. Ft.)	78,078
Non-NHS Unmarked (Sq. Ft.)	55,388
Safety/System Modernization	
Interstate NHS (miles)	0
Non-Interstate NHS (miles)	0
Non-NHS Marked (miles)	0
Non-NHS Unmarked (miles)	0
Safety Locations (number)	0
System Expansion	
Interstate NHS (miles)	0
Non-Interstate NHS (miles)	0
Non-NHS Marked (miles)	0
Non-NHS Unmarked (miles)	0
New Bridges (Sq. Ft.)	0
Preservation	
Roads & Bridges (\$M)	15.614

Major Highway projects of interest that are tentatively scheduled during the FY 2019-2024 time frame include:

• Interstate 55 at Illinois 47 Interchange in Dwight in Grundy County. Reconstruction on 0.7 mile, a bridge replacement, engineering for contract plans, utility adjustments and construction engineering are programmed during FY 2019-2024 at a cost of \$15.9 million. Of this total, engineering for contract plans is programmed in FY 2019 at a cost of \$1 million. This project has been approved for Illinois Major Bridge funding.

- Interstate 55 from 0.3 mile south of Gardner Road in Gardner to the Will County line (Reed Road) in Grundy County. Resurfacing on 7 miles, a bridge deck overlay, bridge joint repair, bridge repair and culvert repair are programmed during FY 2020-2024 at a cost of \$19.5 million.
- Interstate 57 from Ford County line to 2.4 miles north of US 24 in Iroquois County. Resurfacing on 22 miles, a bridge deck overlay, bridge joint repair, bridge repair, culvert repair and a new bridge deck under County Highway 9 at the Buckley interchange are programmed during FY 2020-2024 at a cost of \$61 million.
- Interstate 57 from 0.5 mile north of Clifton to south of Kankakee River Bridge in Kankakee County. Resurfacing on 12 miles, bridge repair, bridge joint repair, a bridge deck overlay, culvert repair and a bridge replacement at the US 45/52 interchange are programmed during FY 2020-2024 at a cost of \$39.4 million.
- Interstate 80 from Henry County line to east of Illinois 40 in Bureau County. Resurfacing on 9.5 miles, a bridge deck overlay, bridge joint repair and bridge repair are programmed during FY 2020-2024 at a cost of \$25 million.
- Interstate 180/Illinois 26 at Illinois River in Hennepin in Bureau and Putnam Counties. A bridge new deck, bridge rehabilitation, bridge painting, engineering for contract plans, land acquisition, utility adjustments and construction engineering are programmed during FY 2019-2024 at a cost of \$37.2 million. Of this total, engineering for contract plans, land acquisition and utility adjustments are programmed in FY 2019 at a cost of \$1.2 million. *This project has been approved for Illinois Major Bridge Program funding,*
- Illinois 38 from Illinois 23 in DeKalb to the Kane County line. Resurfacing on 8.2 miles and ADA improvements are programmed during FY 2020-2024 at a cost of \$5 million.
- Armour Road over the Illinois Central Gulf Railroad 0.3 mile west of Illinois 50. A bridge replacement, railroad flagger and railroad engineering are programmed during FY 2020-2024 at a cost of \$5.1 million.

					MYP Years
Route/Street	Location	Improvements	Est. Cost	County	Past Current
l 39 US 51	MARSHALL CO LINE TO 0.4 MI N OF CH 54 W OF TONICA	PATCHING	\$1,500,000	LASALLE	1 2020-2024
I 39 US 51	US 52 TO US 34	PATCHING	\$1,100,000	LASALLE	1 2020-2024
l 39 US 51	US 34 TO 0.3 MI S OF LEE CO LINE	PATCHING	\$1,500,000	LASALLE	1 2020-2024
I 39 US 51 (SOUTHBOUND)	OVER B&N RR 0.8 MI N OF US 34	BRIDGE DECK OVERLAY BRIDGE JOINT REPAIR	\$610,000	LASALLE	1 2020-2024
	PRESERVATION PROJECT				
I 39 US 51	OVER B&N RR 0.8 MI N OF US 34	BRIDGE DECK OVERLAY BRIDGE JOINT REPAIR	\$610,000	LASALLE	1 2020-2024
(NORTHBOUND)	PRESERVATION PROJECT				
I 55	1.7 MI S OF ILL 17 TO 1.4 MI S OF ILL 17 Miles = 0.34	RECONSTRUCTION	\$2,000,000	LIVINGSTON	4 2019
Roadway Information Miles Roughness 0.34 ACCEPTA					
I 55	1.4 MI S OF ILL 17 TO 1.2 MI E OF ILL 47	PATCHING	\$2,000,000	LIVINGSTON GRUNDY	15 2020-2024

					•	MY	P Years
Route/Street	Location	Improvements	Est. Cost	County		Past	Current
I 55	UNDER ILL 17 1.6 MI W OF ILL 47	BRIDGE NEW DECK	\$3,900,000	LIVINGSTON		3	2020-2024
			Structure Information	Pct Str Number	NHS N		ting 4
			2,000 20	0000114			F
I 55 ILL 47	AT ILL 47 INTCHG IN DWIGHT Miles = 0.72	BRIDGE REPLACEMENT RECONSTRUCTION	\$13,550,000	GRUNDY		2	2020-2024
	ILLINOIS MAJOR BRIDGE PROGRAM PROJECT.						
I 55 ILL 47	AT ILL 47 INTCHG IN DWIGHT	P.E. (PHASE II)	\$1,000,000	GRUNDY		2	2019
	ILLINOIS MAJOR BRIDGE PROGRAM PROJECT.						
I 55 ILL 47	AT ILL 47 INTCHG IN DWIGHT	UTILITY ADJUSTMENT	\$100,000	GRUNDY		2	2020-2024
	ILLINOIS MAJOR BRIDGE PROGRAM PROJECT.						
I 55 ILL 47	AT ILL 47 INTCHG IN DWIGHT	CONSTRUCTION ENGINEERING	\$1,200,000	GRUNDY		2	2020-2024
	ILLINOIS MAJOR BRIDGE PROGRAM PROJECT.						
I 55	0.3 MI S OF GARDNER RD IN GARDNER TO WILL CO LINE (REED RD) Miles = 6.95	RESURFACING BRIDGE DECK OVERLAY BRIDGE JOINT REPAIR BRIDGE REPAIR CULVERT REPAIR	\$19,500,000	GRUNDY		10	2020-2024
Roadway InformationMilesRoughner6.95GOO	ss(IRI) Rutting AADT Truck Pct NHS						

					MY	P Years
Route/Street	Location	Improvements	Est. Cost	County	Past	Current
55	VARIOUS LOCATIONS IN LIVINGSTON CO	PATCHING	\$1,500,000	LIVINGSTON	1	2019
I 57	FORD CO LINE TO 0.8 MI S OF BUCKLEY INTCHG Miles = 7.81	RESURFACING BRIDGE DECK OVERLAY BRIDGE JOINT REPAIR BRIDGE REPAIR CULVERT REPAIR	\$20,000,000	IROQUOIS	2	2020-2024
Roadway InformationMilesRoughness(7.81GOOD	IRI) Rutting AADT Truck Pct NHS 0.09 16,800 38.1 Y					
I 57	0.8 MI S OF BUCKLEY INTCHG TO 2 MI S OF ILL 54 Miles = 6.83	RESURFACING BRIDGE DECK OVERLAY BRIDGE JOINT REPAIR BRIDGE REPAIR	\$18,000,000	IROQUOIS	2	2020-2024
Roadway InformationMilesRoughness(6.83GOOD	IRI) Rutting AADT Truck Pct NHS 0.13 16,800 37.6 Y					
I 57	UNDER CH 9 AT BUCKLEY INTCHG	BRIDGE NEW DECK	\$2,000,000	IROQUOIS	5	2020-2024
			Structure Information AADT Truck P 900 N/A			ting 3
I 57	2 MI S OF ILL 54 TO 2.4 MI N OF US 24 Miles = 7.33	RESURFACING BRIDGE DECK OVERLAY BRIDGE JOINT REPAIR BRIDGE REPAIR CULVERT REPAIR	\$21,000,000	IROQUOIS	2	2020-2024
Roadway InformationMilesRoughness(7.33GOOD	IRI) Rutting AADT Truck Pct NHS 0.13 17,170 39.1 Y					

				MYP Years
Route/Street	Location	Improvements	Est. Cost County	Past Current
1 57	0.5 MI N OF CLIFTON TO 0.7 MI N OF IROQUOIS CO LINE Miles = 4.45	RESURFACING BRIDGE DECK OVERLAY BRIDGE JOINT REPAIR BRIDGE REPAIR	\$10,397,000 KANKAKEE IROQUOIS	2 2020-2024
Roadway Information				
Miles Roughness				
3.74 GOOD				
0.71 GOOD	0.09 20,000 26.5 Y			
1 57	0.7 MI N OF IROQUOIS CO LINE TO S OF KANKAKEE RIVER BRIDGE Miles = 7.51	RESURFACING BRIDGE DECK OVERLAY BRIDGE JOINT REPAIR BRIDGE REPAIR CULVERT REPAIR	\$20,500,000 KANKAKEE	5 2020-2024
Roadway Information				
Miles Roughness 7.51 GOOD				
57	AT US 45/52 INTCHG IN KANKAKEE	BRIDGE REPLACEMENT	\$8,500,000 KANKAKEE	3 2020-2024
				NHS Rating Y 4
57	N OF KANKAKEE RIVER BRIDGE TO 1 MI S OF ILL 50 INTCHG IN BOURBONNAIS Miles = 3.43	RESURFACING BRIDGE DECK OVERLAY BRIDGE JOINT REPAIR BRIDGE REPAIR CULVERT REPAIR	\$11,200,000 KANKAKEE	14 2019
Roadway Information				
Miles Roughness	(IRI) Rutting AADT Truck Pct NHS			
3.43 GOOD	0.11 29,318 21.0 Y			

						MYP Ye	ears
Route/Street	Location	Improvements	Est. Cost	County	Р	ast Cu	rrent
57	0.9 MI N OF ILL 17 TO S OF WALDRON RD	P.E. (PHASE II)	\$1,500,000 KAI	NKAKEE		3 2020	0-2024
57	0.9 MI N OF ILL 17 TO S OF WALDRON RD	P.E. (PHASE II)	\$1,500,000 KAI	NKAKEE		5 2020	0-2024
I 57	UNDER WALDRON RD AT KANKAKEE	BRIDGE REPLACEMENT	\$5,100,000 KAI	NKAKEE	1	3 2020	0-2024
			Structure InformationAADTTruck Pct4,6007	Str Number 0460080	NHS N	<u>Rating</u> 4	
I 57	UNDER WALDRON RD AT KANKAKEE	LAND ACQUISITION	\$50,000 KAI	NKAKEE		1 2020	0-2024
I 57	UNDER WALDRON RD AT KANKAKEE	UTILITY ADJUSTMENT	\$100,000 KAI	NKAKEE		1 2020	0-2024
I 57	0.7 MI N OF ILL 17 TO 0.8 MI S OF NORTH ST IN KANKAKEE Miles = 0.60 ILLINOIS MAJOR BRIDGE PROGRAM PROJECT.	RECONSTRUCTION	\$5,800,000 KAI	NKAKEE	:	2 2020	0-2024
Roadway InformationMilesRoughness0.60GOOI	ss(IRI) Rutting AADT Truck Pct NHS						

						MYP	Years
Route/Street	Location	Improvements	Est. Cost	County		Past	Current
I 57	OVER NORFOLK SOUTHERN RR, DITCH & GRINNELL RD N OF ILL 17 IN KANKAKEE	BRIDGE REPLACEMENT	\$14,200,000	KANKAKEE		3 2	020-2024
	ILLINOIS MAJOR BRIDGE PROGRAM PROJECT.						
			Structure Information AADT Truck Po		NHS	Ratin	<u>ng</u>
			15,400 19	0460008	Y	4	
			15,400 19	0460009	Y	4	
			15,400 19	0460010	Y	5	
			15,400 19	0460011	Y	5	
57	OVER NORFOLK SOUTHERN RR, DITCH & GRINNELL RD N OF ILL 17 IN KANKAKEE	P.E. (PHASE II)	\$1,200,000	KANKAKEE		2	2019
	ILLINOIS MAJOR BRIDGE PROGRAM PROJECT.						
I 57	OVER NORFOLK SOUTHERN RR, DITCH & GRINNELL RD N OF ILL 17 IN KANKAKEE	UTILITY ADJUSTMENT	\$500,000	KANKAKEE		3 2	020-2024
	ILLINOIS MAJOR BRIDGE PROGRAM PROJECT.						
I 57	OVER NORFOLK SOUTHERN RR, DITCH & GRINNELL RD N OF ILL 17 IN KANKAKEE	RR FLAGGER MISCELLANEOUS	\$200,000	KANKAKEE		3 2	020-2024
	ILLINOIS MAJOR BRIDGE PROGRAM PROJECT.						
I 57	OVER NORFOLK SOUTHERN RR, DITCH & GRINNELL RD N OF ILL 17 IN KANKAKEE	CONSTRUCTION ENGINEERING	\$1,500,000	KANKAKEE		2 2	020-2024
	ILLINOIS MAJOR BRIDGE PROGRAM PROJECT.						
I 57	LARRY POWER RD 1.2 MI N OF ILL 50	BRIDGE REPLACEMENT	\$4,500,000	KANKAKEE		14 2	020-2024
			Structure Information		NHS	Ratin	ng
			8,400 11	0460087	N	4	-

				MYP Years
Route/Street	Location	Improvements	Est. Cost County	Past Current
I 57	UNDER ST GEORGE RD	BRIDGE REPLACEMENT	\$5,400,000 KANKAKEE	14 2019
			Structure InformationADTTruck PctStr NumberNH7,90090460081N	
I 57	UNDER ST GEORGE RD	UTILITY ADJUSTMENT	\$300,000 KANKAKEE	6 2019
I 80	HENRY CO LINE TO E OF ILL 40 Miles = 9.49	RESURFACING BRIDGE DECK OVERLAY BRIDGE JOINT REPAIR BRIDGE REPAIR	\$25,000,000 BUREAU	1 2020-2024
Roadway InformationMilesRoughness9.49GOOD	s(IRI) Rutting AADT Truck Pct NHS 0.10 18,967 42.9 Y			
I 80 (EASTBOUND)	MAPLE GROVE CREEK 2 MI N OF WYANET	BRIDGE REPLACEMENT	\$2,000,000 BUREAU	2 2020-2024
			Structure InformationADTTruck PctStr NumberNH10,100410060014Y	
I 80 (WESTBOUND)	MAPLE GROVE CREEK 2 MI N OF WYANET	BRIDGE REPLACEMENT	\$2,000,000 BUREAU	2 2020-2024
			Structure InformationAADTTruck PctStr NumberNH10,100410060015Y	

Route/Street Location Improvements Est. Cost I 80 1.3 MI E OF BUREAU CO LINE TO 0.5 MI W OF ILL 178 Miles = 6.34 RESURFACING BRIDGE DECK OVERLAY \$13,000,000	LASALLE		ast Current
	LASALLE		
BRIDGE JOINT REPAIR BRIDGE REPAIR CULVERT REPAIR			4 2020-202
Roadway Information			
Miles Roughness(IRI) Rutting AADT Truck Pct NHS 6.34 GOOD 0.16 30,348 38.0 Y			
I 80 LITTLE VERMILION RIVER 2.1 MI E OF ILL 251 JCT BRIDGE SUPERSTRUCTURE \$9,600,000	LASALLE	:	2 2020-202
ILLINOIS MAJOR BRIDGE PROGRAM PROJECT.			
Structure Inform			
<u>AADT Tru</u> 14,600	uck Pct Str Number 39 0500220	<u>NHS</u> Y	Rating 4
14,600	39 0500221	Ŷ	4
I 80 LITTLE VERMILION RIVER 2.1 MI E OF ILL 251 JCT MEDIAN CROSSOVER \$1,000,000) LASALLE	2	2 2020-202
ILLINOIS MAJOR BRIDGE PROGRAM PROJECT.			
I 80 LITTLE VERMILION RIVER 2.1 MI E OF ILL 251 JCT P.E. (PHASE II) \$1,200,000) LASALLE	:	2 2019
ILLINOIS MAJOR BRIDGE PROGRAM PROJECT.			
I 80 LITTLE VERMILION RIVER 2.1 MI E OF ILL 251 JCT UTILITY ADJUSTMENT \$50,000) LASALLE	:	2 2020-202
ILLINOIS MAJOR BRIDGE PROGRAM PROJECT.			
I 80 LITTLE VERMILION RIVER 2.1 MI E OF ILL 251 JCT CONSTRUCTION ENGINEERING \$1,500,000) LASALLE		2 2020-2024
ILLINOIS MAJOR BRIDGE PROGRAM PROJECT.			

						MYP Ye	ars
Route/Street	Location	Improvements	Est. Cost	County		Past Cu	rrent
I 80	UNDER CH 9 4 MI E OF ILL 178	BRIDGE REPLACEMENT	\$4,200,000	LASALLE		3 2020)-2024
			Structure Information	Pct Str Number	NHS N	Rating 3	
80	UNDER CH 61T 8.2 MI W OF ILL 47	BRIDGE REPLACEMENT	\$3,400,000	GRUNDY		1 2020	0-2024
			Structure Informatic	Pct Str Number	NHS	Rating]
			125 16	0320052	N	4	
I 80	UNDER CN RR 0.4 MI E OF MINOOKA INTCHG	RR SEPARATION REPLACEMENT	\$7,000,000	GRUNDY KENDALL		8 2020	0-2024
I 80	UNDER CN RR 0.4 MI E OF MINOOKA INTCHG	LAND ACQUISITION	\$50,000	GRUNDY KENDALL		5 2020)-2024
I 80	UNDER CN RR 0.4 MI E OF MINOOKA INTCHG (RR REIMBURSEMENT)	MISCELLANEOUS	\$2,000,000	GRUNDY KENDALL		3 2020	0-2024
I 80	UNDER CN RR 0.4 MI E OF MINOOKA INTCHG	RAILROAD ENGINEERING	\$30,000	GRUNDY KENDALL		3 20	019
I 180 ILL 26	ILLINOIS RIVER AT HENNEPIN	BRIDGE NEW DECK BRIDGE REHABILITATION BRIDGE PAINTING	\$35,000,000	BUREAU PUTNAM		2 2020)-2024
	ILLINUIS MAJUR BRIDGE PRUGRAM PRUJECT.		Structure Informatic	Pct Str Number	NHS	Rating]
			3,450 34	0780001	Y	4	

									MY	P Years
Rou	ite/Street		Loca	ation		Improvements	Est. Cost	County	Past	Current
I 180 ILL 26	IL	INOIS RIVI	ER AT HEN	NEPIN		P.E. (PHASE II)	\$1,000,000	BUREAU PUTNAM	2	2019
		ILLINOIS MA	AJOR BRIDG	SE PROGRAI	M PROJECT.					
l 180 ILL 26	IL	INOIS RIVI	ER AT HEN	NEPIN		LAND ACQUISITION	\$100,000	BUREAU PUTNAM	2	2019
		ILLINOIS MA	AJOR BRIDG	SE PROGRAI	M PROJECT.					
I 180 ILL 26	IL	INOIS RIVI	ER AT HEN	NEPIN		UTILITY ADJUSTMENT	\$50,000	BUREAU PUTNAM	2	2019
		ILLINOIS MA	AJOR BRIDO	GE PROGRAI	M PROJECT.					
I 180 ILL 26	IL	INOIS RIVI	ER AT HEN	NEPIN		CONSTRUCTION ENGINEERING	\$1,000,000	BUREAU PUTNAM	2	2020-2024
		ILLINOIS MA	AJOR BRIDG	SE PROGRAI	M PROJECT.					
US 6 ILL 89	TC	OF US 6 (W) MARY ST les = 4.65			NE & SPAULDING ST EY	RESURFACING PATCHING	\$2,600,000	BUREAU	3	2020-2024
Roadwa <u>Miles</u> 3.22 1.08 0.35	ay Information Roughness(IRI) ACCEPTABLE NOT ACCEPTABLE NOT ACCEPTABLE		AADT 6,993 5,687 9,800	<u>Truck Pct</u> 9.9 12.0 3.2	NHS Y N Y					
US 6 ILL 351	Pf	ERU ST TO	STERLING	ST IN LAS	ALLE	ADA IMPROVEMENTS	\$300,000	LASALLE	3	2020-2024

									Γ	MYF	P Years
Route	e/Street		Loca	ation		Improvements	Est. Cost	County	P	Past	Current
US 6 ILL 71	:).8 MI W OF ST IN OTTAV Miles = 2.68		MORIAL D	R TO CHAMPLAIN	RESURFACING ADA IMPROVEMENTS	\$3,800,000	LASALLE		2 2	2020-2024
Roadway <u>Miles</u> 2.03 0.65	Information Roughness(IRI) ACCEPTABLE ACCEPTABLE	Rutting 0.25 0.25	AADT 7,912 13,985	<u>Truck Pct</u> 9.8 7.3	t <u>NHS</u> N Y						
US 6	(LL 47 IN MO CHANNAHON Viles = 6.83		1 MI E OF	NIGAS RD IN	RESURFACING	\$3,900,000	GRUNDY		1 2	2020-2024
	Information	Dutting	AADT	Truck Dat							
Miles 1.24	Roughness(IRI) ACCEPTABLE	Rutting 0.12	<u>AADT</u> 7,850	Truck Pct 12.1	t <u>NHS</u> N						
2.58	ACCEPTABLE	0.16	7,470	11.9	N						
3.01	ACCEPTABLE	0.16	6,171	11.1	Ν						
US 6	(OVER CSX R	R 5.3 MI E	OF ILL 47		BRIDGE NEW DECK BRIDGE REHABILITATION	\$1,700,000	GRUNDY		3 2	2020-2024
							Structure Informati AADT Truck 6,150 10	Pct Str Number	NHS N	Rati 4	
US 6		OVER CSX R	R 5.3 MI E	OF ILL 47		RR FLAGGER MISCELLANEOUS	\$200,000	GRUNDY		3 2	2020-2024
US 24		JACKSON ST	TO 7TH S	T IN FAIRB	SURY	ADA IMPROVEMENTS	\$250,000	LIVINGSTON		3 2	2020-2024
US 24	(OAK ST TO E	BEECH ST	IN FORRES	ЭТ.	ADA IMPROVEMENTS	\$10,000	LIVINGSTON		3 2	2020-2024

					N	YP Years
Route/Street	Location	Improvements	Est. Cost	County	Pa	st Curren
US 24 ILL 1	SUGAR CREEK W OF ILL 1 (N) TO ILL 1 (S) IN WATSEKA Miles = 3.01	RESURFACING ADA IMPROVEMENTS	\$2,400,000	IROQUOIS	2	2020-202
Roadway InformationMilesRoughnes3.01ACCEPTA	s(IRI) Rutting AADT Truck Pct NHS					
US 30	LITTLE ROCK CREEK TO 0.3 MI E OF REES ST IN HINCKLEY Miles = 1.61 <i>PRESERVATION PROJECT</i>	RESURFACING ADA IMPROVEMENTS	\$1,360,000	DEKALB	1	2019
Roadway InformationMilesRoughnes1.61ACCEPTA	s(IRI) Rutting AADT Truck Pct NHS					
US 34	SUTPHENS RUN 0.6 MI E OF E 12TH RD	BRIDGE REPLACEMENT	\$1,700,000	LASALLE	2	2020-202
			Structure Information ADT Truck P 2,250 19		NHS F N	Rating 4
US 45 US 52	ROCK CREEK 1.5 MI N OF MANTENO RD	BRIDGE REPLACEMENT	\$1,200,000	KANKAKEE	2	2020-202
			Structure Information ADT Truck P 7,300 14		NHS F Y	Rating 4
US 45 US 52	S BRANCH ROCK CREEK 0.5 MI N OF 7000 N RD	BRIDGE REHABILITATION	\$500,000	KANKAKEE	3	2020-202
			Structure InformationAADTTruck P9,15012		NHS F Y	Rating 4

		•••		
				MYP Years
Route/Street	Location	Improvements	Est. Cost County	Past Current
US 45 US 52 ILL 17	INDIAN OAKS RD TO RIVER ST IN KANKAKEE	ADA IMPROVEMENTS	\$400,000 KANKAKEE	3 2020-2024
US 45 US 52 Roadway Information <u>Miles Roughness(II</u> 3.11 NOT ACCEPTA		RESURFACING ADA IMPROVEMENTS	\$3,300,000 KANKAKEE	2 2020-2024
US 45	PRAIRIE CREEK 2.4 MI N OF US 24	BRIDGE REPLACEMENT	\$1,000,000 IROQUOIS Structure Information AADT Truck Pct Str Number 1,900 10 0380039	3 2020-2024 <u>NHS Rating</u> N 4
US 45	JEFFERSON ST IN LODA TO FORD CO LINE Miles = 2.26 <i>PRESERVATION PROJECT</i>	RESURFACING ADA IMPROVEMENTS	\$900,000 IROQUOIS	1 2020-2024
Roadway InformationMilesRoughness(III2.26GOOD	RI) Rutting AADT Truck Pct NHS 0.06 3,464 15.4 N			
US 52	LITTLE VERMILION RIVER 3.1 MI E OF ILL 251	BRIDGE REPLACEMENT	\$1,700,000 LASALLE	9 2019
			Structure InformationAADTTruck PctStr Number1,400240500052	<u>NHS Rating</u> N 3

			MYP Yea
Route/Street	Location	Improvements	Est. Cost County Past Cur
US 52	INDIAN CREEK 2.1 MI E OF ILL 23	BRIDGE NEW DECK BRIDGE REHABILITATION	\$2,000,000 LASALLE 3 2020-
			Structure Information AADT Truck Pct Str Number NHS Rating
			1,450 13 0500201 N 3
ILL 1	PIKE CREEK 0.2 MI N OF US 52	BRIDGE REPLACEMENT	\$1,300,000 IROQUOIS 8 2020-
			Structure Information ADT Truck Pct Str Number NHS Rating
			2,450 11 0380020 Y 4
LL 1	COON CREEK 5.4 MI S OF US 24	BRIDGE REPLACEMENT	\$1,500,000 IROQUOIS 16 2020-
			Structure Information ADT Truck Pct Str Number NHS Rating
			2,750 16 0380023 Y 4
ILL 1	GAY CREEK 0.2 MI S OF WELLINGTON	BRIDGE REPLACEMENT	\$700,000 IROQUOIS 3 2020-
			Structure Information AADT Truck Pct Str Number NHS Rating
			2,500 22 0380028 Y 4
ILL 1	GAY CREEK 2.3 MI S OF WELLINGTON	BRIDGE REPLACEMENT	\$700,000 IROQUOIS 12 2020-
			Structure InformationAADTTruck PctStr NumberNHSRating2,500220380165Y4
ILL 9 ILL 54	S LOTT BLVD TO ILL 47 IN GIBSON CITY	ADA IMPROVEMENTS	\$50,000 FORD 3 2020-

				MYP Years
Route/Street	Location	Improvements	Est. Cost County	Past Current
ILL 17	DRAINAGE DITCH 0.6 MI W OF MANVILLE RD	BRIDGE REPLACEMENT	\$1,000,000 LIVINGSTON	3 2020-2024
			Structure Information ADT Truck Pct Str Number NH 725 26 0530029 N	
			725 26 0530029 N	4
ILL 17	CLINTON ST TO S ST. LOUIS ST IN DWIGHT	ADA IMPROVEMENTS	\$330,000 LIVINGSTON	3 2020-2024
ILL 17	GRANARY CREEK 1.3 MI E OF ESSEX RD	BRIDGE REPLACEMENT	\$1,100,000 KANKAKEE	3 2020-2024
			Structure Information AADT Truck Pct Str Number NH 3,100 16 0460030 N	
ILL 17	E BRANCH HORSE CREEK 0.2 MI E OF HERSCHER RD	BRIDGE REPLACEMENT	\$1,600,000 KANKAKEE	3 2020-2024
			Structure Information	
			AADT Truck Pct Str Number NH	
			4,200 11 0460032 N	4
ILL 17 (EASTBOUND)	BAKER CREEK 2.3 MI E OF KANKAKEE	BRIDGE SUPERSTRUCTURE BRIDGE WIDENING	\$1,900,000 KANKAKEE	3 2019
			Structure Information	
			AADT Truck Pct Str Number NH	
			6,600 13 0460035 Y	4
ILL 17 (WESTBOUND)	BAKER CREEK 2.3 MI E OF KANKAKEE	BRIDGE SUPERSTRUCTURE BRIDGE WIDENING	\$1,900,000 KANKAKEE	3 2019
			Structure Information	
			AADT Truck Pct Str Number NH 6,600 13 0460036 Y	
			0,000 10 0400030 1	4

									M	'P Years
Route/S	Street		Loca	tion		Improvements	Est. Cost	County	Pas	t Current
ILL 18 ILL 18 A	•	LL 23 (NB) T	O THIRD A\	/E IN STRE	ATOR	ADA IMPROVEMENTS	\$157,000	LASALLE	3	2020-2024
ILL 23 ILL 72		STATE ST IN Miles = 2.68	GENOA TO) ILL 23 (N)	JCT	RESURFACING PATCHING ADA IMPROVEMENTS	\$2,400,000	DEKALB	3	2020-2024
1.93	formation Roughness(IRI) ACCEPTABLE DT ACCEPTABL	0.17	AADT 7,750 9,000	<u>Truck Pct</u> 7.1 6.4	NHS Y N					
ILL 23		N OF CENTR SYCAMORE Miles = 7.46	AL AVE IN (GENOA TO	ILL 64 IN	RESURFACING ADA IMPROVEMENTS	\$3,500,000	DEKALB	2	2020-2024
	formation Roughness(IRI) ACCEPTABLE	Rutting 0.14	AADT 8,775	Truck Pct 6.8	<u>NHS</u> Y					
ILL 23 ILL 23 B ILL 71 ILL 71 A		FREMONT S' OF LINCOLN Miles = 3.63			NLEY RD & 0.1 MI S TAWA	RESURFACING ADA IMPROVEMENTS	\$4,800,000	LASALLE	4	2019
2.78 NC	formation Roughness(IRI) DT ACCEPTABI DT ACCEPTABI	E 0.16	AADT 15,938 11,900	<u>Truck Pct</u> 5.1 7.7	<u>NHS</u> Y Y					
ILL 23 ILL 23 A		OAKLEY AVE	TO ILL 18	(EB) IN STR	REATOR	ADA IMPROVEMENTS	\$370,000	LASALLE	3	2020-2024
ILL 23		6TH ST TO 7	TH ST IN CO	ORNELL		ADA IMPROVEMENTS	\$80,000	LIVINGSTON	3	2020-2024

					MYP Years
Route/Street	Location	Improvements	Est. Cost	County	Past Current
ILL 26	STREAM 0.2 MI S OF ILL 92	CULVERT REPLACEMENT	\$250,000	BUREAU	1 2020-2024
ILL 29	UNNAMED STREAM 0.5 MI W OF DEPUE RD	CULVERT REPLACEMENT	\$300,000	BUREAU	2 2020-2024
ILL 29	UNNAMED STREAM 0.4 MI W OF DEPUE RD	CULVERT REPLACEMENT	\$800,000	BUREAU	5 2020-2024
ILL 29	UNNAMED STREAM 0.3 MI W OF DEPUE RD	CULVERT REPLACEMENT	\$800,000	BUREAU	3 2020-2024
ILL 29	UNNAMED STREAM 0.2 MI W OF DEPUE RD	CULVERT REPLACEMENT	\$600,000	BUREAU	2 2020-2024
ILL 29	UNNAMED STREAM W OF DEPUE RD	CULVERT REPLACEMENT	\$500,000	BUREAU	2 2020-2024
ILL 29	UNNAMED STREAM 0.1 MI E OF DEPUE RD	CULVERT REPLACEMENT	\$400,000	BUREAU	2 2020-2024
ILL 38	OGLE CO LINE TO JOHN HUBER PKWY (S) Miles = 7.47	RESURFACING	\$3,000,000	DEKALB	4 2020-2024
Roadway InformationMilesRoughnes7.19ACCEPT0.28ACCEPT	ss(IRI) Rutting AADT Truck Pct NHS ABLE 0.15 8,109 5.7 Y				

						MY	'P Years
Route/St	treet	Location	Improvements	Est. Cost	County	Pas	t Current
ILL 38	ILL 23 IN DEK Miles = 8.20	ALB TO KANE CO LINE	RESURFACING ADA IMPROVEMENTS	\$5,000,000	DEKALB	1	2020-2024
	Roughness(IRI) Rutting	AADT Truck Pct NHS					
	ACCEPTABLE 0.12	9,175 7.1 P					
3.61	ACCEPTABLE 0.09	7,628 5.2 N					
ILL 40	I-80 TO US 6/ Miles = 1.63	34	RESURFACING	\$400,000	BUREAU	1	2019
Roadway Info	ormation						
Miles F	Roughness(IRI) Rutting	AADT Truck Pct NHS					
1.63 A	ACCEPTABLE 0.21	2,300 54.1 N					
ILL 47	S OF GALEN/ YORKVILLE Miles = 2.39	A RD TO S OF KENNEDY DR IN	RESURFACING ADA IMPROVEMENTS	\$2,500,000	KENDALL	2	2020-2024
Roadway Info	ormation						
	Roughness(IRI) Rutting ACCEPTABLE 0.16	AADT Truck Pct NHS 17,432 13.4 Y					
ILL 47	ILL 71 TO CA Miles = 4.21	TON FARM RD	RESURFACING ADA IMPROVEMENTS	\$2,500,000	KENDALL	2	2020-2024
	ormation Roughness(IRI) Rutting ACCEPTABLE 0.18	AADT Truck Pct NHS 7,476 23.6 Y					
ILL 47	JAMES ST TO) WALNUT ST IN FORREST	ADA IMPROVEMENTS	\$150,000	LIVINGSTON	3	2020-2024
ILL 47	WALTER ST	TO EBERSOL ST IN STRAWN	ADA IMPROVEMENTS	\$40,000	LIVINGSTON	3	2020-2024

							ľ	MYP Years
Rout	e/Street		Location	Improvements	Est. Cost	County	Pa	ast Current
ILL 64		ILL 23 (N) IN SYC. Miles = 4.48	AMORE TO KANE CO LINE	RESURFACING ADA IMPROVEMENTS	\$2,600,000	DEKALB	4	2020-2024
Roadway <u>Miles</u> 4.48	/ Information Roughness(II ACCEPTABL	RI) Rutting A E 0.14 (ADT Truck Pct NHS 5,522 9.3 N					
ILL 71		LASALLE CO LINI YORKVILLE Miles = 10.24	E TO 0.2 MI W OF ILL 47 IN	RESURFACING ADA IMPROVEMENTS	\$5,900,000	KENDALL	1	2020-2024
Roadway <u>Miles</u> 10.24	/ Information Roughness(II GOOD		A <u>DT Truck Pct NHS</u> 7,241 16.3 Y					
ILL 71		STREAM 8 MI SW	' OF ILL 47	CULVERT REPLACEMENT	\$317,000	KENDALL	2	2 2020-2024
ILL 72		STREAM 0.1 MI E	OF OGLE CO LINE	BRIDGE SUPERSTRUCTURE	\$800,000	DEKALB	2	2 2020-2024
					Structure Information	Pct Str Number	NHS N	Rating 4
ILL 92		I&M FEEDER CAN	JAL 1 MI E OF ILL 172	BRIDGE REPLACEMENT	\$1,700,000	BUREAU	1	2020-2024
					Structure Information	Pct Str Number	NHS N	Rating 4
ILL 102		BRIARCLIFF LN T	O US 45/52 IN BOURBONNAIS	ADA IMPROVEMENTS	\$97,000	KANKAKEE	Э	3 2020-2024

					Ī	MYI	P Years
Route/Stre	et Location	Improvements	Est. Cost	County		Past	Current
ILL 115	STREAM 7.2 MI S OF US 24	CULVERT REPLACEMENT	\$500,000	FORD		3	2020-2024
ILL 116	ROOKS CREEK 2.7 MI W OF I-55	BRIDGE REPLACEMENT	\$3,000,000	LIVINGSTON		3	2020-2024
			Structure Informatic AADT Truck I 2,900 11		NHS N	Rat 3	
ILL 116	ILL 23 TO PEARL ST IN PONTIAC Miles = 1.72	RESURFACING ADA IMPROVEMENTS	\$1,900,000	LIVINGSTON		2	2020-2024
Roadway InformMilesRou1.72NOT 4	mation ughness(IRI) Rutting AADT Truck Pct NHS ACCEPTABLE 0.13 6,607 6.8 N						
ILL 116	ILL 47 TO PLUM ST IN SAUNEMIN	ADA IMPROVEMENTS	\$30,000	LIVINGSTON		3	2020-2024
ILL 116	OAK ST TO ASH ST IN CULLOM	ADA IMPROVEMENTS	\$60,000	LIVINGSTON		3	2020-2024
ILL 126	ILL 71 TO WILL CO LINE Miles = 9.17	RESURFACING ADA IMPROVEMENTS	\$3,700,000	KENDALL		2	2020-2024
	mation ughness(IRI) Rutting AADT Truck Pct NHS CEPTABLE 0.20 7,812 8.8 N						

					MYF	P Years
Route/Street	Location	Improvements	Est. Cost County		Past	Current
ILL 170	OVER BNSF RR AT RANSOM	BRIDGE REPLACEMENT	\$6,500,000 LASALLE		5	2019
			Structure Information			
			<u>AADT Truck Pct Str Number</u> 1,300 14 0500073	<u>NHS</u> N	Rati 2	
			1,300 14 0300073	IN	2	
ILL 170	OVER BNSF RR AT RANSOM	LAND ACQUISITION	\$50,000 LASALLE		2	2019
ILL 170	OVER BNSF RR AT RANSOM	RR FLAGGER MISCELLANEOUS	\$600,000 LASALLE		4	2019
ILL 251	2.1 MI S OF I-80	RETAINING WALL SLOPE STABILIZATION	\$2,500,000 LASALLE		3	2019
ILL 351	24TH ST TO 5TH ST & 1ST ST TO US 6 IN LASALLE	ADA IMPROVEMENTS	\$187,000 LASALLE		3 2	2020-2024
ARMOUR RD	OVER ICG RR 0.3 MI W OF ILL 50	BRIDGE REPLACEMENT	\$4,800,000 KANKAKEE		3 2	2020-2024
			Structure InformationADTTruck PctStr Number18,90040460063	NHS N	Rati 4	
ARMOUR RD	OVER ICG RR 0.3 MI W OF ILL 50	RR FLAGGER MISCELLANEOUS	\$250,000 KANKAKEE		3 2	2020-2024
ARMOUR RD	OVER ICG RR 0.3 MI W OF ILL 50	RAILROAD ENGINEERING	\$30,000 KANKAKEE		3 2	2020-2024

					MY	'P Years
Route/Street	Location	Improvements	Est. Cost	County	Pas	t Current
VARIOUS	CHANGE ORDER RESERVE	CHANGE ORDERS	\$1,019,000	DISTRICT-WIDE	1	2019
VARIOUS	PAVEMENT PRESERVATION	RESURFACING	\$9,640,000	DISTRICT-WIDE	1	2020-2024
VARIOUS	BRIDGE DECK SEALING	BRIDGE DECK SEALING	\$326,000	LASALLE	1	2019
	PRESERVATION PROJECT					
VARIOUS	BRIDGE DECK SEALING	BRIDGE DECK SEALING	\$168,000	LASALLE PUTNAM	1	2019
	PRESERVATION PROJECT					
VARIOUS	BRIDGE DECK SEALING	BRIDGE DECK SEALING	\$2,000,000	DISTRICT-WIDE	1	2020-2024
	PRESERVATION PROJECT					
VARIOUS	HIGHWAY SAFETY IMPROVEMENT PROGRAM PROJECTS	SAFETY IMPROVEMENTS	\$5,377,000	DISTRICT-WIDE	6	2019
VARIOUS	HIGHWAY SAFETY IMPROVEMENT PROGRAM PROJECTS	SAFETY IMPROVEMENTS	\$27,615,000	DISTRICT-WIDE	5	2020-2024
VARIOUS	ON-CALL ENGINEERING	PRELIMINARY ENGINEERING	\$1,500,000	DISTRICT-WIDE	1	2019
VARIOUS	ON-CALL ENGINEERING FOR BRIDGES	P.E. (PHASE II)	\$500,000	DISTRICT-WIDE	2	2019

					MY	P Years
Route/Street	Location	Improvements	Est. Cost	County	Past	Current
VARIOUS	PRE-LAND ACQUISITION ACTIVITY	PRE-ACQUISITION ACTIVITY	\$10,000	DISTRICT-WIDE	2	2019
VARIOUS	POST-LAND ACQUISITION ACTIVITY	POST-ACQUISITION ACTIVITY	\$10,000	DISTRICT-WIDE	2	2019
VARIOUS	MISCELLANEOUS LAND ACQUISITION	LAND ACQUISITION	\$50,000	DISTRICT-WIDE	1	2019
VARIOUS	DISTRICT MISCELLANEOUS	MISCELLANEOUS PROJECTS	\$500,000	DISTRICT-WIDE	2	2019
VARIOUS	RAILROAD FLAGGER	RR FLAGGER	\$50,000	DISTRICT-WIDE	1	2019
VARIOUS	MISCELLANEOUS RR CROSSING IMPROVEMENTS	RR CROSSING IMPROVEMENT	\$250,000	DISTRICT-WIDE	1	2019
VARIOUS	MISCELLANEOUS UTILITY RELOCATIONS	UTILITY ADJUSTMENT	\$100,000	DISTRICT-WIDE	1	2019

DISTRICT 3

FY 2019-2022

PROPOSED LOCAL PROJECTS

					MY	P Years
Route/Street	Location	Improvements	Est. Cost	County	Pas	Current
12TH ST	ILL 23 TO SMITH DOUGLAS RD Miles = 1.22	RESURFACING	\$2,500,000	LASALLE LIVINGSTON	1	2020-2024
24TH AVE OWENS ST	24TH AVE: OTTAWA AVE TO OWENS ST; OWENS ST: 24TH AVE TO 23RD AVE Miles = 0.28	RECONSTRUCTION	\$475,000	LASALLE	3	2020-2024
1000E RD	AT MUD CREEK 2.5 MI SE OF MANVILLE	BRIDGE REPLACEMENT	\$300,000	LIVINGSTON	1	2020-2024
100E RD	AT DITCH MOLE CREEK 2.5 MI NW OF FLANAGAN	BRIDGE REPLACEMENT	\$350,000	LIVINGSTON	1	2020-2024
2800N RD	AT MUD CREEK 3.5 MI SE OF BLACKSTONE	BRIDGE REPLACEMENT	\$250,000	LIVINGSTON	1	2020-2024
2900E RD	AT DRAINAGE DITCH 2.5 MI N OF EMINGTON	BRIDGE REPLACEMENT	\$300,000	LIVINGSTON	1	2020-2024
600 AVE N	AT SILVER CREEK 7 MI S OF BUDA	BRIDGE REPLACEMENT	\$300,000	BUREAU	3	2020-2024
600 AVE N	AT SILVER CREEK 7 MI S OF BUDA	CONSTRUCTION ENGINEERING	\$12,000	BUREAU	3	2020-2024
600 E RD	AT MOLE CREEK 4 MI E OF LONG POINT	BRIDGE REPLACEMENT	\$350,000	LIVINGSTON	1	2019
BONFIELD RD	CH 6 TO ILL 17 Miles = 2.02	RESURFACING	\$554,000	KANKAKEE	2	2020-2024

						'P Years	
Route/Street	Location	Improvements	Est. Cost	County	Pas	t Current	
CH 2 LAKE LODA RD	AT WALL TOWN DRAINAGE DITCH 5 MI W OF LODA	BRIDGE REPLACEMENT	\$520,000	FORD	1	2020-2024	
	ILL 17 TO CH 1 Miles = 5.04	RESURFACING	\$1,375,000	LIVINGSTON	3	2020-2024	
CH 4	AT PIKE CREEK 2.3 MI W OF ILL 1	BRIDGE REPLACEMENT	\$700,000	IROQUOIS	4	2020-2024	
	FORD CO LINE TO 500E RD Miles = 5.45	RESURFACING	\$2,400,000	IROQUOIS	1	2020-2024	
	1200 E RD TO US 45 Miles = 6.29	RESURFACING	\$1,260,000	FORD	3	2019	
CH 5 RICHARDS RD	AT WOLF CREEK 2.3 MI E OF ILL 23	BRIDGE REPLACEMENT	\$1,370,000	LASALLE	8	2020-2024	
	ILLINOIS MAJOR BRIDGE PROGRAM LOCAL PROJECT; CONTINGENT UPON LOCAL AGENCY PROVIDING MATCHING FUNDS.						
CH 5 RICHARDS RD	AT WOLF CREEK 2.3 MI E OF ILL 23	CONSTRUCTION ENGINEERING	\$88,000	LASALLE	3	2020-2024	
	ILLINOIS MAJOR BRIDGE PROGRAM LOCAL PROJECT; CON	TINGENT UPON LOCAL AGENCY PROVIDING M	ATCHING FUNDS.				
CH 5 LEONORE BLACKTOP	AT VERMILION RIVER	BRIDGE REPLACEMENT	\$4,383,000	LASALLE	5	2019	
	ILLINOIS MAJOR BRIDGE PROGRAM LOCAL PROJECT; CONTINGENT UPON LOCAL AGENCY PROVIDING MATCHING FUNDS.						
CH 5 LEONORE BLACKTOP	AT VERMILION RIVER	CONSTRUCTION ENGINEERING	\$200,000	LASALLE	4	2019	
	ILLINOIS MAJOR BRIDGE PROGRAM LOCAL PROJECT; CONTINGENT UPON LOCAL AGENCY PROVIDING MATCHING FUNDS.						

					MY	P Years
Route/Street	Location	Improvements	Est. Cost	County	Past	Current
CH 6 FAIRBURY RD	300 RD N TO MCLEAN CO LINE Miles = 3.88	RESURFACING	\$675,000	LIVINGSTON	2	2020-2024
CH 6 SEVENTH	US 24 TO 300 RD N Miles = 5.24	RESURFACING	\$975,000	LIVINGSTON	1	2020-2024
CH 8 WYANET RD	AT MAPLE CREEK 2 MI N OF WYANET	BRIDGE REPLACEMENT	\$400,000	BUREAU	8	2020-2024
CH 8 WYANET RD	AT MAPLE CREEK 2 MI N OF WYANET	CONSTRUCTION ENGINEERING	\$12,000	BUREAU	8	2020-2024
CH 9 THIRD ST E 9000 N RD N 8000 E RD	ILL 50 TO ILL 1 / DIXIE HWY Miles = 9.78	RESURFACING	\$2,464,000	KANKAKEE	3	2020-2024
CH 9 MANTENO RD	5000W RD TO US 45 Miles = 5.02	RESURFACING	\$1,385,000	KANKAKEE	1	2020-2024
CH 10 CH 16 CH 12 CH 33 CH 13 KENTVILLE RD 2200 AVE N ANGLING RD PLANK RD	CH 10: 2500 AVE N TO 1ST ST IN MINERAL & US 6 IN MINERAL TO 7TH ST IN NEPONSET; KENTVILLE RD (CH 16): ILL 40 TO 1500E; 2200 AVE N (CH 12): WYANET RD TO ILL 26; ANGLING RD (CH 33): 2750E TO ILL 89; PLANK RD (CH 13): ILL 89 TO LASALLE CO LINE Miles = 38.89	CRACK & JOINT SEALING BIT SURFACE TREATMENT-A1	\$1,950,000	BUREAU	3	2020-2024

					MYP	Years
Route/Street	Location	Improvements	Est. Cost	County	Past	Current
CH 10 CH 11 CH 33 CH 13 200 E RD 415 E RD 3000 E RD ANGLING RD PLANK RD	200 E RD: ILL 92 TO CH 9; 415 E RD: US 34 TO CH 16; 3000 E RD: LEE CO LINE TO US 34; ANGLING RD: CH 19 TO ILL 89; PLANK RD: ILL 89 TO LASALLE CO LINE	CRACK & JOINT SEALING	\$145,000	BUREAU	1	2019
CH 11 SUYDAM RD	ILL 23 TO GLETTY RD Miles = 6.23	RESURFACING	\$1,250,000	DEKALB	1 2	2020-2024
CH 11 SUYDAM RD	ILL 23 TO GLETTY RD	CONSTRUCTION ENGINEERING	\$50,000	DEKALB	1 2	2020-2024
CH 15 NATE FLEMING RD	ILL 71 TO I-80 Miles = 3.49	WIDENING & RESURFACING	\$3,150,000	LASALLE	7 2	2020-2024
CH 15 E 22ND RD	N 21ST RD TO LIVINGSTON CO LINE Miles = 9.05	RESURFACING	\$5,890,000	LASALLE	2 2	2020-2024
CH 16 ANCONA RD	ILL 17 TO LONG POINT RD Miles = 3.66	RESURFACING	\$640,000	LIVINGSTON	6	2019
CH 17 PIT RD	2250E RD TO CLARENCE RD Miles = 3.24	RESURFACING	\$700,000	FORD	1 2	2020-2024
CH 19 2750E RD	ANGLING RD TO US 6 Miles = 4.54	RESURFACING	\$1,200,000	BUREAU	1 2	2020-2024

					M	P Years
Route/Street	Location	Improvements	Est. Cost	County	Pas	t Current
CH 22 BUCKLEY RD	ILL 54 TO IROQUOIS CO LINE Miles = 4.04	RESURFACING	\$800,000	FORD	1	2020-2024
CH 23 700 E RD	CH 4 TO ILL 116 Miles = 3.57	RESURFACING	\$1,200,000	IROQUOIS	3	2020-2024
CH 24 1200 N RD	AT BRANCH POND CREEK 2 MI S OF WYANET	BRIDGE REPLACEMENT	\$300,000	BUREAU	6	2020-2024
CH 24 1200 N RD	AT BRANCH POND CREEK 2 MI S OF WYANET	CONSTRUCTION ENGINEERING	\$12,000	BUREAU	6	2020-2024
CH 24 LOCK 11 RD	WYANET RD TO TISKILWA SPUR Miles = 4.08	RESURFACING	\$900,000	BUREAU	4	2020-2024
CH 27 BARBER GREENE RD	PEACE RD TO SOMONAUK RD	SAFETY IMPROVEMENTS	\$165,000	DEKALB	2	2019
CH 31 BRADFORD-PUTNAM RD	AT BRANCH CROW CREEK 6 MI E OF BRADFORD	BRIDGE REHABILITATION	\$550,000	BUREAU	3	2019
CH 31 BRADFORD-PUTNAM RD	AT BRANCH CROW CREEK 6 MI E OF BRADFORD	CONSTRUCTION ENGINEERING	\$11,000	BUREAU	2	2019
CH 33 N 33RD RD	AT PECUMSAUGEM CREEK 0.2 MI E OF E 9TH RD	BRIDGE REPLACEMENT	\$413,000	LASALLE	1	2020-2024
CH 33 N 33RD RD	AT PECUMSAUGEM CREEK 0.2 MI E OF E 9TH RD	CONSTRUCTION ENGINEERING	\$50,000	LASALLE	1	2020-2024

					MY	P Years
Route/Street	Location	Improvements	Est. Cost	County	Past	Current
CH 34 PEACE RD	ILL 64 TO ILL 23 Miles = 0.86	ADDITIONAL LANES	\$125,000	DEKALB	2	2019
CH 37V RIDGE RD	W MONDAMIN ST TO MCEVILLY RD Miles = 1.00	WIDENING & RESURFACING	\$12,350,000	GRUNDY	7	2019
CH 41C BRACEVILLE RD	AT MAZON RIVER 0.2 MI E OF GORMAN RD	BRIDGE REHABILITATION	\$1,000,000	GRUNDY	2	2019
CH 41C GRAND RIDGE RD	AT JOHNNY RUN 0.7 MI E OF ILL 47	BRIDGE REPLACEMENT	\$600,000	GRUNDY	2	2019
CH 42 1000E RD	AT TRIB LITTLE MUD CREEK 3 MI NW OF CISSNA PARK	BRIDGE REPLACEMENT	\$550,000	IROQUOIS	1	2020-2024
CH 57 E 1251ST RD	AT VERMILION RIVER 1.2 MI N OF 18TH RD	BRIDGE REHABILITATION	\$4,140,000	LASALLE	5	2020-2024
CH 57 E 1251ST RD	AT VERMILION RIVER 1.2 MI N OF 18TH RD	CONSTRUCTION ENGINEERING	\$272,000	LASALLE	1	2020-2024
COMMERCIAL ST MAIN ST BROADWAY ST	COMMERCIAL ST: 0.1 M W OF MAIN ST TO MAIN ST; MAIN ST: BROADWAY ST TO COMMERCIAL ST; BROADWAY ST: MAIN ST TO 0.1 MI E	INTERSECTION RECONSTN	\$290,000	LASALLE	2	2020-2024
E 1250TH RD	AT TRIB INDIAN CREEK 0.5 MI N OF EARLVILLE	BRIDGE REPLACEMENT	\$470,000	LASALLE	1	2020-2024
E 1250TH RD	AT TRIB INDIAN CREEK 0.5 MI N OF EARLVILLE	CONSTRUCTION ENGINEERING	\$56,000	LASALLE	1	2020-2024

					MY	P Years
Route/Street	Location	Improvements	Est. Cost	County	Past	Current
E 23RD RD	AT COVEL CREEK 6 MI E OF GRAND RIDGE	BRIDGE REPLACEMENT	\$600,000	LASALLE	3	2020-2024
EPPERSON RD	AT EPPERSON RUN	BRIDGE REPLACEMENT	\$470,000	BUREAU	4	2020-2024
EPPERSON RD	AT EPPERSON RUN	CONSTRUCTION ENGINEERING	\$12,000	BUREAU	4	2020-2024
HOBBIE AVE	ILL 50 TO ILL 17	P.E. (PHASE I)	\$480,000	KANKAKEE	4	2019
HOBBIE AVE	ILL 50 TO ILL 17 Miles = 0.83	RECONSTRUCTION	\$4,000,000	KANKAKEE	3	2020-2024
HOBBIE AVE	ILL 50 TO ILL 17	CONSTRUCTION ENGINEERING	\$320,000	KANKAKEE	3	2020-2024
INDIANA AVE	ILLINI DR TO ECL OF PONTIAC Miles = 0.38	RECONSTRUCTION	\$1,300,000	LIVINGSTON	1	2020-2024
INDIANA AVE	ILLINI DR TO ECL OF PONTIAC	CONSTRUCTION ENGINEERING	\$20,000	LIVINGSTON	1	2020-2024
JEFFERSON ST	AT ROCKY RUN CREEK IN TISKILWA	BRIDGE REPLACEMENT	\$315,000	BUREAU	4	2020-2024
JEFFERSON ST	AT ROCKY RUN CREEK IN TISKILWA	CONSTRUCTION ENGINEERING	\$8,000	BUREAU	4	2020-2024
JEFFERSON ST	AT ROCKY RUN CREEK IN TISKILWA	CONSTRUCTION ENGINEERING	\$8,000	BUREAU	4	202

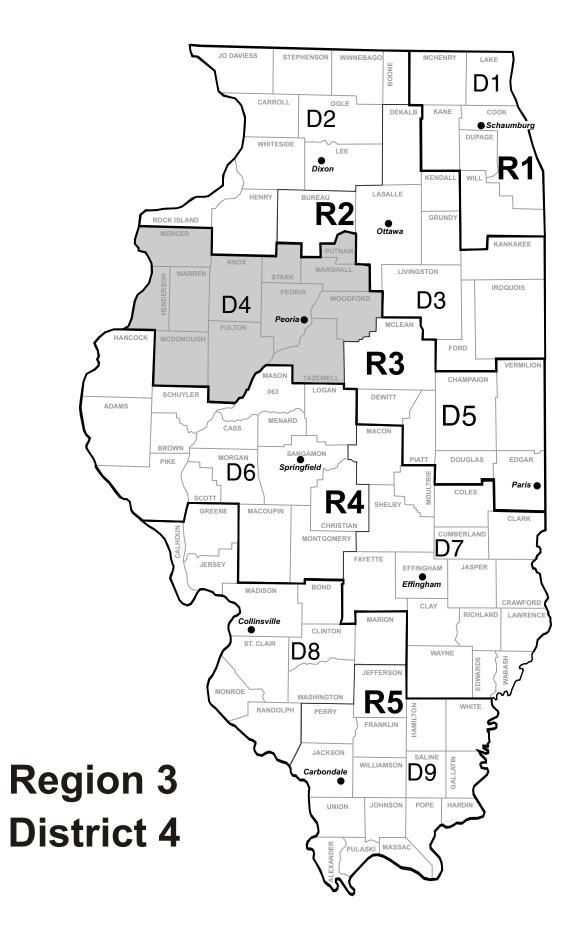
					M	'P Years
Route/Street	Location	Improvements	Est. Cost	County	Pas	t Current
LADD RD	US 6 TO DAKOTA ST Miles = 0.44	RESURFACING	\$335,000	BUREAU	1	2020-2024
LADD RD	US 6 TO DAKOTA ST	CONSTRUCTION ENGINEERING	\$19,000	BUREAU	1	2020-2024
LUCINDA AVE	AT S BRANCH KISHWAUKEE RIVER	BRIDGE REPLACEMENT	\$2,938,000	DEKALB	2	2020-2024
	ILLINOIS MAJOR BRIDGE PROGRAM LOCAL PROJECT; COI	NTINGENT UPON LOCAL AGENCY PROVIDING M	ATCHING FUNDS.			
LUCINDA AVE	STADIUM DR W TO STADIUM DR E Miles = 1.00	PAVING	\$293,000	DEKALB	7	2020-2024
	SAFETEA-LU HIGH PRIORITY PROJECT. STATE AND/OR LC THIS EARMARK WILL BE FUNDED SEPARATELY.	OCAL MATCH REQUIRED.				
MAIN ST 1400 N RD	AT SUGAR CREEK	BRIDGE REHABILITATION	\$1,476,000	IROQUOIS	4	2020-2024
	ILLINOIS MAJOR BRIDGE PROGRAM LOCAL PROJECT; COI	NTINGENT UPON LOCAL AGENCY PROVIDING M	ATCHING FUNDS.			
MAIN ST 1400 N RD	AT SUGAR CREEK	CONSTRUCTION ENGINEERING	\$65,000	IROQUOIS	4	2020-2024
	ILLINOIS MAJOR BRIDGE PROGRAM LOCAL PROJECT; COI	NTINGENT UPON LOCAL AGENCY PROVIDING M	ATCHING FUNDS.			
MAPLE AVE	AT HICKORY CREEK	BRIDGE REPLACEMENT	\$1,256,000	BUREAU	2	2020-2024
	ILLINOIS MAJOR BRIDGE PROGRAM LOCAL PROJECT; COI	NTINGENT UPON LOCAL AGENCY PROVIDING M	ATCHING FUNDS.			
MAPLE AVE	AT HICKORY CREEK	CONSTRUCTION ENGINEERING	\$120,000	BUREAU	2	2020-2024
	ILLINOIS MAJOR BRIDGE PROGRAM LOCAL PROJECT; COI	NTINGENT UPON LOCAL AGENCY PROVIDING M	ATCHING FUNDS.			

					MY	'P Years
Route/Street	Location	Improvements	Est. Cost	County	Pas	t Current
N 1300 RD E	AT TRIB BAKER RUN 3 MI NW OF PONTIAC	BRIDGE REPLACEMENT	\$375,000	LIVINGSTON	3	2020-2024
N 1400 RD E	MUD CREEK 3.5 MI NE OF CORNELL	BRIDGE REPLACEMENT	\$300,000	LIVINGSTON	3	2020-2024
N FIRST ST	AT S BRANCH KISHWAUKEE RIVER	BRIDGE REPLACEMENT	\$2,663,000	DEKALB	2	2020-2024
	ILLINOIS MAJOR BRIDGE PROGRAM LOCAL PROJECT; CON	TINGENT UPON LOCAL AGENCY PROVIDING N	NATCHING FUNDS.			
N FIRST ST	AT S BRANCH KISHWAUKEE RIVER	CONSTRUCTION ENGINEERING	\$237,000	DEKALB	2	2020-2024
	ILLINOIS MAJOR BRIDGE PROGRAM LOCAL PROJECT; CON	TINGENT UPON LOCAL AGENCY PROVIDING N	NATCHING FUNDS.			
NEW LEBANON RD	AT COON CREEK 0.3 MI S OF ILL 72	BRIDGE REPLACEMENT	\$650,000	DEKALB	1	2020-2024
NEW LEBANON RD	AT COON CREEK 0.3 MI S OF ILL 72	CONSTRUCTION ENGINEERING	\$26,000	DEKALB	1	2020-2024
PEACE RD	FAIRVIEW DR TO I-88 RAMPS (WB) Miles = 0.35	WIDENING & RESURFACING	\$1,900,000	DEKALB	3	2020-2024
PEACE RD	ILL 64 TO BETHANY RD	SAFETY IMPROVEMENTS	\$140,000	DEKALB	2	2020-2024
PEARL ST	AT S BRANCH KISHWAUKEE RIVER 0.3 MI N OF ILL 72	P.E. (PHASE I)	\$160,000	DEKALB	1	2019

					MY	'P Years
Route/Street	Location	Improvements	Est. Cost	County	Pas	t Current
PEARL ST	AT S BRANCH KISHWAUKEE RIVER 0.3 MI N OF ILL 72	BRIDGE REHABILITATION	\$1,600,000	DEKALB	4	2020-2024
	ILLINOIS MAJOR BRIDGE PROGRAM LOCAL PROJECT; CONT	TINGENT UPON LOCAL AGENCY PROVIDING N	NATCHING FUNDS.			
PEARL ST	AT S BRANCH KISHWAUKEE RIVER 0.3 MI N OF ILL 72	CONSTRUCTION ENGINEERING	\$160,000	DEKALB	4	2020-2024
	ILLINOIS MAJOR BRIDGE PROGRAM LOCAL PROJECT; CONT	TINGENT UPON LOCAL AGENCY PROVIDING N	NATCHING FUNDS.			
PEORIA ST	36TH ST TO SHOOTING PARK RD Miles = 1.01	RECONSTRUCTION	\$560,000	LASALLE	3	2020-2024
ST GEORGE RD	OVER I-57 2.2 MI N OF ILL 50	BRIDGE REPLACEMENT	\$420,000	KANKAKEE	8	2019
ST GEORGE RD	OVER I-57 2.2 MI N OF ILL 50	CONSTRUCTION ENGINEERING	\$50,000	KANKAKEE	8	2019
SUYDAM RD	AT INDIAN CREEK 7 MI S OF SHABBONA	BRIDGE REPLACEMENT	\$945,000	DEKALB	2	2020-2024
	ILLINOIS MAJOR BRIDGE PROGRAM LOCAL PROJECT; CONT	TINGENT UPON LOCAL AGENCY PROVIDING N	NATCHING FUNDS.			
SUYDAM RD	AT INDIAN CREEK 7 MI S OF SHABBONA	CONSTRUCTION ENGINEERING	\$84,000	DEKALB	2	2020-2024
	ILLINOIS MAJOR BRIDGE PROGRAM LOCAL PROJECT; CONT	TINGENT UPON LOCAL AGENCY PROVIDING N	NATCHING FUNDS.			
SUYDAM RD	ROLLO RD TO ILL 23 Miles = 7.71	RESURFACING	\$1,500,000	DEKALB	4	2020-2024
SUYDAM RD	ROLLO RD TO ILL 23	CONSTRUCTION ENGINEERING	\$60,000	DEKALB	2	2020-2024

Location AT S BRANCH KISHWAUKEE RIVER E OF COUNTY LINE RD AT S BRANCH KISHWAUKEE RIVER E OF COUNTY LINE RD AT BIG ROCK CREEK 0.2 MI N OF US 34	Improvements BRIDGE REPLACEMENT CONSTRUCTION ENGINEERING	Est. Cost \$3,000,000 \$120,000	DEKALB	Pas 5 2	t Current 2019 2019
LINE RD AT S BRANCH KISHWAUKEE RIVER E OF COUNTY LINE RD					
LINE RD	CONSTRUCTION ENGINEERING	\$120,000	DEKALB	2	2019
AT BIG ROCK CREEK 0.2 MI N OF US 34					2013
	BRIDGE REPLACEMENT	\$1,165,000	KENDALL	4	2019
ILLINOIS MAJOR BRIDGE PROGRAM LOCAL PROJECT; CON	ITINGENT UPON LOCAL AGENCY PROVIDING M	ATCHING FUNDS.			
AT BIG ROCK CREEK 0.2 MI N OF US 34	CONSTRUCTION ENGINEERING	\$96,000	KENDALL	4	2019
ILLINOIS MAJOR BRIDGE PROGRAM LOCAL PROJECT; CON	ITINGENT UPON LOCAL AGENCY PROVIDING M	ATCHING FUNDS.			
AT COON CREEK 0.3 MI W OF KANE CO LINE	BRIDGE REPLACEMENT	\$450,000	DEKALB	4	2019
AT COON CREEK 0.3 MI W OF KANE CO LINE	CONSTRUCTION ENGINEERING	\$18,000	DEKALB	2	2019
AT SPRING CREEK 1.5 MI SE OF ONARGA	BRIDGE REPLACEMENT	\$700,000	IROQUOIS	4	2019
AT DEER CREEK 4 MI NE OF PONTIAC	BRIDGE REPLACEMENT	\$300,000	LIVINGSTON	2	2019
AT BATTLE CREEK 0.3 MI E OF HINCKLEY RD	BRIDGE REPLACEMENT	\$600,000	DEKALB	2	2020-2024
	ILLINOIS MAJOR BRIDGE PROGRAM LOCAL PROJECT; CON AT BIG ROCK CREEK 0.2 MI N OF US 34 ILLINOIS MAJOR BRIDGE PROGRAM LOCAL PROJECT; CON AT COON CREEK 0.3 MI W OF KANE CO LINE AT COON CREEK 0.3 MI W OF KANE CO LINE AT SPRING CREEK 1.5 MI SE OF ONARGA AT DEER CREEK 4 MI NE OF PONTIAC	ILLINOIS MAJOR BRIDGE PROGRAM LOCAL PROJECT; CONTINGENT UPON LOCAL AGENCY PROVIDING MA AT BIG ROCK CREEK 0.2 MI N OF US 34 CONSTRUCTION ENGINEERING ILLINOIS MAJOR BRIDGE PROGRAM LOCAL PROJECT; CONTINGENT UPON LOCAL AGENCY PROVIDING MA AT COON CREEK 0.3 MI W OF KANE CO LINE BRIDGE REPLACEMENT AT COON CREEK 0.3 MI W OF KANE CO LINE CONSTRUCTION ENGINEERING AT SPRING CREEK 1.5 MI SE OF ONARGA BRIDGE REPLACEMENT AT DEER CREEK 4 MI NE OF PONTIAC BRIDGE REPLACEMENT	ILLINOIS MAJOR BRIDGE PROGRAM LOCAL PROJECT; CONTINGENT UPON LOCAL AGENCY PROVIDING MATCHING FUNDS. AT BIG ROCK CREEK 0.2 MI N OF US 34 CONSTRUCTION ENGINEERING \$96,000 ILLINOIS MAJOR BRIDGE PROGRAM LOCAL PROJECT; CONTINGENT UPON LOCAL AGENCY PROVIDING MATCHING FUNDS. AT COON CREEK 0.3 MI W OF KANE CO LINE BRIDGE REPLACEMENT \$450,000 AT COON CREEK 0.3 MI W OF KANE CO LINE CONSTRUCTION ENGINEERING \$18,000 AT SPRING CREEK 1.5 MI SE OF ONARGA BRIDGE REPLACEMENT \$700,000 AT DEER CREEK 4 MI NE OF PONTIAC BRIDGE REPLACEMENT \$300,000	ILLINOIS MAJOR BRIDGE PROGRAM LOCAL PROJECT; CONTINGENT UPON LOCAL AGENCY PROVIDING MATCHING FUNDS. AT BIG ROCK CREEK 0.2 MI N OF US 34 CONSTRUCTION ENGINEERING \$96,000 KENDALL ILLINOIS MAJOR BRIDGE PROGRAM LOCAL PROJECT; CONTINGENT UPON LOCAL AGENCY PROVIDING MATCHING FUNDS. AT COON CREEK 0.3 MI W OF KANE CO LINE BRIDGE REPLACEMENT \$450,000 DEKALB AT COON CREEK 0.3 MI W OF KANE CO LINE CONSTRUCTION ENGINEERING \$18,000 DEKALB AT COON CREEK 0.3 MI W OF KANE CO LINE CONSTRUCTION ENGINEERING \$18,000 DEKALB AT COON CREEK 0.3 MI W OF KANE CO LINE BRIDGE REPLACEMENT \$700,000 IROQUOIS AT SPRING CREEK 1.5 MI SE OF ONARGA BRIDGE REPLACEMENT \$700,000 IROQUOIS AT DEER CREEK 4 MI NE OF PONTIAC BRIDGE REPLACEMENT \$300,000 LIVINGSTON	ILLINOIS MAJOR BRIDGE PROGRAM LOCAL PROJECT; CONTINGENT UPON LOCAL AGENCY PROVIDING MATCHING FUNDS. AT BIG ROCK CREEK 0.2 MI N OF US 34 CONSTRUCTION ENGINEERING \$96,000 KENDALL 4 ILLINOIS MAJOR BRIDGE PROGRAM LOCAL PROJECT; CONTINGENT UPON LOCAL AGENCY PROVIDING MATCHING FUNDS. AT COON CREEK 0.3 MI W OF KANE CO LINE BRIDGE REPLACEMENT \$450,000 DEKALB 4 AT COON CREEK 0.3 MI W OF KANE CO LINE CONSTRUCTION ENGINEERING \$18,000 DEKALB 2 AT SPRING CREEK 1.5 MI SE OF ONARGA BRIDGE REPLACEMENT \$700,000 IROQUOIS 4 AT DEER CREEK 4 MI NE OF PONTIAC BRIDGE REPLACEMENT \$300,000 LIVINGSTON 2

					M	YP Years
Route/Street	Location	Improvements	Est. Cost	County	Pas	t Current
TR 175 MCGIRR RD	AT BATTLE CREEK 0.3 MI E OF HINCKLEY RD	CONSTRUCTION ENGINEERING	\$24,000	DEKALB	2	2020-2024
TR 245A E 400 RD N	AT S FORK VERMILION RIVER 4 MI S OF CHATSWORTH	BRIDGE REPLACEMENT	\$375,000	LIVINGSTON	3	2019
TR 281 1300 AVE N	AT E BUREAU CREEK 3.5 MI W OF DEPUE	BRIDGE REPLACEMENT	\$1,000,000	BUREAU	3	2019
TR 281 1300 AVE N	AT E BUREAU CREEK 3.5 MI W OF DEPUE	CONSTRUCTION ENGINEERING	\$20,000	BUREAU	3	2019
W MOTEL RD	AT E BRANCH KISHWAUKEE RIVER 0.5 MI N OF ILL 64	BRIDGE REHABILITATION	\$1,100,000	DEKALB	4	2020-2024
	ILLINOIS MAJOR BRIDGE PROGRAM LOCAL PROJECT; CONT	TINGENT UPON LOCAL AGENCY PROVIDING N	IATCHING FUNDS.			
W MOTEL RD	AT E BRANCH KISHWAUKEE RIVER 0.5 MI N OF ILL 64	CONSTRUCTION ENGINEERING	\$44,000	DEKALB	4	2020-2024
	ILLINOIS MAJOR BRIDGE PROGRAM LOCAL PROJECT; CONT	TINGENT UPON LOCAL AGENCY PROVIDING N	IATCHING FUNDS.			



TRANSPORTATION PROGRAM SUMMARY ILLINOIS DEPARTMENT OF TRANSPORTATION REGION 3, DISTRICT 4, PEORIA

<u>Overview</u>

Highway District 4 encompasses 12 counties in west central Illinois and includes the cities of Peoria, Canton, Chillicothe, Galesburg, Macomb, Monmouth and Pekin, plus many smaller communities which serve as satellites for the larger employment areas or as focal points of this farming area. The state highway system in District 4 consists of 1,634 miles of highways and 692 bridges, supporting 9.4 million vehicle miles of travel daily.

State Program

The program for state and local highways will average \$1.84 billion annually for the FY 2019-2024 period. Approximately \$671 million will be provided during FY 2019-2024 for improvements to state highways in District 4. The following table summarizes anticipated accomplishments on the state highway system in District 4 during this time frame.

FY 2019-2024 Programmed Improvements

Roadway Maintenance	
Interstate NHS (miles)	36
Non-Interstate NHS (miles)	32
Non-NHS Marked (miles)	24
Non-NHS Unmarked (miles)	0
<u>Bridges</u>	
Interstate NHS (Sq. Ft.)	495,252
Non-Interstate NHS (Sq. Ft.)	795,659
Non-NHS Marked (Sq. Ft.)	43,576
Non-NHS Unmarked (Sq. Ft.)	60,622
Safety/System Modernization	
Interstate NHS (miles)	0
Non-Interstate NHS (miles)	0
Non-NHS Marked (miles)	4
Non-NHS Unmarked (miles)	0
Safety Locations (number)	2
System Expansion	
Interstate NHS (miles)	0
Non-Interstate NHS (miles)	0
Non-NHS Marked (miles)	0
Non-NHS Unmarked (miles)	0
New Bridges (Sq. Ft.)	0
Preservation	
Roads & Bridges (\$M)	23.370

Major Highway projects of interest that are tentatively scheduled during the FY 2019-2024 time frame include:

Interstate 39/US 51 from McLean County line to 1 mile north of Illinois 116 in Woodford County. Resurfacing on 14.6 miles, bridge rehabilitation and bridge repair over US 24 and Toledo, Peoria & Western (TP&W) Railroad at the El Paso interchange are programmed during FY 2019-2024 at a cost of \$29.7 million. Of this total, bridge rehabilitation and bridge repair over US 24 and TP&W Railroad at the El Paso interchange and 6.6 miles of resurfacing from McLean County line to 1 mile north of US 24 are programmed in FY 2019 at a cost of \$12.9 million.

- Interstate 74 from east of Illinois 78 to west of Kickapoo/Edwards Road in Peoria County. Resurfacing on 11.2 miles, a bridge new deck, bridge repair and a bridge superstructure at Bell School Road and a bridge new deck and bridge repair at Maher Road are programmed during FY 2020-2024 at a cost of \$22.3 million.
- Interstate 74/Illinois 29 at Illinois River/Murray Baker Bridge in Tazewell and Peoria Counties. A bridge new deck and bridge rehabilitation are programmed during FY 2020-2024 at a cost of \$35 million. This project has been approved for Illinois Major Bridge Program funding.
- Interstate 474/US 24 from Interstate 74 to Illinois River in Peoria County. Resurfacing on 14.6 miles, ramp repair, bridge rehabilitation at Illinois 6, bridge rehabilitation, bridge joint repair, bridge deck overlay and bridge deck waterproofing at Kickapoo Creek and Burlington Northern Railroad, bridge replacement over Illinois 116, and a new bridge deck and bridge rehabilitation at Airport Road and Closen Road over Interstate 474 are programmed during FY 2020-2024 at a cost of \$42 million.
- US 24/Illinois 9 over Copperas Creek at the east edge of Banner. A bridge replacement, utility adjustments and construction engineering are programmed during FY 2020-2024 at a cost of \$15.9 million. *This project has been approved for Illinois Major Bridge Program funding.*
- US 67/Illinois 135 from Illinois 135/Alexis Road to US 34 at Monmouth. Resurfacing on 4.6 miles, widening and resurfacing on 6.9 miles, new shoulders, a culvert replacement and land acquisition are programmed during FY 2020-2024 at a cost of \$31.8 million.
- US 150 (War Memorial Drive) eastbound over the Illinois River. A bridge replacement, ramp modifications, culvert replacement, utility adjustments, railroad flagger and construction engineering are programmed during FY 2019-2024 at a cost of \$204.6 million. Of this total, the bridge replacement, ramp modifications, culvert replacement, utility adjustments and railroad flagger are programmed in FY 2019 at a cost of \$194.6 million. *This project has been approved for Illinois Major Bridge Program funding.*
- Illinois 8/Illinois 116 (Cedar Street Extension) over the Tazewell and Peoria Railroad and Illinois 29 in East Peoria. A bridge replacement, interchange reconstruction, land acquisition, utility adjustments, railroad flagger, hazardous material mitigation and construction engineering are programmed during FY 2019-2024 at a cost of \$40.2 million. Of this total, land acquisition is programmed in FY 2019 at a cost of \$200,000. This project has been approved for Illinois Major Bridge Program funding.

					MY	P Years
Route/Street	Location	Improvements	Est. Cost	County	Past	Current
I 39 MCLEAN 0 US 51 Miles = 6.5	CO LINE TO 1 MI N OF US 24 6	RESURFACING	\$11,200,000	WOODFORD	3	2019
Roadway InformationMilesRoughness(IRI)Ruttin6.56ACCEPTABLE0.09						
I 39 1 MI N OF US 51 Miles = 3.8	EL PASO TO 3.1 MI S OF ILL 116 8	RESURFACING	\$8,800,000	WOODFORD	2	2020-2024
Miles Roughness(IRI) Ruttin 3.88 ACCEPTABLE 0.09						
I 39 3.1 MI S O US 51 Miles = 4.1	F ILL 116 TO 1 MI N OF ILL 116 4	RESURFACING	\$8,000,000	WOODFORD	2	2020-2024
Roadway InformationMilesRoughness(IRI)Ruttin4.14GOOD0.08						
I 39 OVER US US 51	24 & TP&W RR AT EL PASO INTCHG	BRIDGE REHABILITATION BRIDGE REPAIR	\$1,700,000	WOODFORD	2	2019
			Structure InformatioAADTTruck F9,250319,25031			ting 4 3
I 74 FRENCH (CREEK	BRIDGE REPLACEMENT	\$3,200,000	KNOX	2	2020-2024
			Structure Informatio AADT Truck F 7,750 30 7,750 30			ting 3 3

						MYP Years
Route/Street	Location	Improvements	Est. Cost	County		Past Current
74	SPOON RIVER & OVER TR 238A	BRIDGE REHABILITATION BRIDGE NEW DECK	\$5,700,000	KNOX		2 2020-2024
			Structure Information	t Str Number 0480051 0480052	NHS Y Y	Rating 3 3
1 74	N OF US 34 TO 0.4 MI N OF MAIN ST IN GALESBURG Miles = 2.57	RESURFACING	\$5,000,000	KNOX		11 2020-2024
Roadway InformationMilesRoughness(2.57ACCEPTAB	RI) Rutting AADT Truck Pct NHS LE 0.21 16,113 29.0 Y					
1 74	E OF ILL 78 TO W OF KICKAPOO / EDWARDS RD Miles = 11.17	RESURFACING	\$17,000,000	PEORIA		4 2020-2024
Roadway InformationMilesRoughness(1)11.17GOOD	RI) Rutting AADT Truck Pct NHS 0.17 19,462 25.9 Y					
1 74	BELL SCHOOL RD 3 MI E OF KNOX CO LINE	BRIDGE NEW DECK BRIDGE REPAIR BRIDGE SUPERSTRUCTURE	\$2,400,000	PEORIA		5 2020-2024
			Structure Information <u>AADT Truck Pc</u> 2,000 10	Str Number 0720073	NHS N	Rating 3
1 74	MAHER RD E OF BRIMFIELD	BRIDGE NEW DECK BRIDGE REPAIR	\$2,900,000	PEORIA		4 2020-2024
			Structure InformationAADTTruck Pc2,2508	t Str Number 0720076	NHS N	Rating 3

					Γ	MYP Years
Route/Street	Location	Improvements	Est. Cost	County	F	Past Curren
I 74 ILL 29	ILLINOIS RIVER (MURRAY BAKER BRIDGE)	BRIDGE NEW DECK BRIDGE REHABILITATION	\$35,000,000	TAZEWELL PEORIA	·	2 2020-202
	ILLINOIS MAJOR BRIDGE PROGRAM PROJECT.					
1 74	PINECREST DR IN EAST PEORIA	BRIDGE REPLACEMENT INTERCHANGE RECONSTRUCTN	\$6,700,000	TAZEWELL		7 2020-202
			Structure Information	1		
			AADT Truck P	ct Str Number	NHS	Rating
			4,850 7	0900091	N	3
I 74 ILL 110	AT ILL 17 & BN RR W OF WOODHULL	BRIDGE NEW DECK	\$3,600,000	HENRY		2 2020-202
			Structure Information AADT Truck P		NHS	Rating
			AADT Truck P 7,600 42	ct Str Number 0370019	<u>імпэ</u> Ү	4
			7,600 42	0370020	Ŷ	5
1 74	OVER BNSF RR IN GALESBURG	BRIDGE REHABILITATION	\$800,000	KNOX		2 2020-202
			Structure Information	•		
			AADT Truck P		NHS	Rating
			8,150 28	0480007	Y	4
			8,150 28	0480008	Y	5
74	OVER N BRIMFIELD RD	BRIDGE NEW DECK BRIDGE REHABILITATION	\$3,900,000	PEORIA		2 2020-202
			Structure Information		NUC	Deting
			AADT Truck P 8,950 27	ct Str Number 0720074	NHS Y	Rating 4
			8,950 27	0720074	Y	4
			0,000 21	0,200,0	"	4

												MYI	P Years
Route	/Street		Loca	ation		Im	provements	Est. C	ost	County		Past	Current
I 155 ILL 122		INDIAN CREE	ΕK				EW DECK EHABILITATION	\$4,020	,000	TAZEWELL		2	2020-2024
								Structure In <u>AADT</u> 5,700 5,700	formation Truck Pc 19 19		NHS Y Y	Rat 5 4	5
I 474 US 24		I-74 TO ILLINO Miles = 14.63	OIS RIVER			RESURFA RAMP REI		\$14,000	,000	PEORIA		3	2020-2024
Roadway I <u>Miles</u> 7.99	Information Roughness(IF GOOD	t) Rutting 0.07	AADT 29,635	Truck Po 12.2	<u>xt NHS</u> Y								
I 474		AT INTCHG I-	74/474 & IL	_L 6		BRIDGE R	EHABILITATION	\$6,815	,000	PEORIA		3	2020-2024
								Structure In AADT	formation Truck Pc		NHS	Rat	ing
								13,800	5	0720111	Y	5	
								16,800	6	0720106	Y	5	5
								14,400	6	0720107	Y	4	1
								13,800	5	0720108	Y	4	1
								14,400	6	0720109	Y	4	1
I 474		OVER ILL 116) (PLANK R	RD) IN BEL	LEVUE	BRIDGE R	EPLACEMENT	\$7,300	,000	PEORIA		8	2020-2024
								Structure In	formation				
								AADT	Truck Pc		NHS	Rat	ing
								14,600	13	0720121	Y	4	1
								14,600	13	0720122	Y	4	

Route/Street Locati I 474 AIRPORT RD & CLOSEN F I 474 KICKAPOO CREEK & BN I	RD OVER I-474	Improvements BRIDGE NEW DECK BRIDGE REHABILITATION	Est. Cost \$7,726,000 Structure Information AADT Truck P 11,100 4 500 6		NHS Y	Rating	20-2024
			Structure Information AADT Truck P 11,100 4	n <u>ct Str Number</u> 0720126		Rating	_
I 474 KICKAPOO CREEK & BN I			AADT Truck P 11,100 4	ct Str Number 0720126		-	
I 474 KICKAPOO CREEK & BN I					N	4 3	
	KK E OF 1-74 INTCHG	BRIDGE REHABILITATION BRIDGE JOINT REPAIR BRIDGE DECK OVERLAY BRIDGE DECK WATERPROOFING	\$6,120,000	PEORIA		2 202	20-2024
			Structure Information		NUIO	Detine	
			AADT Truck P 16,700 10	ct Str Number 0720114	<u>NHS</u> Y	Rating 4	
			16,700 10	0720115	Y	4	
US 24 MAPLE ST IN LEWISTOW ILL 78 Miles = 6.51 ILL 97	'N TO LITTLE AMERICA	RESURFACING	\$4,100,000	FULTON		2	2019
Roadway InformationMilesRoughness(IRI)RuttingAADT6.51ACCEPTABLE0.163,243	Truck Pct NHS 7.3 Y						
US 24 OVER ILL 116		BRIDGE REHABILITATION	\$4,800,000	TAZEWELL		2	2019
			Structure Information AADT Truck P 12,150 5 12,150 5		NHS Y Y	Rating 3 3	

						MY	P Years
Route/Stre	Location	Improvements	Est. Cost	County		Past	Current
US 24 ILL 9	COPPERAS CREEK	BRIDGE REPLACEMENT	\$15,000,000	FULTON		3	2020-2024
	ILLINOIS MAJOR BRIDGE PROGRAM PROJECT.		Structure Information AADT Truck 1 8,900 10	Pct Str Number	NHS Y		ting 2
US 24 ILL 9	COPPERAS CREEK	UTILITY ADJUSTMENT	\$200,000	FULTON		3	2020-2024
	ILLINOIS MAJOR BRIDGE PROGRAM PROJECT.						
US 24 ILL 9	COPPERAS CREEK	CONSTRUCTION ENGINEERING	\$700,000	FULTON		2	2020-2024
	ILLINOIS MAJOR BRIDGE PROGRAM PROJECT.						
US 24 ILL 29	POPLAR ST TO MARGARET DR Miles = 0.50	RESURFACING WATER MAIN LIGHTING SIDEWALKS STORM SEWER (NEW)	\$2,100,000	TAZEWELL		3	2019
	mation ughness(IRI) Rutting AADT Truck Pct NHS CCEPTABLE 0.20 21,900 4.6 Y						
US 24 ILL 8 ILL 29 ILL 116	AT FARM CREEK W OF CAMP ST IN EAST PEORIA	BRIDGE JOINT REPAIR	\$690,000	TAZEWELL		2	2019
	PRESERVATION PROJECT						

				MYP Years
Route/Street	Location	Improvements	Est. Cost C	County Past Current
US 24 ILL 9	LITTLE LAMARSH CREEK 1 MI W OF MAPLETON & KJRY RR 1 MI E OF MAPLETON	BRIDGE REPLACEMENT	\$7,035,000 PEORIA	2 2020-2024
				umber NHS Rating
			6,500 6 0720 6,800 6 0720	
US 34	OVER CHINN ST S OF GULFPORT	BRIDGE JOINT REPAIR	\$330,000 HENDERS	SON 1 2019
	PRESERVATION PROJECT			
US 34	MISSISSIPPI RIVER AT GULFPORT / BURLINGTON	BRIDGE CLEANING	\$25,000 HENDER\$	SON 2 2019
	IOWA LEAD AGENCY; ILLINOIS' SHARE OF THE COST. PRESERVATION PROJECT			
US 34	MISSISSIPPI RIVER AT GULFPORT / BURLINGTON	BRIDGE CLEANING	\$125,000 HENDER\$	SON 2 2020-2024
	IOWA LEAD AGENCY; ILLINOIS' SHARE OF THE COST. PRESERVATION PROJECT			
US 34	MISSISSIPPI RIVER AT GULFPORT / BURLINGTON	BRIDGE DECK OVERLAY	\$3,250,000 HENDER\$	SON 2 2020-2024
	IOWA LEAD AGENCY; ILLINOIS' SHARE OF THE COST. PRESERVATION PROJECT			
US 34 ILL 110	CEDAR CREEK TRIB 0.3 MI E OF 11TH ST IN MONMOUTH	CULVERT REPLACEMENT	\$1,420,000 WARREN	2 2020-2024
ILL 164			Structure Information ADT Truck Pct Str No 9,550 16 0942	umber NHS Rating 000 Y OTH

				ļ	MYP Years
Route/Street	Location	Improvements	Est. Cost County		Past Current
US 34 ILL 110	OVER 120TH ST (TR 162)	BRIDGE REPLACEMENT	\$3,300,000 WARREN		2 2020-2024
			Structure InformationAADTTruck PctStr Number4,825190940025	NHS Y	Rating 3
			4,825 19 0940026	Y	2
US 34	OVER US 67 SW OF MONMOUTH	BRIDGE REHABILITATION	\$500,000 WARREN		2 2019
			Structure InformationADTTruck PctStr Number2,950250940041	NHS Y	Rating 5
US 34 US 67 ILL 164	JCT US 34 (W) TO 11TH ST IN MONMOUTH Miles = 3.89	RESURFACING PATCHING	\$5,700,000 WARREN		4 2019
Roadway InformationMilesRoughness2.89ACCEPTAE1.00ACCEPTAE	BLE 0.20 7,790 21.9 Y				
US 34 ILL 110 ILL 164	AT MAIN ST IN MONMOUTH	INTERSECTION IMPROVEMENT	\$1,500,000 WARREN		3 2020-2024
US 34 ILL 110	CEDAR CREEK 0.9 MI W OF KNOX CO LINE	CULVERT REPLACEMENT	\$1,570,000 WARREN		2 2020-2024
			Structure Information ADT Truck Pct Str Number 10,000 13 0942004	NHS Y	Rating OTH

									Γ	MY	P Years
Rou	te/Street		Loca	ation		Improvements	Est. Cost	County	I	Past	Current
US 34 ILL 110		W OF US 150 Miles = 3.94) TO E OF I	-74 IN GALE	ESBURG	RESURFACING SHOULDER RECONSTRUCTION UNDERDRAINS RAMP REPAIR	\$8,000,000	KNOX		4	2020-2024
	y Information										
<u>Miles</u> 2.88	Roughness(IF ACCEPTABLI		AADT 11,847	Truck Pct 21.4	<u>NHS</u> Y						
0.80	ACCEPTABL		5,328	16.4	N N						
0.26	ACCEPTABLI		6,050	14.5	Y						
US 67		POPE CREE	K 3 MI S OF	VIOLA		BRIDGE REPLACEMENT	\$1,600,000	MERCER		11	2020-2024
							Structure Information	Pct Str Number	NHS Y	Rat	ting 1
US 67		NCL TO SCL Miles = 0.97	OF INDUS	TRY		RESURFACING	\$2,000,000	MCDONOUGH		1	2020-2024
Roadwa <u>Miles</u> 0.97	y Information Roughness(IF NOT ACCEPTA		AADT 2,700	Truck Pct 20.5	NHS Y						
US 67		POPE CREE	K 3 MI S OF	VIOLA		LAND ACQUISITION	\$100,000	MERCER		9	2020-2024
US 67		POPE CREE	K 3 MI S OF	VIOLA		UTILITY ADJUSTMENT	\$70,000	MERCER		9	2020-2024

												MY	P Years
Route	e/Street		Loca	tion		Improvements		Est. C	ost	County		Past	Current
US 67		HENDERSON	CREEK 6.	7 MI S OF V	IOLA	BRIDGE REPLACEMENT		\$3,450	,000	MERCER		12	2020-2024
							_	ructure In AADT 2,400	formatio Truck 20	Pct Str Number	NHS Y		ting 4
US 67 ILL 135		ILL 135 / ALE> Miles = 4.59	KIS RD TO	270TH AVE	/ CH 3	RESURFACING NEW SHOULDERS		\$10,425	5,000	WARREN MERCER		7	2020-2024
Roadway <u>Miles</u> 4.59	Information Roughness(II ACCEPTABL		AADT 2,340	Truck Pct 20.7	NHS Y								
US 67 ILL 135		ILL 135 / ALEX	KIS RD TO	US 34 AT M	ONMOUTH	LAND ACQUISITION		\$1,295	5,000	WARREN MERCER		9	2020-2024
US 67		270TH AVE / (Miles = 6.18	CH 3 TO N	OF 210TH A	WE	WIDENING & RESURFACING NEW SHOULDERS CULVERT REPLACEMENT		\$16,510	9,000	WARREN MERCER		4	2020-2024
Roadway <u>Miles</u> 6.18	Information Roughness(II ACCEPTABL		AADT 3,252	Truck Pct 17.5	<u>NHS</u> Y								
US 67		N OF 210TH A Miles = 0.70	VE TO N C	DF US 34 IN	MONMOUTH	WIDENING & RESURFACING		\$3,500	0,000	WARREN MERCER		3	2020-2024
Roadway <u>Miles</u> 0.70	Information Roughness(II ACCEPTABL		AADT 4,771	Truck Pct 17.8	NHS Y								
US 67 ILL 135		ILL 135 / ALEX	KIS RD TO	US 34 AT M	ONMOUTH	LAND ACQUISITION		\$100	0,000	WARREN MERCER		3	2019

				MYP Years
Route/Street	Location	Improvements	Est. Cost County	Past Current
US 150	STREAM 0.2 MI E OF TR 150 (CR 1825 E) E OF CONGERVILLE	CULVERT REPLACEMENT	\$500,000 WOODFORD	1 2020-2024
US 150	BIG HOLLOW CREEK	CULVERT REHABILITATION	\$2,200,000 PEORIA	2 2020-2024
				<u>IHS Rating</u> Y OTH
US 150 (WESTBOUND)	MCCLUGAGE BRIDGE	BRIDGE REHABILITATION	\$4,000,000 TAZEWELL PEORIA	1 2020-2024
			19,100 2 0900115	IHS Rating Y 5 Y 5
US 150	0.9 MI E OF MACKINAW RIVER	CULVERT REPLACEMENT	\$750,000 WOODFORD	2 2020-2024
US 150 MAIN ST GRAND AVE	MAIN ST: ACADEMY ST TO E OF SQUARE & ALLENS ST TO GRAND AVE; GRAND AVE: MAIN ST TO LOGISTICS PKWY Miles = 2.51	RESURFACING	\$4,460,000 KNOX	12 2020-2024
Roadway InformationMilesRoughnes1.97NOT ACCEP0.31NOT ACCEP0.23NOT ACCEP	s(IRI) Rutting AADT Truck Pct NHS TABLE 0.47 5,278 7.1 N TABLE 0.15 7,065 4.8 Y			

					Γ	MYP	Years
Route/Street	Location	Improvements	Est. Cost	County	Р	ast	Current
US 150 WAR MEMORIAL DR (EASTBOUND)	ILLINOIS RIVER	BRIDGE REPLACEMENT RAMP MODIFICATIONS CULVERT REPLACEMENT	\$194,000,000	PEORIA TAZEWELL		6	2019
	ILLINOIS MAJOR BRIDGE PROGRAM PROJECT.						
US 150 WAR MEMORIAL DR (EASTBOUND)	ILLINOIS RIVER	UTILITY ADJUSTMENT	\$100,000	PEORIA TAZEWELL	1	6	2019
	ILLINOIS MAJOR BRIDGE PROGRAM PROJECT.						
US 150 WAR MEMORIAL DR (EASTBOUND)	ILLINOIS RIVER	RR FLAGGER	\$500,000	PEORIA TAZEWELL		6	2019
(EASTBOOND)	ILLINOIS MAJOR BRIDGE PROGRAM PROJECT.						
US 150 WAR MEMORIAL DR	ILLINOIS RIVER	CONSTRUCTION ENGINEERING	\$10,000,000	PEORIA TAZEWELL	:	22	020-2024
(EASTBOUND)	ILLINOIS MAJOR BRIDGE PROGRAM PROJECT.						
ILL 6	OVER CHARTER OAK RD IN PEORIA	BRIDGE REHABILITATION	\$2,000,000	PEORIA	:	22	020-2024
			AADT Truck 16,800 6 16,800 6		NHS Y Y	Ratir 3 5	<u>IQ</u>
ILL 6	AT ALLEN RD INTCHG & AT ILL 40 INTCHG (RAMPS)	RAMP REPAIR SHOULDER REPAIR	\$1,000,000	PEORIA	:	32	020-2024

				MYP Years
Route/Street	Location	Improvements	Est. Cost County	Past Current
ILL 6	ILL 40 (KNOXVILLE AVE) TO 0.7 MI N OF HOERR'S POND Miles = 2.85	RESURFACING PATCHING SHOULDER REPAIR	\$6,800,000 PEORIA	6 2020-2024
Roadway Information Miles Roughness(II 2.85 NOT ACCEPTA	RI) Rutting AADT Truck Pct NHS BLE 0.09 21,214 10.0 Y			
ILL 8 ILL 116	CEDAR ST BRIDGE TO TP&W RR BRIDGE Miles = 0.63	RESURFACING	\$2,500,000 TAZEWELL	2 2020-2024
Roadway Information Miles Roughness(II 0.63 NOT ACCEPTA	RI) Rutting AADT Truck Pct NHS BLE 0.14 10,095 6.0 Y			
ILL 8 ILL 116	CEDAR ST BRIDGE TO TP&W RR BRIDGE	BRIDGE REHABILITATION	\$1,500,000 TAZEWELL	1 2020-2024
			11,800409000318,65060900032	I <u>HS Rating</u> Y 4 Y 4 Y 4 Y 4
ILL 8	HICKORY CREEK 0.7 MI E OF ILL 97	BRIDGE REPLACEMENT	\$935,000 KNOX	11 2020-2024
				I <u>HS Rating</u> N 4
ILL 8	HICKORY CREEK 0.7 MI E OF ILL 97	LAND ACQUISITION	\$95,000 KNOX	11 2020-2024
ILL 8	HICKORY CREEK 0.7 MI E OF ILL 97	UTILITY ADJUSTMENT	\$95,000 KNOX	11 2020-2024

				MYP Years
Route/Street	Location	Improvements	Est. Cost County	Past Current
ILL 8	KICKAPOO CREEK 0.5 MI E OF OAK HILL	BRIDGE REPLACEMENT	\$2,000,000 PEORIA	9 2020-2024
			Structure InformationADTTruck PctStr NumberNH1,750100720043N	
ILL 8	KICKAPOO CREEK 0.5 MI E OF OAK HILL	LAND ACQUISITION	\$150,000 PEORIA	9 2020-2024
ILL 8	KICKAPOO CREEK 0.5 MI E OF OAK HILL	UTILITY ADJUSTMENT	\$145,000 PEORIA	9 2020-2024
ILL 8	OVER BN RR AT EDWARDS	BRIDGE REPLACEMENT	\$9,000,000 PEORIA	11 2020-2024
			Structure InformationADTTruck PctStr NumberNH2,40060720049N	
ILL 8 ILL 116 CEDAR ST EXT	OVER TAZEWELL & PEORIA RR (TZPR) & ILL 29 IN EAST PEORIA	BRIDGE REPLACEMENT INTERCHANGE RECONSTRUCTN	\$37,000,000 TAZEWELL	4 2020-2024
OLDAITOT LAT	ILLINOIS MAJOR BRIDGE PROGRAM PROJECT.			
			Structure Information AADT Truck Pct Str Number NH 11,500 5 0900034 Y 11,500 5 0900035 Y	2
ILL 8 ILL 116	OVER TAZEWELL & PEORIA RR (TZPR) & ILL 29 IN EAST PEORIA	LAND ACQUISITION	\$200,000 TAZEWELL	4 2019
CEDAR ST EXT	ILLINOIS MAJOR BRIDGE PROGRAM PROJECT.			

					MYP Years
Route/Street	Location	Improvements	Est. Cost	County	Past Current
ILL 8 ILL 116 CEDAR ST EXT	OVER TAZEWELL & PEORIA RR (TZPR) & ILL 29 IN EAST PEORIA	LAND ACQUISITION	\$300,000	TAZEWELL	1 2020-2024
	ILLINOIS MAJOR BRIDGE PROGRAM PROJECT.				
ILL 8 ILL 116 CEDAR ST EXT	OVER TAZEWELL & PEORIA RR (TZPR) & ILL 29 IN EAST PEORIA	UTILITY ADJUSTMENT	\$500,000	TAZEWELL	4 2020-2024
	ILLINOIS MAJOR BRIDGE PROGRAM PROJECT.				
ILL 8 ILL 116	OVER TAZEWELL & PEORIA RR (TZPR) & ILL 29 IN EAST PEORIA	RR FLAGGER	\$200,000	TAZEWELL	4 2020-2024
CEDAR ST EXT	ILLINOIS MAJOR BRIDGE PROGRAM PROJECT.				
ILL 8 ILL 116 CEDAR ST EXT	OVER TAZEWELL & PEORIA RR (TZPR) & ILL 29 IN EAST PEORIA	HAZ MATERIAL MITIGATION	\$200,000	TAZEWELL	4 2020-2024
CEDAR ST EXT	ILLINOIS MAJOR BRIDGE PROGRAM PROJECT.				
ILL 8 ILL 116 CEDAR ST EXT	OVER TAZEWELL & PEORIA RR (TZPR) & ILL 29 IN EAST PEORIA	CONSTRUCTION ENGINEERING	\$1,800,000	TAZEWELL	4 2020-2024
CEDAR ST EXT	ILLINOIS MAJOR BRIDGE PROGRAM PROJECT.				
ILL 17	W OF BRYANT RD TO ALEDO Miles = 8.58	RESURFACING	\$2,000,000	MERCER	1 2020-2024
	PRESERVATION PROJECT				
Roadway InformationMilesRoughnes8.58GOO	ss(IRI) Rutting AADT Truck Pct NHS				

						MYP Years
Route/Street	Location	Improvements	Est. Cost	County		Past Curren
ILL 17 ILL 91	SPOON RIVER 0.6 MI W OF WYOMING	BRIDGE REPLACEMENT	\$4,500,000	STARK		12 2020-202
			Structure Information ADT Truck Per 1,950 11		NHS N	Rating 3
ILL 17 ILL 91	SPOON RIVER 0.6 MI W OF WYOMING	UTILITY ADJUSTMENT	\$100,000	STARK		4 2020-202
ILL 29 ILL 29 B	EUREKA ST TO ABINGTON ST IN PEORIA Miles = 1.35	RESURFACING ADA IMPROVEMENTS PATCHING	\$2,500,000	PEORIA		3 2019
Roadway InformationMilesRoughness1.07NOT ACCEPT0.28ACCEPTAE	ABLE 0.14 13,598 6.0 Y					
ILL 29	BARRVILLE CREEK 2 MI S OF SPARLAND	BRIDGE REPLACEMENT	\$618,000	MARSHALL		2 2020-202
			Structure InformationAADTTruck Per7,5508		NHS Y	Rating 3
ILL 29 (NORTHBOUND)	DICKISON RUN CREEK 0.3 MI N OF ILL 6	BRIDGE REPLACEMENT	\$2,300,000	PEORIA		9 2020-202
			Structure InformationAADTTruck Per10,1004		NHS Y	Rating 3

				MYP Years
Route/Str	eet Location	Improvements	Est. Cost Cou	Inty Past Current
ILL 29 (SOUTHBOUNI	DICKISON RUN CREEK 0.3 MI N OF ILL 6	BRIDGE REPLACEMENT	\$2,300,000 PEORIA	2 2020-2024
			Structure Information AADT Truck Pct Str Numb 10,100 4 0720016	
ILL 40	BNSF RR S OF EDELSTEIN	BRIDGE REPLACEMENT	\$2,700,000 PEORIA	13 2020-2024
			Structure Information AADT Truck Pct Str Numb	
			3,050 8 0720028	N 3
ILL 40	BNSF RR S OF EDELSTEIN	LAND ACQUISITION	\$100,000 PEORIA	3 2020-2024
ILL 40	BNSF RR S OF EDELSTEIN	RR FLAGGER	\$200,000 PEORIA	11 2020-2024
ILL 40 KNOXVILLE AV	I-74 TO N OF US 150 (WAR MEMORIAL DR) /E	P.E. (PHASE I)	\$250,000 PEORIA	1 2020-2024
ILL 40 ILL 40 A	FAYETTE ST TO MAIN ST Miles = 0.39	RESURFACING	\$750,000 PEORIA	1 2019
0.19 NOT	rmation pughness(IRI) Rutting AADT Truck Pct NHS ACCEPTABLE 0.19 5,718 1.9 Y ACCEPTABLE 0.14 4,700 3.8 Y			
ILL 40 ILL 40 A	MAIN ST TO ILLINOIS RIVER IN PEORIA	PATCHING	\$250,000 PEORIA	1 2019

					MY	P Years
Route/Stree	et Location	Improvements	Est. Cost	County	Past	Current
ILL 40	BOB MICHEL BRIDGE AT ILLINOIS RIVER	SCOUR MITIGATION NAVIGATION LGHTNG REPAIRS RIP RAP	\$500,000	TAZEWELL PEORIA	1	2020-2024
	PRESERVATION PROJECT					
ILL 41	DITCH 0.4 MI S OF CH 17 E OF PRAIRIE CITY	CULVERT REPLACEMENT	\$1,800,000	FULTON	3	2020-2024
ILL 78 ILL 97	ILL 78 N OF DICKSON MOUNDS RD	SLOPE STABILIZATION	\$1,000,000	FULTON	1	2020-2024
ILL 78 ILL 116	ILL 78 (S) TO ILL 78 (N) IN FARMINGTON Miles = 1.01	RESURFACING ADA IMPROVEMENTS	\$1,000,000	FULTON	2	2019
	nation ghness(IRI) Rutting AADT Truck Pct NHS CCEPTABLE 0.22 7,830 6.1 Y					
ILL 78	KICKAPOO CREEK 1 MI S OF ILL 8	BRIDGE REPLACEMENT	\$2,700,000	KNOX	11	2020-2024
			Structure InformaticAADTTruck F1,6003		<u>NHS Rat</u> N 4	-
ILL 78	KICKAPOO CREEK 1 MI S OF ILL 8	UTILITY ADJUSTMENT	\$115,000	KNOX	10	2020-2024
ILL 78 ILL 97	US 24 TO US 136 Miles = 6.92	RESURFACING	\$5,250,000	FULTON	2	2020-2024
Roadway InformMilesRou6.75ACC	nation ghness(IRI) Rutting AADT Truck Pct NHS CEPTABLE 0.16 3,184 10.3 N					

						MYP	Years
Route/Street	Location	Improvements	Est. Cost	County		Past	Current
ILL 89	CLEAR CREEK TRIB 2.8 MI N OF ILL 18	BRIDGE REPLACEMENT	\$1,130,000	PUTNAM		92	020-2024
			Structure Informatio	Pct Str Number	NHS	Ratir	<u>la</u>
			1,900 19	0780024	N	4	
ILL 89	CLEAR CREEK TRIB 2.8 MI N OF ILL 18	LAND ACQUISITION	\$20,000	PUTNAM		10 2	020-2024
ILL 89	CLEAR CREEK 1.4 MI N OF ILL 18	BRIDGE REPLACEMENT	\$1,100,000	PUTNAM		12 2	020-2024
			Structure Information		NHS	Ratir	g
			1,500 3	0780025	N	4	
ILL 89	CLEAR CREEK 1.4 MI N OF ILL 18	UTILITY ADJUSTMENT	\$100,000	PUTNAM		92	020-2024
ILL 91	STARK CO LINE TO ILL 90 IN PRINCEVILLE Miles = 3.10	BIT SURFACE TREATMENT-A1 EXPERIMENTAL PRESERVATION	\$150,000	PEORIA		1	2019
	PRESERVATION PROJECT						
ILL 96	0.2 MI E OF HANCOCK CO LINE	CULVERT REPLACEMENT	\$1,000,000	HENDERSON		1 2	020-2024
ILL 98	CREEK 0.1 MI E OF COLE HOLLOW RD	CULVERT REPLACEMENT	\$800,000	TAZEWELL		4	2019
ILL 98	CREEK 0.1 MI E OF COLE HOLLOW RD	UTILITY ADJUSTMENT	\$100,000	TAZEWELL		4	2019

					MYP Years
Route/Street	Location	Improvements	Est. Cost	County	Past Current
ILL 116 HARMON HWY	OVER BNSF RR, UP RR & KICKAPOO CREEK 0.1 MI E OF AIRPORT RD	BRIDGE REPLACEMENT	\$14,300,000	PEORIA	5 2020-2024
	ILLINOIS MAJOR BRIDGE PROGRAM PROJECT.				
			Structure Information AADT Truck Pc		S Rating
			9,900 3	0720037 Y	2
ILL 116 HARMON HWY	OVER BNSF RR, UP RR & KICKAPOO CREEK 0.1 MI E OF AIRPORT RD	UTILITY ADJUSTMENT	\$500,000	PEORIA	2 2020-2024
	ILLINOIS MAJOR BRIDGE PROGRAM PROJECT.				
ILL 116 HARMON HWY	OVER BNSF RR, UP RR & KICKAPOO CREEK 0.1 MI E OF AIRPORT RD	RR FLAGGER	\$200,000	PEORIA	5 2020-2024
	ILLINOIS MAJOR BRIDGE PROGRAM PROJECT.				
ILL 116 HARMON HWY	OVER BNSF RR, UP RR & KICKAPOO CREEK 0.1 MI E OF AIRPORT RD	CONSTRUCTION ENGINEERING	\$900,000	PEORIA	5 2020-2024
	ILLINOIS MAJOR BRIDGE PROGRAM PROJECT.				
ILL 116 ILL 117	W BRANCH PANTHER CREEK IN ROANOKE	BRIDGE REPLACEMENT	\$695,000	WOODFORD	11 2020-2024
			Structure InformationAADTTruck Pc2,70017		S Rating 4
ILL 116 ILL 117	W BRANCH PANTHER CREEK IN ROANOKE	LAND ACQUISITION	\$10,000	WOODFORD	11 2020-2024
ILL 116 ILL 117	W BRANCH PANTHER CREEK IN ROANOKE	UTILITY ADJUSTMENT	\$20,000	WOODFORD	11 2020-2024

					M	P Years
Route/Street	Location	Improvements	Est. Cost	County	Pas	t Current
ILL 117	ILL 116 TO MILL ST IN EUREKA	COLD IN-PLACE RECYCLING EXPERIMENTAL PRESERVATION	\$1,500,000	WOODFORD	1	2019
	PRESERVATION PROJECT					
ILL 117	CR 700 N S OF EUREKA TO N OF RAYMOND ST IN GOODFIELD Miles = 4.10	NEW SHOULDERS MILLED RUMBLE STRIP RESURFACING	\$5,000,000	WOODFORD	4	2020-2024
Roadway InformationMilesRoughnes4.10GOOI	ss(IRI) Rutting AADT Truck Pct NHS					
ILL 164	HENDERSON CREEK 3 MI N OF GLADSTONE	BRIDGE JOINT REPAIR BRIDGE REPAIR	\$400,000	HENDERSON	1	2019
	PRESERVATION PROJECT					
ILL 167	CREEK 0.1 MI SE OF US 34	CULVERT REPLACEMENT	\$800,000	KNOX	3	2020-2024
ILL 167	CREEK 1.3 MI W OF TR 146	CULVERT REPLACEMENT	\$800,000	KNOX	3	2020-2024
ILL 167	0.1 MI W OF WEST ST IN VICTORIA TO ILL 180 Miles = 3.30	RESURFACING	\$2,000,000	KNOX	11	2020-2024
Roadway Information Miles Roughnes 3.30 NOT ACCEF	ss(IRI) Rutting AADT Truck Pct NHS					
ILL 167	0.8 MI W OF ILL 180	CULVERT REPLACEMENT	\$750,000	KNOX	3	2019

					Γ	MYF	P Years
Route/Street	Location	Improvements	Est. Cost	County	F	Past	Current
ILL 180	ILL 167 TO US 150 Miles = 10.40	RESURFACING PATCHING	\$4,500,000	KNOX		2 2	2020-2024
Roadway InformationMilesRoughnes10.40NOT ACCE	ss(IRI) Rutting AADT Truck Pct NHS						
ILL 336 NW MACOMB BYP	S OF 1350TH RD TO S OF N 1500TH RD	LANDSCAPING	\$250,000	MCDONOUGH		2 2	2020-2024
ILL 336 NW MACOMB BYP	N 1350TH RD TO EMORY RD	RIP RAP SLOPE STABILIZATION	\$750,000	MCDONOUGH		2 2	2020-2024
ADAMS ST	OVER BN RR & CNW RR AT WCL OF PEORIA	BRIDGE REPLACEMENT BRIDGE REHABILITATION	\$21,000,000	PEORIA		2 2	2020-2024
	ILLINOIS MAJOR BRIDGE PROGRAM PROJECT.						
			Structure Informatio		NU 10	D -4	
			AADT Truck I 9,700 8	Pct Str Number 0720012	<u>NHS</u> Y	Rati 4	_
			9,700 8	0720133	Ŷ	5	
ADAMS ST	OVER BN RR & CNW RR AT WCL OF PEORIA	P.E. (PHASE II)	\$1,500,000	PEORIA		2 2	2020-2024
	ILLINOIS MAJOR BRIDGE PROGRAM PROJECT.						
ADAMS ST	OVER BN RR & CNW RR AT WCL OF PEORIA	RR FLAGGER	\$1,000,000	PEORIA		2 2	2020-2024
	ILLINOIS MAJOR BRIDGE PROGRAM PROJECT.						
ADAMS ST	OVER BN RR & CNW RR AT WCL OF PEORIA	LAND ACQUISITION	\$500,000	PEORIA		2 2	2020-2024
	ILLINOIS MAJOR BRIDGE PROGRAM PROJECT.						

					MY	P Years
Route/Street	Location	Improvements	Est. Cost	County	Past	Curren
ADAMS ST	OVER BN RR & CNW RR AT WCL OF PEORIA	UTILITY ADJUSTMENT	\$500,000 PEORI	4	2	2020-2024
	ILLINOIS MAJOR BRIDGE PROGRAM PROJECT.					
ADAMS ST	OVER BN RR & CNW RR AT WCL OF PEORIA	CONSTRUCTION ENGINEERING	\$1,500,000 PEORI	٩	2	2020-2024
	ILLINOIS MAJOR BRIDGE PROGRAM PROJECT.					
FARMINGTON RD	AT KICKAPOO CREEK RD W OF PEORIA Miles = 0.22	BRIDGE REPLACEMENT BRIDGE APPROACH ROADWAY HORIZONTAL REALIGNMENT INTERSECTION RECONSTN	\$9,200,000 PEORI	4	14	2019
			Structure Information			
				<u>Number NHS</u> 20063 N		ting 3
l 155	I-155 RAMP (NB) OVER BNSF RR AT ILL 98	BRIDGE JOINT REPAIR BRIDGE REPAIR	\$500,000 TAZEV	/ELL	2	2019
	PRESERVATION PROJECT					
MAIN ST RAMP (SOUTHBOUND)	OVER I-155 1.6 MI W OF ILL 98	BRIDGE JOINT REPAIR BRIDGE REPAIR	\$300,000 TAZEV	/ELL	1	2019
	PRESERVATION PROJECT					
RIVERFRONT DR SPUR WASHINGTON ST	OVER CAMP ST & OVER W WASHINGTON ST	BRIDGE REHABILITATION	\$1,580,000 TAZEV	/ELL	2	2019
			Structure Information			
				<u>Number</u> NHS		ting
			,	00044 Y 00046 Y		5 3

					M	YP Years
Route/Street	Location	Improvements	Est. Cost	County	Pas	t Current
VARIOUS	CHANGE ORDER RESERVE	CHANGE ORDERS	\$800,000	DISTRICT-WIDE	1	2019
VARIOUS	BRIDGE DECK SEALING	BRIDGE DECK SEALING	\$350,000	DISTRICT-WIDE	1	2019
	PRESERVATION PROJECT					
VARIOUS	BRIDGE DECK SEALING	BRIDGE DECK SEALING	\$1,750,000	DISTRICT-WIDE	1	2020-2024
	PRESERVATION PROJECT					
VARIOUS	STRUCTURE PRESERVATION	MISCELLANEOUS	\$5,800,000	DISTRICT-WIDE	1	2020-2024
VARIOUS	PAVEMENT PRESERVATION	RESURFACING	\$5,700,000	DISTRICT-WIDE	1	2020-2024
VARIOUS	PRE-LAND ACQUISITION ACTIVITY	PRE-ACQUISITION ACTIVITY	\$50,000	DISTRICT-WIDE	2	2019
VARIOUS	POST-LAND AQUISITION ACTIVITY	POST-ACQUISITION ACTIVITY	\$50,000	DISTRICT-WIDE	2	2019
VARIOUS	MISCELLANEOUS LAND ACQUISITION	LAND ACQUISITION	\$186,000	DISTRICT-WIDE	1	2019
VARIOUS	ADA IMPROVEMENTS	ADA IMPROVEMENTS	\$1,050,000	DISTRICT-WIDE	3	2019

					MY	P Years
Route/Street	Location	Improvements	Est. Cost	County	Past	t Current
VARIOUS	ADA IMPROVEMENTS	ADA IMPROVEMENTS	\$5,250,000	DISTRICT-WIDE	3	2020-2024
VARIOUS	ON-CALL CONSTRUCTION ENGINEERING	CONSTRUCTION ENGINEERING	\$500,000	DISTRICT-WIDE	4	2019
VARIOUS	ON-CALL CONSTRUCTION ENGINEERING	CONSTRUCTION ENGINEERING	\$500,000	DISTRICT-WIDE	2	2020-2024
VARIOUS	ON-CALL ENGINEERING	P.E. (PHASE I) P.E. (PHASE II)	\$500,000	DISTRICT-WIDE	7	2019
VARIOUS	LOCAL ROADS CONSULTANT	P.E. PROJECT MANAGERS	\$500,000	DISTRICT-WIDE	3	2019
VARIOUS	CONSULTANT MANAGERS MATERIALS	P.E. PROJECT MANAGERS	\$500,000	DISTRICT-WIDE	2	2019
VARIOUS	CONSULTANT MANAGERS MATERIALS- GEOTECH	P.E. PROJECT MANAGERS	\$750,000	DISTRICT-WIDE	6	2019
VARIOUS	DISTRICT MISCELLANEOUS	MISCELLANEOUS PROJECTS	\$500,000	DISTRICT-WIDE	1	2019
VARIOUS	UTILITY ADJUSTMENTS	UTILITY ADJUSTMENT	\$75,000	DISTRICT-WIDE	1	2019
VARIOUS	HIGHWAY SAFETY IMPROVEMENT PROGRAM PROJECTS	SAFETY IMPROVEMENTS	\$3,404,000	DISTRICT-WIDE	6	2019
	PRUJEUIS					

					M	YP Years
Route/Street	Location	Improvements	Est. Cost	County	Pas	st Current
VARIOUS	HIGHWAY SAFETY IMPROVEMENT PROGRAM PROJECTS	SAFETY IMPROVEMENTS	\$14,885,000	DISTRICT-WIDE	5	2020-2024
WASHINGTON ST	AT FARM CREEK 0.1 MI S OF RIVER RD	BRIDGE REHABILITATION	\$550,000	TAZEWELL	2	2019
			Structure Information		<u>NHS R</u> Y	<u>ating</u> 4

DISTRICT 4

FY 2019-2022

PROPOSED LOCAL PROJECTS

					MYP Years		
Route/Street	Location	Improvements	Est. Cost	County	Pas	t Current	
CAMP ST	AT RIVER RD Miles = 0.02	ADDITIONAL LANES	\$3,476,000	TAZEWELL	3	2020-2024	
CANDY LN	E JACKSON ST TO GRANT ST Miles = 0.77	RECONSTRUCTION	\$2,125,000	MCDONOUGH	6	2020-2024	
CANDY LN	GRANT ST TO SCL OF MACOMB Miles = 0.52	RECONSTRUCTION	\$2,125,000	MCDONOUGH	2	2020-2024	
CH 1 S CASTLETON RD	CASTLETON RD TO ILL 17 Miles = 2.86	RECONSTRUCTION	\$280,000	STARK	6	2020-2024	
CH 2 BRADFORD RD	BUREAU CO LINE TO ILL 29 Miles = 4.34	RESURFACING	\$800,000	PUTNAM	1	2020-2024	
CH 4	AT WALNUT CREEK 0.5 MI W OF ALTONA	BRIDGE REPLACEMENT	\$300,000	KNOX	12	2019	
CH 4 DUNCAN RD	700 E TO 0.2 MI E OF 900 E Miles = 2.00	RECONSTRUCTION	\$470,000	STARK	1	2019	
CH 4 155TH ST	AT HENDERSON CREEK 4.5 MI SE OF ALEXIS	BRIDGE REPLACEMENT	\$300,000	WARREN	1	2020-2024	
CH 4 KNOXVILLE RD	AT CAMP CREEK	P.E. (PHASE I) P.E. (PHASE II)	\$80,000	MERCER	1	2019	
CH 4 KNOXVILLE RD	AT CAMP CREEK	BRIDGE REPLACEMENT	\$1,000,000	MERCER	1	2020-2024	

					MYP Years		
Route/Street	Location	Improvements	Est. Cost	County	Pas	t Current	
CH 4 KNOXVILLE RD	AT CAMP CREEK	CONSTRUCTION ENGINEERING	\$80,000	MERCER	1	2020-2024	
CH 6 WESTERN AVE	0.5 MI E OF 1000 E TO 2.5 MI W OF ILL 29	P.E. (PHASE I) P.E. (PHASE II)	\$410,000	MARSHALL	4	2020-2024	
CH 6 WESTERN AVE	0.5 MI E OF 1000 E TO 2.5 MI W OF ILL 29	LAND ACQUISITION	\$216,000	MARSHALL	4	2020-2024	
CH 7 YANKEE LN	ILL 17 TO PEORIA CO LINE Miles = 4.02	RESURFACING	\$967,000	MARSHALL	10	2019	
CH 7 225TH AVE	AT CEDAR CREEK 3.4 MILES NE OF MONMOUTH	BRIDGE REPLACEMENT	\$500,000	WARREN	1	2020-2024	
CH 8	AT BRUSH CREEK 5 MI E OF ABINGDON	BRIDGE REPLACEMENT	\$300,000	KNOX	7	2020-2024	
CH 9 JOY RD	AT EDWARDS RIVER 1.4 MI N OF JOY	P.E. (PHASE I)	\$64,000	MERCER	3	2020-2024	
CH 9 JOY RD	AT EDWARDS RIVER 1.4 MI N OF JOY	BRIDGE REHABILITATION	\$500,000	MERCER	4	2020-2024	
CH 9 JOY RD	AT EDWARDS RIVER 1.4 MI N OF JOY	CONSTRUCTION ENGINEERING	\$56,000	MERCER	4	2020-2024	
CH 9 JOY RD	AT UNNAMED CREEK 1.2 MI S OF ROCK ISLAND CO LINE	P.E. (PHASE I)	\$32,000	MERCER	2	2020-2024	

					MY	P Years
Route/Street	Location	Improvements	Est. Cost	County	Past	t Current
CH 9 JOY RD	AT UNNAMED CREEK 1.2 MI S OF ROCK ISLAND CO LINE	CULVERT REPLACEMENT	\$330,000	MERCER	1	2020-2024
CH 9 JOY RD	AT UNNAMED CREEK 1.2 MI S OF ROCK ISLAND CO LINE	CONSTRUCTION ENGINEERING	\$32,000	MERCER	1	2020-2024
CH 9 ELMIRA RD	AT SUGAR CREEK 2 MI W OF VERMONT	P.E. (PHASE I) P.E. (PHASE II)	\$80,000	MCDONOUGH	1	2020-2024
CH 9 ELMIRA RD	AT SUGAR CREEK 2 MI W OF VERMONT	BRIDGE REPLACEMENT	\$1,000,000	MCDONOUGH	1	2020-2024
CH 9 ELMIRA RD	AT SUGAR CREEK 2 MI W OF VERMONT	CONSTRUCTION ENGINEERING	\$80,000	MCDONOUGH	1	2020-2024
CH 9 110TH ST	160TH AVE TO 130TH AVE	DRAINAGE CULVERT REPLACEMENT	\$516,000	MERCER	4	2019
CH 9 110TH ST	160TH AVE TO 130TH AVE	CONSTRUCTION ENGINEERING	\$40,000	MERCER	4	2019
CH 9 110TH ST	ROCK ISLAND CO LINE TO 160TH AVE	DRAINAGE CULVERT REPLACEMENT	\$500,000	MERCER	4	2020-2024
CH 9 110TH ST	ROCK ISLAND CO LINE TO 160TH AVE	CONSTRUCTION ENGINEERING	\$44,000	MERCER	4	2020-2024
CH 13 CH 15 N VALLEY RD	ILL 91 TO ILL 40 Miles = 6.51	RESURFACING	\$1,725,000	STARK MARSHALL	12	2020-2024

					MY	P Years
Route/Street	Location	Improvements	Est. Cost	County	Past	Current
CH 16 BOTTOM RD	AT ILLINOIS RIVER TRIB 3 MI NE OF GRANVILLE	BRIDGE REPLACEMENT	\$1,966,000	PUTNAM	3	2019
	ILLINOIS MAJOR BRIDGE PROGRAM LOCAL PROJECT; CON	ITINGENT UPON LOCAL AGENCY PROVIDING M	IATCHING FUNDS.			
CH 16 BOTTOM RD	AT ILLINOIS RIVER TRIB 3 MI NE OF GRANVILLE	CONSTRUCTION ENGINEERING	\$175,000	PUTNAM	2	2019
	ILLINOIS MAJOR BRIDGE PROGRAM LOCAL PROJECT; CON	ITINGENT UPON LOCAL AGENCY PROVIDING M	ATCHING FUNDS.			
CH 16	AT SNAKE CREEK	BRIDGE REPLACEMENT	\$500,000	MERCER	2	2019
CH 16	AT SNAKE CREEK	CONSTRUCTION ENGINEERING	\$48,000	MERCER	2	2019
CH 19 BROADWAY RD	VETERANS DR TO SPRINGFIELD RD	GRADING DRAINAGE	\$3,300,000	TAZEWELL	4	2020-2024
CH 19 BROADWAY RD	VETERANS DR TO SPRINGFIELD RD Miles = 2.53	RESURFACING	\$1,709,000	TAZEWELL	1	2020-2024
CH 25	SHORT ST TO HENDERSON CO LINE	P.E. (PHASE II)	\$44,000	MERCER	1	2019
CH 25	SHORT ST TO HENDERSON CO LINE Miles = 1.76	PAVING RECONSTRUCTION	\$150,000	MERCER	1	2019
CH 25 GRANT ST	0.5 MI E OF CANDY LN TO US 67 Miles = 1.47	WIDENING & RESURFACING	\$1,000,000	MCDONOUGH	15	2020-2024

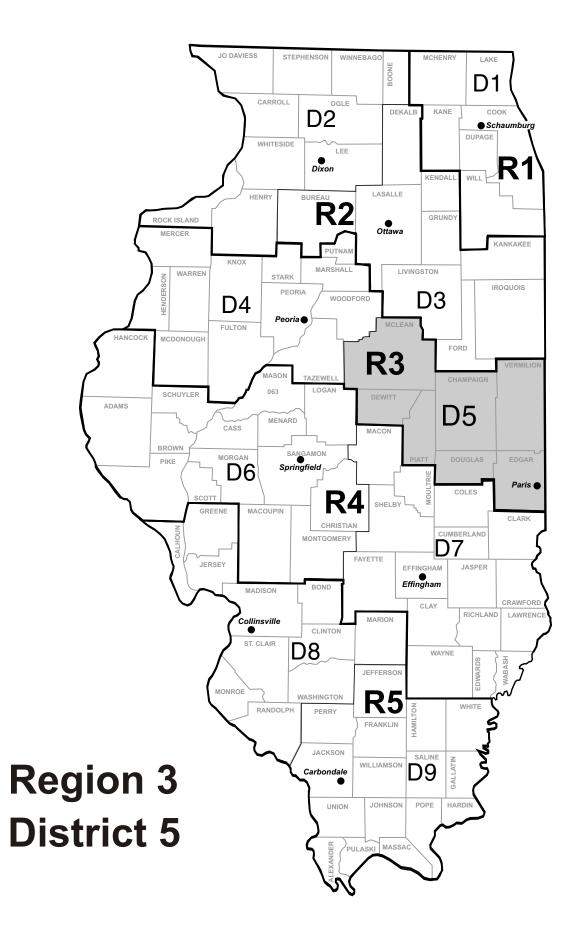
					MY	P Years
Route/Street	Location	Improvements	Est. Cost	County	Past	t Current
CH 26 BERGEN RD	AT GRINDSTONE CREEK 0.4 MI N OF N 50TH RD	P.E. (PHASE I)	\$80,000	MCDONOUGH	1	2019
CH 26 BERGEN RD	AT GRINDSTONE CREEK 0.4 MI N OF N 50TH RD	LAND ACQUISITION	\$20,000	MCDONOUGH	1	2020-2024
CH 26 BERGEN RD	AT GRINDSTONE CREEK 0.4 MI N OF N 50TH RD	BRIDGE REMOVAL/DEMOLITION BRIDGE REPLACEMENT	\$500,000	MCDONOUGH	1	2020-2024
CH 26 BERGEN RD	AT GRINDSTONE CREEK 0.4 MI N OF N 50TH RD	CONSTRUCTION ENGINEERING	\$60,000	MCDONOUGH	1	2020-2024
CH 26 BERGEN RD	AT GRINDSTONE CREEK 4.5 MI SE OF COLMAR	BRIDGE REPLACEMENT	\$200,000	MCDONOUGH	6	2020-2024
CH 26 N 50TH RD	AT HOGWALLOW BRANCH	BRIDGE REHABILITATION	\$400,000	MCDONOUGH	1	2019
CH 26 N 50TH RD	AT HOGWALLOW BRANCH	CONSTRUCTION ENGINEERING	\$40,000	MCDONOUGH	1	2019
CH 29D BRIMFIELD JUBILEE	AT JUBILEE CREEK 2.7 MI E OF BRIMFIELD	BRIDGE REPLACEMENT	\$1,700,000	PEORIA	4	2020-2024
RD	ILLINOIS MAJOR BRIDGE PROGRAM LOCAL PROJECT; CONTINGENT UPON LOCAL AGENCY PROVIDING MATCHING FUNDS.					
CH 29D BRIMFIELD JUBILEE	AT JUBILEE CREEK 2.7 MI E OF BRIMFIELD	CONSTRUCTION ENGINEERING	\$72,000	PEORIA	2	2020-2024
RD	ILLINOIS MAJOR BRIDGE PROGRAM LOCAL PROJECT; CONTINGENT UPON LOCAL AGENCY PROVIDING MATCHING FUNDS.					

					M	P Years
Route/Street	Location	Improvements	Est. Cost	County	Pas	t Current
CH 51R KICKAPOO CREEK RD	AT KICKAPOO CREEK TRIB 0.1 MI N OF ADAMS ST	BRIDGE REPLACEMENT	\$2,000,000	PEORIA	2	2020-2024
CH 52D SMITHVILLE RD	AT BRANCH COPPERAS CREEK 0.6 MI W OF TRIVOLI RD	BRIDGE REPLACEMENT	\$1,750,000	PEORIA	4	2019
	ILLINOIS MAJOR BRIDGE PROGRAM LOCAL PROJECT; CON					
CH 52D SMITHVILLE RD	AT BRANCH COPPERAS CREEK 0.6 MI W OF TRIVOLI RD	CONSTRUCTION ENGINEERING	\$144,000	PEORIA	4	2019
	ILLINOIS MAJOR BRIDGE PROGRAM LOCAL PROJECT; CON	TINGENT UPON LOCAL AGENCY PROVIDING N	NATCHING FUNDS.			
CH 60R OLD GALENA RD	RENCH RD TO DICKISON DR Miles = 0.19	PAVING	\$2,300,000	PEORIA	2	2020-2024
DIRKSEN PKWY	MIDDLE RD TO AIRPORT RD Miles = 0.73	RECONSTRUCTION LIGHTING SIDEWALKS CURB AND GUTTER	\$4,000,000	PEORIA	4	2019
FURROW RD	AT LOST CREEK 0.5 MI E OF SOUTH PEKIN	BRIDGE REPLACEMENT	\$1,000,000	TAZEWELL	2	2020-2024
FURROW RD	AT LOST CREEK 0.5 MI E OF SOUTH PEKIN	CONSTRUCTION ENGINEERING	\$48,000	TAZEWELL	2	2020-2024
N 2100 RD	AT N FORK CROOKED CREEK	P.E. (PHASE I) P.E. (PHASE II)	\$80,000	MCDONOUGH	1	2019
N 2100 RD	AT N FORK CROOKED CREEK	LAND ACQUISITION	\$20,000	MCDONOUGH	1	2020-2024

					M	P Years
Route/Street	Location	Improvements	Est. Cost	County	Pas	t Current
N 2100 RD	AT N FORK CROOKED CREEK	BRIDGE REPLACEMENT	\$500,000	MCDONOUGH	1	2020-2024
N 2100 RD	AT N FORK CROOKED CREEK	CONSTRUCTION ENGINEERING	\$48,000	MCDONOUGH	1	2020-2024
N CH 2	E AIRPORT RD TO BNSF RR CROSSING Miles = 1.75	RECONSTRUCTION	\$1,500,000	FULTON	1	2019
N CH 2	E AIRPORT RD TO BNSF RR CROSSING	CONSTRUCTION ENGINEERING	\$92,000	FULTON	1	2019
N SEVILLE RD	AT SHAW CREEK	BRIDGE REPLACEMENT	\$950,000	FULTON	1	2020-2024
N SEVILLE RD	AT SHAW CREEK	CONSTRUCTION ENGINEERING	\$80,000	FULTON	1	2020-2024
N VALLEY RD 400N	AT CAMP RUN CREEK	BRIDGE REPLACEMENT	\$1,728,000	STARK	1	2020-2024
	ILLINOIS MAJOR BRIDGE PROGRAM LOCAL PROJECT; CO	NTINGENT UPON LOCAL AGENCY PROVIDING M/	ATCHING FUNDS.			
S SEMINARY ST	E BERRIEN ST TO S FOURTH ST Miles = 0.53	RECONSTRUCTION	\$2,200,000	KNOX	1	2020-2024
TOBOGGAN AVE	AT DRAINAGE DITCH 2.3 MI E OF GREEN VALLEY	BRIDGE REPLACEMENT	\$500,000	TAZEWELL	2	2020-2024

					MY	'P Years
Route/Street	Location	Improvements	Est. Cost	County	Past	t Current
TOBOGGAN AVE	AT DRAINAGE DITCH 2.3 MI E OF GREEN VALLEY	CONSTRUCTION ENGINEERING	\$24,000	TAZEWELL	2	2020-2024
TR 6 E 0 ST	AT BAPTIST CREEK 2.1 MI S OF ILL 9	P.E. (PHASE I) P.E. (PHASE II)	\$20,000	MCDONOUGH HANCOCK	1	2019
TR 6 E 0 ST	AT BAPTIST CREEK 2.1 MI S OF ILL 9	BRIDGE REPLACEMENT	\$240,000	MCDONOUGH HANCOCK	1	2020-2024
TR 6 E 0 ST	AT BAPTIST CREEK 2.1 MI S OF ILL 9	CONSTRUCTION ENGINEERING	\$20,000	MCDONOUGH HANCOCK	1	2020-2024
TR 7C STREITMATTER RD	AT BRANCH SPOON RIVER 1.6 MI SE OF DUNCAN	BRIDGE REPLACEMENT	\$800,000	PEORIA	2	2020-2024
VARIOUS	VARIOUS LOCATIONS IN MERCER CO Miles = 5.00	BIT SURFACE TREATMENT-A1 BIT SURFACE TREATMENT-A2	\$400,000	MERCER	1	2020-2024
VARIOUS	VARIOUS LOCATIONS IN WARREN CO	CAPE SEAL	\$600,000	WARREN	2	2020-2024
VARIOUS	VARIOUS LOCATIONS IN HENDERSON CO Miles = 5.00	BIT SURFACE TREATMENT-A2	\$250,000	HENDERSON	1	2019
VARIOUS	VARIOUS LOCATIONS IN MCDONOUGH CO Miles = 5.00	BIT SURFACE TREATMENT-A1 BIT SURFACE TREATMENT-A2	\$500,000	MCDONOUGH	1	2019
VARIOUS	VARIOUS LOCATIONS IN MERCER CO Miles = 20.00	BIT SURFACE TREATMENT-A1	\$390,000	MERCER	1	2019

				MYF	P Years
Location	Improvements	Est. Cost	County	Past	Current
VARIOUS LOCATIONS IN HENDERSON CO Miles = 5.00	BIT SURFACE TREATMENT-A2	\$250,000	HENDERSON	1 2	2020-2024
VARIOUS LOCATIONS IN MCDONOUGH CO	BIT SURFACE TREATMENT-A1 BIT SURFACE TREATMENT-A2	\$400,000	MCDONOUGH	1 2	2020-2024
VARIOUS LOCATIONS IN MCDONOUGH CO Miles = 5.00	BIT SURFACE TREATMENT-A1 BIT SURFACE TREATMENT-A2	\$400,000	MCDONOUGH	1 2	2020-2024
VARIOUS LOCATIONS IN MERCER CO Miles = 5.00	BIT SURFACE TREATMENT-A1 BIT SURFACE TREATMENT-A2	\$400,000	MERCER	1 2	2020-2024
VARIOUS LOCATIONS IN MCDONOUGH CO Miles = 5.00	BIT SURFACE TREATMENT-A1 BIT SURFACE TREATMENT-A2	\$400,000	MCDONOUGH	1 2	2020-2024
N MAIN ST TO US 34 Miles = 0.77	RESURFACING	\$2,600,000	WARREN	1 2	2020-2024
N MAIN ST TO US 34	CONSTRUCTION ENGINEERING	\$288,000	WARREN	1 2	2020-2024
	VARIOUS LOCATIONS IN HENDERSON CO Miles = 5.00 VARIOUS LOCATIONS IN MCDONOUGH CO VARIOUS LOCATIONS IN MCDONOUGH CO Miles = 5.00 VARIOUS LOCATIONS IN MERCER CO Miles = 5.00 VARIOUS LOCATIONS IN MERCER CO Miles = 5.00 VARIOUS LOCATIONS IN MCDONOUGH CO Miles = 5.00 N MAIN ST TO US 34 Miles = 0.77	VARIOUS LOCATIONS IN HENDERSON CO Miles = 5.00BIT SURFACE TREATMENT-A2VARIOUS LOCATIONS IN MCDONOUGH CO Miles = 5.00BIT SURFACE TREATMENT-A1 BIT SURFACE TREATMENT-A2VARIOUS LOCATIONS IN MCDONOUGH CO Miles = 5.00BIT SURFACE TREATMENT-A1 BIT SURFACE TREATMENT-A2VARIOUS LOCATIONS IN MERCER CO Miles = 5.00BIT SURFACE TREATMENT-A1 BIT SURFACE TREATMENT-A2VARIOUS LOCATIONS IN MERCER CO Miles = 5.00BIT SURFACE TREATMENT-A1 BIT SURFACE TREATMENT-A2VARIOUS LOCATIONS IN MCDONOUGH CO Miles = 5.00BIT SURFACE TREATMENT-A1 BIT SURFACE TREATMENT-A2VARIOUS LOCATIONS IN MCDONOUGH CO Miles = 0.07BIT SURFACE TREATMENT-A1 BIT SURFACE TREATMENT-A2	VARIOUS LOCATIONS IN HENDERSON CO Miles = 5.00BIT SURFACE TREATMENT-A2\$250,000VARIOUS LOCATIONS IN MCDONOUGH CO Miles = 5.00BIT SURFACE TREATMENT-A1 BIT SURFACE TREATMENT-A2\$400,000VARIOUS LOCATIONS IN MCDONOUGH CO Miles = 5.00BIT SURFACE TREATMENT-A1 BIT SURFACE TREATMENT-A2\$400,000VARIOUS LOCATIONS IN MERCER CO Miles = 5.00BIT SURFACE TREATMENT-A1 	VARIOUS LOCATIONS IN HENDERSON CO Miles = 5.00BIT SURFACE TREATMENT-A2\$250,000HENDERSONVARIOUS LOCATIONS IN MCDONOUGH CO MILES = 5.00BIT SURFACE TREATMENT-A1 BIT SURFACE TREATMENT-A2\$400,000MCDONOUGHVARIOUS LOCATIONS IN MCDONOUGH CO Miles = 5.00BIT SURFACE TREATMENT-A1 BIT SURFACE TREATMENT-A2\$400,000MCDONOUGHVARIOUS LOCATIONS IN MCDONOUGH CO Miles = 5.00BIT SURFACE TREATMENT-A1 BIT SURFACE TREATMENT-A2\$400,000MCDONOUGHVARIOUS LOCATIONS IN MERCER CO Miles = 5.00BIT SURFACE TREATMENT-A1 BIT SURFACE TREATMENT-A2\$400,000MERCERVARIOUS LOCATIONS IN MCDONOUGH CO Miles = 5.00BIT SURFACE TREATMENT-A1 BIT SURFACE TREATMENT-A2\$400,000MCDONOUGHN MAIN ST TO US 34 Miles = 0.77RESURFACING\$2,600,000WARREN	LocationImprovementsEst. CostCountyPastVARIOUS LOCATIONS IN HENDERSON CO Miles = 5.00BIT SURFACE TREATMENT-A2\$250,000HENDERSON1VARIOUS LOCATIONS IN MCDONOUGH CO Miles = 5.00BIT SURFACE TREATMENT-A1 BIT SURFACE TREATMENT-A2\$400,000MCDONOUGH1VARIOUS LOCATIONS IN MCDONOUGH CO Miles = 5.00BIT SURFACE TREATMENT-A1 BIT SURFACE TREATMENT-A2\$400,000MCDONOUGH1VARIOUS LOCATIONS IN MCDONOUGH CO Miles = 5.00BIT SURFACE TREATMENT-A1 BIT SURFACE TREATMENT-A2\$400,000MCDONOUGH1VARIOUS LOCATIONS IN MERCER CO Miles = 5.00BIT SURFACE TREATMENT-A1 BIT SURFACE TREATMENT-A2\$400,000MERCER1VARIOUS LOCATIONS IN MCDONOUGH CO Miles = 5.00BIT SURFACE TREATMENT-A1 BIT SURFACE TREATMENT-A2\$400,000MCDONOUGH1VARIOUS LOCATIONS IN MCDONOUGH CO Miles = 5.00BIT SURFACE TREATMENT-A1 BIT SURFACE TREATMENT-A2\$400,000MCDONOUGH1VARIOUS LOCATIONS IN MCDONOUGH CO Miles = 5.00BIT SURFACE TREATMENT-A1 BIT SURFACE TREATMENT-A2\$400,000MCDONOUGH1N MAIN ST TO US 34 Miles = 0.77RESURFACING\$2,600,000WARREN11



TRANSPORTATION PROGRAM SUMMARY ILLINOIS DEPARTMENT OF TRANSPORTATION REGION 3, DISTRICT 5, PARIS

<u>Overview</u>

Highway District 5 encompasses 7 counties in eastern Illinois and includes the cities of Bloomington-Normal, Champaign-Urbana, Clinton, Danville and Tuscola, plus many smaller communities which serve as satellites for the larger employment areas or as focal points of this farming area. The state highway system in District 5 consists of 1,305 miles of highways and 679 bridges, supporting 9.7 million vehicle miles of travel daily.

State Program

The program for state and local highways will average \$1.84 billion annually for the FY 2019-2024 period. Approximately \$451 million will be provided during FY 2019-2024 for improvements to state highways in District 5. The following table summarizes anticipated accomplishments on the state highway system in District 5 during this time frame.

FY 2019-2024 Programmed Improvements

Roadway Maintenance	
Interstate NHS (miles)	40
Non-Interstate NHS (miles)	51
Non-NHS Marked (miles)	61
Non-NHS Unmarked (miles)	61
Bridges	
Interstate NHS (Sq. Ft.)	231,795
Non-Interstate NHS (Sq. Ft.)	26,508
Non-NHS Marked (Sq. Ft.)	21,803
Non-NHS Unmarked (Sq. Ft.)	78,565
Safety/System Modernization	
Interstate NHS (miles)	0
Non-Interstate NHS (miles)	0
Non-NHS Marked (miles)	0
Non-NHS Unmarked (miles)	0
Safety Locations (number)	0
System Expansion	
Interstate NHS (miles)	0
Non-Interstate NHS (miles)	0
Non-NHS Marked (miles)	0
Non-NHS Unmarked (miles)	0
New Bridges (Sq. Ft.)	153,349
Preservation	
Roads & Bridges (\$M)	19.984

Major Highway projects of interest that are tentatively scheduled during the FY 2019-2024 time frame include:

• Interstate 55 from south of Lexington to Livingston County line in McLean County. Resurfacing on 13 miles and ramp repair at the Chenoa and Lexington interchanges are programmed during FY 2020-2024 at a cost of \$11.5 million.

- Interstate 55 Business (Veterans Parkway) from Commerce Parkway to Old Route 66, Illinois 9 from Service Drive to east of Prospect Road and at Illinois 9 in Bloomington in McLean County. Resurfacing on 6.2 miles and ADA improvements from Commerce Parkway to Old Route 66 and on Illinois 9 from Service Drive to east of Prospect Road and engineering for a feasibility study at Illinois 9 are programmed during FY 2019-2024 at a cost of \$13.6 million. Of this total, the resurfacing on 1.41 miles and ADA improvements on Interstate 55 Business from 0.1 mile north of East Washington Street to Clearwater Avenue and on Illinois 9 from Service Drive to east of Prospect Road is programmed in FY 2019 at a cost of \$3.1 million, and the engineering for a feasibility study at Illinois 9 is programmed in FY 2019 at a cost of \$500,000.
- Interstate 57 at Interstate 74 Interchange in Champaign County. Interchange reconstruction, a new bridge, a bridge replacement, a culvert replacement, a new culvert, utility adjustments and construction engineering are programmed during FY 2019-2024 at a cost of \$121.2 million. Of this total, utility adjustments are programmed in FY 2019 at a cost of \$1.3 million. This project has been approved for Illinois Major Bridge Program funding. Provides for efficient freight movement.
- Interstate 57 under US 150 and Mattis Avenue and Interstate 74 under Mattis Avenue northwest of Champaign in Champaign County. Bridge replacements, utility adjustments and construction engineering are programmed during FY 2019-2024 at a cost of \$28.8 million. Of this total, utility adjustments are programmed in FY 2019 at a cost of \$1.7 million. This project has been approved for Illinois Major Bridge Program funding
- Interstate 74 at Illinois Central Railroad and Township Road 158 in Champaign County. Bridge rehabilitation, engineering for contract plans and railroad flagger are programmed during FY 2019-2024 at a cost of \$26.9 million. Of this total, railroad flagger is programmed in FY 2019 at a cost of \$420,000. This project has been approved for Illinois Major Bridge Program funding.
- Interstate 74 from US 150 west of Danville to Vermilion River in Vermilion County. Reconstruction on 5.8 miles and bridge deck repairs are programmed during FY 2020-2024 at a cost of \$28.1 million.
- Interstate 74 at Salt Fork Vermilion River west of Danville in Vermilion County. Bridge rehabilitation and construction engineering are programmed during FY 2020-2024 at a cost of \$18.7 million. This project has been approved for Illinois Major Bridge Program funding.
- Illinois 9/US 150 from east of Interstate 74 to Royal Pointe Drive in Bloomington and from Locust Street to Towanda Avenue in Bloomington. Resurfacing on 6.9 miles, ADA improvements, engineering for design, location and environmental studies and engineering for contract plans are programmed during FY 2019-2024 at a cost of \$9.7 million. Of this total, engineering for design, location and environmental studies is programmed in FY 2019 at a cost of \$350,000.
- Illinois 133 from US 45 in Arcola to Coles County line. Resurfacing on 13.5 miles, ADA improvements, new shoulders, safety improvements, land acquisition and utility adjustments are programmed during FY 2020-2024 at a cost of \$5.7 million.

					M	P Years
Route/Street	Location	Improvements	Est. Cost	County	Pas	t Current
I 55	AT FUNKS GROVE REST AREA	BRIDGE REPAIR	\$2,000,000	MCLEAN	1	2020-2024
I 55	S OF LEXINGTON TO LIVINGSTON CO LINE Miles = 12.99	RESURFACING RAMP REPAIR	\$11,500,000	MCLEAN	4	2020-2024
Roadway InformationMilesRoughness(If10.05GOOD	RI) Rutting AADT Truck Pct NHS 0.13 26,205 25.9 Y					
I 55 BUS VETERANS PKWY	COMMERCE PKWY TO 0.1 MI N OF E WASHINGTON ST Miles = 2.51	RESURFACING ADA IMPROVEMENTS	\$4,985,000	MCLEAN	4	2020-2024
Roadway InformationMilesRoughness(II2.51GOOD	RI) Rutting AADT Truck Pct NHS 0.29 30,581 4.8 Y					
I 55 BUS VETERANS PKWY ILL 9	0.1 MI N OF E WASHINGTON ST TO CLEARWATER AVE & SERVICE DR TO E OF PROSPECT RD Miles = 1.41	RESURFACING ADA IMPROVEMENTS	\$3,075,000	MCLEAN	1	2019
Roadway InformationMilesRoughness(If1.01ACCEPTABL	E 0.21 42,262 4.1 Y					
0.20 NOT ACCEPTA 0.20 NOT ACCEPTA						
I 55 BUS VETERANS PKWY	AT ILL 9 IN BLOOMINGTON	P.E. (FEASIBILITY STUDY)	\$500,000	MCLEAN	8	2019
I 55 BUS VETERANS PKWY	AT ILL 9 IN BLOOMINGTON	P.E. (FEASIBILITY STUDY)	\$600,000	MCLEAN	1	2020-2024

					Γ	MYP Years
Route/Street	Location	Improvements	Est. Cost	County	I	Past Curren
I 55 BUS VETERANS PKWY	CLEARWATER AVE TO OLD RTE 66 Miles = 2.23	RESURFACING ADA IMPROVEMENTS	\$4,425,000	MCLEAN		3 2020-202
Roadway InformationMilesRoughnes2.23ACCEPTA	ss(IRI) Rutting AADT Truck Pct NHS					
I 57	OVER US 45 AT PESOTUM	BRIDGE REHABILITATION	\$2,420,000	CHAMPAIGN		2 2020-202
			Structure Informatio AADT Truck P 11,400 31 11,550 30		NHS Y Y	Rating 3 3
I 57	AT CURTIS RD SW OF CHAMPAIGN	PEDESTRIAN OVERPASS	\$1,450,000	CHAMPAIGN		15 2020-202
	SCHEDULING CONTINGENT UPON LOCAL AGENCY CO	DNSTRUCTING A BIKE PATH.				
I 57	UNDER BRADLEY AVE W OF CHAMPAIGN	BRIDGE REPLACEMENT	\$3,645,000	CHAMPAIGN		4 2019
			Structure InformatioAADTTruck P7,7002		NHS N	Rating 4
I 57 I 74	AT I-74 INTCHG	INTERCHANGE RECONSTRUCTN BRIDGE (NEW) CULVERT REPLACEMENT CULVERT (NEW) BRIDGE REPLACEMENT	\$114,350,000	CHAMPAIGN		3 2020-202
	ILLINOIS MAJOR BRIDGE PROGRAM PROJECT.	BRIDGE REPLACEMENT				
I 57 I 74	AT I-74 INTCHG	UTILITY ADJUSTMENT	\$1,325,000	CHAMPAIGN		3 2019
	ILLINOIS MAJOR BRIDGE PROGRAM PROJECT.					

					,	MYF	Years
Route/Street	Location	Improvements	Est. Cost	County		Past	Current
I 57	AT I-74 INTCHG	CONSTRUCTION ENGINEERING	\$5,500,000	CHAMPAIGN		3	2020-2024
74	ILLINOIS MAJOR BRIDGE PROGRAM PROJECT.						
I 57	UNDER US 150 NW OF CHAMPAIGN	BRIDGE REPLACEMENT	\$7,200,000	CHAMPAIGN		3	2020-2024
	ILLINOIS MAJOR BRIDGE PROGRAM PROJECT.						
			Structure Information				
			AADT Truck P 7,400 12	ot Str Number 0100050	NHS N	Rati 6	
57	UNDER MATTIS AVE NW OF CHAMPAIGN	BRIDGE REPLACEMENT	\$18,875,000	CHAMPAIGN		4	2020-2024
	ILLINOIS MAJOR BRIDGE PROGRAM PROJECT.						
			Structure Information		NHS	Rati	na
			5,800 11	0100100	N	4	_
			16,100 4	0100270	Ν	5	
I 57 I 74	I-57: UNDER MATTIS AVE & UNDER US 150; I-74: UNDER MATTIS AVE	UTILITY ADJUSTMENT	\$1,675,000	CHAMPAIGN		4	2019
	ILLINOIS MAJOR BRIDGE PROGRAM PROJECT.						
I 57	I-57: UNDER MATTIS AVE & UNDER US 150; I-74:	CONSTRUCTION ENGINEERING	\$1,000,000	CHAMPAIGN		4	2020-2024
I 74	UNDER MATTIS AVE						
	ILLINOIS MAJOR BRIDGE PROGRAM PROJECT.						
1 57	2 MI S OF THOMASBORO TO US 136 AT RANTOUL Miles = 6.91	RESURFACING	\$10,600,000	CHAMPAIGN		2	2020-2024
	tion hness(IRI) Rutting AADT Truck Pct NHS OOD 0.11 22,400 31.0 Y						

				MYP Years
Route/Street	Location	Improvements	Est. Cost County	Past Current
72	OVER NS RR N OF MONTICELLO	BRIDGE REHABILITATION	\$3,960,000 PIATT	9 2020-2024
			Structure Information ADT Truck Pct Str Number N 6,200 24 0740069 N 6,200 24 0740070 N	
72	WHITE HEATH RD 4.3 MI W OF CHAMPAIGN CO LINE	BRIDGE REHABILITATION BRIDGE WIDENING	\$2,750,000 PIATT	8 2020-2024
			Structure InformationADTTruck PctStr NumberN90050740026N	HS Rating N 4
I 74	TR 90 S OF CARLOCK TO I-55 N OF NORMAL Miles = 7.05	RESURFACING	\$11,900,000 MCLEAN	1 2020-2024
Roadway InformatioMilesRoughne7.05GOO	ess(IRI) Rutting AADT Truck Pct NHS			
74	OVER PROSPECT AVE IN CHAMPAIGN	BRIDGE DECK REPAIRS	\$1,000,000 CHAMPAIGN	1 2019
	PRESERVATION PROJECT			
I 74	OVER MARKET ST IN CHAMPAIGN	BRIDGE REHABILITATION	\$1,760,000 CHAMPAIGN	1 2020-2024
				H <u>S Rating</u> ⁄ 4

						MY	P Years
Route/Street	Location	Improvements	Est. Cost	County		Past	Current
74	AT IC RR & TR 158 IN CHAMPAIGN	BRIDGE REHABILITATION	\$23,000,000	CHAMPAIGN		2	2020-2024
	ILLINOIS MAJOR BRIDGE PROGRAM PROJECT.						
			Structure Informatio		NHS	Rati	ing
			63,100 13	0100021	Y	4	
I 74	AT IC RR & TR 158 IN CHAMPAIGN	RR FLAGGER	\$420,000	CHAMPAIGN		2	2019
	ILLINOIS MAJOR BRIDGE PROGRAM PROJECT.						
I 74	AT IC RR & TR 158 & MARKET ST IN CHAMPAIGN	CONSTRUCTION ENGINEERING	\$3,500,000	CHAMPAIGN		1 :	2020-2024
	ILLINOIS MAJOR BRIDGE PROGRAM PROJECT.						
74	UNIVERSITY AVE IN URBANA TO 2 MI E OF ST JOSEPH INTCHG	BRIDGE DECK OVERLAY BRIDGE DECK REPAIRS	\$1,652,000	CHAMPAIGN		3	2019
	PRESERVATION PROJECT						
I 74	2 MI E OF ST JOSEPH INTCHG TO ILL 49 (N) Miles = 7.94	RESURFACING GUARDRAIL BRIDGE DECK REPAIRS RAMP REPAIR	\$9,320,000	CHAMPAIGN VERMILION		10	2019
Roadway InformationMilesRoughnes3.50GOOI2.03ACCEPTA	ss(IRI) Rutting AADT Truck Pct NHS D 0.12 30,276 25.6 Y						

					MYP Years
Route/Street	Location	Improvements	Est. Cost	County	Past Current
74	US 150 W OF DANVILLE TO VERMILION RIVER IN DANVILLE Miles = 5.80	RECONSTRUCTION	\$23,000,000	VERMILION	5 2020-2024
Roadway InformationMilesRoughness(5.80ACCEPTAB					
74	US 150 W OF DANVILLE TO VERMILION RIVER IN DANVILLE	BRIDGE DECK REPAIRS	\$5,080,000	VERMILION	1 2020-2024
1 74	SALT FORK VERMILION RIVER W OF DANVILLE	BRIDGE REHABILITATION	\$17,000,000	VERMILION	4 2020-2024
	ILLINOIS MAJOR BRIDGE PROGRAM PROJECT.				
			Structure Informatio AADT Truck F 12,050 32 12,050 32		NHS Rating Y 5 Y 5
I 74	SALT FORK VERMILION RIVER W OF DANVILLE	CONSTRUCTION ENGINEERING	\$1,736,000	VERMILION	4 2020-2024
	ILLINOIS MAJOR BRIDGE PROGRAM PROJECT.				
74	UNDER TILTON RD IN TILTON	BRIDGE REPLACEMENT	\$4,500,000	VERMILION	16 2020-2024
			Structure Informatio <u>AADT Truck F</u> 1,700 3		NHS Rating N 3
I 74	UNDER TILTON RD IN TILTON	P.E. (PHASE I) P.E. (PHASE II)	\$500,000	VERMILION	1 2019

					MYP Years
Route/Street	Location	Improvements	Est. Cost	County	Past Curre
74	UNDER TILTON RD IN TILTON	P.E. (PHASE I) P.E. (PHASE II)	\$300,000 VERMIL	ON	1 2020-20
74	MIDDLE FORK VERMILION RIVER IN DANVILLE TO INDIANA STATE LINE Miles = 4.58	RESURFACING UNDERDRAINS RAMP REPAIR	\$9,649,000 VERMIL	ON	3 2020-20
Roadway InformationMilesRoughness4.58ACCEPTA	s(IRI) Rutting AADT Truck Pct NHS				
I 74	UNDER PERRYSVILLE RD IN DANVILLE	BRIDGE REPLACEMENT	\$4,300,000 VERMIL	ON	7 2020-20
				Number 0084	NHS Rating N 3
74	OVER GRIFFIN ST & STONY CREEK IN DANVILLE	BRIDGE REPLACEMENT BRIDGE DECK REPAIRS	\$6,000,000 VERMIL	ON	3 2020-20
			9,450 40 092	Number 0016 0017	NHS Rating Y 3 Y 3
74	AT LYNCH RD INTCHG	BRIDGE DECK OVERLAY	\$1,636,000 VERMIL	ON	3 2020-20
	PRESERVATION PROJECT				
US 24	WOODFORD CO LINE TO MCLEAN ST IN GRIDLEY Miles = 5.32	RESURFACING	\$2,030,000 MCLEAN	1	2 2020-20
Roadway InformationMilesRoughness5.32ACCEPTA	s(IRI) Rutting AADT Truck Pct NHS				

										MY	P Years
Route/S	Street		Loca	ation		Improvements	Est. Cost	County		Past	Current
US 24		INTERMITTE	INT STREA	M 1 MI W OF	CHENOA	BRIDGE REPLACEMENT	\$1,555,000	MCLEAN		9	2020-2024
							Structure Information AADT Truck 3,050 20	Pct Str Number	NHS Y	Rat	
US 24		UNKNOWN S	STREAM 0.8	5 MI E OF CI	HENOA	BRIDGE NEW DECK	\$880,000	MCLEAN		3	2020-2024
							Structure Information AADT Truck 4,200 18	Pct Str Number	NHS Y	Rat	
US 45 US 150 SPRINGFIEL WRIGHT ST	LD AVE	PROSPECT / Miles = 1.64	AVE TO UN	IVERSITY A	VE IN CHAMPAIGI	N RESURFACING ADA IMPROVEMENTS	\$1,075,000	CHAMPAIGN		3	2020-2024
	nformation Roughness(IRI IOT ACCEPTAB	E 0.15	AADT 13,818 12,970	<u>Truck Pct</u> 5.0 5.3	NHS Y Y						
US 45 NEIL ST		SPRINGFIEL SAVOY Miles = 3.06	D AVE IN C	HAMPAIGN	TO CURTIS RD IN	RESURFACING ADA IMPROVEMENTS	\$3,491,000	CHAMPAIGN		3	2020-2024
Roadway In Miles 3.06	nformation Roughness(IRI ACCEPTABLE) Rutting 0.13	AADT 20,956	Truck Pct 3.4	NHS Y						

					MYP Years
Route/Street	Location	Improvements	Est. Cost	County	Past Current
US 51 BUS CENTER ST WOODLAWN AVE GRANT AVE	US 51 BYP (N) TO US 51 BYP (S) IN CLINTON Miles = 3.47	RESURFACING ADA IMPROVEMENTS	\$2,545,000	DEWITT	3 2020-2024
Roadway InformationMilesRoughness(If0.68ACCEPTABL2.27ACCEPTABL0.52ACCEPTABL	E 0.12 3,250 7.4 Y E 0.14 4,080 7.3 Y				
US 51 BUSB	DIVISION ST TO EMPIRE ST IN BLOOMINGTON Miles = 0.49	RECONSTRUCTION	\$2,775,000	MCLEAN	1 2020-2024
Roadway Information Miles Roughness(IF 0.49 NOT ACCEPTA					
US 51 BUSB	OVER NW RR IN BLOOMINGTON	BRIDGE DECK OVERLAY BRIDGE REPAIR	\$1,000,000	MCLEAN	1 2019
	PRESERVATION PROJECT				
US 150 US 150 F	EMPIRE ST TO OAKLAND AVE & CLINTON ST TO HANNA ST IN BLOOMINGTON	P.E. (PHASE I)	\$1,000,000	MCLEAN	1 2020-2024
US 150	LEROY TO DEWITT CO LINE Miles = 7.31	RESURFACING ADA IMPROVEMENTS NEW SHOULDERS	\$3,775,000	MCLEAN	4 2020-2024
Roadway Information Miles Roughness(IF 7.31 ACCEPTABL					

										MY	P Years
Route	e/Street		Loca	ation			Improvements	Est. Cost	County	Past	Current
US 150		DEWITT CO I Miles = 5.03	LINE TO M	ANSFIELD			RESURFACING	\$2,500,000	PIATT	2	2020-2024
Roadway Miles 5.03	Information Roughness(IR ACCEPTABLE		AADT 1,619	Truck Pc 8.0	t <u>NHS</u> N						
US 150		1.7 MI & 2.6 N	/I E OF DE	WITT CO L	INE		CULVERT REPLACEMENT	\$750,000	PIATT	1	2020-2024
US 150		MANSFIELD Miles = 6.17	то маном	MET			RESURFACING ADA IMPROVEMENTS	\$4,000,000	CHAMPAIGN PIATT	3	2020-2024
Roadway	Information										
Miles 3.06	Roughness(IR ACCEPTABLE	I) Rutting 0.22	AADT 3,962	Truck Pc 9.1	t <u>NHS</u> N						
3.11	ACCEPTABLE		1,950	4.5	N						
US 150		STREAM 2 M	I W OF MA	HOMET			BRIDGE DECK REPAIRS	\$50,000	CHAMPAIGN	3	2020-2024
US 150 BLOOMING	GTON RD	MATTIS AVE Miles = 1.12	TO PROSI	PECT AVE	IN CHAMF	AIGN	RESURFACING ADA IMPROVEMENTS	\$945,000	CHAMPAIGN	3	2019
Roadway <u>Miles</u> 1.12	Information Roughness(IR ACCEPTABLE		AADT 12,181	Truck Pc 5.6	t NHS Y						
US 150 ILL 1		NCL OF RIDO Miles = 7.79	GE FARM T	O US 36			RESURFACING ADA IMPROVEMENTS	\$3,461,000	VERMILION EDGAR	3	2020-2024
		PRESERVA	TION PROJ	ECT							
Roadway <u>Miles</u> 6.25 1.54	Information Roughness(IR ACCEPTABLE ACCEPTABLE	0.16	AADT 2,630 2,815	<u>Truck Pc</u> 14.1 12.5	t NHS Y Y						

					MYP Y	ears
Route/Street	Location	Improvements	Est. Cost	County	Past Cu	urrent
US 150 ILL 1	1 MI S OF RIDGE FARM, 4 MI N OF CHRISMAN & NCL OF CHRISMAN	BRIDGE DECK REPAIRS	\$300,000	EDGAR	3 202	20-2024
US 150 ILL 1	MOSS RD TO 0.5 MI S OF GIBSON DR S OF PARIS Miles = 6.58	RESURFACING COLD MILLING GUARDRAIL ADA IMPROVEMENTS	\$4,990,000	EDGAR	9 202	20-2024
Roadway Information Miles Roughness(IR						
4.76 ACCEPTABLE 1.82 NOT ACCEPTAE						
	BLL 0.15 4,449 9.0 1					
US 150	LOWER TERRE HAUTE RD TO INDIANA STATE LINE Miles = 8.17	RESURFACING	\$4,740,000	EDGAR	3 202	20-2024
Roadway InformationMilesRoughness(IR1.93ACCEPTABLE6.24ACCEPTABLE	E 0.20 4,453 10.3 N					
US 150	OVER CNRL RR & DITCH E OF PARIS	CULVERT REPLACEMENT BRIDGE DECK REPAIRS	\$700,000	EDGAR	3 202	20-2024
ILL 1	IROQUOIS CO LINE TO 0.2 MI N OF ROSSVILLE SCL Miles = 8.24	RESURFACING COLD MILLING GUARDRAIL ADA IMPROVEMENTS	\$3,927,000	VERMILION	6 202	20-2024
Roadway Information						
Miles Roughness(IR 8.24 ACCEPTABLE						
ILL 1	N FORK VERMILION RIVER 1.4 MI N OF ROSSVILLE	BRIDGE DECK OVERLAY	\$500,000	VERMILION	5 202	20-2024
	PRESERVATION PROJECT					

												MY	P Years
Route	e/Street		Locat	ion			Improvements	Est. Cost	:	County		Past	Current
ILL 1		N FORK VER	MILION RIVE	ER 2 MI N C)F ROSS\	/ILLE	CULVERT REPLACEMENT	\$300,00	0	VERMILION		3	2020-2024
								 ructure Infor AADT T 1,950	mation ruck Po 10		NHS Y	Rat	<u>ting</u> DTH
ILL 1		2.8 MI S OF F	ROSSVILLE				BRIDGE DECK REPAIRS	 \$750,00		VERMILION		1	2019
		PRESERVA	TION PROJEC	CT									
ILL 1 US 136		0.2 MI N OF L DANVILLE Miles = 1.29 <i>PRESERVA</i>	IBERTY LN		R AVE IN		RESURFACING ADA IMPROVEMENTS	\$800,00	0	VERMILION		2	2020-2024
Roadway <u>Miles</u> 1.29	n Information Roughness(IF ACCEPTABL		AADT 21,643	Truck Pct 6.1	<u>NHS</u> Y								
ILL 1		0.5 MI S OF 0 Miles = 7.21	BIBSON DR I	N PARIS T	O CLARK	CO LINE	RESURFACING	\$3,000,00	0	EDGAR		3	2019
Roadway <u>Miles</u> 7.21	r Information Roughness(IF ACCEPTABL		AADT 4,664	Truck Pct 16.1	NHS Y								
ILL 9 US 150		E OF I-74 TO Miles = 5.05	ROYAL POII	NTE DR IN	BLOOMIN	IGTON	RESURFACING ADA IMPROVEMENTS	\$6,350,00	0	MCLEAN		4	2020-2024
<u>Miles</u> 3.89	NOT ACCEPTA	BLE 0.16	AADT 10,373 20,661	Truck Pct 8.7 5.5	<u>NHS</u> Y N								

					MYP Yea
Route/Street	Location	Improvements	Est. Cost	County	Past Curr
ILL 9 US 150 F	LOCUST ST TO TOWANDA AVE IN BLOOMINGTON Miles = 1.83	RESURFACING ADA IMPROVEMENTS	\$2,520,000	MCLEAN	2 2020-2
Roadway Information Miles Roughness 1.83 NOT ACCEPT					
ILL 9 US 150 ILL 9 B US 150 F	E OF I-74 TO ROYAL POINTE DR IN BLOOMINGTON & LOCUST ST TO TOWANDA AVE IN BLOOMINGTON	P.E. (PHASE I)	\$350,000	MCLEAN	1 201
ILL 9 US 150 ILL 9 B US 150 F	E OF I-74 TO ROYAL POINTE DR IN BLOOMINGTON & LOCUST ST TO TOWANDA AVE IN BLOOMINGTON	P.E. (PHASE II)	\$500,000	MCLEAN	2 2020-2
ILL 9	ARROWSMITH RD TO FORD CO LINE Miles = 10.53	RESURFACING SAFETY IMPROVEMENTS	\$6,566,000	MCLEAN FORD	9 2020-2
Roadway InformationMilesRoughness0.44NOT ACCEPT10.09ACCEPTAE	ABLE 0.18 1,550 16.8 N				
ILL 10	STALEY RD TO MATTIS AVE IN CHAMPAIGN Miles = 1.99	RESURFACING ADA IMPROVEMENTS	\$1,645,000	CHAMPAIGN	3 2020-2
Roadway InformationMilesRoughness1.99ACCEPTAR					

						MYP Years
Route/Street	Location	Improvements	Est. Cost	County		Past Curren
ILL 10	COPPER SLOUGH W OF DUNCAN RD	BRIDGE NEW DECK BRIDGE BEAM REPLACEMENT	\$500,000	CHAMPAIGN		3 2020-202
			Structure Informatio AADT Truck F 8,200 6		NHS Y	Rating 4
ILL 10	COPPER SLOUGH E OF DUNCAN RD	BRIDGE REPLACEMENT	\$1,175,000	CHAMPAIGN		8 2020-202
			Structure InformatioAADTTruck F12,0006		NHS Y	Rating 4
ILL 47 ILL 105	FORD CO LINE TO US 136 & N OF BEMENT TO S OF MONTICELLO PRESERVATION PROJECT	MICROSURFACING 2 PASS CRACK & JOINT SEALING	\$1,010,000	CHAMPAIGN PIATT		1 2019
ILL 49	CATFISH CREEK 2.5 MI N OF ILL 133	BRIDGE REPLACEMENT	\$2,000,000	EDGAR		9 2020-202
			Structure InformatioAADTTruck F1,25026		NHS N	Rating 5
ILL 49	CATFISH CREEK 2.5 MI N OF ILL 133	LAND ACQUISITION	\$40,000	EDGAR		3 2020-202
ILL 119 US 36	ILL 119: ILL 1 2.8 MI W OF ALVIN TO THE INDIANA STATE LINE & US 36: INT ILL 1 AT CHRISMAN TO INDIANA STATE LINE Miles = 15.42 PRESERVATION PROJECT	BIT SURFACE TREATMENT-A1	\$650,000	VERMILION EDGAR		1 2020-202

					Ī	MY	P Years
Rout	e/Street Location	Improvements	Est. Cost	County		Past	Current
ILL 130	EMBARRAS RIVER IN VILLA GROVE	BRIDGE REPLACEMENT	\$3,680,000	DOUGLAS		7	2020-2024
			Structure Information		NHS N	Rat	ting 3
ILL 130	EMBARRAS RIVER IN VILLA GROVE	LAND ACQUISITION	\$80,000	DOUGLAS		1	2019
ILL 130	EMBARRAS RIVER IN VILLA GROVE	UTILITY ADJUSTMENT	\$300,000	DOUGLAS		3	2020-2024
ILL 133	US 45 IN ARCOLA TO 0.5 MI E OF I-57 Miles = 1.56	RESURFACING ADA IMPROVEMENTS	\$1,155,000	DOUGLAS		11	2020-2024
Roadway Miles 1.56	y Information Roughness(IRI) Rutting AADT Truck Pct NHS NOT ACCEPTABLE 0.28 5,387 13.8 N						
ILL 133	0.5 MI E OF I-57 TO COLES CO LINE Miles = 11.90	RESURFACING NEW SHOULDERS SAFETY IMPROVEMENTS	\$3,970,000	DOUGLAS		2	2020-2024
Roadway Miles 11.90	y Information Roughness(IRI) Rutting AADT Truck Pct NHS ACCEPTABLE 0.12 2,149 19.1 N						
ILL 133	0.5 MI E OF I-57 TO COLES CO LINE	LAND ACQUISITION	\$250,000	DOUGLAS		1	2020-2024
ILL 133	0.5 MI E OF I-57 TO COLES CO LINE	UTILITY ADJUSTMENT	\$350,000	DOUGLAS		1	2020-2024

					M	YP Years
Route/Street	Location	Improvements	Est. Cost	County	Pas	t Current
ILL 165	COLFAX TO FORD CO LINE Miles = 8.77	RESURFACING	\$1,937,000	MCLEAN	4	2020-2024
Roadway InformationMilesRoughness(8.77ACCEPTAB						
ILL 165	NE OF ANCHOR	CULVERT REPLACEMENT	\$500,000	MCLEAN	4	2020-2024
CH 12 BLOCK RD	LONG POINT SLOUGH 0.1 MI N OF LONGVIEW	BRIDGE NEW DECK BRIDGE BEAM REPLACEMENT	\$500,000	CHAMPAIGN	3	2020-2024
			Structure Information	Pct Str Number	<u>NHS R</u> N	ating 5
LEVERETT RD	MARKET ST TO US 45 Miles = 3.54	RESURFACING	\$1,380,000	CHAMPAIGN	1	2020-2024
Roadway Information Miles Roughness(3.54 ACCEPTAB						
OLD US 51	0.4 MI S OF US 136 TO 3 MI N OF HEYWORTH	CULVERT REPLACEMENT	\$1,333,000	MCLEAN	10	2019
OLD US 51	0.6 MI N OF US 136	RIP RAP	\$122,000	MCLEAN	4	2019

					1	MY	P Years
Route/Street	Location	Improvements	Est. Cost	County		Past	Current
ST JOSEPH RD	SALT FORK RIVER 0.5 MI NE OF SIDNEY	BRIDGE REPLACEMENT	\$2,000,000	CHAMPAIGN		5	2020-2024
			Structure Information		NHS N		ting 4
ST JOSEPH RD	SALT FORK RIVER 0.5 MI NE OF SIDNEY	LAND ACQUISITION	\$50,000	CHAMPAIGN		1	2019
ST JOSEPH RD	SALT FORK RIVER 0.5 MI NE OF SIDNEY	UTILITY ADJUSTMENT	\$25,000	CHAMPAIGN		2	2020-2024
VARIOUS	PAVEMENT PRESERVATION	MISCELLANEOUS	\$4,300,000	DISTRICT-WIDE		1	2020-2024
VARIOUS	BRIDGE DECK SEALING	BRIDGE DECK SEALING	\$275,000	DOUGLAS EDGAR PIATT		1	2019
	PRESERVATION PROJECT						
VARIOUS	BRIDGE DECK SEALING	BRIDGE DECK SEALING	\$300,000	DOUGLAS EDGAR PIATT		1	2020-2024
	PRESERVATION PROJECT			FIATT			
VARIOUS	ON-CALL ENGINEERING	P.E. (PHASE I) P.E. (PHASE II)	\$2,000,000	DISTRICT-WIDE		1	2019
VARIOUS	STRUCTURE PRESERVATION	BRIDGE DECK OVERLAY	\$2,650,000	DISTRICT-WIDE		1	2020-2024

					Γ	MYP Years
Route/Street	Location	Improvements	Est. Cost	County	Р	ast Curren
VARIOUS	MISCELLANEOUS LAND ACQUISITION	LAND ACQUISITION	\$25,000	DISTRICT-WIDE		1 2019
VARIOUS	PRE-LAND ACQUISITION ACTIVITY	PRE-ACQUISITION ACTIVITY	\$25,000	DISTRICT-WIDE		1 2019
VARIOUS	POST-LAND ACQUISITION ACTIVITY	POST-ACQUISITION ACTIVITY	\$50,000	DISTRICT-WIDE		1 2019
VARIOUS	HIGHWAY SAFETY IMPROVEMENT PROGRAM PROJECTS	SAFETY IMPROVEMENTS	\$2,654,000	DISTRICT-WIDE	1	6 2019
VARIOUS	HIGHWAY SAFETY IMPROVEMENT PROGRAM PROJECTS	SAFETY IMPROVEMENTS	\$13,635,000	DISTRICT-WIDE	!	5 2020-202
VARIOUS	CHANGE ORDER RESERVE	CHANGE ORDERS	\$300,000	DISTRICT-WIDE		1 2019
W CHURCH ST	OVER IC RR & COPPER SLOUGH W OF CHAMPAIGN	BRIDGE REHABILITATION	\$2,020,000	CHAMPAIGN		1 2020-202
			Structure Informati AADT Truck 5,950 7	Pct Str Number	NHS Y	<u>Rating</u> 4
W UNIVERSITY AVE	OVER IC RR W OF COUNTRY FAIR DR IN CHAMPAIGN	BRIDGE REHABILITATION	\$1,200,000	CHAMPAIGN		1 2020-202
			Structure Informati AADT Truck 5.950 7	Pct Str Number	NHS Y	Rating
			5,950 7		Y	4

DISTRICT 5

FY 2019-2022

PROPOSED LOCAL PROJECTS

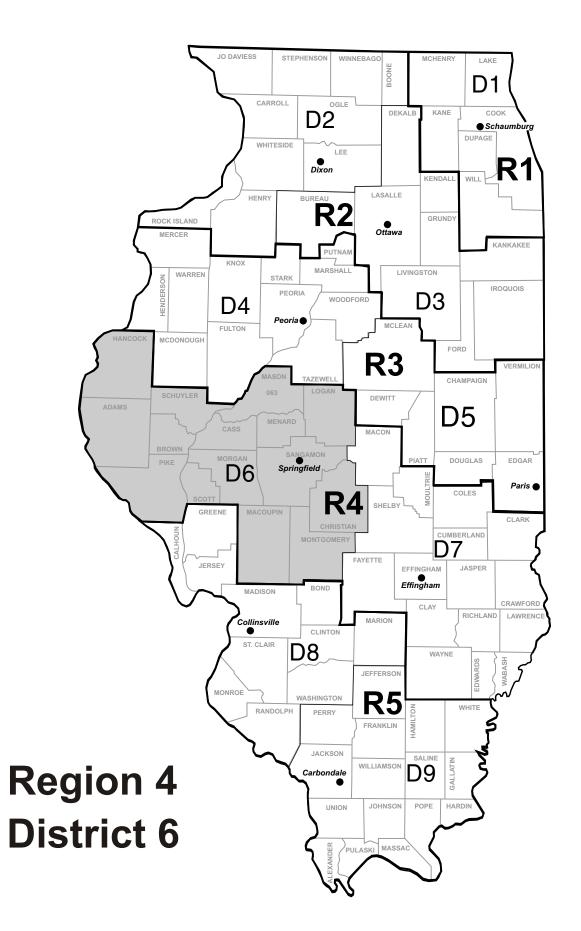
					M	'P Years
Route/Street	Location	Improvements	Est. Cost	County	Pas	t Current
US 36 N 750 E RD	US 36: 0.3 MI W OF N 750E RD TO 0.2 MI E OF N 750 E RD; N 750E RD: CSX RR TO US 36 Miles = 0.93	RECONSTRUCTION	\$2,279,000	DOUGLAS	4	2019
US 45 E 1050 N RD N LINE ST	US 45: 0.3 MI N OF E 1050N RD TO 0.3 MI S OF E 1050 N RD; E 1050 N RD / N LINE ST: 0.3 MI W OF US 45 TO CN RR Miles = 0.93	RECONSTRUCTION	\$3,270,000	DOUGLAS	4	2019
3900 N	AT WHISKEY CREEK 2.5 MI SE OF RANKIN	BRIDGE REPLACEMENT	\$300,000	VERMILION	1	2020-2024
500 E	AT BAUM BRANCH 2.5 MI SW OF JAMAICA	BRIDGE REPLACEMENT	\$300,000	VERMILION	1	2020-2024
BRIDGE ST	0.5 MI W OF I-72 TO ILL 105 Miles = 1.91	RESURFACING	\$1,500,000	PIATT	2	2020-2024
CH 4 ROYAL RD	AT TRENKLE SLOUGH 0.8 MI S OF FARMER CITY	BRIDGE REHABILITATION	\$375,000	DEWITT	1	2019
CH 5 BELLFLOWER - SAYBROOK RD	LINCOLN ST IN SAYBROOK TO ILL 54 IN BELLFLOWER Miles = 6.02	RESURFACING	\$1,726,000	MCLEAN	3	2019
CH 6	AT KASKASKIA RIVER 4.7 MI N OF GARRETT	BRIDGE REPLACEMENT	\$1,050,000	DOUGLAS	2	2020-2024
	ILLINOIS MAJOR BRIDGE PROGRAM LOCAL PROJECT; CON	TINGENT UPON LOCAL AGENCY PROVIDING	MATCHING FUNDS.			
CH 6	AT KASKASKIA RIVER 4.7 MI N OF GARRETT	CONSTRUCTION ENGINEERING	\$120,000	DOUGLAS	2	2020-2024
	ILLINOIS MAJOR BRIDGE PROGRAM LOCAL PROJECT; CON	TINGENT UPON LOCAL AGENCY PROVIDING	MATCHING FUNDS.			

					MY	P Years
Route/Street	Location	Improvements	Est. Cost	County	Past	Current
CH 13 BROADLANDS RD	CH 15 TO CHAMPAIGN CO LINE Miles = 10.82	RESURFACING COLD IN-PLACE RECYCLING	\$1,750,000	CHAMPAIGN	2	2019
CH 14 E HELY ST E 1900 N RD TOWANDA EAST RD	S JEFFERSON ST IN TOWANDA TO N 2300 E RD Miles = 3.82	RESURFACING	\$1,258,000	MCLEAN	4	2020-2024
CH 18 WELDON SPRINGS RD	REVERE RD TO OSPUR RD Miles = 3.30	WIDENING & RESURFACING	\$3,250,000	DEWITT	11	2020-2024
CH 24 E 1400 N RD	TAZEWELL CO LINE TO ILL 122 Miles = 4.05	RESURFACING	\$1,250,000	MCLEAN	6	2020-2024
CH 55 MAPLEWOOD DR	NCL OF RANTOUL TO VETERANS PKWY	P.E. (PHASE I) P.E. (PHASE II)	\$50,000	CHAMPAIGN	2	2020-2024
CH 55 MAPLEWOOD DR	NCL OF RANTOUL TO VETERANS PKWY Miles = 1.41	RESURFACING	\$1,000,000	CHAMPAIGN	2	2020-2024
CH 55 MAPLEWOOD DR	NCL OF RANTOUL TO VETERANS PKWY	CONSTRUCTION ENGINEERING	\$50,000	CHAMPAIGN	2	2020-2024
CONLOGUE RD	AT FLEMINGTON CREEK TRIB 3.2 MI S OF ILL 16	BRIDGE REPLACEMENT	\$750,000	EDGAR	2	2020-2024
E 1500 RD	AT LAKE FORK 2 MI E OF CISCO	BRIDGE REPLACEMENT	\$350,000	PIATT	2	2019

					M	YP Years
Route/Street	Location	Improvements	Est. Cost	County	Pas	t Current
E WASHINGTON ST	ILL 54 TO MAGILL ST Miles = 0.24	RECONSTRUCTION	\$640,000	DEWITT	10	2020-2024
HAMILTON RD	0.1 MI E OF BUNN ST TO COMMERCE PKWY	P.E. (PHASE II)	\$800,000	MCLEAN	2	2019
HAMILTON RD	0.1 MI E OF BUNN ST TO COMMERCE PKWY	LAND ACQUISITION	\$1,600,000	MCLEAN	2	2020-2024
HAMILTON RD	0.1 MI E OF BUNN ST TO COMMERCE PKWY Miles = 0.47	NEW CONSTRUCTION	\$7,400,000	MCLEAN	2	2020-2024
INDIAN SPRINGS RD	AT WINDFALL CREEK 3 MI SE OF JAMESBURG	BRIDGE REMOVAL/DEMOLITION BRIDGE REPLACEMENT	\$300,000	VERMILION	1	2020-2024
MAIN ST	RICHARD ST TO JENNIFER ST & DIVISION ST TO 0.1 MI W OF LINCOLN ST Miles = 0.38	RESURFACING	\$200,000	CHAMPAIGN	4	2020-2024
OAKWOOD ST	0.1 MI N OF DOLBEE ST TO 0.2 MI S OF E LONGSTRETH ST Miles = 0.65	RESURFACING	\$600,000	VERMILION	2	2019
OLD OTTAWA RD RUE BIENVILLE ST DENMARK RD WINTER AVE	OLD OTTAWA RD: GOLF CIRCLE TO DENMARK RD; RUE BIENVILLE ST: OLD OTTAWA RD TO 0.5 MI S; DENMARK RD: 0.3 MI N OF OLD OTTAWA RD TO WINTER AVE; WINTER AVE: DENMARK RD TO N VERMILION ST	INTERSECTION IMPROVEMENT	\$1,563,000	VERMILION	2	2020-2024
PROSPECT AVE	WINDSOR RD TO 0.1 MI N OF CURTIS RD Miles = 0.89	RECONSTRUCTION	\$4,800,000	CHAMPAIGN	6	2019

					M	P Years
Route/Street	Location	Improvements	Est. Cost	County	Pas	t Current
STATE ST	WESTERN HILLS DR TO N DIANNE LN Miles = 0.38	RESURFACING	\$200,000	CHAMPAIGN	4	2020-2024
STONEY CREEK RD	STREAM 3 MI SW OF DANVILLE	BRIDGE REMOVAL/DEMOLITION BRIDGE REPLACEMENT	\$250,000	VERMILION	1	2020-2024
SUNNY ACRES RD	US 150 TO SCL OF MAHOMET Miles = 0.42	PAVING	\$900,000	CHAMPAIGN	4	2019
THOMPSON AVE	MARKET ST TO 9TH ST	P.E. (PHASE I) P.E. (PHASE II)	\$44,000	VERMILION	6	2019
THOMPSON AVE	MARKET ST TO 9TH ST Miles = 0.64	RESURFACING	\$684,000	VERMILION	6	2020-2024
THOMPSON AVE	MARKET ST TO 9TH ST	CONSTRUCTION ENGINEERING	\$77,000	VERMILION	6	2020-2024
TR 54 400 E	AT BAUM BRANCH 3 MI SW OF JAMAICA	BRIDGE REPLACEMENT	\$250,000	VERMILION	2	2019
TR 94 N 750 E RD	AT KINGSMILL CREEK 4.5 MI NW OF SHIRLEY	BRIDGE REPLACEMENT	\$800,000	MCLEAN	6	2020-2024
TR 222 1130 E RD	AT FAYETTE CREEK 4.5 MI SW OF CATLIN	BRIDGE REPLACEMENT	\$250,000	VERMILION	9	2019
TWIN HILLS RD	AT GRAPE CREEK 1.5 MI E OF BELGIUM	BRIDGE REMOVAL/DEMOLITION BRIDGE REPLACEMENT	\$300,000	VERMILION	1	2020-2024

				MYI	P Years	
Route/Street	Location	Improvements	Est. Cost	County	Past	Current
WEBSTER ST	NORTHVIEW DR TO W VERMILION ST	SIDEWALKS	\$129,000	VERMILION	2	2019
WEBSTER ST	NORTHVIEW DR TO W VERMILION ST	CONSTRUCTION ENGINEERING	\$19,000	VERMILION	2	2019



TRANSPORTATION PROGRAM SUMMARY ILLINOIS DEPARTMENT OF TRANSPORTATION REGION 4, DISTRICT 6, SPRINGFIELD

<u>Overview</u>

Highway District 6 encompasses 15 counties in west central Illinois and includes the cities of Springfield, Quincy, Jacksonville, Lincoln and Taylorville, plus many smaller communities which serve as satellites for the larger employment areas or as focal points of this farming area. The state highway system in District 6 consists of 2,079 miles of highways and 847 bridges, supporting 10.8 million vehicle miles of travel daily.

State Program

The program for state and local highways will average \$1.84 billion annually for the FY 2019-2024 period. Approximately \$426 million will be provided during FY 2019-2024 for improvements to state highways in District 6. The following table summarizes anticipated accomplishments on the state highway system in District 6 during this time frame.

FY 2019-2024 Programmed Improvements

Roadway Maintenance	
Interstate NHS (miles)	34
Non-Interstate NHS (miles)	62
Non-NHS Marked (miles)	44
Non-NHS Unmarked (miles)	2
<u>Bridges</u>	
Interstate NHS (Sq. Ft.)	67,810
Non-Interstate NHS (Sq. Ft.)	145,426
Non-NHS Marked (Sq. Ft.)	138,048
Non-NHS Unmarked (Sq. Ft.)	37,145
Safety/System Modernization	
Interstate NHS (miles)	0
Non-Interstate NHS (miles)	0
Non-NHS Marked (miles)	0
Non-NHS Unmarked (miles)	0
Safety Locations (number)	15
System Expansion	
Interstate NHS (miles)	0
Non-Interstate NHS (miles)	0
Non-NHS Marked (miles)	0
Non-NHS Unmarked (miles)	0
New Bridges (Sq. Ft.)	1,569
Preservation	
Roads & Bridges (\$M)	36.706

Major Highway projects of interest that are tentatively scheduled during the FY 2019-2024 time frame include:

• Interstate 55 from 0.8 mile north of Illinois 16 to 0.7 mile south of County Highway 17 at Farmersville in Montgomery County. Resurfacing on 17.6 miles, a new bridge deck, a bridge deck overlay, bridge raising, bridge rehabilitation, bridge repair, bridge joint repair, bridge removal, ditch cleaning, rip rap and slope wall repair are programmed during FY 2020-2024 at a cost of \$49 million.

- Interstate 55 from north of Glenarm Interchange to 0.2 mile south of Lake Springfield Bridge in Sangamon County. Resurfacing on 4.9 miles and bridge approach roadway are programmed during FY 2020-2024 at a cost of \$16 million.
- Interstate 55 from 1.2 miles south of Interstate 55 Business to 0.3 mile north of Illinois 10 west of Lincoln and Interstate 55 Business from 900th Avenue 0.4 mile west of Interstate 55 to south of 1056th Avenue in Lincoln. Resurfacing on 4.7 miles, a bridge deck overlay, bridge joint repair, bridge deck repairs and bridge repair on the mainline and 1.9 miles of resurfacing on Interstate 55 Business are programmed during FY 2020-2024 at a cost of \$14 million.
- Interstate 72 over Wabash Avenue and over Northern Southern Railroad 1.2 miles east of Wabash Avenue Interchange in Springfield in Sangamon County. A new bridge deck, slope wall repair and bridge painting are programmed during FY 2020-2024 at a cost of \$12 million.
- Interstate 155 from 2 miles south of US 136 to Tazewell County line in Logan County. Resurfacing on 3.1 miles, bridge repair, bridge deck repair and a bridge deck overlay under US 136 are programmed during FY 2020-2024 at a cost of \$7.6 million.
- US 67/Illinois 100 over the Illinois River Bridge at Beardstown. A bridge replacement, new construction, engineering for contract plans, archaeological surveys, land acquisition, utility adjustments, and construction engineering are programmed during FY 2019-2024 at a cost of \$70 million. Of this total, engineering for contract plans is programmed in FY 2019 at a cost of \$3 million. *This project has been approved for Illinois Major Bridge Program funding.*
- Illinois 100/Illinois 106 over the Illinois River Bridge at Florence. Bridge rehabilitation, bridge painting, a bridge deck overlay, catwalk access replacement, engineering for contract plans and construction engineering are programmed during FY 2019-2024 at a cost of \$15.4 million. Of this total, engineering for contract plans is programmed in FY 2019 at a cost of \$650,000. This project has been approved for Illinois Major Bridge Program funding.
- Illinois 125/Illinois 97 from the east corporate limits of Pleasant Plains to east of the Illinois 97 intersection. Resurfacing on 7 miles, shoulder reconstruction, vertical realignment, intersection reconstruction and a culvert extension are programmed in FY 2019 at a cost of \$8.8 million.

								MYF	Years
Route/Stre	eet	Location	Improvements	Est. Cos	st	County		Past	Current
I 55	0.8 MI N OF ILL 1 Miles = 7.39	6 TO 0.6 MI N OF ILL 108	RESURFACING BRIDGE NEW DECK BRIDGE REMOVAL/DEMOLITION BRIDGE RAISING BRIDGE DECK OVERLAY BRIDGE REHABILITATION BRIDGE JOINT REPAIR RIP RAP SLOPEWALL REPAIR	\$22,000,C	000 M	IONTGOMERY		8 2	2020-2024
Roadway Infor	mation			Structure Info	ormation				
Miles Ro	oughness(IRI) Rutting A	ADT Truck Pct NHS		AADT	Truck Pct	Str Number	NHS	Rati	
7.39	GOOD 0.14 2	28,817 32.2 Y		3,050 250	11 3	0680043 0680044	N N	2 5	
				14,450	32	0680044	Y	5	
				14,450	32	0680049	Y	4	
I 55	0.6 MI N OF ILL 1 Miles = 5.03	08 TO 1.3 MI S OF WAGGONER	RESURFACING BRIDGE JOINT REPAIR DITCH CLEANING RIP RAP	\$13,000,c	000 N	IONTGOMERY		5 2	2020-2024
Roadway Inform Miles Ro 5.03	oughness(IRI) Rutting A	ADT Truck Pct NHS 29,560 31.1 Y							
I 55	1.3 MI S OF WAO FARMERSVILLE Miles = 5.21	GGONER TO 0.7 MI S OF CH 17 AT	RESURFACING BRIDGE REPAIR	\$14,000,0	000 N	IONTGOMERY		7	2020-2024
Roadway Inform Miles Ro 5.21	oughness(IRI) Rutting A	ADT Truck Pct NHS 31,100 32.0 Y							

					Μ	YP Years
Route/Street	Location	Improvements	Est. Cost	County	Pas	st Current
I 55	N OF GLENARM INTCHG TO 0.2 MI S OF LAKE SPRINGFIELD BRIDGE Miles = 4.94	RESURFACING BRIDGE APPROACH ROADWAY	\$16,000,000	SANGAMON	1	2020-2024
Roadway InformationMilesRoughness4.94GOOD						
I 55 I 72	UNDER COOK ST & CLEAR LAKE AVE IN SPRINGFIELD PRESERVATION PROJECT	BRIDGE DECK OVERLAY BRIDGE PAINTING BRIDGE JOINT REPAIR BRIDGE DECK REPAIRS BRIDGE REPAIR	\$3,000,000	SANGAMON	2	2019
I 55	SANGAMON RIVER BRIDGES 2.3 MI N OF SPRINGFIELD	BRIDGE DECK OVERLAY	\$4,000,000	SANGAMON	1	2020-2024
	PRESERVATION PROJECT					
I 55	OVER I-55 BUS AT SHERMAN INTCHG & FANCY CREEK N OF SHERMAN INTCHG	BRIDGE DECK OVERLAY	\$2,000,000	SANGAMON	2	2019
	PRESERVATION PROJECT					
I 55	UNDER ILL 123 (DINIUS RD) N OF WILLIAMSVILLE	BRIDGE NEW DECK	\$2,000,000	SANGAMON	2	2020-2024
			Structure Informati ADT Truck 5,650 19	Pct Str Number	<u>NHS R</u> N	<u>ating</u> 5
I 55	UNDER CH 10 W OF ELKHART	BRIDGE NEW DECK	\$2,100,000	LOGAN	2	2020-2024
			Structure Informati AADT Truck 250 16	Pct Str Number	<u>NHS R</u> N	<u>ating</u> 5

						MY	'P Years
Route/Street	Locati	on	Improvements	Est. Cost	County	Pas	t Current
I 55	1.2 MI S OF I-55 BUS TO 0 LINCOLN Miles = 4.70	.3 MI N OF ILL 10 W OF	RESURFACING	\$11,518,000	LOGAN	4	2020-2024
Roadway InformationMilesRoughness(i)4.70GOOD	RI) Rutting AADT ⁻ 0.11 31,609	Truck Pct NHS 31.9 Y					
I 55	1.2 MI S OF I-55 BUS TO 0 LINCOLN (STRUCTURES)		BRIDGE DECK OVERLAY BRIDGE JOINT REPAIR BRIDGE DECK REPAIRS BRIDGE REPAIR	\$1,246,000	LOGAN	1	2020-2024
	PRESERVATION PROJEC	Т					
I 55 BUS 6TH ST	I-55 / I-72 INTCHG TO 0.1 I SPRINGFIELD Miles = 0.46	MI S OF HAZEL DELL RD IN	RESURFACING	\$1,800,000	SANGAMON	3	2019
Roadway InformationMilesRoughness()0.10ACCEPTAB0.36GOOD		<u>Truck Pct NHS</u> 9.6 Y 11.7 Y					
I 55 BUS I 55 BUSA 5TH ST 6TH ST STEVENSON DR	I-55 BUS: 0.1 MI S OF HAZ STANFORD AVE & STEVE MI E IN SPRINGFIELD Miles = 2.05	EL DELL RD TO N OF NSON DR: I-55 BUS TO 0.1	RESURFACING ADA IMPROVEMENTS	\$4,100,000	SANGAMON	3	2020-2024
Roadway Information							
Miles Roughness(1.53 ACCEPTAB		Truck Pct NHS 2.8 Y					
0.14 NOT ACCEPT		7.8 Y					
0.12 ACCEPTAB	LE 0.14 11,100	2.6 Y					

										Γ	MY	P Years
Rou	te/Street		Loca	ation			Improvements	Est. Cost	County	ĺ	Past	Current
I 55 BL I 55 BL 6TH ST 5TH ST		5TH ST: SPR ST: N OF ST/ SPRINGFIELI Miles = 2.16	ANFORD A				RESURFACING ADA IMPROVEMENTS	\$2,800,000	SANGAMON		3	2020-2024
Roadwa	y Information											
Miles	Roughness(IR		AADT	Truck Pc								
1.03	ACCEPTABLE		14,860	7.4	Y							
1.13	NOT ACCEPTAB	LE 0.19	14,482	7.2	Y							
I 55 BL	IS	900TH AVE 0 LINCOLN Miles = 1.94	.4 MI W OF	⁻ I-55 TO S	OF 1056TI	H AVE IN	RESURFACING	\$1,236,000	LOGAN		1	2020-2024
Roadwa	y Information											
Miles	Roughness(IR		AADT	Truck Pc								
1.56	ACCEPTABLE		4,843	6.0	N							
0.38	NOT ACCEPTAB	LE 0.16	375	10.4	N							
I 72 ILL 110		SNY SLOUGI Miles = 4.48	H TO E OF	TRUMPET	INTCHG A	T I-172	RESURFACING BRIDGE REPAIR RAMP REPAIR	\$6,600,000	PIKE ADAMS		2	2019
Boodwa	y Information											
Miles	Roughness(IR) Rutting	AADT	Truck Pc	t NHS							
1.94	GOOD	0.14	13,500	28.2	Y							
0.81	ACCEPTABLE	0.08	12,986	28.7	Y							
I 72		OVER WABA WABASH AV				E OF	BRIDGE NEW DECK SLOPEWALL REPAIR BRIDGE PAINTING	\$12,000,000	SANGAMON		6	2020-2024
								Structure Informa				
								AADT Truc		NHS	Rat	
									0840127	Y	5	
								· · · ·	21 0840128	Y Y	5	
								· · ·	23 0840148 23 0840149	Y Y	6 6	
								0,000			0	

				MYP Years
Route/Street	Location	Improvements	Est. Cost County	Past Current
72	E OF MACARTHUR BLVD INTCHG TO I-55 / I-55 BUS INTCHG S OF SPRINGFIELD Miles = 1.53	RESURFACING RAMP REPAIR	\$2,500,000 SANGAMON	3 2019
Roadway InformationMilesRoughness1.08GOOD0.13GOOD	0 0.10 46,000 15.9 Y			
1 72	UNDER S SECOND ST IN SPRINGFIELD	BRIDGE NEW DECK	\$1,100,000 SANGAMON	3 2019
			Structure InformationADTTruck PctStr NumberNH4,40020840104N	
I 72 (EASTBOUND)	OVER I-55 BUS (6TH ST) IN SPRINGFIELD	BRIDGE NEW DECK	\$2,000,000 SANGAMON	4 2019
			Structure InformationAADTTruck PctStr NumberNH23,000150840077Y	
I 72 (WESTBOUND)	OVER I-55 BUS (6TH ST) IN SPRINGFIELD	BRIDGE DECK OVERLAY BRIDGE REPAIR	\$1,000,000 SANGAMON	1 2019
	PRESERVATION PROJECT			
I 155	OVER ICG RR 2.8 MI S OF US 136	BRIDGE DECK OVERLAY BRIDGE REPAIR	\$1,000,000 LOGAN	2 2020-2024
	PRESERVATION PROJECT			
I 155	2 MI S OF US 136 TO TAZEWELL CO LINE Miles = 3.05	RESURFACING BRIDGE REPAIR	\$7,000,000 LOGAN	5 2020-2024
Roadway InformationMilesRoughness3.05GOOD				

					MY	'P Years		
Route/Street	Location	Improvements	Est. Cost	County	Pas	t Current		
l 155	UNDER US 136 1 MI S OF TAZEWELL CO LINE	BRIDGE DECK OVERLAY BRIDGE DECK REPAIRS BRIDGE REPAIR	\$600,000	LOGAN	2	2020-2024		
	PRESERVATION PROJECT							
US 24	QUINCY MEMORIAL BRIDGE AT MISSISSIPPI RIVER	BRIDGE PAINTING BRIDGE DECK OVERLAY	\$3,300,000	ADAMS	2	2020-2024		
	ILLINOIS LEAD AGENCY; MISSOURI AND ILLINOIS WILL SHA PRESERVATION PROJECT	RE COST EQUALLY.						
US 24	QUINCY MEMORIAL BRIDGE AT MISSISSIPPI RIVER	P.E. (CONSULTANT PLANS)	\$6,000,000	ADAMS	6	2020-2024		
	ILLINOIS LEAD AGENCY; MISSOURI AND ILLINOIS WILL SHA	RE COST EQUALLY.						
US 24	MISSISSIPPI RIVER BRIDGES: QUINCY MEMORIAL, QUINCY BAYVIEW, & KEOKUK	BRIDGE CLEANING	\$100,000	ADAMS HANCOCK	4	2019		
	ILLINOIS LEAD AGENCY; IOWA AND ILLINOIS WILL SHARE COST EQUALLY. ILLINOIS LEAD AGENCY; MISSOURI AND ILLINOIS WILL SHARE COST EQUALLY. PRESERVATION PROJECT							
US 24	MISSISSIPPI RIVER BRIDGES: QUINCY MEMORIAL, QUINCY BAYVIEW, & KEOKUK	BRIDGE CLEANING	\$400,000	ADAMS HANCOCK	4	2020-2024		
	ILLINOIS LEAD AGENCY; IOWA AND ILLINOIS WILL SHARE COST EQUALLY. ILLINOIS LEAD AGENCY; MISSOURI AND ILLINOIS WILL SHARE COST EQUALLY. PRESERVATION PROJECT							

									MY	P Years
Route/Street		Loca	ation			Improvements	Est. Cost	County	Past	Current
US 24 ILL 57 3RD ST 4TH ST BROADWAY ST MAINE ST	US 24: MISSI GARDNER P. BROADWAY Miles = 4.22	ARK DR &	ILL 57: YOF			RESURFACING ADA IMPROVEMENTS	\$4,500,000	ADAMS	2	2020-2024
Roadway InformationMilesRoughness(1.94NOT ACCEPT,0.27NOT ACCEPT,1.83ACCEPTAB0.18NOT ACCEPT,	ABLE 0.15 ABLE 0.18 LE 0.12	AADT 5,858 4,483 6,258 5,150	Truck Pct 9.7 11.3 12.5 14.1	NHS Y Y Y Y						
US 24 US 67	US 24: 0.6 MI E OF OLD US 24 TO 0.1 MI W OF CEDAR ST IN RUSHVILLE & US 67: LAFAYETTE RD IN RUSHVILLE TO SCL Miles = 0.71			CEDAR	RESURFACING ADA IMPROVEMENTS	\$550,000	SCHUYLER	3	2020-2024	
Roadway Information Miles Roughness(0.44 NOT ACCEPT, 0.27 NOT ACCEPT,	ABLE 0.19	AADT 3,974 4,519	<u>Truck Pct</u> 12.2 6.1	NHS Y Y						
US 24 A	QUINCY BAY	VIEW BRI	DGE AT MIS	SISSIPPI RI	VER	P.E. (BRIDGE INSPECTION)	\$1,500,000	ADAMS	1	2020-2024
	ILLINOIS LE	EAD AGENC	Y; MISSOURI	AND ILLINOIS	WILL SHA	RE COST EQUALLY.				
US 24 A	QUINCY BAY	VIEW BRI	DGE AT MIS	SISSIPPI RI	VER	BRIDGE DECK SEALING	\$60,000	ADAMS	2	2020-2024
		EAD AGENC	,	AND ILLINOIS	WILL SHA	RE COST EQUALLY.				

											MY	P Years
Rout	e/Street		Loca	ation			Improvements	Est. Cost	County	I	Past	Current
US 51		DITCH 0.9 N	/I N OF ILL [·]	16		·	CULVERT (NEW)	\$600,000	CHRISTIAN		8	2019
US 51 ILL 16		PINE ST IN Miles = 3.62		HELBY CO	LINE		RESURFACING ADA IMPROVEMENTS	\$1,800,000	CHRISTIAN		4	2020-2024
Roadway Miles 3.62	/ Information Roughness(IF ACCEPTABL		AADT 4,524	Truck Pct 14.7	t <u>NHS</u> Y							
US 54 ILL 106		US 54: 0.1 M GROVE ST PITTSFIELD Miles = 1.77	& ILL 106: U)				RESURFACING ADA IMPROVEMENTS	\$2,200,000	PIKE		4	2020-2024
Roadway <u>Miles</u> 1.70 0.07	/ Information Roughness(II NOT ACCEPTA GOOD		AADT 7,113 3,650	<u>Truck Pct</u> 14.1 4.9	t <u>NHS</u> Y N							
US 54 ILL 106		AT ILL 106 (PITTSFIELD		ST / WASHII	NGTON S	T) IN	INTERSECTION IMPROVEMENT	\$100,000	PIKE		2	2020-2024
US 54 ILL 106		AT ILL 106 (MADISON S					TRAF SIGNAL REPLACEMENT ADA IMPROVEMENTS LIGHTING	\$600,000	PIKE		1	2020-2024
US 54		MISSISSIPF	N RIVER BR	IDGE AT LO	OUISIANA	MISSOURI	BRIDGE REPLACEMENT	\$16,000,000	PIKE		3	2019
		MISSOUR		CY; ILLINOIS	S' SHARE OI	F THE COST.	TIGER GRANT FOR THIS PROJECT.					
								Structure Inform AADT Tru 3,100	ation Ick Pct Str Number 19 0759900	NHS Y	Rat	ing L

						MYP	Years
Route/Street	Location	Improvements	Est. Cost	County		Past 0	Current
US 67	BLUFFS DITCH 1.8 MI NW OF ILL 100	BRIDGE REPLACEMENT	\$2,300,000	SCHUYLER		2 20	20-2024
			Structure Information AADT Truck P 4,050 10		NHS Y	Ratin 4	9
US 67 ILL 100	ILLINOIS RIVER BRIDGE AT BEARDSTOWN Miles = 1.41	BRIDGE REPLACEMENT NEW CONSTRUCTION	\$62,000,000	SCHUYLER CASS		2 20	20-2024
	ILLINOIS MAJOR BRIDGE PROGRAM PROJECT.			-			_
			AADT Truck P		NHS	Ratin	g
			6,500 18	0090001	Y	5	
US 67 ILL 100	ILLINOIS RIVER BRIDGE AT BEARDSTOWN	P.E. (CONSULTANT PLANS)	\$3,000,000	SCHUYLER CASS		2	2019
	ILLINOIS MAJOR BRIDGE PROGRAM PROJECT.						
US 67 ILL 100	ILLINOIS RIVER BRIDGE AT BEARDSTOWN	ARCHAEOLOGICAL SURVEY	\$100,000	SCHUYLER CASS		2 20	20-2024
	ILLINOIS MAJOR BRIDGE PROGRAM PROJECT.						
US 67 ILL 100	ILLINOIS RIVER BRIDGE AT BEARDSTOWN	LAND ACQUISITION	\$1,000,000	SCHUYLER CASS		2 20	20-2024
	ILLINOIS MAJOR BRIDGE PROGRAM PROJECT.						
US 67 ILL 100	ILLINOIS RIVER BRIDGE AT BEARDSTOWN	UTILITY ADJUSTMENT	\$500,000	SCHUYLER CASS		2 20	20-2024
	ILLINOIS MAJOR BRIDGE PROGRAM PROJECT.						
US 67 ILL 100	ILLINOIS RIVER BRIDGE AT BEARDSTOWN	CONSTRUCTION ENGINEERING	\$3,000,000	SCHUYLER CASS		2 20	20-2024
	ILLINOIS MAJOR BRIDGE PROGRAM PROJECT.						

									MY	P Years
Rout	te/Street		Loca	tion		Improvements	Est. Cost	County	Past	Current
US 136		MISSISSIPP	I RIVER BRI	DGE AT KEOKUK		BRIDGE DECK OVERLAY	\$10,000,000	HANCOCK	4	2020-2024
			EAD AGENCY ATION PROJE	Y; IOWA AND ILLINOIS V ECT	WILL SHARE CO	ST EQUALLY.				
US 136 ILL 78 ILL 97		CHARLOTTE	E AVE; ILL 9	BRIDGE TO E OF 7: US 136 TO S MCK IM RR (ALL IN HAVA		RESURFACING ADA IMPROVEMENTS	\$1,700,000	MASON	4	2020-2024
Roadway <u>Miles</u> 1.12 0.92 0.09	y Information Roughness(IR NOT ACCEPTAR ACCEPTABLE ACCEPTABLE	BLE 0.16 E 0.16	AADT 6,669 3,272 3,850	Truck PctNHS11.6Y11.1N7.5N						
US 136		0.5 MI W OF Miles = 4.87	I-155 TO W	OF UNION RD		RESURFACING SHOULDER RECONSTRUCTION	\$3,900,000	LOGAN	4	2020-2024
US 136		W OF UNIOI Miles = 5.56	N RD TO MC	LEAN CO LINE		RESURFACING	\$2,400,000	LOGAN	2	2020-2024
Roadway Miles 5.56	y Information Roughness(IR ACCEPTABLE		AADT 2,093	Truck Pct NHS 28.9 Y						
US 136				(2 MI E OF UNION R / OF MCLEAN CO LII		BRIDGE PAINTING BRIDGE JOINT REPAIR RIP RAP	\$100,000	LOGAN	2	2020-2024
		PRESERV	ATION PROJE	CT						
ILL 4		0.3 MI S OF LINE Miles = 4.51	ILL 104 IN A	UBURN TO MACOUF	PIN CO	RESURFACING ADA IMPROVEMENTS	\$2,000,000	SANGAMON	5	2019
Roadway Miles 4.51	y Information Roughness(IR ACCEPTABLE		AADT 6,539	Truck Pct NHS 7.7 N						

					MY	P Years
Route/Street	Location	Improvements	Est. Cost	County	Past	Current
ILL 4	AT W DIVERNON RD S OF AUBURN	INTERSECTION RECONSTN	\$700,000	SANGAMON	8	2019
ILL 4	SANGAMON CO LINE TO N OF GEORGE ST IN VIRDEN Miles = 1.97	RESURFACING ADA IMPROVEMENTS PARKING IMPROVEMENT	\$1,700,000	MACOUPIN	7	2019
Roadway Information Miles Roughness(1.97 ACCEPTAB						
ILL 10 CHESTNUT ST	ILL 29 IN MASON CITY TO 0.1 MI E OF LOGAN CO LINE Miles = 6.28	RESURFACING ADA IMPROVEMENTS	\$2,800,000	LOGAN MASON	6	2020-2024
Roadway InformationMilesRoughness(0.13NOT ACCEPT6.15NOT ACCEPT	ABLE 0.21 1,550 14.8 N					
ILL 10 CHESTNUT ST	ILL 29 IN MASON CITY TO 0.1 MI E OF LOGAN CO LINE	LAND ACQUISITION	\$150,000	LOGAN MASON	1	2019
ILL 10	0.1 MI E OF MASON CO LINE TO 2.5 MI E OF NEW HOLLAND Miles = 4.35	RESURFACING ADA IMPROVEMENTS	\$1,600,000	LOGAN	6	2020-2024
Roadway Information Miles Roughness(4.35 NOT ACCEPT						
ILL 10	DITCH 0.8 MI E OF MASON CO LINE	CULVERT (NEW)	\$600,000	LOGAN	8	2020-2024

					Γ	MYP Years
Route/Street	Location	Improvements	Est. Cost	County	ļ	Past Current
ILL 10 ILL 121 I 55 BUS KEOKUK ST	ELM ST TO NW OF KICKAPOO ST IN LINCOLN Miles = 0.95	RESURFACING ADA IMPROVEMENTS	\$1,000,000	LOGAN		2 2020-2024
Miles Roughness(IF 0.95 NOT ACCEPTA						
ILL 16	PIASA CREEK 0.2 MI W OF PIASA	BRIDGE REPLACEMENT	\$1,600,000	MACOUPIN		9 2020-2024
			Structure InformatioADTTruck F2,6508		NHS Y	Rating 5
ILL 16	PIASA CREEK TRIB 3.2 MI W OF SHIPMAN	CULVERT (NEW)	\$500,000	MACOUPIN		9 2020-2024
ILL 16	PIASA CREEK 3.1 MI W OF SHIPMAN	BRIDGE REPLACEMENT	\$1,500,000	MACOUPIN		9 2020-2024
			Structure Informatio AADT Truck F 1,950 3		NHS Y	Rating 5
ILL 16	ROSE LN IN SHIPMAN TO 0.3 MI W OF ILL 159 Miles = 4.23	RESURFACING BRIDGE REPLACEMENT CULVERT (NEW) CULVERT EXTENSION	\$5,000,000	MACOUPIN		2 2020-2024
Roadway Information Miles Roughness(IF 4.23 NOT ACCEPTA			Structure Informatio ADT Truck F 2,100 3		NHS Y	Rating 5

				MYP Years
Route/Street	Location	Improvements	Est. Cost County	Past Current
ILL 16 ILL 127	ILL 16: N OF SEWARD ST TO ROUNTREE ST; ILL 127: SCHOOL ST TO S OF HILLTOP DR IN HILLSBORO	ADA IMPROVEMENTS	\$400,000 MONTGOMERY	1 2020-2024
ILL 16	S FORK SANGAMON RIVER 2.4 MI E OF ELM ST IN NOKOMIS	BRIDGE REPLACEMENT	\$1,400,000 MONTGOMERY	11 2020-2024
			Structure Information	
			AADT Truck Pct Str Number 1,550 11 0680016	<u>NHS Rating</u> Y 5
ILL 16	SANGAMON CREEK AT WCL OF OHLMAN	BRIDGE REPLACEMENT	\$1,400,000 MONTGOMERY	11 2020-2024
			Structure InformationAADTTruck PctStr Number1,600150680017	NHS Rating Y 5
ILL 16	DITCH 0.3 MI NE OF MONTGOMERY CO LINE	CULVERT (NEW)	\$950,000 CHRISTIAN	10 2020-2024
ILL 29	MENARD CO LINE TO N OF FISHER RD S OF CANTRALL Miles = 3.07	RESURFACING ADA IMPROVEMENTS	\$3,000,000 SANGAMON	7 2020-2024
	ion ness(IRI) Rutting AADT Truck Pct NHS PTABLE 0.19 7,242 5.9 N			
ILL 29 J DAVID JONES PK	MENARD CO LINE TO ANDREW RD	LAND ACQUISITION	\$900,000 SANGAMON	5 2020-2024
ILL 29 J DAVID JONES PK	MENARD CO LINE TO ANDREW RD	UTILITY ADJUSTMENT	\$300,000 SANGAMON	5 2020-2024

										MY	P Years
Rout	e/Street		Loca	ation			Improvements	Est. Cost	County	Past	Current
ILL 29		N OF FISHER ANDREW RD Miles = 2.60				OF	RESURFACING INTERSECTION IMPROVEMENT LEFT TURN LANES SHOULDER RECONSTRUCTION MILLED RUMBLE STRIP	\$4,250,000	SANGAMON	9	2020-2024
Roadway <u>Miles</u> 2.60	/ Information Roughness(IR ACCEPTABLE		AADT 6,595	Truck Pct 5.5	NHS N						
ILL 29 DIRKSEN		0.2 MI S OF C GRAND AVE Miles = 1.07			.1 MI S OF S	6	RESURFACING	\$1,330,000	SANGAMON	3	2020-2024
Miles	Information Roughness(IR		AADT	Truck Pct							
0.88	ACCEPTABLE		19,028	4.9	Y						
0.11	ACCEPTABLE	0.12	14,400	5.8	Y						
ILL 29		S OF VELMA MAGNOLIA S Miles = 10.63			E TO N OF.		RESURFACING	\$5,000,000	CHRISTIAN	1	2020-2024
Roadway	/Information										
<u>Miles</u> 10.08	Roughness(IR ACCEPTABLE		AADT	Truck Pct 11.9	<u>NHS</u> Y						
			4,242								
0.55	ACCEPTABLE	0.19	4,050	13.0	Y						
ILL 29		N OF MAGNO PANA Miles = 1.85	DLIA ST TO) US 51 (E J	ACKSON ST	「) IN	RESURFACING ADA IMPROVEMENTS	\$1,200,000	CHRISTIAN	4	2020-2024
Roadway	/Information										
Miles	Roughness(IR		AADT	Truck Pct							
1.27	NOT ACCEPTAB		4,588	13.7	Y						
0.58	ACCEPTABLE	0.16	3,666	11.1	Ν						

					M	P Years
Route/Street	Location	Improvements	Est. Cost	County	Pas	t Current
ILL 54	S OF 700TH ST TO S OF ILL 121 Miles = 1.58	RESURFACING	\$700,000	LOGAN	5	2020-2024
Roadway Information Miles Roughness(I 1.58 NOT ACCEPTA						
ILL 54 MCDONALD ST	AT MCDONALD ST SE OF MT PULASKI	INTERSECTION IMPROVEMENT LEFT TURN LANES RIGHT TURN LANE	\$500,000	LOGAN	8	2020-2024
ILL 54	WOLF CREEK 1.6 MI E OF BARCLAY Miles = 0.27	CULVERT REPLACEMENT VERTICAL REALIGNMENT	\$3,000,000	SANGAMON	14	2020-2024
			Structure InformatioAADTTruck F2,90019			ating OTH
ILL 57 ILL 57 A YORK ST (GRR)	ILL 57 (3RD ST): MAINE ST IN QUINCY TO S OF MARBLEHEAD & YORK ST: W OF 4TH ST TO 3RD ST Miles = 7.23	RESURFACING ADA IMPROVEMENTS	\$4,300,000	ADAMS	15	2020-2024
Roadway InformationMilesRoughness(I2.68NOT ACCEPTA4.47NOT ACCEPTA0.08NOT ACCEPTA	BLE 0.31 6,246 21.7 Y BLE 0.34 4,296 24.5 Y					

						MYP Years
Route/Street	Location	Improvements	Est. Cost	County		Past Current
ILL 57	PAYSON AVE 0.5 MI S OF US 24 IN QUINCY	BRIDGE NEW DECK BRIDGE REPAIR	\$1,800,000	ADAMS		15 2020-2024
			Structure InformationADTTruck P7,25021		NHS Y	Rating 4
ILL 57	CURTIS CREEK 1.6 MI S OF US 24 IN QUINCY	BRIDGE NEW DECK BRIDGE REHABILITATION BRIDGE APPROACH ROADWAY	\$550,000	ADAMS		8 2020-2024
			Structure InformationAADTTruck P4,75026		NHS Y	Rating 5
ILL 57	MILL CREEK AT MARBLEHEAD	BRIDGE DECK REPAIRS BRIDGE JOINT REPAIR BRIDGE DECK WATERPROOFING	\$250,000	ADAMS		4 2020-2024
	PRESERVATION PROJECT					
ILL 96	SHERIDAN CREEK 0.9 MI S OF NAUVOO	BRIDGE REPLACEMENT	\$2,300,000	HANCOCK		3 2020-2024
			Structure InformationAADTTruck P1,2503		NHS N	Rating 5
ILL 96	DITCH 1 MI N OF KOCHS LN N OF QUINCY	CULVERT (NEW)	\$600,000	ADAMS		7 2020-2024
ILL 96	N OF KOCHS LN TO S OF ALDO BLVD IN QUINCY Miles = 2.67	RESURFACING ADA IMPROVEMENTS	\$2,100,000	ADAMS		4 2020-2024
Roadway InformationMilesRoughnes2.67NOT ACCEF	ss(IRI) Rutting AADT Truck Pct NHS					

						MY	P Years
Route/S	Street	Location	Improvements	Est. Cost	County	Pas	t Current
ILL 97		N OF WARING RD S OF ATTERBERRY TO C&IM RR N OF PETERSBURG Miles = 3.25	RESURFACING	\$1,300,000	MENARD	2	2020-2024
Roadway In Miles 3.25 No	nformation Roughness(IF OT ACCEPTA						
ILL 97 ILL 123		ILL 97: AT DITCH 0.1 MI S OF LINCOLN TRAIL RD & KELLY ST N OF PETERSBURG TO C&IM RR; ILL 123: VILLAGE GREEN RD (W INT) TO 0.7 MI E	NEW SHOULDERS	\$500,000	MENARD	2	2020-2024
ILL 97 ILL 123		ILL 97: C&IM RR N OF PETERSBURG TO 0.1 MI N OF LAKE PETERSBURG RD & ILL 123: ILL 97 TO SANGAMON RIVER BRIDGE E OF PETERSBURG Miles = 2.90	RESURFACING INTERSECTION RECONSTN BRIDGE JOINT REPAIR CULVERT EXTENSION CULVERT REMOVAL ADA IMPROVEMENTS	\$5,200,000	MENARD	9	2020-2024
-	nformation Roughness(IF OT ACCEPTA OT ACCEPTA	BLE 0.17 4,694 6.5 N					
ILL 97 ILL 123		N OF WARING RD S OF ATTERBERRY TO 0.1 MI N OF LAKE PETERSBURG RD	UTILITY ADJUSTMENT	\$250,000	MENARD	3	2020-2024
ILL 97 ILL 125 JEFFERSON	NST	0.5 MI W OF ILL 97/125 JCT TO 0.1 MI W OF ILL 4 IN SPRINGFIELD	ARCHAEOLOGICAL SURVEY	\$150,000	SANGAMON	1	2019

													MY	P Years
Rou	ite/Street		L	.ocat	ion			Improvements	Est. C	ost	County		Past	Current
ILL 100 ILL 106		ILLINOIS F				RENCE M PROJEC	т.	BRIDGE REHABILITATION BRIDGE PAINTING BRIDGE DECK OVERLAY MISCELLANEOUS	\$14,000),000	SCOTT		3	2020-2024
									Structure Ir AADT 1,500	n formatio Truck P 7		NHS N	Rat 2	
ILL 100 ILL 106		ILLINOIS F	RIVER BR	IDGE	AT FLOF	RENCE		P.E. (PHASE II) P.E. (CONSULTANT PLANS)	\$650),000	SCOTT		3	2019
		ILLINOIS	S MAJOR B	RIDGE	PROGRA	M PROJEC	Т.							
ILL 100 ILL 106		ILLINOIS F	RIVER BR	IDGE	AT FLOF	RENCE		CONSTRUCTION ENGINEERING	\$700),000	SCOTT		3	2020-2024
		ILLINOI	S MAJOR B	RIDGE	PROGRA	M PROJEC	Т.							
ILL 104		14TH ST II Miles = 4.0		′ то с).4 MI E ()F I-172		RESURFACING ADA IMPROVEMENTS	\$7,500),000	ADAMS		2	2020-2024
	ay Information						1							
<u>Miles</u> 3.79	Roughness(I ACCEPTABL				Truck Po 5.3	t <u>NHS</u> Y								
0.21	ACCEPTABL	.E 0.16	6 11,7	700	9.0	Ν								
ILL 104		WAVERLY OF WOOD Miles = 0.7	S CREEK		RDON H	ILL RD TC	0.2 MI E	RESURFACING SHOULDER RECONSTRUCTION MILLED RUMBLE STRIP	\$1,500),000	MORGAN		2	2020-2024
Roadwa Miles 0.74	ay Information Roughness(I NOT ACCEPTA				Truck Po 7.4	t <u>NHS</u> N								
ILL 104		WAVERLY OF WOOD			RDON H	ILL RD TC	0.2 MI E	LAND ACQUISITION	\$200),000	MORGAN		2	2020-2024

						MY	P Years
Rou	te/Street	Location	Improvements	Est. Cost	County	Past	Current
ILL 104		WAVERLY LAKE RD / GORDON HILL RD TO 0.2 MI E OF WOODS CREEK	UTILITY ADJUSTMENT	\$100,000	MORGAN	2	2020-2024
ILL 104		DITCH 1.9 MI W OF ILL 4	CULVERT REPLACEMENT	\$500,000	SANGAMON	2	2020-2024
ILL 108		2 MI TO 2.3 MI E OF ILL 111 & 0.7 MI W OF CARLINVILLE TO WCL OF CARLINVILLE Miles = 0.97	RESURFACING SHOULDER RECONSTRUCTION DRAINAGE STORM SEWER REPAIR GUARDRAIL	\$1,200,000	MACOUPIN	5	2020-2024
Roadwa <u>Miles</u> 0.30 0.67	y Information Roughness(GOOD NOT ACCEPT/	0.09 1,850 5.4 N					
ILL 108		2 MI TO 2.3 MI E OF ILL 111 & 0.7 MI W OF CARLINVILLE TO WCL OF CARLINVILLE	LAND ACQUISITION	\$200,000	MACOUPIN	2	2020-2024
ILL 108		2 MI TO 2.3 MI E OF ILL 111 & 0.7 MI W OF CARLINVILLE TO WCL OF CARLINVILLE	UTILITY ADJUSTMENT	\$100,000	MACOUPIN	2	2020-2024
ILL 110 ILL 336 ILL 94		0.8 MI N OF WEST POINT RD TO ADAMS CO LINE Miles = 5.76	MICROSURFACING 1 PASS GRINDING FOG SEAL	\$1,200,000	HANCOCK	1	2020-2024
		PRESERVATION PROJECT					
ILL 110 ILL 336		HANCOCK CO LINE TO S OF ILL 61 AT MENDON Miles = 9.98	CAPE SEAL GRINDING FOG SEAL	\$2,600,000	ADAMS	1	2019
		PRESERVATION PROJECT					

						MYP Years
Route/Street	Location	Improvements	Est. Cost	County		Past Current
ILL 111 ILL 267	LITTLE PIASA CREEK 4 MI S OF ILL 16	BRIDGE REPLACEMENT	\$1,600,000	MACOUPIN		21 2020-2024
			Structure Information ADT Truck F 4,450 23		NHS Y	Rating 5
ILL 111 ILL 267	PIASA CREEK 0.2 MI S OF ILL 16	BRIDGE REPLACEMENT	\$1,700,000	MACOUPIN		21 2020-2024
			Structure Informatio ADT Truck F 4,400 12	Pct Str Number	NHS Y	Rating 5
ILL 111 ILL 267	LITTLE PIASA CREEK 3.7 MI S OF ILL 16	BRIDGE REPLACEMENT	\$1,600,000	MACOUPIN		21 2020-2024
			Structure InformatioADTTruck F4,45023		NHS Y	Rating 5
ILL 121	UNDER ILL 54 AT SCL OF MT PULASKI	BRIDGE NEW DECK BRIDGE SUPERSTRUCTURE	\$2,500,000	LOGAN		11 2020-2024
			Structure Information		NHS N	Rating 5
ILL 121 MCDONALD ST	AT MCDONALD ST SE OF MT PULASKI	INTERSECTION IMPROVEMENT LEFT TURN LANES RIGHT TURN LANE	\$1,000,000	LOGAN		8 2020-2024
ILL 121 MCDONALD ST	AT MCDONALD ST SE OF MT PULASKI	LAND ACQUISITION	\$200,000	LOGAN		6 2020-2024

					Ν	AYP Years
Route/Street	Location	Improvements	Est. Cost	County	Pa	ast Current
ILL 121 MCDONALD ST	AT MCDONALD ST SE OF MT PULASKI	UTILITY ADJUSTMENT	\$100,000	LOGAN	5	2020-202
ILL 121	0.1 MI S OF IC RR IN MT PULASKI TO ILL 54 Miles = 0.60	RESURFACING SHOULDER RECONSTRUCTION MILLED RUMBLE STRIP	\$500,000	LOGAN	2	2020-202
Roadway Information Miles Roughness 0.60 ACCEPTAE	(IRI) Rutting AADT Truck Pct NHS BLE 0.18 3,500 27.1 Y					
ILL 123	RICHLAND CREEK 0.6 MI N OF ILL 125 Miles = 0.18	BRIDGE REPLACEMENT VERTICAL REALIGNMENT	\$1,600,000	SANGAMON	13	3 2020-2024
			Structure Information			
			AADT Truck 1,150 11		NHS I N	Rating 5
ILL 123	DITCH 0.1 MI E OF ILL 29	CULVERT REPLACEMENT	\$600,000	SANGAMON	8	2020-202
			Structure Information			
			AADT Truck 2,650 7		NHS I N	Rating OTH
ILL 123	DITCH 0.3 MI E OF ILL 29	CULVERT REPLACEMENT	\$500,000	SANGAMON	2	2020-202
ILL 123	FANCY CREEK 2.7 MI E OF ILL 29	BRIDGE REPLACEMENT	\$2,200,000	SANGAMON	8	2020-202
			Structure Information	Pct Str Number	NHS I	Rating 5

					MY	P Years
Route/Street	Location	Improvements	Est. Cost	County	Past	Current
ILL 125 ILL 97	ECL OF PLEASANT PLAINS TO E OF ILL 97 INT Miles = 6.95	RESURFACING SHOULDER RECONSTRUCTION VERTICAL REALIGNMENT INTERSECTION RECONSTN CULVERT EXTENSION	\$8,750,000	SANGAMON	9	2019
Roadway InformationMilesRoughness(IF6.95ACCEPTABL						
ILL 125	RICHLAND CREEK 0.1 MI E OF PLEASANT PLAINS	BRIDGE PAINTING	\$50,000	SANGAMON	1	2019
	PRESERVATION PROJECT					
ILL 138	ILL 4 TO 8TH ST IN BENLD Miles = 0.76	RESURFACING ADA IMPROVEMENTS	\$900,000	MACOUPIN	6	2020-2024
Roadway InformationMilesRoughness(IF0.76ACCEPTABL						
ILL 159	AT ALTON ST IN BUNKER HILL	DRAINAGE	\$100,000	MACOUPIN	6	2020-2024
DIRKSEN PKWY	0.1 MI N OF STEVENSON DR TO 0.1 MI S OF S GRAND AVE IN SPRINGFIELD Miles = 1.88	RESURFACING ADA IMPROVEMENTS	\$2,800,000	SANGAMON	3	2020-2024
Roadway Information Miles Roughness(IF 1.88 ACCEPTABL	RI) Rutting AADT Truck Pct NHS E 0.12 12,934 8.7 Y					
MACARTHUR BLVD	AT ASH ST IN SPRINGFIELD	INTERSECTION IMPROVEMENT ADA IMPROVEMENTS	\$700,000	SANGAMON	10	2020-2024

										M	P Years
Route/St	treet		Loca	ation			Improvements	Est. Cost	County	Pas	t Current
MACARTHUR	BLVD	AT LAUREL S	ST IN SPRII	NGFIELD			INTERSECTION RECONSTN ADA IMPROVEMENTS	\$1,300,000	SANGAMON	5	2020-2024
MCDONALD S		ILL 54 TO ILL Miles = 0.32	. 121 IN MT	PULASKI			RESURFACING	\$150,000	LOGAN	8	2020-2024
	ormation Roughness(IRI) T ACCEPTABL		AADT 1,300	Truck Pct 22.3	<u>NHS</u> N						
OLD ILL 4		ILL 4 N OF A RD N OF THA Miles = 0.67		RD TO ILL 4	S OF AC	KERMAN	BASE BIT SURFACE TREATMENT-A2	\$150,000	SANGAMON	1	2019
STEVENSON E LAKE SHOF DIRKSEN PKV	RE DR WY	STEVENSON SPAULDING SPRINGFIEL D.1 MI N IN S Miles = 2.41	BRIDGE 0.3 D; DIRKSEI	3 MI E OF I-! N PKWY: ST	55 IN		RESURFACING ADA IMPROVEMENTS SIDEWALKS	\$3,300,000	SANGAMON	3	2020-2024
1.97 A	ormation Roughness(IRI) ACCEPTABLE ACCEPTABLE	Rutting 0.14 0.11	AADT 18,807 17,600	Truck Pct 8.5 2.2	<u>NHS</u> Y N						
VARIOUS		PAVEMENT F	PRESERVA	TION			MICROSURFACING 1 PASS GRINDING	\$4,800,000	DISTRICT-WIDE	1	2020-2024
VARIOUS		BRIDGE DEC	K SEALING	3			BRIDGE DECK SEALING	\$500,000	VARIOUS	4	2019
		PRESERVA	TION PROJE	ECT							
VARIOUS		BRIDGE DEC	K SEALING	3			BRIDGE DECK SEALING	\$500,000	VARIOUS	4	2020-2024
		PRESERVA	TION PROJE	ECT							

					M	P Years
Route/Street	Location	Improvements	Est. Cost	County	Pas	t Current
VARIOUS	VARIOUS LOCATIONS GUARDRAIL REPAIRS	GUARDRAIL	\$280,000	VARIOUS	2	2019
VARIOUS	VARIOUS LOCATIONS GUARDRAIL REPAIRS	GUARDRAIL	\$280,000	VARIOUS	2	2020-2024
VARIOUS	HIGHWAY SAFETY IMPROVEMENT PROGRAM PROJECTS	SAFETY IMPROVEMENTS	\$3,798,000	DISTRICT-WIDE	8	2019
VARIOUS	HIGHWAY SAFETY IMPROVEMENT PROGRAM PROJECTS	SAFETY IMPROVEMENTS	\$19,505,000	DISTRICT-WIDE	6	2020-2024
VARIOUS	DISTRICT MISCELLANEOUS	MISCELLANEOUS PROJECTS	\$500,000	DISTRICT-WIDE	5	2019
VARIOUS	DISTRICT MISCELLANEOUS	MISCELLANEOUS PROJECTS	\$1,000,000	DISTRICT-WIDE	5	2020-2024
VARIOUS	UTILITY ADJUSTMENTS	UTILITY ADJUSTMENT	\$453,000	DISTRICT-WIDE	5	2019
VARIOUS	UTILITY ADJUSTMENTS	UTILITY ADJUSTMENT	\$838,000	DISTRICT-WIDE	5	2020-2024
VARIOUS	MISCELLANEOUS LAND ACQUISITION	LAND ACQUISITION	\$500,000	DISTRICT-WIDE	5	2019
VARIOUS	MISCELLANEOUS LAND ACQUISITION	LAND ACQUISITION	\$1,000,000	DISTRICT-WIDE	4	2020-2024

					MY	P Years
Route/Street	Location	Improvements	Est. Cost	County	Past	Current
VARIOUS	PRE-LAND ACQUISITION ACTIVITY	PRE-ACQUISITION ACTIVITY	\$200,000	DISTRICT-WIDE	4	2019
VARIOUS	PRE-LAND ACQUISITION ACTIVITY	PRE-ACQUISITION ACTIVITY	\$400,000	DISTRICT-WIDE	3	2020-2024
VARIOUS	POST-LAND ACQUISITION ACTIVITY	POST-ACQUISITION ACTIVITY	\$200,000	DISTRICT-WIDE	4	2019
VARIOUS	POST-LAND ACQUISITION ACTIVITY	POST-ACQUISITION ACTIVITY	\$400,000	DISTRICT-WIDE	4	2020-2024
VARIOUS	LAND ACQUISITION SURVEYS	P.E. (ROW) P.E. SURVEYS (ROW)	\$300,000	DISTRICT-WIDE	5	2020-2024
VARIOUS	DESIGN SURVEYS	P.E. SURVEYS (PHASE I) P.E. SURVEYS (PHASE II)	\$300,000	DISTRICT-WIDE	5	2020-2024
VARIOUS	SOIL BORINGS	P.E. SOILS (PHASE I) P.E. SOILS (PHASE II)	\$200,000	DISTRICT-WIDE	6	2019
VARIOUS	ON-CALL ENGINEERING	PRELIMINARY ENGINEERING P.E. (CONSULTANT PLANS)	\$500,000	DISTRICT-WIDE	6	2019
VARIOUS	ON-CALL ENGINEERING	PRELIMINARY ENGINEERING P.E. (CONSULTANT PLANS)	\$1,000,000	DISTRICT-WIDE	5	2020-2024
VARIOUS	CHANGE ORDER RESERVE	CHANGE ORDERS	\$819,000	DISTRICT-WIDE	3	2019

DISTRICT 6

FY 2019-2022

PROPOSED LOCAL PROJECTS

					M	P Years
Route/Street	Location	Improvements	Est. Cost	County	Pas	t Current
5TH ST 1550TH ST	LINCOLN QUARRY RD TO I-55 Miles = 2.44	RECONSTRUCTION	\$2,500,000	LOGAN	2	2020-2024
5TH ST 1550TH ST	LINCOLN QUARRY RD TO I-55	CONSTRUCTION ENGINEERING	\$160,000	LOGAN	2	2020-2024
8TH ST	AT SPRING CREEK 0.3 MI N OF VETERANS PKWY	BRIDGE REPLACEMENT	\$1,000,000	SANGAMON	3	2020-2024
	ILLINOIS MAJOR BRIDGE PROGRAM LOCAL PROJECT; CON	TINGENT UPON LOCAL AGENCY PROVIDING M	ATCHING FUNDS.			
8TH ST	AT SPRING CREEK 0.3 MI N OF VETERANS PKWY	CONSTRUCTION ENGINEERING	\$120,000	SANGAMON	3	2020-2024
	ILLINOIS MAJOR BRIDGE PROGRAM LOCAL PROJECT; CON	TINGENT UPON LOCAL AGENCY PROVIDING M	ATCHING FUNDS.			
ARCHER ELEVATOR RD	0.1 MI S OF ILES AVE TO WABASH AVE Miles = 0.95	RECONSTRUCTION	\$4,500,000	SANGAMON	1	2020-2024
ARCHER ELEVATOR RD	0.1 MI S OF ILES AVE TO WABASH AVE	CONSTRUCTION ENGINEERING	\$100,000	SANGAMON	1	2020-2024
CH 2 PEA RIDGE RD	US 24 TO ILL 99 Miles = 10.82	BIT SURFACE TREATMENT-A1	\$141,000	BROWN	3	2019
CH 3 CH 11	CH 3: US 24 TO 1400 E ST & 1400 E ST TO 1600 E ST; CH 11: 825 N AVE TO ILL 99 Miles = 10.90	RESURFACING	\$158,000	BROWN	2	2020-2024
CH 3 CH 12 LAGRANGE RD	1600 E TO ECL OF VERSAILLES Miles = 12.78	BIT SURFACE TREATMENT-A1	\$211,000	BROWN	1	2020-2024

					MY	P Years	
Route/Street	Location	Improvements	Est. Cost	County	Past	Current	
CH 4 NEWMANSVILLE RD	AT COX CREEK 1.5 MI SW OF NEWMANSVILLE	P.E. (PHASE I) P.E. (PHASE II)	\$40,000	CASS	1	2019	
CH 4 NEWMANSVILLE RD	AT COX CREEK 1.5 MI SW OF NEWMANSVILLE	BRIDGE REPLACEMENT	\$400,000	CASS	1	2020-2024	
CH 4 NEWMANSVILLE RD	AT COX CREEK 1.5 MI SW OF NEWMANSVILLE	CONSTRUCTION ENGINEERING	\$32,000	CASS	1	2020-2024	
CH 4 EL DARA RD	AT KISER CREEK 2.8 MI SE OF BARRY	BRIDGE REPLACEMENT	\$1,198,000	PIKE	5	2019	
	ILLINOIS MAJOR BRIDGE PROGRAM LOCAL PROJECT; CON	ITINGENT UPON LOCAL AGENCY PROVIDING M/	ATCHING FUNDS.				
CH 4 EL DARA RD	AT KISER CREEK 2.8 MI SE OF BARRY	CONSTRUCTION ENGINEERING	\$96,000	PIKE	4	2019	
	ILLINOIS MAJOR BRIDGE PROGRAM LOCAL PROJECT; CONTINGENT UPON LOCAL AGENCY PROVIDING MATCHING FUNDS.						
CH 4 PLAINVILLE RD	N 400TH AVE TO FOSTER AVE Miles = 2.15	RESURFACING	\$610,000	ADAMS	3	2020-2024	
CH 6 BEASON RD	AT SALT CREEK 2 MI N OF CHESTNUT	BRIDGE REHABILITATION	\$1,100,000	LOGAN	3	2020-2024	
CH 6 BEASON RD	AT SALT CREEK 2 MI N OF CHESTNUT	CONSTRUCTION ENGINEERING	\$70,000	LOGAN	3	2020-2024	
CH 6 BENTLEY RD	AT LA MOINE RIVER 0.3 MI W OF MCDONOUGH CO LINE	BRIDGE REHABILITATION	\$2,000,000	HANCOCK	2	2020-2024	

					M	P Years
Route/Street	Location	Improvements	Est. Cost	County	Pas	t Current
CH 6 BENTLEY RD	AT LA MOINE RIVER 0.3 MI W OF MCDONOUGH CO LINE	CONSTRUCTION ENGINEERING	\$35,000	HANCOCK	2	2020-2024
CH 6 DOUGLAS AVE	AT ABANDONED RR ROW	P.E. (PHASE I) P.E. (PHASE II)	\$20,000	MENARD	1	2019
CH 6 DOUGLAS AVE	AT ABANDONED RR ROW	LAND ACQUISITION	\$8,000	MENARD	1	2019
CH 6 DOUGLAS AVE	AT ABANDONED RR ROW	BRIDGE REMOVAL/DEMOLITION	\$450,000	MENARD	1	2020-2024
CH 6 DOUGLAS AVE	AT ABANDONED RR ROW	CONSTRUCTION ENGINEERING	\$20,000	MENARD	1	2020-2024
CH 7 BOTTOM RD (GRR)	N 1850TH AVE TO WESTPOINT PLEASANT RD Miles = 2.34	CAPE SEAL	\$170,000	ADAMS	3	2020-2024
CH 8 ARENZVILLE RD	AT CLEAR CREEK 3 MI SE OF BEARDSTOWN	P.E. (PHASE I) P.E. (PHASE II)	\$48,000	CASS	1	2019
CH 8 ARENZVILLE RD	AT CLEAR CREEK 3 MI SE OF BEARDSTOWN	BRIDGE REPLACEMENT	\$500,000	CASS	1	2020-2024
CH 8 ARENZVILLE RD	AT CLEAR CREEK 3 MI SE OF BEARDSTOWN	CONSTRUCTION ENGINEERING	\$48,000	CASS	1	2020-2024
CH 8 ARENZVILLE RD	ILL 125 TO 0.3 MI S OF PINE ST	P.E. (PHASE I) P.E. (PHASE II)	\$50,000	CASS	1	2019

					M	P Years
Route/Street	Location	Improvements	Est. Cost	County	Pas	t Current
CH 8 ARENZVILLE RD	ILL 125 TO 0.3 MI S OF PINE ST Miles = 0.85	RESURFACING	\$560,000	CASS	1	2020-2024
CH 8 ARENZVILLE RD	ILL 125 TO 0.3 MI S OF PINE ST	CONSTRUCTION ENGINEERING	\$50,000	CASS	1	2020-2024
CH 8	900 E RD TO SCHUYLER CO LINE Miles = 2.12	BIT SURFACE TREATMENT-A3	\$548,000	BROWN	3	2019
CH 8	900 E RD TO SCHUYLER CO LINE	CONSTRUCTION ENGINEERING	\$28,000	BROWN	3	2019
CH 8 CH 17 OLD JACKSONVILLE RD BRADFORDTON RD	OLD JACKSONVILLE RD: E OF MCKIBBIN LN TO 0.2 MI E OF BRADFORDTON RD; BRADFORDTON RD: N OF OLD JACKSONVILLE RD TO 0.1 MI S OF OLD JACKSONVILLE RD Miles = 0.81	ADDITIONAL LANES	\$2,900,000	SANGAMON	9	2020-2024
CH 9 ARENZVILLE RD	AT MUD CREEK 1 MI W OF ARENZVILLE	P.E. (PHASE I) P.E. (PHASE II)	\$40,000	CASS	1	2019
CH 9 ARENZVILLE RD	AT MUD CREEK 1 MI W OF ARENZVILLE	BRIDGE REPLACEMENT	\$400,000	CASS	1	2020-2024
CH 9 ARENZVILLE RD	AT MUD CREEK 1 MI W OF ARENZVILLE	CONSTRUCTION ENGINEERING	\$32,000	CASS	1	2020-2024
CH 9 PRIMM RD	AT DEER CREEK 1.1 MI S OF LINCOLN	BRIDGE REPLACEMENT	\$1,984,000	LOGAN	5	2019
	ILLINOIS MAJOR BRIDGE PROGRAM LOCAL PROJECT; CONT	TINGENT UPON LOCAL AGENCY PROVIDING M	IATCHING FUNDS.			

					MY	P Years
Route/Street	Location	Improvements	Est. Cost	County	Past	Current
CH 9 PRIMM RD	AT DEER CREEK 1.1 MI S OF LINCOLN	CONSTRUCTION ENGINEERING	\$127,000	LOGAN	4	2019
	ILLINOIS MAJOR BRIDGE PROGRAM LOCAL PROJECT; CO	NTINGENT UPON LOCAL AGENCY PROVIDING M.	ATCHING FUNDS.			
CH 9 RED BALL TRAIL	AT E FORK SHOAL CREEK 3 MI S OF COFFEEN	BRIDGE REPLACEMENT	\$2,100,000	MONTGOMERY	3	2020-2024
	ILLINOIS MAJOR BRIDGE PROGRAM LOCAL PROJECT; CO	NTINGENT UPON LOCAL AGENCY PROVIDING M.	ATCHING FUNDS.			
CH 11 E 2300TH ST	ILL 61/94 TO N 2400TH AVE Miles = 2.01	WIDENING & RESURFACING	\$500,000	ADAMS	3	2019
CH 11 MAIN ST	W OF WCL OF BASCO TO E OF WASHINGTON ST Miles = 0.51	RESURFACING DRAINAGE SIDEWALKS	\$680,000	HANCOCK	3	2020-2024
CH 11 WALSHVILLE TRAIL	AT MIDDLE FORK SHOAL CREEK 1.2 MI W OF HILLSBORO	BRIDGE REPLACEMENT	\$1,700,000	MONTGOMERY	8	2020-2024
	ILLINOIS MAJOR BRIDGE PROGRAM LOCAL PROJECT; CO	NTINGENT UPON LOCAL AGENCY PROVIDING M.	ATCHING FUNDS.			
CH 11 WALSHVILLE TRAIL	AT MIDDLE FORK SHOAL CREEK 1.2 MI W OF HILLSBORO	CONSTRUCTION ENGINEERING	\$82,000	MONTGOMERY	1	2020-2024
	ILLINOIS MAJOR BRIDGE PROGRAM LOCAL PROJECT; CO	NTINGENT UPON LOCAL AGENCY PROVIDING M.	ATCHING FUNDS.			
CH 12 BROADWELL RD	AT LAKE FORK CREEK 1 MI E OF BROADWELL	P.E. (PHASE I) P.E. (PHASE II)	\$80,000	LOGAN	1	2019
CH 12 BROADWELL RD	AT LAKE FORK CREEK 1 MI E OF BROADWELL	BRIDGE REPLACEMENT	\$750,000	LOGAN	1	2020-2024
CH 12 BROADWELL RD	AT LAKE FORK CREEK 1 MI E OF BROADWELL	CONSTRUCTION ENGINEERING	\$48,000	LOGAN	1	2020-2024

					M	P Years
Route/Street	Location	Improvements	Est. Cost	County	Pas	t Current
CH 12 BEAR CREEK RD	S COUNTY RD TO ILL 29 Miles = 5.22	RESURFACING COLD IN-PLACE RECYCLING	\$2,500,000	CHRISTIAN	3	2020-2024
CH 12 BEAR CREEK RD	S COUNTY RD TO ILL 29	CONSTRUCTION ENGINEERING	\$115,000	CHRISTIAN	3	2020-2024
CH 12 COLUMBUS / COATSBURG RD	MCKEE CREEK TO SENATE ST Miles = 1.51	RESURFACING	\$350,000	ADAMS	3	2020-2024
CH 12 MECHANICSBURG RD	I-72 RAMP (EB) TO W OF SANGAMON RIVER BRIDGE Miles = 4.39	RECONSTRUCTION	\$2,300,000	SANGAMON	2	2020-2024
CH 13 CH 24 CH 37 NINE MILE RD	NASSA CREEK TO 0.2 MI N OF OTTEN RD & 0.1 MI S OF LAUNER RD TO 0.2 MI E OF CAMPBELL RD Miles = 0.86	RECONSTRUCTION	\$144,000	MACOUPIN	3	2019
CH 13 CH 24 CH 37 NINE MILE RD	NASSA CREEK TO 0.2 MI N OF OTTEN RD & 0.1 MI S OF LAUNER RD TO 0.2 MI E OF CAMPBELL RD	CONSTRUCTION ENGINEERING	\$92,000	MACOUPIN	3	2019
CH 14	CH 2 TO NCL OF DETROIT Miles = 7.25	BIT SURFACE TREATMENT-A1	\$243,000	PIKE	3	2020-2024
CH 14 BRIGHTON / BUNKER HILL RD	ECL OF BRIGHTON TO WCL OF BUNKER HILL Miles = 9.51 SAFETEA-LU HIGH PRIORITY PROJECT. STATE AND/OR LOC	RECONSTRUCTION	\$3,076,000	MACOUPIN	15	2019
	THIS EARMARK WILL BE FUNDED SEPARATELY.					

					MY	'P Years
Route/Street	Location	Improvements	Est. Cost	County	Past	t Current
CH 14 BRIGHTON / BUNKER HILL RD	ECL OF BRIGHTON TO WCL OF BUNKER HILL	CONSTRUCTION ENGINEERING	\$280,000	MACOUPIN	3	2019
	SAFETEA-LU HIGH PRIORITY PROJECT. STATE AND/OR LO THIS EARMARK WILL BE FUNDED SEPARATELY.	CAL MATCH REQUIRED.				
CH 15 MIDDLETOWN RD	AT SUGAR CREEK OVERFLOW 1.5 MI S OF NEW HOLLAND	BRIDGE REHABILITATION	\$1,100,000	LOGAN	3	2020-2024
	ILLINOIS MAJOR BRIDGE PROGRAM LOCAL PROJECT; CON	ITINGENT UPON LOCAL AGENCY PROVIDING M	ATCHING FUNDS.			
CH 15 MIDDLETOWN RD	AT SUGAR CREEK OVERFLOW 1.5 MI S OF NEW HOLLAND	CONSTRUCTION ENGINEERING	\$70,000	LOGAN	3	2020-2024
	ILLINOIS MAJOR BRIDGE PROGRAM LOCAL PROJECT; CON	ITINGENT UPON LOCAL AGENCY PROVIDING M/	ATCHING FUNDS.			
CH 15 MIDDLETOWN RD	ILL 10 TO 5TH ST Miles = 6.14	RESURFACING	\$2,500,000	LOGAN	2	2020-2024
CH 15 MIDDLETOWN RD	ILL 10 TO 5TH ST	CONSTRUCTION ENGINEERING	\$160,000	LOGAN	2	2020-2024
CH 20 STANFORD AVE	11TH ST TO FOX BRIDGE RD Miles = 0.61	WIDENING & RESURFACING SIDEWALKS BIKEWAY	\$4,000,000	SANGAMON	3	2019
CH 20 N MANITO RD	0.1 MI N OF 1950N TO 0.1 MI W OF CH 15 Miles = 0.63	BRIDGE REPLACEMENT NEW CONSTRUCTION RESURFACING RECONSTRUCTION	\$3,925,000	MASON	3	2020-2024
	ILLINOIS MAJOR BRIDGE PROGRAM LOCAL PROJECT; CON		ATCHING FUNDS.			
CH 21 24TH ST	PAYSON RD TO GHOST HOLLOW RD Miles = 1.50	RESURFACING	\$700,000	ADAMS	3	2019

		• •				
			1			P Years
Route/Street CH 23 CH 33 CH 19 CH 20	Location CH 23: 1500 E TO WOLF ST; CH 33: ILL 336 TO WCL OF BOWEN; CH 19: 2100 E TO WCL OF PLYMOUTH; CH 20: SCL OF AUGUSTA TO ADAMS CO LINE Miles = 16.63	Improvements BIT SURFACE TREATMENT-A1	Est. Cost \$360,000	County HANCOCK		2020-2024
CH 24 QUARTON RD	AT OTTER CREEK 5.5 MI W OF NILWOOD	BRIDGE REPLACEMENT	\$650,000	MACOUPIN	4	2020-2024
CH 24 QUARTON RD	AT OTTER CREEK 5.5 MI W OF NILWOOD	CONSTRUCTION ENGINEERING	\$42,000	MACOUPIN	4	2020-2024
CH 26 HONEY BEND AVE	AT THREE MILE BRANCH 0.6 MI E OF I-55 E FR RD	BRIDGE REPLACEMENT	\$600,000	MONTGOMERY	3	2019
CH 26 SAWYERVILLE HILLS RD	AT BIG BRANCH CREEK 0.3 MI W OF SAWYERVILLE	BRIDGE REPLACEMENT	\$800,000	MACOUPIN	5	2019
CH 26 SAWYERVILLE HILLS RD	AT BIG BRANCH CREEK 0.3 MI W OF SAWYERVILLE	CONSTRUCTION ENGINEERING	\$51,000	MACOUPIN	5	2019
CH 29 FERRIS RD	1000E TO ILL 94 Miles = 8.92	RESURFACING	\$750,000	HANCOCK	1	2020-2024
CH 33 FIFTH ST CH 20	CH 33: ILL 336 TO WCL OF BOWEN; FIFTH ST: WCL OF BOWEN TO ILL 94/61; CH 20: SCL OF AUGUSTA TO ADAMS CO LINE Miles = 5.39	MICROSURFACING 1 PASS	\$225,000	HANCOCK	1	2020-2024
CH 37 48TH ST	COLUMBUS RD TO BROADWAY ST Miles = 0.67	RESURFACING	\$300,000	ADAMS	3	2020-2024

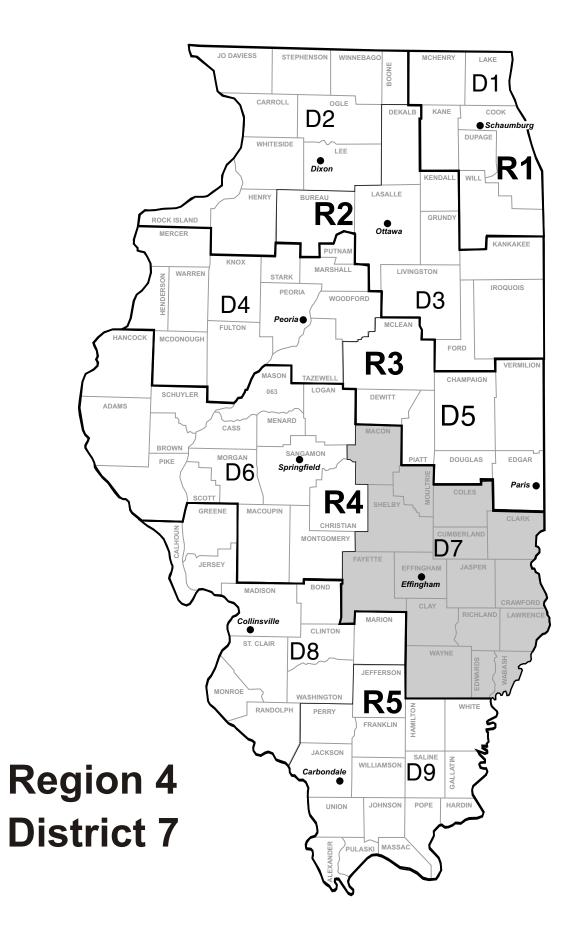
					P Years
Location	Improvements	Est. Cost	County	Past	Current
1.2 MI S OF ILL 29 TO 0.3 MI N OF ST HILAIRE RD & NEW CITY RD TO CHRISTIAN CO LINE	COLD IN-PLACE RECYCLING CAPE SEAL	\$1,400,000	SANGAMON	6	2019
AT S FORK SANGAMON RIVER	BRIDGE REPLACEMENT	\$2,000,000	SANGAMON	2	2020-2024
AT SUGAR CREEK 3.8 MI W OF VIRDEN	CULVERT REPLACEMENT	\$650,000	MACOUPIN	11	2020-2024
AT SUGAR CREEK 3.8 MI W OF VIRDEN	CONSTRUCTION ENGINEERING	\$42,000	MACOUPIN	4	2020-2024
I-55 TO LINCOLN PKWY IN LINCOLN Miles = 1.54	RECONSTRUCTION BIKEWAY	\$629,000	LOGAN	4	2020-2024
SAFETEA-LU TRANSPORTATION IMPROVEMENT PROJECT. THIS EARMARK WILL BE FUNDED SEPARATELY.	STATE AND OR LOCAL MATCH REQUIRED. PRO	DJECT REQUIRES ADDIT	IONAL STATE OR LOCAL FUI	NDS TO FUL	LY IMPLEM
AT SPRING CREEK 0.5 MI SE OF ILL 4	BRIDGE REPLACEMENT	\$1,500,000	SANGAMON	4	2020-2024
HICKORY RD TO ILL 78 Miles = 4.42	RESURFACING	\$730,000	CASS	12	2020-2024
HICKORY RD TO ILL 78	CONSTRUCTION ENGINEERING	\$60,000	CASS	3	2020-2024
N BLUFF SPRINGS RD TO HICKORY RD Miles = 4.94	RESURFACING	\$700,000	CASS	12	2020-2024
	1.2 MI S OF ILL 29 TO 0.3 MI N OF ST HILAIRE RD & NEW CITY RD TO CHRISTIAN CO LINE AT S FORK SANGAMON RIVER AT SUGAR CREEK 3.8 MI W OF VIRDEN AT SUGAR CREEK 3.8 MI W OF VIRDEN I-55 TO LINCOLN PKWY IN LINCOLN Miles = 1.54 SAFETEA-LU TRANSPORTATION IMPROVEMENT PROJECT. THIS EARMARK WILL BE FUNDED SEPARATELY. AT SPRING CREEK 0.5 MI SE OF ILL 4 HICKORY RD TO ILL 78 Miles = 4.42 N BLUFF SPRINGS RD TO HICKORY RD	1.2 MI S OF ILL 29 TO 0.3 MI N OF ST HILAIRE RD & COLD IN-PLACE RECYCLING CAPE SEAL 1.2 MI S OF ILL 29 TO 0.3 MI N OF ST HILAIRE RD & COLD IN-PLACE RECYCLING CAPE SEAL AT S FORK SANGAMON RIVER BRIDGE REPLACEMENT AT S FORK SANGAMON RIVER BRIDGE REPLACEMENT AT SUGAR CREEK 3.8 MI W OF VIRDEN CULVERT REPLACEMENT AT SUGAR CREEK 3.8 MI W OF VIRDEN CONSTRUCTION ENGINEERING I-55 TO LINCOLN PKWY IN LINCOLN RECONSTRUCTION ENGINEERING Miles = 1.54 BIKEWAY SAFETEA-LU TRANSPORTATION IMPROVEMENT PROJECT. STATE AND OR LOCAL MATCH REQUIRED. PROTHIS EARMARK WILL BE FUNDED SEPARATELY. AT SPRING CREEK 0.5 MI SE OF ILL 4 BRIDGE REPLACEMENT HICKORY RD TO ILL 78 RESURFACING Miles = 4.42 CONSTRUCTION ENGINEERING N BLUFF SPRINGS RD TO HICKORY RD RESURFACING	1.2 MI S OF ILL 29 TO 0.3 MI N OF ST HILAIRE RD & NEW CITY RD TO CHRISTIAN CO LINE COLD IN-PLACE RECYCLING CAPE SEAL \$1.400.000 AT S FORK SANGAMON RIVER BRIDGE REPLACEMENT \$2,000,000 AT SUGAR CREEK 3.8 MI W OF VIRDEN CULVERT REPLACEMENT \$650,000 AT SUGAR CREEK 3.8 MI W OF VIRDEN CULVERT REPLACEMENT \$650,000 AT SUGAR CREEK 3.8 MI W OF VIRDEN CULVERT REPLACEMENT \$650,000 AT SUGAR CREEK 3.8 MI W OF VIRDEN CONSTRUCTION ENGINEERING \$42,000 I-55 TO LINCOLN PKWY IN LINCOLN RECONSTRUCTION ENGINEERING \$629,000 Miles = 1.54 BIKEWAY \$629,000 SAFETEA LU TRANSPORTATION IMPROVEMENT PROJECT. STATE AND OR LOCAL MATCH REQUIRED. PROJECT REQUIRES ADDIT THIS EARMARK WILL BE FUNDED SEPARATELY. AT SPRING CREEK 0.5 MI SE OF ILL 4 BRIDGE REPLACEMENT \$1,500,000 HICKORY RD TO ILL 78 RESURFACING \$730,000 HICKORY RD TO ILL 78 CONSTRUCTION ENGINEERING \$60,000 N BLUFF SPRINGS RD TO HICKORY RD RESURFACING \$700,000	1.2 MI S OF ILL 29 TO 0.3 MI N OF ST HILAIRE RD & NEW CITY RD TO CHRISTIAN CO LINE COLD IN-PLACE RECYCLING CAPE SEAL \$1,400,000 SANGAMON AT S FORK SANGAMON RIVER BRIDGE REPLACEMENT \$2,000,000 SANGAMON AT S UGAR CREEK 3.8 MI W OF VIRDEN CULVERT REPLACEMENT \$650,000 MACOUPIN AT SUGAR CREEK 3.8 MI W OF VIRDEN CULVERT REPLACEMENT \$650,000 MACOUPIN AT SUGAR CREEK 3.8 MI W OF VIRDEN CONSTRUCTION ENGINEERING \$42,000 MACOUPIN I-55 TO LINCOLN PKWY IN LINCOLN RECONSTRUCTION ENGINEERING \$629,000 LOGAN Miles = 1.54 BIKEWAY SAFETEALU TRANSPORTATION IMPROVEMENT PROJECT. STATE AND OR LOCAL MATCH REQUIRED. PROJECT REQUIRES ADDITIONAL STATE OR LOCAL FUNTHIS EARMARK WILL BE FUNDED SEPARATELY. BRIDGE REPLACEMENT \$1,500,000 SANGAMON HICKORY RD TO ILL 78 RESURFACING \$730,000 CASS HICKORY RD TO ILL 78 CONSTRUCTION ENGINEERING \$60,000 CASS N BLUFF SPRINGS RD TO HICKORY RD RESURFACING \$700,000 CASS	1.2 MI S OF ILL 29 TO 0.3 MI N OF ST HILAIRE RD & COLD IN-PLACE RECYCLING \$1,400,000 SANGAMON 6 AT S FORK SANGAMON RIVER BRIDGE REPLACEMENT \$2,000,000 SANGAMON 2 AT S FORK SANGAMON RIVER BRIDGE REPLACEMENT \$2,000,000 SANGAMON 2 AT SUGAR CREEK 3.8 MI W OF VIRDEN CULVERT REPLACEMENT \$650,000 MACOUPIN 11 AT SUGAR CREEK 3.8 MI W OF VIRDEN CULVERT REPLACEMENT \$629,000 MACOUPIN 4 AT SUGAR CREEK 3.8 MI W OF VIRDEN CONSTRUCTION ENGINEERING \$42,000 MACOUPIN 4 I-55 TO LINCOLN PKWY IN LINCOLN RECONSTRUCTION \$629,000 LOGAN 4 I-55 TO LINCOLN PKWY IN LINCOLN RECONSTRUCTION \$629,000 LOGAN 4 I-55 TO LINCOLN PKWY IN LINCOLN RECONSTRUCTION \$629,000 LOGAN 4 SAFETEA-LU TRANSPORTATION IMPROVEMENT PROJECT. STATE AND OR LOCAL MATCH REQUIRED. PROJECT REQUIRES ADDITIONAL STATE OR LOCAL FUNDS TO FULL THIS EARMARK WILL BE FUNDED SEPARATELY. AT SPRING CREEK 0.5 MI SE OF ILL 4 BRIDGE REPLACEMENT \$1,500,000 SANGAMON 4 HICKORY RD TO ILL 78 RESURFACING \$730,000 CASS 12

					MY	'P Years
Route/Street	Location	Improvements	Est. Cost	County	Pas	t Current
CHANDLERVILLE RD	N BLUFF SPRINGS RD TO HICKORY RD	CONSTRUCTION ENGINEERING	\$60,000	CASS	3	2020-2024
COCKRELL LN	0.1 MI S OF HOLLIS DR TO I-72 Miles = 0.49	RECONSTRUCTION	\$1,786,000	SANGAMON	2	2019
FERRIS RD DURHAM RD FOUNTAIN GREEN RD	FERRIS RD: 1000 E TO 1300 E; DURHAM RD: ILL 9 TO 0.5 MI N OF E 2600 N RD; FOUNTAIN GREEN RD: ILL 9 TO CH 4 Miles = 11.88	BIT SURFACE TREATMENT-A1	\$280,000	HANCOCK	2	2019
GRIGGSVILLE RD	W OF BROWN ST TO ILL 107 Miles = 6.17	RESURFACING	\$2,486,000	PIKE	1	2020-2024
HAMPSHIRE ST	N 8TH ST TO N 10TH ST IN QUINCY Miles = 0.18	PATCHING PAVING SIDEWALKS	\$470,000	ADAMS	2	2019
IRWIN BRIDGE RD	AT RICHLAND CREEK	BRIDGE REPLACEMENT	\$900,000	SANGAMON	2	2020-2024
LA PRAIRIE RD	AT S FORK CEDAR CREEK	BRIDGE REPLACEMENT	\$400,000	SCHUYLER	1	2020-2024
LA PRAIRIE RD	AT S FORK CEDAR CREEK	CONSTRUCTION ENGINEERING	\$50,000	SCHUYLER	1	2020-2024
N 24TH AVE	AT BEAR CREEK 2.5 MI E OF HARVEL	BRIDGE REPLACEMENT	\$310,000	MONTGOMERY CHRISTIAN	19	2019

					MYI	P Years
Route/Street	Location	Improvements	Est. Cost	County	Past	Current
N 24TH AVE	AT BEAR CREEK 2.5 MI E OF HARVEL	CONSTRUCTION ENGINEERING	\$32,000	MONTGOMERY CHRISTIAN	8	2019
OAK CREST RD	AT SANGAMON RIVER 2 MI E OF CLEAR LAKE	BRIDGE REPLACEMENT	\$2,600,000	SANGAMON	8	2019
	ILLINOIS MAJOR BRIDGE PROGRAM LOCAL PROJECT; C	CONTINGENT UPON LOCAL AGENCY PROVIDING MA	ATCHING FUNDS.			
S 24TH ST	STATE ST TO HARRISON ST Miles = 0.89	PATCHING PAVING SIDEWALKS	\$1,260,000	ADAMS	2	2020-2024
SUGAR GROVE RD	US 67 TO ILL 103 Miles = 5.29	CAPE SEAL	\$500,000	SCHUYLER	1	2020-2024
TR 6	AT BAPTIST CREEK	BRIDGE REPLACEMENT	\$250,000	HANCOCK	1	2020-2024
TR 13 2850N RD	AT MOSQUITO CREEK 3 MI E OF MT AUBURN	BRIDGE REPLACEMENT	\$800,000	CHRISTIAN	8	2020-2024
TR 13 2850N RD	AT MOSQUITO CREEK 3 MI E OF MT AUBURN	CONSTRUCTION ENGINEERING	\$40,000	CHRISTIAN	8	2020-2024
TR 71 E 2500 N RD	AT LAMOINE RIVER 3.3 MI SW OF LAHARPE	BRIDGE REPLACEMENT	\$1,000,000	HANCOCK	4	2020-2024
TR 82 N 700E RD	AT ACHENBACH BRANCH 3.5 MI N OF PALMER	BRIDGE REPLACEMENT	\$260,000	CHRISTIAN	12	2019

					MY	P Years
Route/Street	Location	Improvements	Est. Cost	County	Past	Current
TR 82 N 700E RD	AT ACHENBACH BRANCH 3.5 MI N OF PALMER	CONSTRUCTION ENGINEERING	\$32,000	CHRISTIAN	8	2019
TR 175 E 1720 N RD	AT LA MOINE RIVER 4.5 MI NE OF CARTHAGE	BRIDGE REPLACEMENT	\$980,000	HANCOCK	4	2020-2024
TR 175 E 1720 N RD	AT LA MOINE RIVER 4.5 MI NE OF CARTHAGE	CONSTRUCTION ENGINEERING	\$28,000	HANCOCK	4	2020-2024
TR 229 E 1025 N RD	AT BRUSH CREEK 1.5 MI NE OF CLARKSDALE	BRIDGE REPLACEMENT	\$600,000	CHRISTIAN	9	2019
TR 229 E 1025 N RD	AT BRUSH CREEK 1.5 MI NE OF CLARKSDALE	CONSTRUCTION ENGINEERING	\$32,000	CHRISTIAN	7	2019
TR 350 E 2050TH ST	AT MCCRANEY CREEK 4 MI E OF PLAINVILLE	P.E. (PHASE I) P.E. (PHASE II)	\$96,000	ADAMS	1	2020-2024
TR 350 E 2050TH ST	AT MCCRANEY CREEK 4 MI E OF PLAINVILLE	BRIDGE REPLACEMENT	\$900,000	ADAMS	4	2020-2024
TR 419 N 900TH AVE	AT TOURNEAR CREEK 0.8 MI E OF PLAINVILLE RD	BRIDGE REPLACEMENT	\$400,000	ADAMS	3	2020-2024
TURKEY RUN RD	AT WOLF CREEK	BRIDGE REPLACEMENT	\$375,000	SANGAMON	2	2020-2024

					MY	P Years
Route/Street	Location	Improvements	Est. Cost	County	Past	Current
UNION ST	AT SPRING CREEK 0.4 MI S OF W BRIDGE ST	BRIDGE REPLACEMENT	\$1,200,000	PIKE	2	2020-2024
	ILLINOIS MAJOR BRIDGE PROGRAM LOCAL PROJECT; (CONTINGENT UPON LOCAL AGENCY PROVIDING M	ATCHING FUNDS.			
UNION ST	AT SPRING CREEK 0.4 MI S OF W BRIDGE ST	CONSTRUCTION ENGINEERING	\$80,000	PIKE	2	2020-2024
	ILLINOIS MAJOR BRIDGE PROGRAM LOCAL PROJECT; (CONTINGENT UPON LOCAL AGENCY PROVIDING M	ATCHING FUNDS.			
VARIOUS	VARIOUS STREETS IN QUINCY Miles = 1.25	RESURFACING CURB AND GUTTER SIDEWALKS	\$758,000	ADAMS	2	2020-2024
VARIOUS	VARIOUS LOCATIONS IN PIKE CO	BIT SURFACE TREATMENT-A1	\$1,124,000	PIKE	1	2020-2024
VARIOUS	VARIOUS LOCATIONS IN HANCOCK CO	SAFETY IMPROVEMENTS	\$9,000	HANCOCK	1	2019
WALL ST	4TH ST TO 15TH ST Miles = 0.74	RESURFACING	\$590,000	CASS	1	2019
WALL ST	4TH ST TO 15TH ST	CONSTRUCTION ENGINEERING	\$24,000	CASS	1	2019



TRANSPORTATION PROGRAM SUMMARY ILLINOIS DEPARTMENT OF TRANSPORTATION REGION 4, DISTRICT 7, EFFINGHAM

<u>Overview</u>

Highway District 7 encompasses 16 counties in southeastern Illinois and includes the cities of Decatur, Charleston, Mattoon, Effingham, Sullivan and Vandalia, plus many smaller communities which serve as satellites for the larger employment areas or as focal points of this farming area. The state highway system in District 7 consists of 1,623 miles of highways and 775 bridges, supporting 9.3 million vehicle miles of travel daily.

State Program

The program for state and local highways will average \$1.84 billion annually for the FY 2019-2024 period. Approximately \$330 million will be provided during FY 2019-2024 for improvements to state highways in District 7. The following table summarizes anticipated accomplishments on the state highway system in District 7 during this time frame.

FY 2019-2024 Programmed Improvements

Roadway Maintenance	
Interstate NHS (miles)	20
Non-Interstate NHS (miles)	48
Non-NHS Marked (miles)	29
Non-NHS Unmarked (miles)	0
<u>Bridges</u>	
Interstate NHS (Sq. Ft.)	131,319
Non-Interstate NHS (Sq. Ft.)	156,268
Non-NHS Marked (Sq. Ft.)	52,268
Non-NHS Unmarked (Sq. Ft.)	15,746
Safety/System Modernization	
Interstate NHS (miles)	1
Non-Interstate NHS (miles)	0
Non-NHS Marked (miles)	0
Non-NHS Unmarked (miles)	0
Safety Locations (number)	9
System Expansion	
Interstate NHS (miles)	0
Non-Interstate NHS (miles)	0
Non-NHS Marked (miles)	0
Non-NHS Unmarked (miles)	0
New Bridges (Sq. Ft.)	0
Preservation	
Roads & Bridges (\$M)	13.254

Major Highway projects of interest that are tentatively scheduled during the FY 2019-2024 time frame include:

• Interstate 57 at Eastern Illinois Railroad 0.3 mile south of Neoga and US 45 at Neoga Interchange in Cumberland County. A bridge replacement and median crossover are programmed during FY 2020-2024 at a cost of \$18.1 million.

- Interstate 57 from US 45 at Neoga to Coles County line in Cumberland County. Resurfacing on 3.7 miles, ramp repair at the Neoga interchange, rip rap and wing wall repair are programmed during FY 2020-2024 at a cost of \$9.1 million.
- Interstate 57 at Illinois 16 east of Mattoon in Coles County. A bridge replacement and interchange reconstruction are programmed during FY 2020-2024 at a cost of \$31.2 million. This project has been approved for Illinois Major Bridge Funding.
- Interstate 70 from abandoned railroad bridge at Altamont to 0.8 mile east of Altamont Interchange in Effingham County. Rubblization with an overlay on 2.2 miles and ramp repair are programmed during FY 2019-2024 at a cost of \$11.2 million.
- Interstate 72 from the Sangamon County line to 0.5 mile west of US 51 at Forsyth in Macon County. Resurfacing on 19.6 miles, ramp repair and a bridge superstructure over Illinois 121 and Illinois Central Railroad are programmed during FY 2020-2024 at a cost of \$54.1 million.
- Illinois 1 at Embarras River Overflow 1 mile north of US 50 and 0.5 mile north of US 50. A bridge replacement for each structure is programmed during FY 2020-2024 at a total cost of \$13.4 million. This project has been approved for Illinois Major Bridge Program funding.
- Illinois 121 from the east corporate limits of Sullivan to North 20th Street in Mattoon. Resurfacing on 15.5 miles and ADA improvements are programmed during FY 2020-2024 at a cost of \$7.6 million.
- Old US 51 Business/North Main Street/Franklin Street/North Water Street from Illinois 121 to US 36 in Decatur. Resurfacing on 4.3 miles, ADA improvements and land acquisition are programmed during FY 2020-2024 at a cost of \$4.9 million.

							MYP Years
Route/Street	Location	Improvements	Est. Co	st	County		Past Curren
I 57	EASTERN ILLINOIS RR 0.3 MI S OF NEOGA INTCHG & US 45 AT NEOGA INTCHG	BRIDGE REPLACEMENT MEDIAN CROSSOVER	\$18,050,0	000 (CUMBERLAND		1 2020-202
			Structure Infe				
				Truck Pct	Str Number	NHS	Rating
			10,000	31	0180001	Y	5
			10,000	31	0180002	Y	5
			9,800	30	0180003	Y	4
			9,800	30	0180004	Y	4
I 57	US 45 AT NEOGA TO COLES CO LINE Miles = 3.71	RESURFACING RAMP REPAIR WING WALL REPAIR RIP RAP	\$9,080,0	000 (CUMBERLAND		3 2020-202
Roadway InformationMilesRoughness3.21GOOD							
I 57	OVER IC RR & TR 86	BRIDGE NEW DECK	\$3,880,0	000 (COLES		2 2020-202
			Structure Inf	ormation			
			Structure Info	ormation Truck Pct	Str Number	NHS	Rating
					Str Number 0150004	NHS Y	Rating 4
			AADT	Truck Pct			
1 57	ILL 16 INTCHG E OF MATTOON	BRIDGE REPLACEMENT INTERCHANGE RECONSTRUCTN	<u>AADT</u> 9,600	Truck Pct 30 30	0150004	Y	4
1 57	ILL 16 INTCHG E OF MATTOON		AADT 9,600 9,600	Truck Pct 30 30	0150004 0150003	Y	4 4
I 57			AADT 9,600 9,600	Truck Pct 30 30 000	0150004 0150003	Y Y	4 4 3 2020-202
I 57			<u>AADT</u> 9,600 9,600 \$31,150,0 Structure Info AADT	Truck Pct 30 30 000 (ormation Truck Pct	0150004 0150003 COLES Str Number	Y Y NHS	4 4
57			AADT 9,600 9,600 \$31,150,0	Truck Pct 30 30 000 (ormation	0150004 0150003 COLES	Y Y	4 4 3 2020-202
57			<u>AADT</u> 9,600 9,600 \$31,150,0 Structure Info AADT	Truck Pct 30 30 000 (ormation Truck Pct	0150004 0150003 COLES Str Number	Y Y NHS	4 4 3 2020-202 Rating
1 57			AADT 9,600 9,600 \$31,150,0 Structure Info AADT 9,600	Truck Pct 30 30 000 0 ormation Truck Pct 30	0150004 0150003 COLES <u>Str Number</u> 0150005	Y Y NHS Y	4 4 3 2020-202 <u>Rating</u> 5
1 57			AADT 9,600 9,600 \$31,150,0 Structure Info AADT 9,600 9,600	Truck Pct 30	0150004 0150003 COLES <u>Str Number</u> 0150005 0150006	Y Y NHS Y Y	4 4 3 2020- <u>Rating</u> 5 5

					MYP Years
Route/Street	Location	Improvements	Est. Cost	County	Past Current
1 70	ABANDONED RR BRIDGE AT ALTAMONT TO 0.8 MI E OF ALTAMONT INTCHG Miles = 2.17	RUBBLIZATION/OVERLAY RAMP REPAIR	\$11,180,000	EFFINGHAM	4 2020-2024
Roadway Information					
Miles Roughness(I 1.00 GOOD	IRI) Rutting AADT Truck Pct NHS 0.09 21,800 41.2 Y				
I 70	MILL CREEK W OF MARSHALL	BRIDGE NEW DECK	\$2,350,000	CLARK	2 2020-2024
			Structure Information	Pct Str Number	<u>NHS Rating</u> Y 4
I 72 US 36	SANGAMON CO LINE TO 1.4 MI W OF US 51 W OF DECATUR Miles = 9.32	RESURFACING RAMP REPAIR	\$21,080,000	MACON	3 2020-2024
Roadway InformationMilesRoughness(I7.86GOOD	I <u>RI) Rutting AADT Truck Pct NHS</u> 0.14 15,450 19.9 Y				
I 72 US 51	OVER ILL 121 & IC RR NW OF DECATUR	BRIDGE SUPERSTRUCTURE	\$10,210,000	MACON	1 2020-2024
			Structure Information AADT Truck 6,650 25 7,150 23	Pct Str Number 0580074	NHS Rating Y 4 Y 4
I 72 US 36 US 51	1.4 MI W OF US 51 W OF DECATUR TO 0.5 MI W OF US 51 AT FORSYTH Miles = 10.23	RESURFACING RAMP REPAIR	\$22,830,000	MACON	3 2020-2024
Roadway InformationMilesRoughness(I8.45GOOD	IRI) Rutting AADT Truck Pct NHS 0.14 13,648 24.2 Y				

						MYI	P Years
Route/Street	Loca	tion	Improvements	Est. Cost	County	Past	Current
US 36 W ELDORADO ST	US 36: ILL 48 TO CHURC ELDORADO ST: ILL 48 T Miles = 1.22		RESURFACING ADA IMPROVEMENTS	\$2,040,000	MACON	5	2019
Roadway Information Miles Roughness(I 1.11 NOT ACCEPTA 0.11 NOT ACCEPTA	BLE 0.24 12,872	Truck Pct NHS 5.5 Y 3.5 N					
US 36 W ELDORADO ST	US 36: ILL 48 TO CHURC ELDORADO ST: ILL 48 T		LAND ACQUISITION	\$150,000	MACON	1	2019
US 36	OVER ILL 48 IN DECATU	IR	BRIDGE JOINT REPAIR	\$310,000	MACON	2	2019
	PRESERVATION PROJE	ĊĊŦ					
US 36 ILL 121	19TH ST TO 0.4 MI E OF Miles = 3.79	AIRPORT RD IN DECATUR	RESURFACING ADA IMPROVEMENTS	\$4,220,000	MACON	3	2020-2024
Roadway InformationMilesRoughness(I3.09NOT ACCEPTA0.30ACCEPTABL0.40ACCEPTABL	BLE 0.22 17,482 .E 0.20 11,880	Truck Pct NHS 5.9 Y 5.0 Y 6.7 Y					
US 36 ILL 121	19TH ST TO 0.4 MI E OF	AIRPORT RD IN DECATUR	LAND ACQUISITION	\$50,000	MACON	1	2019

										м	YP Years
Rou	te/Street		Loca	ation			Improvements	Est. Cost	County	Pa	st Current
US 40 ILL 128		US 40: FAYE ⁻ ALTAMONT 8 ALTAMONT Miles = 5.15					RESURFACING ADA IMPROVEMENTS	\$2,440,000	EFFINGHAM	3	2020-2024
Roadwa <u>Miles</u> 4.25 0.90	y Information Roughness(IR NOT ACCEPTAE ACCEPTABLE	LE 0.17	AADT 3,549 6,205	Truck Pct 4.5 5.8	NHS N N						
US 40		SALT CREEK Miles = 3.42	TO 1500T	H AVE E OF	TEUTOP	OLIS	RESURFACING ADA IMPROVEMENTS	\$2,380,000	EFFINGHAM	7	2020-2024
Roadwa Miles 2.38 1.04	y Information Roughness(IR ACCEPTABLE NOT ACCEPTAE	0.14	AADT 6,791 8,450	Truck Pct 9.8 8.0	NHS N N						
US 40		EAST MILL C	REEK 2 MI	W of Mar	SHALL		BRIDGE REPLACEMENT	\$2,400,000	CLARK	8	2020-2024
								Structure Information AADT Truck 3,300 12	Pct Str Number	NHS F N	tating 4
US 45		FLAT BRANC	H W OF H	UMBOLDT			BRIDGE REPLACEMENT	\$2,240,000	COLES	8	2020-2024
								Structure Information AADT Truck 2,700 8		NHS F N	<u>tating</u> 4

					Γ	MYP Y	ears
Route/Street	Location	Improvements	Est. Cost	County	1	Past Cu	irrent
US 45 ILL 121	ILL 16 TO RUDY AVE IN MATTOON Miles = 0.84	RESURFACING ADA IMPROVEMENTS	\$880,000	COLES		1 202	0-2024
Miles Roughness 0.84 NOT ACCEPT							
US 45	STREAMS 0.6, 1.1, 1.7, 3.3, 4.3 & 6.2 MI S OF 4TH ST IN NEOGA	CULVERT REPLACEMENT CULVERT EXTENSION	\$1,000,000	CUMBERLAND SHELBY		3 202	0-2024
US 45 3RD ST	S OF I-57/70 RAMP (EB) TO US 40 Miles = 1.59	RESURFACING ADA IMPROVEMENTS	\$1,310,000	EFFINGHAM		2 202	0-2024
Roadway InformationMilesRoughness1.59ACCEPTAE							
US 45 3RD ST	S OF I-57/70 RAMP (EB) TO US 40	LAND ACQUISITION	\$150,000	EFFINGHAM		1 202	0-2024
US 45	RAMSEY CREEK 5.3 MI S OF ILL 37 & BISHOP CREEK 5 MI S OF ILL 37	BRIDGE SUPERSTRUCTURE BRIDGE NEW DECK	\$2,560,000	EFFINGHAM		2 202	0-2024
			Structure Informatio	Pct Str Number	NHS	Rating	
			2,800 20 2,800 20		Y Y	4 5	

										MYF	P Years
Rou	te/Street		Loca	ation		Improvements	Est. Cost	County		Past	Current
US 45 ILL 15		SE 9TH ST T 7TH ST TO S Miles = 3.32	O 0.1 MI W E 9TH ST (OF MARK EB) IN FAI	ET AVE (WB) & SW RFIELD	RESURFACING ADA IMPROVEMENTS	\$2,920,000	WAYNE		5 2	2020-2024
Roadwa Miles 2.05 0.46 0.34 0.47	y Information Roughness(IR NOT ACCEPTAE ACCEPTABLE NOT ACCEPTAE NOT ACCEPTAE	BLE 0.42 E 0.19 BLE 0.33	AADT 6,452 4,572 4,600 7,013	Truck Pc 5.9 5.7 8.7 5.2	t NHS Y Y Y Y						
US 50 DIETERIO	CH BLACKTOP		IETERICH	BLACKTOF	MI W OF RICHLAND 2: LITTLE WABASH _AY CITY	BRIDGE JOINT REPAIR	\$500,000	CLAY		1 :	2020-2024
		PRESERVA	TION PROJ	ECT							
US 50		OVER STATE	E ST IN LAV	VRENCEV	LLE	BRIDGE NEW DECK	\$1,740,000	LAWRENCE		2	2020-2024
							Structure InformatiAADTTruck3,9001	Pct Str Number	NHS Y	Rati 4	-
US 50		OVER ILL 1 N	N OF LAWR	ENCEVILL	E	BRIDGE SUPERSTRUCTURE SUBSTRUCTURE WIDENING	\$1,440,000	LAWRENCE		8	2019
							Structure Informati AADT Truck 5,250 1	Pct Str Number	NHS Y	Rati 3	
US 50		OVER ABANI	DONED RR	0.1 MI E C	DF ILL 1	BRIDGE REPLACEMENT	\$1,500,000	LAWRENCE		13	2019
							Structure Informati AADT Truck 5,250 1	Pct Str Number	NHS Y	Rati 4	-

				MYP Years
Route/Street	Location	Improvements	Est. Cost County	Past Current
US 50	OVER CH 12 0.5 MI E OF ILL 1	BRIDGE SUPERSTRUCTURE	\$1,460,000 LAWRENCE	12 2019
			Structure InformationAADTTruck PctStr NumberNH5,250160510014Y	
US 50	OTTER POND DITCH 1.5 MI E OF ILL 1 INT	BRIDGE REPLACEMENT	\$6,280,000 LAWRENCE	12 2019
			Structure InformationAADTTruck PctStr NumberNH5,250160510015Y	
US 50	WABASH RIVER AT VINCENNES, INDIANA	BRIDGE REPAIR	\$50,000 LAWRENCE	1 2019
	INDIANA LEAD AGENCY; ILLINOIS' SHARE OF THE COST.			
US 50 BUS	TR 209 & WABASH RIVER AT VINCENNES, INDIANA	BRIDGE JOINT REPAIR	\$200,000 LAWRENCE	1 2019
	INDIANA LEAD AGENCY; ILLINOIS' SHARE OF THE COST. PRESERVATION PROJECT			
US 51	0.1 MI N OF FORSYTH RD TO I-72 IN DECATUR Miles = 1.94	RESURFACING ADA IMPROVEMENTS	\$3,270,000 MACON	1 2020-2024
Roadway InformatioMilesRoughne1.94NOT ACCE	ess(IRI) Rutting AADT Truck Pct NHS			
US 51	STREAM S OF VANDALIA	BRIDGE REPLACEMENT	\$780,000 FAYETTE	5 2020-2024
			Structure InformationAADTTruck PctStr NumberNH4,100170260088Y	

			MYP Years
Route/Street	Location	Improvements	Est. Cost County Past Current
ILL 1	OVER CSX RR 0.5 MI N OF US 40	BRIDGE REPLACEMENT	\$2,970,000 CLARK 3 2020-2024
			Structure InformationAADTTruck PctStr NumberNHSRating8,60070120014Y4
ILL 1	SUGAR CREEK 2.3 MI N OF GORDON JCT	BRIDGE REPLACEMENT	\$1,810,000 CRAWFORD 11 2020-2024
			Structure InformationAADTTruck PctStr NumberNHSRating2,750210170003Y4
ILL 1	SUGAR CREEK 0.5 MI N OF GORDON JCT	BRIDGE REPLACEMENT	\$2,020,000 CRAWFORD 11 2020-2024
			Structure InformationAADTTruck PctStr NumberNHSRating2,850160170004Y5
ILL 1	STREAM 1.8 MI S OF ILL 33	BRIDGE REPLACEMENT	\$690,000 CRAWFORD 3 2020-2024
ILL 1	SUGAR CREEK 1 MI N OF LAWRENCE CO LINE	BRIDGE REPLACEMENT	\$2,260,000 CRAWFORD 10 2020-2024
			Structure InformationAADTTruck PctStr NumberNHSRating3,850220170005Y4
ILL 1	STREAM 0.3 MI N OF BIRDS RD	BRIDGE REPLACEMENT	\$1,150,000 LAWRENCE 1 2020-2024
			Structure InformationAADTTruck PctStr NumberNHSRating3,850220510001Y4

					MYP Y	rears
Route/Street	Location	Improvements	Est. Cost	County	Past C	urrent
ILL 1	STREAM 1.5 MI S OF BIRDS RD	BRIDGE REPLACEMENT	\$400,000 LAWI	RENCE	8	2019
ILL 1	EMBARRAS RIVER OVERFLOW 1 MI N OF US 50	BRIDGE REPLACEMENT	\$4,120,000 LAWI	RENCE	4 202	20-2024
	ILLINOIS MAJOR BRIDGE PROGRAM PROJECT.					
				Str Number NHS 0510004 Y	Rating 5	1
ILL 1	EMBARRAS RIVER OVERFLOW 0.5 MI N OF US 50	BRIDGE REPLACEMENT	\$9,310,000 LAWI	RENCE	4 202	20-202
	ILLINOIS MAJOR BRIDGE PROGRAM PROJECT.					
	ILLINOIS MAJOR BRIDGE PROGRAM PROJECT.			Str Number NHS		l
			AADT Truck Pct S 5,150 13 0	0510005 Y	5	
ILL 1	ILLINOIS MAJOR BRIDGE PROGRAM PROJECT.	BRIDGE SUPERSTRUCTURE	AADT Truck Pct S 5,150 13 0		5	
ILL 1		BRIDGE SUPERSTRUCTURE	ADT Truck Pct S 5,150 13 0 \$1,800,000 LAWI Structure Information ADT Truck Pct S	0510005 Y	2 202	20-202
ILL 1		BRIDGE SUPERSTRUCTURE BRIDGE SUPERSTRUCTURE	AADT Truck Pct S 5,150 13 0 \$1,800,000 LAWI Structure Information AADT Truck Pct S 2,900 23 0	0510005 Y RENCE Str Number NHS	5 2 202 : Rating 4	20-2024
	INDIAN CREEK 2 MI S OF LAWRENCEVILLE		AADT Truck Pct S 5,150 13 0 \$1,800,000 LAWI Structure Information AADT Truck Pct S 2,900 23 0 \$830,000 LAWI Structure Information AADT \$ADT Truck Pct S AADT Truck Pct S	0510005 Y RENCE <u>Str Number NHS</u> 0510007 Y	5 2 202 Rating 4 1 202	20-2024

				MYP Years
Route/Street	Location	Improvements	Est. Cost County	Past Current
ILL 1	CHARLES ST TO ORCHARD ST IN LAWRENCEVILLE Miles = 1.16	RESURFACING ADA IMPROVEMENTS	\$1,290,000 LAWRENCE	7 2020-202
Roadway Information Miles Roughness(I 1.16 ACCEPTABLE				
ILL 1	CHARLES ST TO ORCHARD ST IN LAWRENCEVILLE	LAND ACQUISITION	\$150,000 LAWRENCE	1 2020-202
ILL 1	ABANDONED RR 0.1 MI N OF 11TH ST IN MT CARMEL	BRIDGE REPLACEMENT	\$2,610,000 WABASH	6 2020-202
				<u>NHS Rating</u> Y 4
ILL 15	POND CREEK 1.5 MI E OF FAIRFIELD	BRIDGE SUPERSTRUCTURE	\$1,350,000 WAYNE	1 2020-2024
				<u>NHS Rating</u> Y 5
ILL 15	MILLER CREEK 1 MI W OF SIMS RD	BRIDGE REPLACEMENT	\$1,320,000 WAYNE	1 2020-202
				<u>NHS Rating</u> Y 4

											MYF	P Years
Route	e/Street		Locat	tion			Improvements	Est. Cost	County	F	Past	Current
ILL 15 ILL 1		0.1 MI W OF Miles = 1.64	N 7TH ST T	O CHERR	Y ST IN M	T CARMEL	RESURFACING ADA IMPROVEMENTS	\$1,310,000	WABASH		1 2	2020-2024
Roadway <u>Miles</u> 1.27 0.37	Information Roughness(IF ACCEPTABLI ACCEPTABLI	E 0.29	AADT 7,317 7,657	Truck Pct 4.7 3.4	: NHS Y Y							
ILL 15		WABASH RIV	ER AT MT (CARMEL			BRIDGE DECK SEALING	\$80,000	WABASH		3 2	2020-2024
			AD AGENCY, TION PROJE		ND ILLINOI:	S WILL SHARE	ECOST EQUALLY.					
ILL 16		RICHLAND CI	REEK 2.3 M	I W OF ILI	_ 32		BRIDGE SUPERSTRUCTURE	\$1,190,000	SHELBY		7 2	2020-2024
								Structure Information AADT Truck 4,150 10	Pct Str Number	NHS Y	Rati 4	_
ILL 16 ILL 32		0.1 MI E OF V COLES CO LI		ON ST IN S	SHELBYVIL	LE TO	MICROSURFACING JOINT REPAIR	\$320,000	MOULTRIE SHELBY		1	2019
		PRESERVA	TION PROJE	СТ								
ILL 16		US 45 (S) IN M Miles = 3.57	MATTOON 1	fo w of l	ERNA RD		RESURFACING ADA IMPROVEMENTS	\$3,280,000	COLES		2 2	2020-2024
Roadway <u>Miles</u> 2.94 0.63	Information Roughness(IF ACCEPTABLI ACCEPTABLI	E 0.09	AADT 14,911 16,200	Truck Pct 3.5 6.2	<u>NHS</u> Y Y							
ILL 16		US 45 (S) IN M	MATTOON 1	TO W OF L	ERNA RD		LAND ACQUISITION	\$150,000	COLES		1 2	2020-2024

										MYF	Years
Route	e/Street		Loca	tion			Improvements	Est. Cost	County	Past	Current
ILL 16		0.2 MI W OF E OF MADISC Miles = 4.30		DR IN CHA	RLESTON TO ().4 MI	RESURFACING ADA IMPROVEMENTS	\$3,520,000	COLES	3	2019
Roadway <u>Miles</u> 1.96 2.34	r Information Roughness(IF ACCEPTABL ACCEPTABL	E 0.13	AADT 18,027 5,883	<u>Truck Pct</u> 3.7 6.1	<u>NHS</u> Y N						
ILL 16		0.2 MI W OF E OF MADISC		DR IN CHA	RLESTON TO ().4 MI	LAND ACQUISITION	\$150,000	COLES	1	2019
ILL 16		DOUGLAS DI	R TO HAWT	THORNE D	R IN CHARLES	TON	TRAF SIGNAL MODERNIZATION TRAF SIGNAL REPLACEMENT SAFETY IMPROVEMENTS	\$1,800,000	COLES	1	2019
ILL 16		0.1 MI E OF II LINE Miles = 3.15	NDIANA ST	IN ASHMC	RE TO EDGAR	CO	RESURFACING	\$2,240,000	COLES	10	2019
Roadway Miles 3.15	r Information Roughness(IF ACCEPTABL		AADT 2,967	Truck Pct 11.2	<u>NHS</u> N						
ILL 16		POLE CAT C	REEK 1 MI	& 1.5 MI E (OF ASHMORE		BRIDGE DECK OVERLAY BRIDGE REPAIR	\$290,000	COLES	3	2019
		PRESERVA	TION PROJE	ECT							
ILL 48		COUNTY LIN	E RD TO I-7	72			MICROSURFACING JOINT REPAIR	\$180,000	MACON	1	2019
		PRESERVA	TION PROJE	ECT							

												MYI	P Years
Rout	te/Street		Loca	ation			Improvements	Est.	Cost	County		Past	Current
ILL 48		MOSQUITO	CREEK 1.5	MI NE OF B	LUE MOUN	ID	BRIDGE REPLACEMENT	\$1,1	00,000	MACON		3	2020-2024
								Structure AADT 5,650	Informatic Truck F 12	Ct Str Number	NHS N	Rat 5	
ILL 49		0.3 MI N OF Miles = 2.58	-70 TO TYL	ER AVE IN	CASEY		RESURFACING ADA IMPROVEMENTS	\$1,9	90,000	CLARK		12	2019
Roadwa Miles 2.58	y Information Roughness(IR NOT ACCEPTAE		AADT 4,949	Truck Pct 12.9	NHS N								
ILL 49		CUMBERLAN Miles = 12.27		to main s	ST IN WILLC	OW HILL	RESURFACING	\$5,C	20,000	JASPER		3	2020-2024
Roadwa	y Information												
<u>Miles</u>	Roughness(IR NOT ACCEPTAE		AADT 849	Truck Pct 13.3	<u>NHS</u> N								
1.00	NOT ACCEPTAE		1,425	11.9	N								
ILL 105		WILLIAM ST	BRIDGE (L	AKE DECAT	rur) in dec	CATUR	BRIDGE NEW DECK BRIDGE SUBSTRUCTURE	\$8,9	00,000	MACON		2	2020-2024
		ILLINOIS N	AJOR BRIDG	E PROGRAN	1 PROJECT.								
								AADT	Informatic Truck I	Pct Str Number	NHS	Rat	
								5,400 5,400	11 11	0580048 0580047	N N	4	
								5,400	11	0300047	IN	4	

				MYP Years
Route/Street	Location	Improvements	Est. Cost County	Past Current
ILL 121 US 36	OVER LAKE SHORE DR IN DECATUR	BRIDGE REPLACEMENT	\$1,690,000 MACON	1 2020-2024
			Structure InformationAADTTruck PctStr Number21,30050580019	NHS Rating Y 4
ILL 121	US 36 TO SCL OF MT ZION Miles = 4.15	RESURFACING ADA IMPROVEMENTS	\$5,550,000 MACON	3 2020-2024
Roadway Information Miles Roughness(4.15 ACCEPTAB				
ILL 121	JONATHAN CREEK 3 MI E OF SULLIVAN	BRIDGE SUPERSTRUCTURE BRIDGE WIDENING	\$3,280,000 MOULTRIE	9 2019
			Structure InformationAADTTruck PctStr Number5,800130700003	NHS Rating Y 3
ILL 121	ECL OF SULLIVAN TO 0.2 MI W OF 300E IN MATTOON Miles = 13.24	RESURFACING	\$6,100,000 MOULTRIE COLES	11 2020-2024
Roadway Information				

Miles	Roughness(IRI)	Rutting	AADT	Truck Pct	NHS
3.40	NOT ACCEPTABLE	0.30	4,405	6.8	Y
9.84	NOT ACCEPTABLE	0.22	4,710	11.2	Y

Route/Street	Location	Improvements	Est. Cost County	MYP Years Past Current
ILL 121	0.2 MI W OF 300E TO N 20TH ST IN MATTOON Miles = 2.24	RESURFACING ADA IMPROVEMENTS	\$1,520,000 COLES	5 2020-2024
Miles Roughness 2.24 NOT ACCEP	s(IRI) Rutting AADT Truck Pct NHS TABLE 0.30 7,956 6.4 Y			
ILL 121	LONG POINT BRANCH 1.3 MI E OF MONTROSE RD	BRIDGE REPLACEMENT	\$1,040,000 CUMBERLAND	7 2020-2024
			Structure InformationADTTruck PctStr Number1,450170180028	NHS Rating N 5
ILL 128	CREEK 3.1 MI S OF DALTON CITY	BRIDGE SUPERSTRUCTURE	\$370,000 MOULTRIE MACON	3 2020-2024
			Structure InformationADTTruck PctStr Number2,400160700038	N <u>HS Rating</u> N 5
ILL 128	WILBORN CREEK 1.3 MI S OF BETHANY RD	BRIDGE REPLACEMENT	\$1,110,000 MOULTRIE	6 2020-2024
			Structure InformationAADTTruck PctStr Number2,600190700036	<u>NHS Rating</u> N 5
ILL 128	LITTLE MOCCASIN CREEK 3.3 MI S OF ILL 33	BRIDGE REPLACEMENT	\$1,060,000 EFFINGHAM	5 2020-2024
			Structure InformationADTTruck PctStr Number1,050170250044	<u>NHS Rating</u> N 4

					MYP Years
Route/Street	Location	Improvements	Est. Cost County		Past Current
ILL 128	BIG MOCCASIN CREEK 4.3 MI S OF ILL 33	BRIDGE REPLACEMENT	\$1,390,000 EFFINGHAM		3 2020-2024
			Structure InformationAADTTruck PctStr Number1,050170250065	NHS N	Rating 5
900 N	RILEY CREEK BRANCH 0.8 MI NW OF LOXA	BRIDGE SUPERSTRUCTURE	\$600,000 COLES		4 2019
			Structure InformationAADTTruck PctStr Number2,20090150070	NHS N	Rating 4
900 N	RILEY CREEK 3 MI W OF CHARLESTON	BRIDGE REPLACEMENT	\$1,690,000 COLES		3 2020-2024
			Structure InformationAADTTruck PctStr Number3,20080150068	NHS N	Rating 5
CADWELL RD	ILL 133 TO ILL 121 Miles = 8.18	BIT SURFACE TREATMENT-A1 PATCHING	\$280,000 MOULTRIE		1 2019
	PRESERVATION PROJECT				
DIETERICH BLACKTOP	ZION LN TO S 1ST ST IN CLAY CITY Miles = 12.49	CAPE SEAL	\$880,000 CLAY		1 2020-2024
	PRESERVATION PROJECT				
MONTROSE BLACKTOP	BRUSH CREEK 1.5 MI S OF ILL 121	BRIDGE SUPERSTRUCTURE	\$800,000 CUMBERLAND		4 2019
			Structure Information AADT Truck Pct Str Number	NHS	Rating
			2,300 16 0180056	Ν	4

				MYP Years
Route/Street	Location	Improvements	Est. Cost County	Past Current
MONTROSE BLACKTOP	SPRING POINT CREEK 0.5 MI N OF EFFINGHAM CO LINE	BRIDGE SUPERSTRUCTURE	\$1,400,000 CUMBERLAND	6 2020-2024
			Structure InformationAADTTruck PctStr NumberNH2,200210180057N	
OLD ILL 316	0.2 MI N OF ILL 16 TO D ST IN CHARLESTON Miles = 7.95	MICROSURFACING 1 PASS	\$600,000 COLES	1 2019
	PRESERVATION PROJECT			
OLD US 36	STREAM 0.1 MI W OF US 36	CULVERT REPLACEMENT	\$400,000 MACON	1 2019
OLD US 50	RACCOON CREEK 2.5 MI W OF US 45 (N) JCT	BRIDGE SUPERSTRUCTURE	\$1,000,000 CLAY	1 2020-2024
			Structure InformationAADTTruck PctStr NumberNH1,50070130037N	
OLD US 51 BUS N MAIN ST N WATER ST	I-72 TO ILL 121 IN DECATUR Miles = 2.68	RESURFACING ADA IMPROVEMENTS	\$3,350,000 MACON	4 2020-2024
Roadway InformationMilesRoughness(IF2.21ACCEPTABL0.47ACCEPTABL	E 0.15 20,041 4.5 Y			
OLD US 51 BUS N MAIN ST N WATER ST	I-72 TO ILL 121 IN DECATUR	LAND ACQUISITION	\$50,000 MACON	1 2020-2024

					MYP	P Years
Route/Street	Location	Improvements	Est. Cost	County	Past	Current
OLD US 51 BUS N MAIN ST N WATER ST	SPRING CREEK 0.3 MI N OF PERSHING RD IN DECATUR PRESERVATION PROJECT	BRIDGE JOINT REPAIR	\$160,000	MACON	4 2	2020-2024
OLD US 51 BUS N MAIN ST FRANKLIN ST N WATER ST	ILL 121 TO US 36 IN DECATUR Miles = 4.27	RESURFACING ADA IMPROVEMENTS	\$4,440,000	MACON	4 2	2020-2024
Roadway Information Miles Roughness(IF 2.13 NOT ACCEPTA 2.14 ACCEPTABL	BLE 0.17 12,470 2.9 Y					
OLD US 51 BUS N MAIN ST FRANKLIN ST N WATER ST	ILL 121 TO US 36 IN DECATUR	LAND ACQUISITION	\$450,000	MACON	1 2	2020-2024
TRIMBLE RD	ILL 1 TO 1150TH AVE	JURISDICTIONAL TRANSFER	\$1,776,000	CRAWFORD	1	2019
VARIOUS	STRUCTURE PRESERVATION	MISCELLANEOUS	\$1,900,000	DISTRICT-WIDE	1 2	2020-2024
VARIOUS	ON-CALL ENGINEERING	P.E. (PHASE I) P.E. (PHASE II) PRELIMINARY ENGINEERING	\$500,000	DISTRICT-WIDE	5	2019
VARIOUS	ON-CALL ENGINEERING	P.E. (PHASE I) P.E. (PHASE II) PRELIMINARY ENGINEERING	\$2,500,000	DISTRICT-WIDE	5 2	2020-2024

					M	P Years
Route/Street	Location	Improvements	Est. Cost	County	Pas	t Current
VARIOUS	PAVEMENT PRESERVATION	MISCELLANEOUS PROJECTS	\$5,500,000	DISTRICT-WIDE	1	2020-2024
VARIOUS	DISTRICTWIDE SURVEYS	P.E. SURVEYS (PHASE I) P.E. SURVEYS (PHASE II) P.E. SURVEYS (ROW)	\$500,000	DISTRICT-WIDE	2	2020-2024
VARIOUS	HIGHWAY SAFETY IMPROVEMENT PROGRAM PROJECTS	SAFETY IMPROVEMENTS	\$2,171,000	DISTRICT-WIDE	6	2019
VARIOUS	HIGHWAY SAFETY IMPROVEMENT PROGRAM PROJECTS	SAFETY IMPROVEMENTS	\$20,395,000	DISTRICT-WIDE	5	2020-2024
VARIOUS	BRIDGE DECK SEALING	BRIDGE DECK SEALING	\$404,000	EFFINGHAM FAYETTE CLARK CLAY COLES CRAWFORD JASPER RICHLAND	5	2019
	PRESERVATION PROJECT			RICHEAND		
VARIOUS	BRIDGE DECK SEALING	BRIDGE DECK SEALING	\$300,000	LAWRENCE WABASH WAYNE	3	2020-2024
	PRESERVATION PROJECT			EDWARDS		
VARIOUS	BRIDGE DECK SEALING	BRIDGE DECK SEALING	\$1,350,000	DISTRICT-WIDE	3	2020-2024
	PRESERVATION PROJECT					
VARIOUS	CHANGE ORDER RESERVE	CHANGE ORDERS	\$710,000	DISTRICT-WIDE	2	2019

					M	P Years
Route/Street	Location	Improvements	Est. Cost	County	Pas	t Current
VARIOUS	CHANGE ORDER RESERVE	CHANGE ORDERS	\$4,170,000	DISTRICT-WIDE	2	2020-2024
VARIOUS	DISTRICT MISCELLANEOUS	MISCELLANEOUS PROJECTS	\$1,000,000	DISTRICT-WIDE	5	2019
VARIOUS	DISTRICT MISCELLANEOUS	MISCELLANEOUS PROJECTS	\$2,500,000	DISTRICT-WIDE	5	2020-2024
VARIOUS	MISCELLANEOUS UTILITY ADJUSTMENTS	UTILITY ADJUSTMENT	\$200,000	DISTRICT-WIDE	5	2019
VARIOUS	MISCELLANEOUS UTILITY ADJUSTMENTS	UTILITY ADJUSTMENT	\$1,000,000	DISTRICT-WIDE	5	2020-2024
VARIOUS	MISCELLANEOUS RAILROAD FLAGGERS	RR FLAGGER	\$100,000	DISTRICT-WIDE	5	2019
VARIOUS	MISCELLANEOUS RAILROAD FLAGGERS	RR FLAGGER	\$700,000	DISTRICT-WIDE	5	2020-2024
VARIOUS	WETLAND BANK IN WAYNE CO	LAND ACQUISITION WETLAND CREDITS	\$2,000,000	WAYNE	2	2019
VARIOUS	MISCELLANEOUS LAND ACQUISITION	LAND ACQUISITION	\$350,000	DISTRICT-WIDE	5	2019
VARIOUS	MISCELLANEOUS LAND ACQUISITION	LAND ACQUISITION	\$1,500,000	DISTRICT-WIDE	5	2020-2024

					M	YP Years
Route/Street	Location	Improvements	Est. Cost	County	Pas	t Current
VARIOUS	PRE-LAND ACQUISITION ACTIVITY	PRE-ACQUISITION ACTIVITY	\$50,000	DISTRICT-WIDE	5	2019
VARIOUS	PRE-LAND ACQUISITION ACTIVITY	PRE-ACQUISITION ACTIVITY	\$250,000	DISTRICT-WIDE	5	2020-2024
VARIOUS	POST-LAND ACQUISITION ACTIVITY	POST-ACQUISITION ACTIVITY	\$50,000	DISTRICT-WIDE	5	2019
VARIOUS	POST-LAND ACQUISITION ACTIVITY	POST-ACQUISITION ACTIVITY	\$250,000	DISTRICT-WIDE	5	2020-2024
VARIOUS	CONSULTANT SERVICES FOR LAND ACQUISITION	LAND ACQUISITION	\$200,000	DISTRICT-WIDE	3	2019
VARIOUS	CONSULTANT SERVICES FOR LAND ACQUISITION	LAND ACQUISITION	\$1,000,000	DISTRICT-WIDE	3	2020-2024

DISTRICT 7

FY 2019-2022

PROPOSED LOCAL PROJECTS

					M	P Years
Route/Street	Location	Improvements	Est. Cost	County	Pas	t Current
13TH ST	OVER CONRAD RR	BRIDGE REMOVAL/DEMOLITION	\$150,000	LAWRENCE	8	2020-2024
13TH ST	OVER CONRAD RR	CONSTRUCTION ENGINEERING	\$12,000	LAWRENCE	7	2020-2024
1050 E RD	AT DRAINAGE DITCH 2 MI E OF BONE GAP	BRIDGE REPLACEMENT	\$135,000	EDWARDS	7	2020-2024
1050 N RD	BURMA RD TO ILL 130 Miles = 6.02	RESURFACING	\$750,000	CUMBERLAND	5	2020-2024
1100 E RD	AT UNNAMED STREAM 4.8 MI SE OF MOWEAQUA	BRIDGE REPLACEMENT	\$280,000	SHELBY	11	2020-2024
1100 E RD	AT MUD CREEK 1.6 MI W OF HENTON	BRIDGE REPLACEMENT	\$400,000	SHELBY	2	2019
1400 N RD	AT TWO MILE BRANCH 2 MI E OF SULLIVAN	BRIDGE REPLACEMENT	\$325,000	MOULTRIE	3	2020-2024
1420 N RD	AT BRANCH ELM RIVER DRAIN 3.5 MI SW OF MT ERIE	BRIDGE REPLACEMENT	\$300,000	WAYNE	5	2019
1420 N RD	AT BRANCH ELM RIVER DRAIN 3.5 MI SW OF MT ERIE	CONSTRUCTION ENGINEERING	\$25,000	WAYNE	1	2019
1600 E RD	AT BEAVER POND DRAINAGE DITCH 3 MI E OF PINKSTAFF	BRIDGE REPLACEMENT	\$150,000	LAWRENCE	12	2020-2024

					M	P Years
Route/Street	Location	Improvements	Est. Cost	County	Pas	t Current
1700 N RD	AT PANTHER CREEK 2 MI S OF HORD	BRIDGE REPLACEMENT	\$270,000	CLAY	4	2020-2024
1700N	AT JONATHAN CREEK 2 MI S OF CADWELL	BRIDGE REPLACEMENT	\$325,000	MOULTRIE	4	2019
1750 N RD	AT SAND CREEK 2.2 MI N OF WINDSOR	BRIDGE REPLACEMENT	\$250,000	SHELBY	2	2019
1800 N RD	AT JONATHAN CREEK 1 MI S OF CADWELL	BRIDGE REPLACEMENT	\$250,000	MOULTRIE	7	2020-2024
1900 E RD	AT UNNAMED STREAM 2.1 MI NW OF FINDLAY	BRIDGE REPLACEMENT	\$135,000	SHELBY	9	2020-2024
200 N RD	AT UNNAMED STREAM 4.5 MI SW OF STEWARDSON	BRIDGE REPLACEMENT	\$280,000	SHELBY	15	2020-2024
2000E	CH 23 TO WAYNE CO LINE Miles = 3.07	PAVING	\$600,000	CLAY	7	2020-2024
200TH AVE	AT LITTLE MUDDY CREEK	P.E. (PHASE I) P.E. (PHASE II)	\$20,000	EFFINGHAM	2	2019
200TH AVE	AT LITTLE MUDDY CREEK	BRIDGE REPLACEMENT	\$200,000	EFFINGHAM	2	2019
225 N RD	AT BECKS CREEK 2.6 MI NW OF HERRICK	BRIDGE REPLACEMENT	\$440,000	SHELBY	6	2020-2024

				IVI Y	P Years
Location	Improvements	Est. Cost	County	Past	Current
AT BECKS CREEK 2.6 MI NW OF HERRICK	CONSTRUCTION ENGINEERING	\$25,000	SHELBY	6	2020-2024
AT STREAM 3.6 MI W OF STRASBURG	BRIDGE REPLACEMENT	\$400,000	SHELBY	1	2019
AT UNNAMED STREAM 3.7 MI SE OF MOWEAQUA	BRIDGE REPLACEMENT	\$280,000	SHELBY	14	2020-2024
AT RICHLAND CREEK 2 MI W OF STRASBURG	BRIDGE REPLACEMENT	\$500,000	SHELBY	3	2020-2024
AT WOLF CREEK 2.8 MI SW OF STRASBURG	BRIDGE REPLACEMENT	\$280,000	SHELBY	11	2020-2024
EFFINGHAM CO LINE TO ILL 37 Miles = 4.92	RESURFACING	\$2,046,000	FAYETTE	4	2019
EFFINGHAM CO LINE TO ILL 37	CONSTRUCTION ENGINEERING	\$80,000	FAYETTE	4	2019
AT NEWTON BRANCH 2 MI E OF MT ERIE	BRIDGE REPLACEMENT	\$275,000	WAYNE	1	2020-2024
AT LITTLE WABASH RIVER 4.7 MI W OF SIGEL	BRIDGE REPLACEMENT	\$300,000	SHELBY	13	2020-2024
1750 N RD TO 1400 N RD Miles = 3.52	RESURFACING	\$735,000	WABASH	10	2020-2024
· · · · · · · · · · · · · · · · · · ·	AT BECKS CREEK 2.6 MI NW OF HERRICK AT STREAM 3.6 MI W OF STRASBURG AT UNNAMED STREAM 3.7 MI SE OF MOWEAQUA AT RICHLAND CREEK 2 MI W OF STRASBURG AT WOLF CREEK 2.8 MI SW OF STRASBURG EFFINGHAM CO LINE TO ILL 37 Miles = 4.92 EFFINGHAM CO LINE TO ILL 37 AT NEWTON BRANCH 2 MI E OF MT ERIE AT LITTLE WABASH RIVER 4.7 MI W OF SIGEL 1750 N RD TO 1400 N RD	AT BECKS CREEK 2.6 MI NW OF HERRICK CONSTRUCTION ENGINEERING AT STREAM 3.6 MI W OF STRASBURG BRIDGE REPLACEMENT AT UNNAMED STREAM 3.7 MI SE OF MOWEAQUA BRIDGE REPLACEMENT AT UNNAMED STREAM 3.7 MI SE OF MOWEAQUA BRIDGE REPLACEMENT AT RICHLAND CREEK 2 MI W OF STRASBURG BRIDGE REPLACEMENT AT WOLF CREEK 2.8 MI SW OF STRASBURG BRIDGE REPLACEMENT EFFINGHAM CO LINE TO ILL 37 RESURFACING EFFINGHAM CO LINE TO ILL 37 CONSTRUCTION ENGINEERING AT NEWTON BRANCH 2 MI E OF MT ERIE BRIDGE REPLACEMENT AT LITTLE WABASH RIVER 4.7 MI W OF SIGEL BRIDGE REPLACEMENT 1750 N RD TO 1400 N RD RESURFACING	AT BECKS CREEK 2.6 MI NW OF HERRICK CONSTRUCTION ENGINEERING \$25,000 AT STREAM 3.6 MI W OF STRASBURG BRIDGE REPLACEMENT \$400,000 AT UNNAMED STREAM 3.7 MI SE OF MOWEAQUA BRIDGE REPLACEMENT \$280,000 AT RICHLAND CREEK 2 MI W OF STRASBURG BRIDGE REPLACEMENT \$280,000 AT WOLF CREEK 2.8 MI SW OF STRASBURG BRIDGE REPLACEMENT \$280,000 EFFINGHAM CO LINE TO ILL 37 RESURFACING \$2,046,000 EFFINGHAM CO LINE TO ILL 37 CONSTRUCTION ENGINEERING \$80,000 AT NEWTON BRANCH 2 MI E OF MT ERIE BRIDGE REPLACEMENT \$275,000 AT LITTLE WABASH RIVER 4.7 MI W OF SIGEL BRIDGE REPLACEMENT \$300,000 1750 N RD TO 1400 N RD RESURFACING \$735,000	AT BECKS CREEK 2.6 MI NW OF HERRICK CONSTRUCTION ENGINEERING \$25,000 SHELBY AT STREAM 3.6 MI W OF STRASBURG BRIDGE REPLACEMENT \$400,000 SHELBY AT UNNAMED STREAM 3.7 MI SE OF MOWEAQUA BRIDGE REPLACEMENT \$280,000 SHELBY AT RICHLAND CREEK 2 MI W OF STRASBURG BRIDGE REPLACEMENT \$280,000 SHELBY AT WOLF CREEK 2.8 MI SW OF STRASBURG BRIDGE REPLACEMENT \$280,000 SHELBY AT WOLF CREEK 2.8 MI SW OF STRASBURG BRIDGE REPLACEMENT \$280,000 SHELBY EFFINGHAM CO LINE TO ILL 37 RESURFACING \$2,046,000 FAYETTE EFFINGHAM CO LINE TO ILL 37 CONSTRUCTION ENGINEERING \$80,000 FAYETTE AT NEWTON BRANCH 2 MI E OF MT ERIE BRIDGE REPLACEMENT \$275,000 WAYNE AT LITTLE WABASH RIVER 4.7 MI W OF SIGEL BRIDGE REPLACEMENT \$300,000 SHELBY 1750 N RD TO 1400 N RD RESURFACING \$735,000 WABASH	AT BECKS CREEK 2.6 MI NW OF HERRICK CONSTRUCTION ENGINEERING \$25,000 SHELBY 6 AT STREAM 3.6 MI W OF STRASBURG BRIDGE REPLACEMENT \$400,000 SHELBY 1 AT UNNAMED STREAM 3.7 MI SE OF MOWEAQUA BRIDGE REPLACEMENT \$280,000 SHELBY 14 AT RICHLAND CREEK 2 MI W OF STRASBURG BRIDGE REPLACEMENT \$280,000 SHELBY 3 AT WOLF CREEK 2.8 MI SW OF STRASBURG BRIDGE REPLACEMENT \$280,000 SHELBY 11 EFFINGHAM CO LINE TO ILL 37 RESURFACING \$2,046,000 FAYETTE 4 EFFINGHAM CO LINE TO ILL 37 CONSTRUCTION ENGINEERING \$80,000 FAYETTE 4 AT NEWTON BRANCH 2 MI E OF MT ERIE BRIDGE REPLACEMENT \$275,000 WAYNE 1 AT LITTLE WABASH RIVER 4.7 MI W OF SIGEL BRIDGE REPLACEMENT \$300,000 SHELBY 13 1750 N RD TO 1400 N RD RESURFACING \$735,000 WABASH 10

					MYP Year	
Route/Street	Location	Improvements	Est. Cost	County	Pas	t Current
400 E RD	1750 N RD TO 1300 N RD Miles = 4.57	RESURFACING	\$1,355,000	WABASH	7	2020-2024
600 N	AT UNNAMED STREAM 1 MI S OF COLES CO AIRPORT	BRIDGE REPLACEMENT	\$500,000	COLES	1	2020-2024
650 E RD	AT DRAINAGE DITCH 1.5 MI S OF KEENSBURG	BRIDGE REPLACEMENT	\$293,000	WABASH	5	2020-2024
675 N RD	AT WHITLEY CREEK 2.5 MI N OF GAYS	BRIDGE REPLACEMENT	\$312,000	MOULTRIE	1	2020-2024
900 N RD	AT RICHLAND CREEK 1.9 MI W OF STRASBURG	BRIDGE REPLACEMENT	\$300,000	SHELBY	5	2020-2024
900 N RD	AT DRAKE CREEK 4.5 MI E OF STRASBURG	BRIDGE REPLACEMENT	\$300,000	SHELBY	1	2020-2024
950 E RD	AT BECKS CREEK 3.2 MI S OF TOWER HILL	BRIDGE REPLACEMENT	\$240,000	SHELBY	7	2020-2024
BROADWAY ST	ILL 121 TO W MAIN ST Miles = 0.29	RECONSTRUCTION	\$1,195,000	MACON	3	2019
BUCK LN	AT CROOKED CREEK 0.5 MI E OF FAYETTE CO LINE	BRIDGE REPLACEMENT	\$320,000	CLAY	1	2020-2024
BUCK LN	AT CROOKED CREEK 0.5 MI E OF FAYETTE CO LINE	CONSTRUCTION ENGINEERING	\$15,000	CLAY	1	2020-2024

					M	'P Years
Route/Street	Location	Improvements	Est. Cost	County	Pas	t Current
CH 1 E 1000N RD	US 45 TO ILL 121 Miles = 4.06	RESURFACING	\$900,000	CUMBERLAND	3	2019
CH 1 BONE GAP RD	E 1300 N RD TO ILL 15 Miles = 4.10	RECONSTRUCTION	\$1,738,000	EDWARDS	12	2020-2024
CH 1 BONE GAP RD	E 1300 N RD TO ILL 15 Miles = 0.01	RECONSTRUCTION	\$340,000	EDWARDS	7	2020-2024
	SURFACE TRANSPORTATION PRIORITIES PROJECT. THIS EARMARK WILL BE FUNDED SEPARATELY.					
CH 2 BETHANY / FINDLAY RD	MOULTRIE CO LINE TO FINDLAY NCL Miles = 3.54	RESURFACING	\$3,000,000	SHELBY	3	2020-2024
CH 2 E 2000TH AVE	JASPER CO LINE TO N 700TH ST IN ANNAPOLIS Miles = 7.16	RESURFACING	\$2,400,000	CRAWFORD	2	2020-2024
CH 3 SAILOR SPRINGS RD	AT LITTLE WABASH RIVER 0.5 MI E OF LOUISVILLE	BRIDGE REPLACEMENT	\$5,520,000	CLAY	4	2020-2024
	ILLINOIS MAJOR BRIDGE PROGRAM LOCAL PROJECT; CON	NTINGENT UPON LOCAL AGENCY PROVIDING M	IATCHING FUNDS.			
CH 3 SAILOR SPRINGS RD	AT LITTLE WABASH RIVER 0.5 MI E OF LOUISVILLE	CONSTRUCTION ENGINEERING	\$180,000	CLAY	4	2020-2024
	ILLINOIS MAJOR BRIDGE PROGRAM LOCAL PROJECT; CON	ITINGENT UPON LOCAL AGENCY PROVIDING M	IATCHING FUNDS.			
CH 5 MAIN ST	N 2075 E RD TO N 9TH ST Miles = 6.24	RESURFACING	\$2,139,000	SHELBY	1	2019
CH 6 E 1600TH AVE	AT LAKE SARA 3 MI SE OF SHUMWAY	BRIDGE REHABILITATION	\$450,000	EFFINGHAM	15	2019

					MYP Years		
Route/Street	Location	Improvements	Est. Cost	County	Past	Current	
CH 6 E 1600TH AVE 1000TH ST	BEACH RD TO ILL 32/33 Miles = 2.03	RESURFACING	\$2,000,000	EFFINGHAM	6	2020-2024	
CH 6 E 1600TH AVE 1000TH ST	BEACH RD TO ILL 32/33	CONSTRUCTION ENGINEERING	\$80,000	EFFINGHAM	5	2020-2024	
CH 8 300 N RD	AT HONEY CREEK 2 MI SE OF HARDINVILLE	BRIDGE REPLACEMENT	\$400,000	CRAWFORD	9	2020-2024	
CH 10 CH 26 400TH RD 420TH ST	CH 10 / CH 26 / 400TH RD: ILL 49 TO 420TH ST; CH 26 / 420TH ST: 400TH RD TO CRAWFORD CO LINE Miles = 5.34	RESURFACING	\$2,540,000	CLARK	5	2020-2024	
CH 12 BROWNS / GRAYVILLE RD	E 450N RD TO ILL 1 Miles = 2.42	RESURFACING	\$890,000	EDWARDS	4	2020-2024	
CH 13 HARRISON ST	ILL 130 TO ILL 49 Miles = 6.27	RECONSTRUCTION	\$748,000	JASPER	7	2020-2024	
CH 16	SYLVITE DR TO RICHLAND CO LINE Miles = 3.01	PAVING	\$600,000	CLAY	7	2020-2024	
CH 16 E 1000TH AVE	AT BISHOP CREEK 3 MI W OF DIETERICH	BRIDGE REPLACEMENT	\$400,000	EFFINGHAM	1	2020-2024	
CH 18 SCHOOL RD	AT DITCH 4.4 MI NE OF ARGENTA	BRIDGE REPLACEMENT	\$300,000	MACON	3	2019	

					MYF	P Years
Route/Street	Location	Improvements	Est. Cost	County	Past	Current
CH 21 KENNEY RD	AT SOUTH FORK CREEK 3 MI NW OF WARRENSBURG	BRIDGE REPLACEMENT	\$500,000	MACON	6	2019
CH 23 900 N RD	N 875 ST TO SAINT PETER WCL	MISCELLANEOUS	\$800,000	FAYETTE	4 2	2020-2024
CH 23 900 N RD	N 875 ST TO SAINT PETER WCL	CONSTRUCTION ENGINEERING	\$80,000	FAYETTE	4 2	2020-2024
CH 24 REA'S BRIDGE RD	AT LAKE DECATUR N OF US 36 (WEST SIDE)	BRIDGE REPLACEMENT	\$10,000,000	MACON	6 2	2020-2024
	ILLINOIS MAJOR BRIDGE PROGRAM LOCAL PROJECT; C	CONTINGENT UPON LOCAL AGENCY PROVIDING M	ATCHING FUNDS.			
CH 24 REA'S BRIDGE RD	AT LAKE DECATUR N OF US 36 (EAST SIDE)	BRIDGE REPLACEMENT	\$10,000,000	MACON	6 2	2020-2024
CH 25 ARGENTA RD	ILL 48 TO I-72 RAMP (WB) Miles = 1.45	RECONSTRUCTION	\$1,600,000	MACON	10 2	2020-2024
CH 25 1100 E RD	CLAY CO LINE TO 1800 N RD Miles = 6.09	RESURFACING	\$1,430,000	WAYNE	7 2	2020-2024
CH 25 1100 E RD	CLAY CO LINE TO 1800 N RD	CONSTRUCTION ENGINEERING	\$64,000	WAYNE	6 2	2020-2024
CH 27 DAMERY RD	AT UNNAMED STREAM & AT SPRING CREEK 3.1 MI NE OF BLUE MOUND	BRIDGE REPLACEMENT	\$300,000	MACON	3 2	2020-2024

					MY	P Years
Route/Street	Location	Improvements	Est. Cost	County	Past	Current
CH 30 MAIN ST	AT FINLEY CREEK IN MT ZION	BRIDGE REPLACEMENT	\$600,000	MACON	8	2020-2024
CH 41	AT ROBINSON CREEK 0.6 MI S OF WESTERVELT	BRIDGE REPLACEMENT	\$1,025,000	SHELBY	1	2020-2024
	ILLINOIS MAJOR BRIDGE PROGRAM LOCAL PROJECT; CC	NTINGENT UPON LOCAL AGENCY PROVIDING M	ATCHING FUNDS.			
CH 41	AT ROBINSON CREEK 0.6 MI S OF WESTERVELT	CONSTRUCTION ENGINEERING	\$203,000	SHELBY	1	2020-2024
	ILLINOIS MAJOR BRIDGE PROGRAM LOCAL PROJECT; CC	NTINGENT UPON LOCAL AGENCY PROVIDING M	ATCHING FUNDS.			
CH 57 85TH ST	0.3 MI S OF BENTONVILLE RD TO 0.2 MI S OF LEHMAN RD	BRIDGE REPLACEMENT MISCELLANEOUS	\$2,700,000	MACON	12	2020-2024
CR 1400 N	AT LITTLE DRY FORK 6 MI N OF SIMS	BRIDGE REPLACEMENT	\$150,000	WAYNE	10	2020-2024
CR 2080E	AT POLECAT CREEK 3.8 MI SW OF ASHMORE	BRIDGE REPLACEMENT	\$250,000	COLES	1	2020-2024
CR 2515 E	AT BRANCH LITTLE WABASH RIVER 1.7 MI W OF GOLDEN GATE	BRIDGE REPLACEMENT	\$300,000	WAYNE	1	2019
CR 2515 E	AT BRANCH LITTLE WABASH RIVER 1.7 MI W OF GOLDEN GATE	CONSTRUCTION ENGINEERING	\$25,000	WAYNE	1	2019
CUMBERLAND RD	AT EMBARRAS RIVER OVERFLOW 0.5 MI W OF GREENUP	BRIDGE REPLACEMENT	\$500,000	CUMBERLAND	7	2019

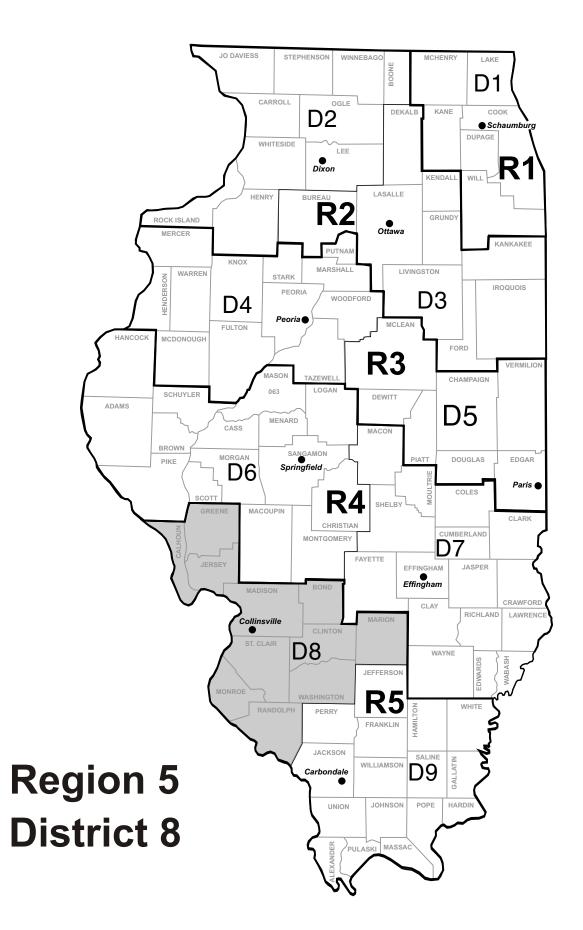
					M	YP Years
Route/Street	Location	Improvements	Est. Cost	County	Pas	t Current
E 1200 RD	LAWRENCE CO LINE TO CH 11 Miles = 2.04	RESURFACING	\$61,000	WABASH	1	2020-2024
E 1250 N RD	AT LAKE MATTOON 1.5 MI N OF NEOGA	BRIDGE REPLACEMENT	\$500,000	CUMBERLAND	3	2020-2024
E 1320 N RD	AT DRAINAGE DITCH 3 MI E OF GEFF	BRIDGE REPLACEMENT	\$250,000	WAYNE	5	2020-2024
E 1550 N RD	AT HURRICANE CREEK 4.5 MI W OF VANDALIA	BRIDGE REPLACEMENT	\$575,000	FAYETTE	3	2019
E 3200 AVE	AT RAMSEY CREEK 3.5 MI NW OF RAMSEY	BRIDGE REPLACEMENT	\$500,000	FAYETTE	1	2019
GADDE BRIDGE LN	AT FOX RIVER TRIB 0.5 MI W OF OLNEY	BRIDGE REPLACEMENT	\$300,000	RICHLAND	1	2020-2024
GOLDENEYE RD	AT BUCK CREEK 3.5 MI SE OF OSKALOOSA	BRIDGE REPLACEMENT	\$180,000	CLAY	5	2020-2024
GOLDENEYE RD	AT BUCK CREEK 3.5 MI SE OF OSKALOOSA	CONSTRUCTION ENGINEERING	\$16,000	CLAY	2	2020-2024
HIGGIN SWITCH RD	SUGAR CREEK TRIB 2.5 MI E OF NOBLE	BRIDGE REPLACEMENT	\$200,000	RICHLAND	10	2020-2024
HONEY LOCUST LN	AT UNNAMED CREEK 0.5 MI W OF XENIA	BRIDGE REPLACEMENT	\$265,000	CLAY	6	2020-2024

					MYP Years	
Route/Street	Location	Improvements	Est. Cost	County	Pas	t Current
HONEY LOCUST LN	AT UNNAMED CREEK 0.5 MI W OF XENIA	CONSTRUCTION ENGINEERING	\$16,000	CLAY	1	2020-2024
LOXA RD	900 N TO CH 1 Miles = 1.02	WIDENING & RESURFACING	\$600,000	COLES	6	2020-2024
MADISON AVE 11TH ST	MADISON AVE: JEFFERSON AVE TO 7TH ST; 11TH ST: LINCOLN AVE TO MADISON AVE Miles = 1.01	RESURFACING	\$450,000	COLES	2	2020-2024
MARIGOLD LN	AT ELM CREEK 2.5 MI SE OF FLORA	BRIDGE REPLACEMENT	\$420,000	CLAY	8	2020-2024
MOUND RD	AT SPRING CREEK 0.1 MI E OF NEELEY AVE & 0.1 MI E OF MOUNDFORD AVE	BRIDGE REHABILITATION	\$2,375,000	MACON	1	2019
MT GILEAD LN	AT FOX RIVER 2.5 MI SW OF DUNDAS	BRIDGE REPLACEMENT	\$900,000	RICHLAND	13	2020-2024
N 1400 ST	AT FLAT CREEK 5 MI SE OF SHOBONIER	BRIDGE REPLACEMENT	\$350,000	FAYETTE	1	2020-2024
N 1900 BLVD	AT UNNAMED CREEK 3 MI S OF LANCASTER	BRIDGE REPLACEMENT	\$138,000	WABASH	8	2020-2024
N 2000TH ST	AT DIETERICH CREEK 2 MI N OF ELLIOTSTOWN	BRIDGE REPLACEMENT	\$250,000	EFFINGHAM	1	2020-2024
N 300TH ST	AT UNNAMED CREEK 0.5 MI SE OF OBLONG	BRIDGE REPLACEMENT	\$250,000	CRAWFORD	2	2019

					M	P Years
Route/Street	Location	Improvements	Est. Cost	County	Pas	t Current
N 400TH ST	AT LIMESTONE CREEK 3.5 MI W OF EDGEWOOD	BRIDGE REPLACEMENT	\$200,000	EFFINGHAM	1	2019
OAK MOUND LN	AT RACCOON CREEK 4 MI W OF FLORA	BRIDGE REPLACEMENT	\$320,000	CLAY	1	2019
OAK MOUND LN	AT RACCOON CREEK 4 MI W OF FLORA	CONSTRUCTION ENGINEERING	\$15,000	CLAY	1	2019
OAK ST 5TH ST	OAK ST: COLLEGE DR TO POPLAR ST & ILL 15 TO W 3RD ST; 5TH ST: OAK ST TO N MULBERRY ST Miles = 2.30	RESURFACING INTERMITTENT	\$600,000	WABASH	4	2020-2024
QUARTZ LN	AT HURRICANE CREEK 3 MI S OF WENDELIN	BRIDGE REPLACEMENT	\$300,000	CLAY	1	2019
QUARTZ LN	AT HURRICANE CREEK 3 MI S OF WENDELIN	CONSTRUCTION ENGINEERING	\$12,000	CLAY	1	2019
STRAWN RD	AT WILLOW BRANCH 3.3 MI NE OF NIANTIC	BRIDGE REPLACEMENT	\$250,000	MACON	1	2020-2024
TR 68 N 400 ST	AT LITTLE CREEK 2 MI E OF PIERCEBURG	BRIDGE REPLACEMENT	\$300,000	CRAWFORD	4	2019
TR 131 1600 N	AT UNNAMED STREAM 1.7 MI NW OF WINDSOR	BRIDGE REPLACEMENT	\$145,000	SHELBY	9	2020-2024
TR 193 E 850TH AVE	AT BIG CREEK & UNNAMED CREEK 2 MI SE OF OBLONG	BRIDGE REPLACEMENT	\$600,000	CRAWFORD	3	2019

					M	YP Years
Route/Street	Location	Improvements	Est. Cost	County	Pas	t Current
TR 257 WABASH CANNON BALL RD	AT WABASH RIVER OVERFLOW	BRIDGE REPLACEMENT	\$6,230,000	LAWRENCE	4	2020-2024
	ILLINOIS MAJOR BRIDGE PROGRAM LOCAL PROJECT; CO	NTINGENT UPON LOCAL AGENCY PROVIDING MA	TCHING FUNDS.			
TR 257 WABASH CANNON BALL RD	AT WABASH RIVER OVERFLOW	CONSTRUCTION ENGINEERING	\$200,000	LAWRENCE	4	2020-2024
	ILLINOIS MAJOR BRIDGE PROGRAM LOCAL PROJECT; COI					
TR 373 350 N RD	AT BECKS CREEK 5.4 MI SE OF OCONEE	BRIDGE REPLACEMENT	\$440,000	SHELBY	15	2020-2024
TR 383 1100 N RD	AT LITTLE DRY FORK 3 MI NE OF SIMS	BRIDGE REPLACEMENT	\$300,000	WAYNE	6	2019
VARIOUS	VARIOUS LOCATIONS IN CLAY CO	P.E. (BRIDGE INSPECTION)	\$20,000	CLAY	1	2019
VARIOUS	VARIOUS LOCATIONS IN LAWRENCE CO	P.E. (BRIDGE INSPECTION)	\$16,000	LAWRENCE	1	2019
VARIOUS	VARIOUS LOCATIONS IN ST FRANCISVILLE	P.E. (BRIDGE INSPECTION)	\$100,000	LAWRENCE	1	2019
VARIOUS	VARIOUS LOCATIONS IN OREANA	MISCELLANEOUS	\$1,500,000	MACON	7	2020-2024
	SAFETEA-LU TRANSPORTATION IMPROVEMENT PROJECT THIS EARMARK WILL BE FUNDED SEPARATELY.	STATE AND OR LOCAL MATCH REQUIRED. PRO	JECT REQUIRES ADDI1	TIONAL STATE OR LOCAL FUI	NDS TO FU	'LLY IMPLEM

				County	MYP Years		
Route/Street	Location	Improvements	Est. Cost		Past	Current	
VARIOUS	VARIOUS LOCATIONS IN ROBINSON	RECONSTRUCTION	\$335,000	CRAWFORD	5	2020-2024	
VARIOUS	VARIOUS LOCATIONS IN JASPER CO	BIT SURFACE TREATMENT-A1	\$284,000	JASPER	3	2019	
VARIOUS	VARIOUS LOCATIONS IN JASPER CO	BIT SURFACE TREATMENT-A1	\$295,000	JASPER	3	2020-2024	
VARIOUS	VARIOUS LOCATIONS IN JASPER CO	BIT SURFACE TREATMENT-A1	\$330,000	JASPER	2	2020-2024	
W JOHNSON ST	5TH ST TO 4TH ST Miles = 0.07	RECONSTRUCTION	\$250,000	FAYETTE	7	2020-2024	
W JOHNSON ST	5TH ST TO 4TH ST	CONSTRUCTION ENGINEERING	\$14,000	FAYETTE	7	2020-2024	
W SCHOOL RD 2400 N	AT UNNAMED STREAM 6.5 MI NW OF WARRENSBURG	BRIDGE REPLACEMENT	\$250,000	MACON	1	2020-2024	
WOOD ST	AT S MARTIN LUTHER KING JR DR Miles = 0.01	ADDITIONAL LANES	\$1,500,000	MACON	5	2020-2024	



TRANSPORTATION PROGRAM SUMMARY ILLINOIS DEPARTMENT OF TRANSPORTATION REGION 5, DISTRICT 8, COLLINSVILLE

<u>Overview</u>

Highway District 8 encompasses 11 counties in southwestern Illinois and includes the cities of Centralia, East St. Louis, Alton, Belleville, Edwardsville, Jerseyville, Highland, Greenville, Mascoutah and Chester, plus many smaller communities which serve as satellites for the larger employment centers. The state highway system in District 8 consists of 1,804 miles of highways and 1,010 bridges, supporting 16.3 million vehicle miles of travel daily.

State Program

The program for state and local highways will average \$1.84 billion annually for the FY 2019-2024 period. Approximately \$807 million will be provided during FY 2019-2024 for improvements to state highways in District 8. The following table summarizes anticipated accomplishments on the state highway system in District 8 during this time frame.

FY 2019-2024 Programmed Improvements

Roadway Maintenance	
Interstate NHS (miles)	26
Non-Interstate NHS (miles)	59
Non-NHS Marked (miles)	41
Non-NHS Unmarked (miles)	3
<u>Bridges</u>	
Interstate NHS (Sq. Ft.)	1,220,074
Non-Interstate NHS (Sq. Ft.)	68,579
Non-NHS Marked (Sq. Ft.)	111,622
Non-NHS Unmarked (Sq. Ft.)	24,764
Safety/System Modernization	
Interstate NHS (miles)	0
Non-Interstate NHS (miles)	0
Non-NHS Marked (miles)	0
Non-NHS Unmarked (miles)	0
Safety Locations (number)	2
System Expansion	
Interstate NHS (miles)	0
Non-Interstate NHS (miles)	3
Non-NHS Marked (miles)	0
Non-NHS Unmarked (miles)	1
New Bridges (Sq. Ft.)	0
Preservation	
Roads & Bridges (\$M)	43.945

Major Highway projects of interest that are tentatively scheduled during the FY 2019-2024 time frame include:

• Interstate 55/Interstate 64 at Poplar Street Collector Distributor eastbound from Poplar Street Bridge to Trendley Avenue in St. Clair County. A bridge deck overlay, a bridge new deck, bridge joint repair and bridge repair are programmed during FY 2020-2024 at a cost of \$33 million. A portion of this project has been approved for Illinois Major Bridge Program funding.

- Interstate 55/US 40/Illinois 3/Interstate 64 from Mississippi River to Interstate 64 (Tri-Level) Interchange in St. Clair County. Resurfacing on 2.7 miles and bridge rehabilitation are programmed during FY 2020-2024 at a cost of \$18.4 million.
- Interstate 57 from Jefferson County line to 0.7 mile north of Illinois 161 in Marion County. Reconstruction of 3.8 miles, ramp repair on 1.1 miles, bridge deck repairs, bridge approach roadway, bridge joint repair, bridge deck waterproofing, bridge painting and rip rap are programmed during FY 2020-2024 at a cost of \$25 million.
- Interstate 64 under Illinois 111 in St. Clair County. A bridge replacement, ramp repair, engineering for contract plans, land acquisition, utility adjustments, and construction engineering are programmed during FY 2019-2024 at a cost of \$28.5 million. Of this total, engineering for contract plans are programmed in FY 2019 at a cost of \$2 million. This project has been approved for Illinois Major Bridge Program funding.
- Interstate 70/US 40 from Madison County line to 0.3 mile west of Sugar Loaf Road in Bond County. Resurfacing on 7.8 miles, bridge repair, a bridge new deck, bridge painting, bridge joint repair, a bridge deck overlay, bridge deck sealing, culvert repair, wing wall repair, ramp repair, miscellaneous work and rip rap are programmed during FY 2020-2024 at a cost of \$28.4 million.
- Interstate 255/US 50 from 0.5 mile north of Illinois 157 to Collinsville Road in St. Clair and Madison Counties. Resurfacing on 17.3 miles, patching, ramp repair, bridge rehabilitation, a bridge new deck, bridge repair, shoulder repair, bridge deck waterproofing, rip rap, bridge joint repair, bridge deck sealing and bridge painting are programmed during FY 2020-2024 at a cost of \$96.1 million.
- Interstate 270 at Mississippi River in Madison County. A bridge replacement, engineering for contract plans, land acquisition, utility adjustments and construction engineering, are programmed during FY 2019-2024 at a cost of \$223.3 million. Of this total, engineering for contract plans is programmed in FY 2019 at a cost of \$2 million. There is an additional \$80,000 programmed during FY 2020-2024 for bridge deck sealing on the existing bridges. Illinois is the lead agency for the project with Missouri sharing equally in the bridge replacement and engineering costs.
- **US 67 at Delhi Bypass in Jersey County.** New construction of 3.2 miles of a four-lane expressway for the bypass around Delhi including new construction, grading, paving, drainage, signing and lighting are programmed during FY 2020-2024 at a cost of \$23 million. In addition, land acquisition and utility adjustments from the Madison County line to Jerseyville are programmed during FY 2020-2024 at a cost of \$1.4 million.
- Illinois 4 from 0.3 mile south of Interstate 55 to 0.1 mile south of Illinois 143. Resurfacing on 9.8 miles and new shoulders are programmed during FY 2020-2024 at a cost of \$16 million.
- Illinois 161 over Crooked Creek 8.6 miles east of Illinois 127 and over a creek 1 mile west of Centralia. A bridge replacement and culvert replacement are programmed in FY 2019 at a cost of \$22 million. This project has been approved for Illinois Major Bridge Program funding.
- King Bridge Ramps at the 3rd Street exit and ramps to Martin Luther King Drive, over Interstate 55/64 westbound, Missouri Avenue, relocated Illinois 3, Terminal Railroad Association and Union Pacific Railroads in East St. Louis 0.7 mile east of the Mississippi River and approach. A bridge replacement, bridge rehabilitation, bridge joint repair, bridge deck waterproofing, bridge deck sealing, bridge repair, bridge painting, lighting, railroad flagger, resurfacing on 1.3 miles and ramp repair are programmed in FY 2019 at a cost of \$36.2 million. The project on the King Bridge ramps over Interstate 55/64 westbound, Missouri Avenue, relocated Illinois 3, Terminal Railroad Association and Union Pacific Railroads in East St. Louis 0.7 mile east of the Mississippi River project has been approved for Illinois Major Bridge Program funding.

				MYP Years
Route/Street	Location	Improvements	Est. Cost County	Past Current
I 55 I 64 (WESTBOUND)	POPLAR ST COLLECTOR- DISTRIBUTOR 0.1 MI E OF POPLAR ST BRIDGE	BRIDGE REHABILITATION	\$7,300,000 ST. CLAIR	12 2019
			Structure InformationAADTTruck PctStr NumberNH3,00060820141Y	S Rating 3
I 55 I 64 (WESTBOUND)	POPLAR ST COLLECTOR-DISTRIBUTOR 0.1 MI E OF POPLAR ST BRIDGE	BRIDGE JOINT REPAIR	\$2,700,000 ST. CLAIR	1 2019
	PRESERVATION PROJECT			
I 55 I 64 (EASTBOUND)	POPLAR ST COLLECTOR- DISTRIBUTOR 0.2 MI E OF POPLAR ST BRIDGE	BRIDGE NEW DECK	\$25,000,000 ST. CLAIR	6 2020-2024
	ILLINOIS MAJOR BRIDGE PROGRAM PROJECT.			
			Structure InformationADTTruck PctStr NumberNH26,700170820144Y	S Rating 3
I 55 I 64 (EASTBOUND)	POPLAR ST COLLECTOR- DISTRIBUTOR 0.7 MI E OF POPLAR ST BRIDGE	BRIDGE DECK OVERLAY	\$7,200,000 ST. CLAIR	6 2020-2024
	ILLINOIS MAJOR BRIDGE PROGRAM PROJECT. PRESERVATION PROJECT			
I 55 I 64 I 64 EB CD	TRENDLEY AVE	BRIDGE REPAIR BRIDGE DECK OVERLAY BRIDGE JOINT REPAIR	\$800,000 ST. CLAIR	1 2020-2024

						MYF	P Years
Route/Street	Location	Improvements	Est. Cost	County		Past	Curren
I 55 I 64 US 40 (EASTBOUND)	POPLAR ST COMPLEX (MAINLINE)	BRIDGE JOINT REPAIR	\$1,100,000	ST. CLAIR		2 2	2020-202
(LASTBOOND)	PRESERVATION PROJECT						
I 55 I 64	POPLAR ST BRIDGE COMPLEX & ASSOCIATED ROADWAYS	P.E. (PHASE I) P.E. (PHASE II) P.E. (CONSULTANT TSL) P.E. (CONSULTANT PLANS) P.E. (BRIDGE INSPECTION)	\$1,250,000	ST. CLAIR		4	2019
I 55 US 40 ILL 3 I 64	MISSISSIPPI RIVER TO I-64 (TRI-LEVEL) INTCHG Miles = 2.73	RESURFACING BRIDGE REHABILITATION	\$18,400,000	ST. CLAIR		1 2	2020-202
Roadway Information			Structure Informa	tion			
Miles Roughnes	s(IRI) Rutting AADT Truck Pct NHS			k Pct Str Number	NHS	Rati	-
2.73 ACCEPTA	ABLE 0.12 60,681 10.0 Y		· ·	9 0820005	Y	5	
			, ,	9 0820007	Y	5	
			,	9 0820012	Y	5	
			· ·	9 0820013 I/A 0820135	Y N	5 5	
I 55 I 70 US 40	B & O, CONRAIL & TRRA RR IN EAST ST LOUIS	BRIDGE REHABILITATION BRIDGE REPAIR BRIDGE APPROACH ROADWAY BRIDGE PAINTING	\$18,000,000	ST. CLAIR		3 2	2020-202
			Structure Informa ADT Truc 68,700	tion k Pct Str Number	NHS Y	Rati	ing

1 55 0.5 MI W OF BLACK LN TO 0.4 MI E OF ILL 159 MICROSURFACING 2 PASS \$4,000,000 MADISON 1 70 Miles = 6.58 Madison M	unty Past Curr 1 2020-1 7 2020-1
I 70 Miles = 6.58 US 40 PRESERVATION PROJECT I 57 JEFFERSON CO LINE TO 0.7 MI N OF ILL 161 Miles = 4.85 RECONSTRUCTION RAMP REPAIR BRIDGE DECK REPAIRS BRIDGE DECK REPAIRS BRIDGE APPROACH ROADWAY RIP RAP \$24,300,000 MARION Roadway Information Miles Rutting AADT Truck Pct NHS	
PRESERVATION PROJECT I 57 JEFFERSON CO LINE TO 0.7 MI N OF ILL 161 Miles = 4.85 RECONSTRUCTION RAMP REPAIR BRIDGE DECK REPAIRS BRIDGE APPROACH ROADWAY RIP RAP \$24,300,000 MARION MARION Marion Miles Roughness(IRI) Rutting AADT Truck Pct NHS	7 2020-:
Miles = 4.85 RAMP REPAIR BRIDGE DECK REPAIRS BRIDGE APPROACH ROADWAY RIP RAP RIP RAP	7 2020-
Miles Roughness(IRI) Rutting AADT Truck Pct NHS	
3.76 GOOD 0.06 22,562 42.1 Y	
I 57 JEFFERSON CO LINE TO 0.7 MI N OF ILL 161 BRIDGE DECK WATERPROOFING \$700,000 MARION BRIDGE PAINTING BRIDGE JOINT REPAIR	1 2020-7
BRIDGE JOINT REPAIR PRESERVATION PROJECT	
I 64 UNDER ILL 111 BRIDGE REPLACEMENT \$22,000,000 ST. CLAIR RAMP REPAIR	2 2020-2
ILLINOIS MAJOR BRIDGE PROGRAM PROJECT.	
Structure Information ADT Truck Pct Str Numb	
12,700 18 0820166	6 N 4
I 64 UNDER ILL 111 P.E. (PHASE II) \$2,000,000 ST. CLAIR	2 201
ILLINOIS MAJOR BRIDGE PROGRAM PROJECT.	
I 64 UNDER ILL 111 LAND ACQUISITION \$1,000,000 ST. CLAIR	2 2020-2
ILLINOIS MAJOR BRIDGE PROGRAM PROJECT.	

-

					MYP Yea	ars
Route/Street	Location	Improvements	Est. Cost	County	Past Cur	rent
I 64	UNDER ILL 111	UTILITY ADJUSTMENT	\$1,000,000	ST. CLAIR	2 2020-	-2024
	ILLINOIS MAJOR BRIDGE PROGRAM PROJECT.					
l 64	UNDER ILL 111	CONSTRUCTION ENGINEERING	\$2,500,000	ST. CLAIR	2 2020-	·2024
	ILLINOIS MAJOR BRIDGE PROGRAM PROJECT.					
I 64	0.5 MI W OF BEAVER POND CREEK TO 0.9 MI W OF CH 11	PATCHING MICROSURFACING JOINT REPAIR	\$1,400,000	WASHINGTON	1 20	19
	PRESERVATION PROJECT					
I 70	MISSISSIPPI RIVER	BRIDGE DECK SEALING	\$50,000	ST. CLAIR	5 2020-	·2024
	MISSOURI LEAD AGENCY; ILLINOIS' SHARE OF THE COST. PRESERVATION PROJECT					
I 70	I-55 TO 2.5 MI E OF I-55/70/270 INTCHG Miles = 2.56	RESURFACING BRIDGE DECK REPAIRS BRIDGE REPAIR BRIDGE JOINT REPAIR BRIDGE DECK SEALING RIP RAP	\$11,600,000	MADISON	4 2020-	·2024
Roadway InformationMilesRoughnes2.56GOOL	s(IRI) Rutting AADT Truck Pct NHS					

						MY	P Years
Route/Street	Location	Improvements	Est. Cost	County		Past	Current
I 70 US 40	MADISON CO LINE TO 0.3 MI W OF SUGAR LOAF RD Miles = 7.80	RESURFACING BRIDGE NEW DECK BRIDGE REPAIR CULVERT REPAIR WING WALL REPAIR RIP RAP BRIDGE JOINT REPAIR BRIDGE DECK OVERLAY BRIDGE DECK SEALING BRIDGE PAINTING MISCELLANEOUS RAMP REPAIR	\$28,350,000	BOND		3	2020-2024
Roadway InformationMilesRoughness(1)6.39GOOD	IRI) Rutting AADT Truck Pct NHS 0.17 23,057 41.3 Y		Structure Information AADT Truck P 1,250 8 11,250 42 11,250 42		NHS N Y Y	Rat 4 6	↓
I 255 US 50	JEFFERSON BARRACKS BRIDGE MISSOURI LEAD AGENCY; ILLINOIS' SHARE OF THE COST. PRESERVATION PROJECT	BRIDGE DECK SEALING	\$50,000	MONROE		3	2020-2024
I 255 US 50 ILL 3	MISSISSIPPI RIVER TO 0.5 MI N OF ILL 157	PATCHING	\$1,000,000	MONROE ST. CLAIR		1	2019

								MYP Years
Route/Street	Location		Improvements	Est. Co	ost	County		Past Current
I 255 US 50	0.5 MI N OF ILL 157 TO ILL 15 Miles = 5.22	·	RESURFACING BRIDGE REHABILITATION BRIDGE REPAIR RAMP REPAIR	\$36,000,	,000 S	ST. CLAIR		3 2020-2024
Roadway Information				Structure Inf				
Miles Roughness				AADT	Truck Pct	Str Number	NHS	Rating
3.24 ACCEPTAE	BLE 0.09 60,274 13.7	Y		71,300	11 11	0820226 0820229	Y Y	6
				71,300 71,300	11	0820229	r Y	2 4
				57,400	15	0820230	Y	4
l 255 US 50	ILL 15 TO 0.7 MI N OF I-64 Miles = 7.93		RESURFACING PATCHING BRIDGE REHABILITATION BRIDGE REPAIR SHOULDER REPAIR RIP RAP RAMP REPAIR	\$31,750,	,000 S	ST. CLAIR		7 2020-2024
Roadway Information				Structure Inf	formation			
Roadway Information Miles Roughness				AADT	Truck Pct	Str Number	NHS	Rating
		NHS Y		AADT 28,700	Truck Pct 15	0820237	Y	5
Miles Roughness				AADT 28,700 28,700	Truck Pct 15 15	0820237 0820238	Y Y	5 4
Miles Roughness				AADT 28,700 28,700 28,700	<u>Truck Pct</u> 15 15 15	0820237 0820238 0820239	Y Y Y	5 4 4
Miles Roughness				AADT 28,700 28,700	Truck Pct 15 15	0820237 0820238	Y Y	5 4
Miles Roughness			BRIDGE DECK WATERPROOFING BRIDGE PAINTING BRIDGE JOINT REPAIR BRIDGE DECK SEALING	AADT 28,700 28,700 28,700	Truck Pct 15 15 15 15 15	0820237 0820238 0820239	Y Y Y	5 4 4

						MYP Ye	ars
Route/S	Street Location	Improvements	Est. Cost	County		Past Cu	rrent
1 255	0.7 MI N OF I-64 TO COLLINSVILLE RD Miles = 4.14	RESURFACING PATCHING BRIDGE NEW DECK BRIDGE REHABILITATION BRIDGE REPAIR BRIDGE DECK WATERPROOFING BRIDGE PAINTING BRIDGE JOINT REPAIR SHOULDER REPAIR RIP RAP RAMP REPAIR	\$20,800,000	ST. CLAIR MADISON		2 2020	-2024
Roadway In			Structure Information				1
	Roughness(IRI)RuttingAADTTruck PctNHSACCEPTABLE0.1154,60013.3Y		AADT Truck 27,300 13		<u>NHS</u> Y	Rating 5	
2.07			2,350 9	0820270	Ŷ	4	
270	MISSISSIPPI RIVER ILLINOIS LEAD AGENCY; MISSOURI AND ILLINOIS WILL S PRESERVATION PROJECT	BRIDGE DECK SEALING SHARE COST EQUALLY.	\$80,000	MADISON		2 2020)-2024
I 270	MISSISSIPPI RIVER	BRIDGE REPLACEMENT	\$215,000,000	MADISON		1 2020)-2024
	ILLINOIS LEAD AGENCY; MISSOURI AND ILLINOIS WILL S	SHARE COST EQUALLY.					
			AADT Truck 51,500 17 51,500 17	Pct Str Number 0600035	NHS Y Y	Rating 5 5	
270	MISSISSIPPI RIVER	P.E. (CONSULTANT TSL) P.E. (PHASE II) P.E. (CONSULTANT PLANS) P.E. SURVEYS (PHASE II)	\$2,000,000	MADISON		5 2(019
	ILLINOIS LEAD AGENCY; MISSOURI AND ILLINOIS WILL S	SHARE COST EQUALLY.					

					MY	P Years
Route/Street	Location	Improvements	Est. Cost	County	Past	Current
I 270	MISSISSIPPI RIVER	P.E. (CONSULTANT TSL) P.E. (PHASE II) P.E. (CONSULTANT PLANS) P.E. SURVEYS (PHASE II) SHARE COST EQUALLY.	\$1,000,000	MADISON	5	2020-2024
I 270	MISSISSIPPI RIVER	LAND ACQUISITION	\$1,300,000	MADISON	1	2020-2024
	WORK ON ILLINOIS SIDE OF MISSISSIPPI RIVER ONLY; I	ILLINOIS' FUNDING RESPONSIBILITY.				
I 270	MISSISSIPPI RIVER	UTILITY ADJUSTMENT	\$500,000	MADISON	1	2020-2024
	WORK ON ILLINOIS SIDE OF MISSISSIPPI RIVER ONLY; I	ILLINOIS' FUNDING RESPONSIBILITY.				
I 270	MISSISSIPPI RIVER	CONSTRUCTION ENGINEERING	\$3,500,000	MADISON	1	2020-2024
	ILLINOIS LEAD AGENCY; MISSOURI AND ILLINOIS WILL	SHARE COST EQUALLY.				
I 270	CHAIN OF ROCKS CANAL	BRIDGE DECK SEALING	\$400,000	MADISON	2	2020-2024
	PRESERVATION PROJECT					
I 270	MISSISSIPPI RIVER BRIDGE TO E OF ILL 111	P.E. (PHASE I)	\$1,000,000	MADISON	2	2019
I 270	MISSISSIPPI RIVER BRIDGE TO E OF ILL 111	P.E. (PHASE I)	\$500,000	MADISON	1	2020-2024
US 40	AT SPRING VALLEY RD	INTERSECTION RECONSTN	\$600,000	MADISON	2	2019
	IDOT PARTICIPATION IN PROJECT.					

									MY	'P Years
Rou	te/Street		Loca	ation		Improvements	Est. Cost	County	Past	t Current
US 40 MILLERS N FR RD	BURG RD				RD; MILLERSBUR JS 40 TO 0.1 MI E	G RESURFACING	\$2,700,000	BOND	4	2020-2024
Roadwa Miles 6.31	ny Information Roughness(IRI) ACCEPTABLE) Rutting 0.10	AADT 1,519	Truck Pct 4.2	NHS N					
0.25	ACCEPTABLE		,							
0.25	NOT ACCEPTABLE	0.15 E 0.00	1,300 25	0.0 0.0	N N					
US 40		0.3 MI W OF I Miles = 8.13	LL 127 TO	FAYETTE	COLINE	RESURFACING ADA IMPROVEMENTS	\$5,200,000	BOND	3	2020-2024
Roadwa	y Information									
Miles	Roughness(IRI)		AADT	Truck Pct						
1.86 6.27	ACCEPTABLE ACCEPTABLE	0.08 0.10	2,675 1,939	7.7 7.5	N N					
US 40		B&N RR AT S	MITHBOR	0		BRIDGE DECK WATERPROOFING	\$600,000	BOND	3	2020-2024
		PRESERVA	TION PROJI	ECT						
US 50		1 MI E OF CR ROSE RD Miles = 3.98	ACKERNE	CK RD TO	0.2 MI W OF ST	RESURFACING	\$6,400,000	CLINTON	3	2020-2024
Roadwa Miles	y Information Roughness(IRI	Rutting	AADT	Truck Pct	NHS					
3.98	ACCEPTABLE	0.07	7,772	14.9	Y					
US 50		LAKE BRANC	H CREEK	5.5 MI E OF	TRENTON	BRIDGE DECK REPAIRS	\$100,000	CLINTON	2	2020-2024

					MYP Yea	irs
Route/Street	Location	Improvements	Est. Cost	County	Past Curr	ent
US 50	11TH ST IN CARLYLE TO SHATTUC RD Miles = 9.47	RESURFACING ADA IMPROVEMENTS	\$4,400,000	CLINTON	4 2020-2	2024
Roadway InformaMilesRough9.47ACCE	ntion hness(IRI) Rutting AADT Truck Pct NHS EPTABLE 0.18 4,727 17.1 Y					
US 50	KASKASKIA RIVER	BRIDGE JOINT REPAIR	\$300,000	CLINTON	1 2020-2	2024
US 50	11TH ST IN CARLYLE TO SHATTUC RD	LAND ACQUISITION	\$220,000	CLINTON	3 2020-2	2024
US 50	DRAINAGE DITCH 0.5 MI E OF HUEY RD	CULVERT REPLACEMENT	\$150,000	CLINTON	4 2020-2	2024
US 50	DRAINAGE DITCH 0.5 MI E OF HUEY RD	LAND ACQUISITION	\$50,000	CLINTON	4 2020-2	2024
US 50	DRAINAGE DITCH 0.5 MI E OF HUEY RD	UTILITY ADJUSTMENT	\$50,000	CLINTON	4 2020-2	2024
US 50	SHATTUC RD TO MARION CO LINE Miles = 3.25	RESURFACING	\$2,000,000	CLINTON	1 2020-2	2024
	ntion hness(IRI) Rutting AADT Truck Pct NHS EPTABLE 0.20 3,723 19.1 Y					
US 67	MISSISSIPPI RIVER (CLARK BRIDGE)	BRIDGE JOINT REPAIR	\$600,000	MADISON	3 201	9
	ILLINOIS LEAD AGENCY; MISSOURI AND ILLINOIS WILL S PRESERVATION PROJECT	SHARE COST EQUALLY.				

					MY	P Years
Route/Street	Location	Improvements	Est. Cost	County	Past	Current
US 67	MISSISSIPPI RIVER (CLARK BRIDGE)	P.E. (PHASE II) P.E. (BRIDGE INSPECTION)	\$1,500,000	MADISON	1	2020-2024
	ILLINOIS LEAD AGENCY; MISSOURI AND ILLINOIS W	ILL SHARE COST EQUALLY.				
US 67	MISSISSIPPI RIVER (CLARK BRIDGE)	BRIDGE DECK SEALING	\$300,000	MADISON	2	2020-2024
	ILLINOIS LEAD AGENCY; MISSOURI AND ILLINOIS WILL SHARE COST EQUALLY. PRESERVATION PROJECT					
US 67	DELHI BYP Miles = 3.15	NEW CONSTRUCTION GRADING PAVING DRAINAGE SIGNING (NEW) LIGHTING	\$23,000,000	JERSEY	8	2020-2024
	SAFETEA-LU HIGH PRIORITY PROJECT. STATE AND,	/OR LOCAL MATCH REQUIRED. PROJECT MAY REQ	UIRE ADDITIONAL STATE A	ND OR LOCAL FUNDS TO IN	IPLEMENT.	
US 67	MADISON CO LINE TO JERSEYVILLE	LAND ACQUISITION	\$500,000	JERSEY	7	2020-2024
US 67	MADISON CO LINE TO JERSEYVILLE	UTILITY ADJUSTMENT	\$900,000	JERSEY	7	2020-2024
ILL 3	AT PONTOON RD Miles = 0.30	RECONSTRUCTION	\$2,400,000	MADISON	1	2019
Roadway InformationMilesRoughnes0.30ACCEPTA	ss(IRI) Rutting AADT Truck Pct NHS					

											IYP Years
Route/	/Street		Loca	tion			Improvements	Est. Cost	County	Pa	ast Curren
ILL 3		0.1 MI N OF G Miles = 3.41	ILMORE LA	AKE RD TO	HALIFAX D	R	RESURFACING	\$3,000,000	MONROE	1	2020-202
Roadway In Miles 3.41	Information Roughness(IR GOOD	I) Rutting 0.16	AADT 23,709	Truck Pct 6.1	NHS Y						
ILL 3		MONROE CO Miles = 7.97	LINE TO 0.	2 MI S OF 1	IST ST IN R	UMA	RESURFACING ADA IMPROVEMENTS	\$4,400,000	RANDOLPH	4	2019
Roadway In Miles 7.97	Information Roughness(IR ACCEPTABLE		AADT 6,517	Truck Pct 9.8	NHS Y						
ILL 3		HORSE CREE	K OVERFL	.OW 2.6 MI	S OF RED E	BUD	RIP RAP	\$100,000	RANDOLPH	1	2019
		PRESERVA	TION PROJE	СТ							
ILL 3		NINE MILE CR	REEK 4 MI S	S OF EVAN	SVILLE		BRIDGE REPLACEMENT	\$3,600,000	RANDOLPH	2	2020-202
								Structure Information	Pct Str Number	NHS Y	Rating 4
ILL 3		NINE MILE CF	REEK 4 MI S	S OF EVAN	SVILLE		LAND ACQUISITION	\$50,000	RANDOLPH	2	2020-202

					MY	P Years
Route/Street	Location	Improvements	Est. Cost	County	Past	Current
	LL 3 (OPDYKE ST) TO SWANWICK ST INT /iles = 0.87	RECONSTRUCTION	\$2,600,000	RANDOLPH	2	2020-2024
Roadway InformationMilesRoughness(IRI)0.11NOT ACCEPTABL0.76ACCEPTABLE	Rutting AADT Truck Pct NHS E 0.39 6,400 15.9 Y 0.31 7,751 23.1 Y					
ILL 3 II ILL 150 STATE ST (WESTBOUND)	LL 3 (OPDYKE ST) TO SWANWICK ST INT	LAND ACQUISITION	\$100,000	RANDOLPH	2	2020-2024
ILL 3 II ILL 150 STATE ST (WESTBOUND)	LL 3 (OPDYKE ST) TO SWANWICK ST INT	UTILITY ADJUSTMENT	\$100,000	RANDOLPH	2	2020-2024
	RIVERVIEW BLVD TO 0.1 MI S OF WATER ST /liles = 1.56	RECONSTRUCTION	\$3,000,000	RANDOLPH	2	2020-2024
Roadway Information Miles Roughness(IRI) 1.56 NOT ACCEPTABL						
ILL 3 F (SOUTHBOUND)	RIVERVIEW BLVD TO 0.1 MI S OF WATER ST	LAND ACQUISITION	\$100,000	RANDOLPH	1	2020-2024
ILL 3 F (SOUTHBOUND)	RIVERVIEW BLVD TO 0.1 MI S OF WATER ST	UTILITY ADJUSTMENT	\$100,000	RANDOLPH	1	2020-2024

										MY	'P Years
Route/S	Street		Locat	tion			Improvements	Est. Cost	County	Past	t Current
ILL 4		∕II S OF I-55 s = 9.78	TO 0.1 M	/I S OF ILL	143		RESURFACING NEW SHOULDERS	\$16,000,000	MADISON	3	2020-2024
Roadway Int Miles 9.78		Rutting /	AADT 3,793	Truck Pct 16.2	NHS Y						
ILL 13	IN BI	13/157 E JCT ELLEVILLE s = 4.23	F TO 0.2 I	MI E OF FF	RANK SCC	DTT PKWY	RESURFACING ADA IMPROVEMENTS	\$2,300,000	ST. CLAIR	1	2020-2024
		Rutting 0.16	AADT 8,049	Truck Pct 9.7	<u>NHS</u> N						
ILL 13 ILL 15	KAS	OGERS DR II KASKIA RIV s = 8.91		BURG TO 0	.1 MI S OF	-	RESURFACING ADA IMPROVEMENTS	\$5,900,000	ST. CLAIR	4	2019
3.01		Rutting 0.13 0.15	AADT 9,433 7,044	<u>Truck Pct</u> 17.4 22.6	<u>NHS</u> Y Y						
ILL 13	OVE	R ICG RR					BRIDGE DECK REPAIRS BRIDGE DECK SEALING BRIDGE REPAIR	\$500,000	ST. CLAIR	4	2019
ILL 15	AT II	LL 163					INTERSECTION IMPROVEMENT TRAF SIGNAL REPLACEMENT	\$250,000	ST. CLAIR	1	2020-2024
ILL 15 ILL 4 W MAIN ST		MI W OF BLU s = 4.84	JEBIRD L	_N TO ILL 4	1 IN FAYE	TTEVILLE	RESURFACING	\$2,000,000	ST. CLAIR	1	2020-2024
		Rutting 0.17	AADT 2,754	Truck Pct 23.1	NHS N						

				MYP Years
Route/Street	Location	Improvements	Est. Cost County	Past Current
ILL 15	LUNTE CREEK 3.6 MI W OF ILL 127	BRIDGE REPLACEMENT	\$800,000 WASHINGTON	3 2020-2024
			Structure InformationAADTTruck PctStr NumberNHS2,350120950008N	Rating 4
ILL 15	LUNTE CREEK 3.6 MI W OF ILL 127	LAND ACQUISITION	\$50,000 WASHINGTON	3 2020-2024
ILL 15	LUNTE CREEK 3.6 MI W OF ILL 127	UTILITY ADJUSTMENT	\$50,000 WASHINGTON	3 2020-2024
ILL 15	NASHVILLE CREEK 0.2 MI W OF NASHVILLE	BRIDGE REPLACEMENT	\$1,200,000 WASHINGTON	3 2020-2024
			Structure InformationAADTTruck PctStr NumberNHS4,200130950009N	Rating 5
ILL 15	NASHVILLE CREEK 0.2 MI W OF NASHVILLE	LAND ACQUISITION	\$50,000 WASHINGTON	3 2020-2024
ILL 15	NASHVILLE CREEK 0.2 MI W OF NASHVILLE	UTILITY ADJUSTMENT	\$50,000 WASHINGTON	3 2020-2024
ILL 16 ILL 100	JOE PAGE BRIDGE TO 0.1 MI S OF BUSBY LN Miles = 3.85	RESURFACING	\$2,400,000 GREENE JERSEY	2 2019
Roadway InformationMilesRoughnes1.32ACCEPTA2.53ACCEPTA	<u>ss(IRI) Rutting AADT Truck Pct NHS</u> ABLE 0.16 2,500 8.0 N			

				MYP Years
Route/Street	Location	Improvements	Est. Cost County	Past Current
ILL 16	GRANGE HALL RD TO MACOUPIN CO LINE Miles = 3.24	RESURFACING	\$2,000,000 JERSEY	2 2020-2024
Roadway Information Miles Roughness 3.24 GOOD				
ILL 96	CREEK IN KAMPSVILLE	BRIDGE NEW DECK	\$550,000 CALHOUN	4 2019
			Structure InformationAADTTruck PctStr Number85050070014	NHS Rating N 4
ILL 100 ILL 108	AT BRUSSELS FERRY & KAMPSVILLE FERRY	DREDGING RETAINING WALL MISCELLANEOUS	\$2,548,000 GREENE JERSEY	2 2019
ILL 100 ILL 108	AT BRUSSELS FERRY & KAMPSVILLE FERRY	MISCELLANEOUS	\$1,963,000 GREENE JERSEY	1 2020-2024
ILL 111 (SOUTHBOUND)	CAHOKIA CANAL N OF I-55/70 INTCHG	BRIDGE REPLACEMENT	\$5,200,000 MADISON	2 2020-2024
			Structure InformationAADTTruck PctStr Number2,150190600127	NHS Rating N 4
ILL 111 (SOUTHBOUND)	CAHOKIA CANAL N OF I-55/70 INTCHG	LAND ACQUISITION	\$50,000 MADISON	2 2020-2024
ILL 111 (SOUTHBOUND)	CAHOKIA CANAL N OF I-55/70 INTCHG	UTILITY ADJUSTMENT	\$50,000 MADISON	2 2020-2024

]	MYF	Years
Route	e/Street		Loca	ition			Improvements	Est. Co	ost	County		Past	Current
ILL 111		CONRAIL & E	\$&O RR				BRIDGE REHABILITATION BRIDGE DECK WATERPROOFING BRIDGE JOINT REPAIR	\$5,000	,000	ST. CLAIR		3 2	2020-2024
								Structure In AADT 3,350	formatior Truck P 19		NHS N	Rati 4	
ILL 140		MONUMENT Miles = 2.03	AVE TO AN	INEX ST IN	ALTON		RESURFACING ADA IMPROVEMENTS	\$1,800	,000	MADISON		2 2	2020-2024
Roadway <u>Miles</u> 2.03	Information Roughness(IR ACCEPTABLE		AADT 8,470	Truck Pct 11.1	t <u>NHS</u> Y								
ILL 150		MISSISSIPPI	RIVER AT	CHESTER			BRIDGE REPAIR	\$810	,000	RANDOLPH		3	2019
		MISSOURI	LEAD AGEN	CY; ILLINOIS	S' SHARE OF 1	THE COST.							
ILL 157		SILVER CRE	EK TRIB S (OF HAMEL	SCL		BRIDGE REPLACEMENT	\$1,000	,000	MADISON		4	2019
								Structure In AADT 2,500	formatior Truck P 8		NHS N	Rati 3	
ILL 157		SILVER CRE	EK TRIB S (OF HAMEL	SCL		LAND ACQUISITION	\$10	,000	MADISON		4	2019
ILL 157		SILVER CRE	EK TRIB S (OF HAMEL	SCL		UTILITY ADJUSTMENT	\$100	,000	MADISON		4	2019

				MYP Years
Route/Street	Location	Improvements	Est. Cost County	Past Current
ILL 157 ILL 162	JUDY'S BRANCH CREEK	BRIDGE REPLACEMENT	\$4,000,000 MADISON	2 2020-2024
			Structure InformationAADTTruck PctStr NumberNH12,200110600087Y	
ILL 157 ILL 162	JUDY'S BRANCH CREEK	LAND ACQUISITION	\$350,000 MADISON	2 2020-2024
ILL 157 ILL 162	JUDY'S BRANCH CREEK	UTILITY ADJUSTMENT	\$250,000 MADISON	2 2020-2024
ILL 159	DOUGLAS CREEK 0.8 MI N OF SMITHTON	BRIDGE REPLACEMENT	\$2,100,000 ST. CLAIR	9 2020-2024
			Structure InformationADTTruck PctStr NumberNH9,150110820071Y	
ILL 159	DOUGLAS CREEK 0.8 MI N OF SMITHTON	LAND ACQUISITION	\$100,000 ST. CLAIR	9 2020-2024
ILL 159	DOUGLAS CREEK 0.8 MI N OF SMITHTON	UTILITY ADJUSTMENT	\$100,000 ST. CLAIR	9 2020-2024

									M	P Years
Rout	te/Street		Loca	ation		Improvements	Est. Cost	County	Pas	t Current
ILL 160		FOURTH ST I Miles = 5.09	N TRENTO	ON TO ILL 161		RESURFACING ADA IMPROVEMENTS	\$2,200,000	CLINTON	4	2019
Roadway Miles 5.09	y Information Roughness(IR ACCEPTABLE	I) Rutting E 0.14	AADT 4,457	Truck Pct N 7.2	HS N					
ILL 160		ILL 161 TO IL Miles = 3.78	L 177			RESURFACING	\$1,500,000	CLINTON	4	2019
Roadway Miles 3.78	y Information Roughness(IR ACCEPTABLE		AADT 2,583	Truck Pct N 10.8	HS N					
ILL 160 ILL 177		0.1 MI W OF S LINE Miles = 4.50	SAND HILL	. RD TO WASHI	NGTON CO	RESURFACING	\$2,700,000	CLINTON	1	2020-2024
Roadway Miles 4.36 0.14	y Information Roughness(IR ACCEPTABLE ACCEPTABLE	0.12	AADT 2,011 2,550		HS N N					
ILL 161		CROOKED CI W OF CENTR		/II E OF ILL 127	& CREEK 1 MI	BRIDGE REPLACEMENT CULVERT REPLACEMENT	\$22,000,000	CLINTON	14	2019
		ILLINOIS M	AJOR BRIDG	GE PROGRAM PR	OJECT.		Structure InformationAADTTruck I6,50076,5007	Pct Str Number 0140025	Ν	ating 2 OTH
ILL 162		ILL 157 TO 0. Miles = 2.59	1 MI E OF	ILL 159		RESURFACING ADA IMPROVEMENTS	\$1,600,000	MADISON	2	2020-2024
Roadway Miles 2.59	y Information Roughness(IR ACCEPTABLE		AADT 7,549	Truck Pct N 6.4	HS Y					

				MY	P Years
Route/Street	Location	Improvements	Est. Cost County	Past	Current
ILL 162	0.1 MI E OF ILL 159 TO 0.3 MI E OF GLIDDON BLVD IN TROY Miles = 2.07	RESURFACING ADA IMPROVEMENTS	\$1,000,000 MADISON	1	2019
Miles Roughness(I 2.07 ACCEPTABL					
ILL 267	APPLE CREEK 8.6 MI N OF GREENFIELD	BRIDGE NEW DECK	\$2,600,000 GREENE	3	2019
			Structure InformationAADTTruck PctStr NumberNHS2,000220310015N		ting 3
ILL 267	LICK CREEK S OF CH 9	BRIDGE NEW DECK	\$1,100,000 GREENE	3	2019
			Structure InformationAADTTruck PctStr NumberNHS2,000220310016N		ting 1
GREENMOUNT RD	ILL 161 TO ILL 158/177 Miles = 1.01 CONTINGENT UPON A JURISDICTIONAL TRANSFER.	ADDITIONAL LANES BRIDGE REPLACEMENT RESURFACING	\$8,000,000 ST. CLAIR	6	2020-2024
GREENMOUNT RD	ILL 161 TO ILL 158/177	LAND ACQUISITION	\$400,000 ST. CLAIR	3	2020-2024
	CONTINGENT UPON A JURISDICTIONAL TRANSFER.				
GREENMOUNT RD	ILL 161 TO ILL 158/177	UTILITY ADJUSTMENT	\$1,500,000 ST. CLAIR	3	2020-2024
	CONTINGENT UPON A JURISDICTIONAL TRANSFER.				

					Γ	MY	P Years
Route/Street	Location	Improvements	Est. Cost	County	1	Past	Curren
ILL 3 / N 1ST ST CONNECTOR (PROPOSED)	COLLINSVILLE RD TO ILL 3 / N 1ST ST	LAND ACQUISITION	\$1,000,000	ST. CLAIR		3	2020-2024
KING BRIDGE	MLK BRIDGE IN EAST ST. LOUIS	BRIDGE DECK SEALING	\$170,000	ST. CLAIR		7	2019
	ILLINOIS LEAD AGENCY; MISSOURI AND ILLINOIS W PRESERVATION PROJECT	ILL SHARE COST EQUALLY.					
KING BRIDGE	MLK BRIDGE IN EAST ST. LOUIS	BRIDGE DECK SEALING	\$170,000	ST. CLAIR		2	2020-2024
	ILLINOIS LEAD AGENCY; MISSOURI AND ILLINOIS W PRESERVATION PROJECT	ILL SHARE COST EQUALLY.					
KING BRIDGE	MLK BRIDGE IN EAST ST. LOUIS	LIGHTING	\$50,000	ST. CLAIR		1	2019
KING BRIDGE RAMPS	MISSOURI AVE	BRIDGE REPAIR	\$200,000	ST. CLAIR		1	2019
KING BRIDGE RAMPS	3RD ST EXIT & RAMPS TO MLK DR	BRIDGE REHABILITATION BRIDGE REPAIR LIGHTING	\$500,000	ST. CLAIR		1	2019
			Structure Information				
			AADT Truck Po 4,450 7	<u>ct Str Number</u> 0820014	<u>NHS</u> Y	Rat 5	
			.,,		•		
KING BRIDGE RAMPS	3RD ST EXIT & RAMPS TO MLK DR	BRIDGE JOINT REPAIR BRIDGE DECK WATERPROOFING BRIDGE PAINTING BRIDGE DECK SEALING	\$1,800,000	ST. CLAIR		1	2019
	PRESERVATION PROJECT						

					Γ	MYP	Years
Route/Street	Location	Improvements	Est. Cost	County	P	Past	Current
KING BRIDGE RAMPS	RAMP (WB) TO MLK BRIDGE	LIGHTING	\$50,000	ST. CLAIR		1	2019
KING BRIDGE RAMPS	RAMP (WB) TO MLK BRIDGE	BRIDGE DECK WATERPROOFING BRIDGE PAINTING BRIDGE JOINT REPAIR	\$600,000	ST. CLAIR		1	2019
	PRESERVATION PROJECT						
KING BRIDGE RAMPS	I-55/64 (WB), MISSOURI AVE, RELOCATED ILL 3, TRRA & UP RR IN EAST ST. LOUIS 0.7 MI E OF MISSISSIPPI RIVER	BRIDGE REPLACEMENT RR FLAGGER	\$32,000,000	ST. CLAIR		6	2019
	ILLINOIS MAJOR BRIDGE PROGRAM PROJECT.						
KING BRIDGE RAMPS & APPROACH	KING RAMPS & APPROACH Miles = 1.32	RESURFACING RAMP REPAIR	\$1,000,000	ST. CLAIR		2	2019
Roadway Information Miles Roughness(0.93 NOT ACCEPT							
KINLOU RD	TRIB TO SKILLET FORK CREEK 0.1 MI W OF CLAY CO LINE	BRIDGE REPLACEMENT	\$750,000	MARION		22	020-2024
			Structure Information	Pct Str Number	NHS N	Ratir 5	<u>19</u>
KINLOU RD	TRIB TO SKILLET FORK CREEK 0.1 MI W OF CLAY CO LINE	LAND ACQUISITION	\$50,000	MARION		2 2	020-2024
KINLOU RD	TRIB TO SKILLET FORK CREEK 0.1 MI W OF CLAY CO LINE	UTILITY ADJUSTMENT	\$50,000	MARION		2 2	020-2024

					M	P Years
Route/Street	Location	Improvements	Est. Cost	County	Pas	t Current
LEBANON BYP	ILL 4 TO US 50 E OF LEBANON	P.E. (PHASE II) P.E. (CONSULTANT PLANS)	\$300,000	ST. CLAIR	1	2019
LEBANON BYP	ILL 4 TO US 50 E OF LEBANON	P.E. (PHASE II) P.E. (CONSULTANT PLANS)	\$1,300,000	ST. CLAIR	5	2020-2024
MCKINLEY BRIDGE	MISSISSIPPI RIVER	BRIDGE DECK SEALING	\$175,000	MADISON	2	2020-2024
	PRESERVATION PROJECT					
OLD ALTON / EDWARDSVILLE RD	0.3 MI E OF WANDA RD TO CAHOKIA CREEK RD Miles = 1.21	RESURFACING DRAINAGE	\$600,000	MADISON	4	2020-2024
Roadway Information Miles Roughness 1.21 NOT ACCEP	s(IRI) Rutting AADT Truck Pct NHS TABLE 0.27 1,091 0.0 N					
OLD ALTON / EDWARDSVILLE RD	INDIAN CREEK TRIB 1 MI E OF I-255	CULVERT REPLACEMENT	\$1,600,000	MADISON	3	2020-2024
OLD ALTON / EDWARDSVILLE RD	INDIAN CREEK TRIB 1 MI E OF I-255	LAND ACQUISITION	\$60,000	MADISON	3	2020-2024
OLD ALTON / EDWARDSVILLE RD	INDIAN CREEK TRIB 1 MI E OF I-255	UTILITY ADJUSTMENT	\$50,000	MADISON	3	2020-2024
VARIOUS	VARIOUS ADA RAMPS	ADA IMPROVEMENTS	\$750,000	DISTRICT-WIDE	2	2019
VARIOUS	VARIOUS ADA RAMPS	ADA IMPROVEMENTS	\$3,790,000	DISTRICT-WIDE	3	2020-2024

				M	P Years
Location	Improvements	Est. Cost	County	Pas	t Current
PRESERVATION PROJECTS	MICROSURFACING 1 PASS	\$13,800,000	DISTRICT-WIDE	1	2020-2024
BRIDGE DECK SEALING IN ST CLAIR CO	BRIDGE DECK SEALING	\$400,000	ST. CLAIR	1	2019
PRESERVATION PROJECT					
CHANGE ORDER RESERVE	CHANGE ORDERS	\$1,150,000	DISTRICT-WIDE	1	2019
HIGHWAY SAFETY IMPROVEMENT PROGRAM PROJECTS	SAFETY IMPROVEMENTS	\$7,045,000	DISTRICT-WIDE	6	2019
HIGHWAY SAFETY IMPROVEMENT PROGRAM PROJECTS	SAFETY IMPROVEMENTS	\$36,185,000	DISTRICT-WIDE	5	2020-2024
ON-CALL ENGINEERING	P.E. (ROW)	\$1,000,000	DISTRICT-WIDE	3	2019
ON-CALL ENGINEERING	P.E. (ROW)	\$500,000	DISTRICT-WIDE	2	2020-2024
ON-CALL ENGINEERING	P.E. SOILS (PHASE I) P.E. SOILS (PHASE II)	\$300,000	DISTRICT-WIDE	3	2020-2024
ON-CALL ENGINEERING	PRELIMINARY ENGINEERING P.E. (CONSULTANT PLANS)	\$1,400,000	DISTRICT-WIDE	3	2019
	PRESERVATION PROJECTS BRIDGE DECK SEALING IN ST CLAIR CO <i>PRESERVATION PROJECT</i> CHANGE ORDER RESERVE HIGHWAY SAFETY IMPROVEMENT PROGRAM PROJECTS ON-CALL ENGINEERING ON-CALL ENGINEERING ON-CALL ENGINEERING	PRESERVATION PROJECTS MICROSURFACING 1 PASS BRIDGE DECK SEALING IN ST CLAIR CO BRIDGE DECK SEALING PRESERVATION PROJECT CHANGE ORDER RESERVE CHANGE ORDER RESERVE CHANGE ORDERS HIGHWAY SAFETY IMPROVEMENT PROGRAM PROJECTS SAFETY IMPROVEMENTS HIGHWAY SAFETY IMPROVEMENT PROGRAM PROJECTS SAFETY IMPROVEMENTS ON-CALL ENGINEERING P.E. (ROW) ON-CALL ENGINEERING P.E. SOILS (PHASE I) P.E. SOILS (PHASE II) ON-CALL ENGINEERING PRELIMINARY ENGINEERING	PRESERVATION PROJECTS MICROSURFACING 1 PASS \$13,800,000 BRIDGE DECK SEALING IN ST CLAIR CO BRIDGE DECK SEALING \$400,000 PRESERVATION PROJECT CHANGE ORDER RESERVE CHANGE ORDERS \$1,150,000 HIGHWAY SAFETY IMPROVEMENT PROGRAM SAFETY IMPROVEMENTS \$7,045,000 PROJECTS SAFETY IMPROVEMENT PROGRAM SAFETY IMPROVEMENTS \$36,185,000 ON-CALL ENGINEERING P.E. (ROW) \$1,000,000 ON-CALL ENGINEERING P.E. SOILS (PHASE I) \$300,000 ON-CALL ENGINEERING PRELIMINARY ENGINEERING \$1,400,000	PRESERVATION PROJECTS MICROSURFACING 1 PASS \$13,800,000 DISTRICT-WIDE BRIDGE DECK SEALING IN ST CLAIR CO BRIDGE DECK SEALING \$400,000 ST. CLAIR PRESERVATION PROJECT CHANGE ORDERS \$1,150,000 DISTRICT-WIDE CHANGE ORDER RESERVE CHANGE ORDERS \$1,150,000 DISTRICT-WIDE HIGHWAY SAFETY IMPROVEMENT PROGRAM SAFETY IMPROVEMENTS \$7,045,000 DISTRICT-WIDE HIGHWAY SAFETY IMPROVEMENT PROGRAM SAFETY IMPROVEMENTS \$36,185,000 DISTRICT-WIDE ON-CALL ENGINEERING P.E. (ROW) \$1,000,000 DISTRICT-WIDE ON-CALL ENGINEERING P.E. SOILS (PHASE I) P.E. SOILS (PHASE II) P.E. SOILS (PHASE II) \$300,000 DISTRICT-WIDE ON-CALL ENGINEERING P.E. SOILS (PHASE II) P.E. SOILS (PHASE II) \$300,000 DISTRICT-WIDE	LocationImprovementsEst. CostCountyPasePRESERVATION PROJECTSMICROSURFACING 1 PASS\$13,800,000DISTRICT-WIDE1BRIDGE DECK SEALING IN ST CLAIR COBRIDGE DECK SEALING\$400,000ST. CLAIR1PRESERVATION PROJECTCHANGE ORDER\$1,150,000DISTRICT-WIDE1CHANGE ORDER RESERVECHANGE ORDERS\$1,150,000DISTRICT-WIDE1HIGHWAY SAFETY IMPROVEMENT PROGRAMSAFETY IMPROVEMENTS\$7,045,000DISTRICT-WIDE6PROJECTSON-CALL ENGINEERINGP.E. (ROW)\$10,000,000DISTRICT-WIDE5ON-CALL ENGINEERINGP.E. (ROW)\$500,000DISTRICT-WIDE2ON-CALL ENGINEERINGP.E. SOILS (PHASE I) P.E. SOILS (PHASE I)

					MY	P Years
Route/Street	Location	Improvements	Est. Cost	County	Pas	t Current
VARIOUS	ON-CALL ENGINEERING	PRELIMINARY ENGINEERING P.E. (CONSULTANT PLANS)	\$1,050,000	DISTRICT-WIDE	2	2020-2024
VARIOUS	ON-CALL ENGINEERING - MATERIALS INSPECTION	CONSTRUCTION ENGINEERING	\$100,000	DISTRICT-WIDE	3	2020-2024
VARIOUS	CONSTRUCTION ENGINEERING	CONSTRUCTION ENGINEERING	\$750,000	DISTRICT-WIDE	3	2019
VARIOUS	CONSTRUCTION ENGINEERING	CONSTRUCTION ENGINEERING	\$500,000	DISTRICT-WIDE	6	2020-2024
VARIOUS	RR FLAGGER AGREEMENT	RR FLAGGER	\$60,000	DISTRICT-WIDE	1	2019
VARIOUS	UTILITY ENGINEERING COORDINATION	P.E. SUBSURFACE UTILITIES	\$750,000	DISTRICT-WIDE	2	2019
VARIOUS	LOCAL ROADS CONSULTANT	P.E. PROJECT MANAGERS	\$250,000	DISTRICT-WIDE	3	2019
VARIOUS	LOCAL ROADS CONSULTANT	P.E. PROJECT MANAGERS	\$600,000	DISTRICT-WIDE	3	2020-2024
VARIOUS	DEEP WELL & PUMP REPAIRS	MISCELLANEOUS	\$100,000	MADISON ST. CLAIR	3	2019
VARIOUS	DEEP WELL & PUMP REPAIRS	MISCELLANEOUS	\$200,000	MADISON ST. CLAIR	2	2020-2024

					M	P Years
Route/Street	Location	Improvements	Est. Cost	County	Pas	t Current
VARIOUS	ENVIRONMENTAL MAINTENANCE & TREE MITIGATION	MISCELLANEOUS	\$50,000	DISTRICT-WIDE	3	2019
VARIOUS	ENVIRONMENTAL MAINTENANCE & TREE MITIGATION	MISCELLANEOUS	\$100,000	DISTRICT-WIDE	5	2020-2024
VARIOUS	MISCELLANEOUS LAND ACQUISITION	LAND ACQUISITION	\$300,000	DISTRICT-WIDE	3	2019
VARIOUS	MISCELLANEOUS LAND ACQUISITION	LAND ACQUISITION	\$1,500,000	DISTRICT-WIDE	3	2020-2024
VARIOUS	PRE-LAND ACQUISITION ACTIVITY	PRE-ACQUISITION ACTIVITY	\$250,000	DISTRICT-WIDE	3	2019
VARIOUS	PRE-LAND ACQUISITION ACTIVITY	PRE-ACQUISITION ACTIVITY	\$500,000	DISTRICT-WIDE	1	2020-2024
VARIOUS	POST-LAND ACQUISITION ACTIVITY	POST-ACQUISITION ACTIVITY	\$900,000	DISTRICT-WIDE	3	2019
VARIOUS	POST-LAND ACQUISITION ACTIVITY	POST-ACQUISITION ACTIVITY	\$1,800,000	DISTRICT-WIDE	1	2020-2024
VARIOUS	MISCELLANEOUS UTILITIES	UTILITY ADJUSTMENT	\$100,000	DISTRICT-WIDE	1	2019
VARIOUS	VARIOUS LOCATIONS (ISAS)	ARCHAEOLOGICAL SURVEY	\$250,000	DISTRICT-WIDE	3	2019

					M	P Years
Route/Street	Location	Improvements	Est. Cost	County	Pas	t Current
VARIOUS	VARIOUS LOCATIONS (ISAS)	ARCHAEOLOGICAL SURVEY	\$250,000	DISTRICT-WIDE	2	2020-2024
VARIOUS	DISTRICT MISCELLANEOUS	MISCELLANEOUS PROJECTS	\$500,000	DISTRICT-WIDE	3	2019
VARIOUS	DISTRICT MISCELLANEOUS	MISCELLANEOUS PROJECTS	\$1,000,000	DISTRICT-WIDE	2	2020-2024
VARIOUS	PAVEMENT PATCHING	PATCHING	\$1,000,000	DISTRICT-WIDE	3	2019
VARIOUS	PAVEMENT PATCHING	PATCHING	\$3,000,000	DISTRICT-WIDE	2	2020-2024
VARIOUS	GUARDRAIL & MEDIAN CABLE INSTALLATION	GUARDRAIL MEDIAN CABLE	\$900,000	DISTRICT-WIDE	3	2019
VARIOUS	GUARDRAIL & MEDIAN CABLE INSTALLATION	GUARDRAIL MEDIAN CABLE	\$1,800,000	DISTRICT-WIDE	2	2020-2024
VARIOUS	CONGESTION MITIGATION AIR QUALITY	MISCELLANEOUS PROJECTS	\$562,000	DISTRICT-WIDE	6	2019
VARIOUS	CONGESTION MITIGATION AIR QUALITY	MISCELLANEOUS PROJECTS	\$2,810,000	DISTRICT-WIDE	5	2020-2024

DISTRICT 8

FY 2019-2022

PROPOSED LOCAL PROJECTS

					M	YP Years
Route/Street	Location	Improvements	Est. Cost	County	Pas	t Current
ILL 157	MCT NATURE TRAIL TO CENTER GROVE RD	BIKEWAY	\$51,000	MADISON	1	2019
ILL 160 POPLAR ST	ST JOSEPH HOSPITAL SW ENT TO US 40 / ILL 143	BIKEWAY	\$71,000	MADISON	1	2020-2024
6TH ST	E EDWARDSVILLE RD TO ILL 143 Miles = 0.48	RESURFACING	\$500,000	MADISON	2	2020-2024
26TH ST	LOUISIANA BLVD TO MISSOURI AVE Miles = 0.33	RESURFACING	\$569,000	ST. CLAIR	2	2020-2024
1680 N	AT APPLE CREEK	BRIDGE REPLACEMENT	\$480,000	GREENE	2	2020-2024
ALBERS LN	AT ROCKY BRANCH CREEK	BRIDGE REPLACEMENT	\$900,000	MADISON	1	2020-2024
BALDWIN RD	ST. CLAIR CO LINE TO BALDWIN NCL & WIRTH LN TO RIDGE RD Miles = 5.18	RESURFACING	\$1,200,000	RANDOLPH	2	2020-2024
BARTELSO RD	OLD US 50 TO ILL 161 Miles = 6.12	RESURFACING	\$1,250,000	CLINTON	1	2020-2024
BEAUMONT AVE	E ASHBURY ST TO ILL 140	SIDEWALKS	\$300,000	BOND	2	2020-2024
BELL CLUB RD	GREEN STREET RD TO ILL 161 Miles = 2.50	RESURFACING	\$1,200,000	MARION	2	2020-2024

					MY	P Years
Route/Street	Location	Improvements	Est. Cost	County	Past	Current
BLACK LN	AT CANTEEN CANAL	BRIDGE REPLACEMENT	\$400,000	MADISON	2	2020-2024
BLUFF RD	AT CARR CREEK	BRIDGE REHABILITATION	\$525,000	MONROE	2	2020-2024
BOUL AVE	N ILLINOIS ST TO MORGAN ST	BIKEWAY	\$206,000	ST. CLAIR	1	2020-2024
BROADWAY ST HENRY ST RIDGE ST	BROADWAY ST: W OF HENRY ST TO MONUMENT AVE & 0.1 MI W OF ALLEN ST TO ALLEN ST; HENRY ST: BROADWAY ST TO S OF BROADWAY ST; RIDGE ST: BROADWAY ST TO S OF BROADWAY ST Miles = 0.79	RESURFACING	\$851,000	MADISON	4	2020-2024
CARGILL ELEVATOR RD	MISSISSIPPI RIVER BARGE DOCK (FOX TERMINAL) TO ILL 3 IN CAHOKIA SAFETEA-LU HIGH PRIORITY PROJECT. STATE AND/OR LOC		\$256,000	ST. CLAIR	1 PLEMENT	2019
	THIS EARMARK WILL BE FUNDED SEPARATELY.	AL MATCH REQUIRED. PROJECT MAT REQUI	LE ADDITIONAL STATE AI	VD OK EOCAET OND'S TO IMI	FLLMLNT.	
CARGILL ELEVATOR RD	MISSISSIPPI RIVER BARGE DOCK (FOX TERMINAL) TO ILL 3 IN CAHOKIA Miles = 2.16	RECONSTRUCTION	\$1,699,000	ST. CLAIR	9	2019
	SAFETEA-LU HIGH PRIORITY PROJECT. STATE AND/OR LOC. THIS EARMARK WILL BE FUNDED SEPARATELY.	AL MATCH REQUIRED. PROJECT MAY REQUIF	RE ADDITIONAL STATE AI	VD OR LOCAL FUNDS TO IM	PLEMENT.	
CARGILL ELEVATOR RD	MISSISSIPPI RIVER BARGE DOCK (FOX TERMINAL) TO ILL 3 IN CAHOKIA	CONSTRUCTION ENGINEERING	\$1,000	ST. CLAIR	1	2019
	SAFETEA-LU HIGH PRIORITY PROJECT. STATE AND/OR LOC. THIS EARMARK WILL BE FUNDED SEPARATELY.	AL MATCH REQUIRED. PROJECT MAY REQUIP	RE ADDITIONAL STATE AI	ND OR LOCAL FUNDS TO IM	PLEMENT.	
CENTREVILLE AVE	STATE ST TO WASHINGTON ST Miles = 0.51	RESURFACING BIKEWAY	\$720,000	ST. CLAIR	5	2019

					MYP Years	
Route/Street	Location	Improvements	Est. Cost	County	Pas	t Current
CH 1 RED BALL TRAIL	OVER BNSF RR	BRIDGE REPLACEMENT	\$240,000	BOND	2	2020-2024
CH 3 BOULDER RD	GAMBILL RD TO US 50 Miles = 5.96	RESURFACING	\$800,000	CLINTON	4	2020-2024
СН 5	AT RAYSE CREEK BRANCH 0.5 MI E OF RICHVIEW	BRIDGE REPLACEMENT	\$500,000	WASHINGTON	1	2020-2024
CH 6 BATCHTOWN RD	MISSISSIPPI RIVER RD TO ILLINOIS RIVER RD Miles = 3.20	RESURFACING	\$600,000	CALHOUN	3	2019
CH 8 KINOKA RD	GARRETT RD TO I-57 RAMP (SB) Miles = 3.55	RESURFACING	\$554,000	MARION	3	2019
CH 8 MULBERRY GROVE RD	MONTGOMERY CO LINE TO COLBURN DR Miles = 7.50	MICROSURFACING 2 PASS	\$350,000	BOND	2	2020-2024
CH 32 LEBANON RD	AT MILL CREEK	BRIDGE REPLACEMENT	\$500,000	MADISON	2	2020-2024
CH 40 BROADWAY ST	HELVETIA DR TO IBERG RD Miles = 0.53	RESURFACING	\$500,000	MADISON	2	2020-2024
CH 42 PIN OAK RD	AT LITTLE MOONEY CREEK	BRIDGE REPLACEMENT	\$500,000	MADISON	2	2020-2024
CH 58 MORRIS ST	2ND ST TO ILL 157 Miles = 0.18	RECONSTRUCTION SIDEWALKS	\$435,000	ST. CLAIR	2	2020-2024

					M	P Years
Route/Street	Location	Improvements	Est. Cost	County	Pas	t Current
CH 96 ASHLAND AVE EXT	HARTMAN LN TO CENTRAL PARK DR IN O'FALLON Miles = 0.30	NEW CONSTRUCTION	\$1,613,000	ST. CLAIR	4	2020-2024
CLIFTON TERRACE RD	S OF ILL 3 TO ROSENBERG LN Miles = 0.74	RESURFACING	\$421,000	MADISON	3	2020-2024
COLLINSVILLE AVE	SUMMIT AVE TO MARTIN LUTHER KING DR Miles = 0.28	RESURFACING	\$644,000	ST. CLAIR	1	2020-2024
DAVIS ST FERRY RD	AT I-255 IN DUPO	UTILITY ADJUSTMENT	\$1,700,000	ST. CLAIR	13	2019
	SAFETEA-LU HIGH PRIORITY PROJECT. STATE AND/OR LO	CAL MATCH REQUIRED.				
DAVIS ST FERRY RD	AT I-255 IN DUPO	BRIDGE (NEW)	\$26,260,000	ST. CLAIR	12	2019
	SAFETEA-LU HIGH PRIORITY PROJECT. STATE AND/OR LO	CAL MATCH REQUIRED.				
DAVIS ST FERRY RD	AT I-255 IN DUPO	CONSTRUCTION ENGINEERING	\$1,600,000	ST. CLAIR	1	2019
	SAFETEA-LU HIGH PRIORITY PROJECT. STATE AND/OR LO	CAL MATCH REQUIRED.				
DELMAR AVE	RAND AVE TO HAWTHORNE ST Miles = 0.51	RESURFACING	\$411,000	MADISON	2	2020-2024
DUDLEYVILLE RD	AT BEAVER CREEK	BRIDGE REPLACEMENT	\$500,000	BOND	3	2019
E CLAY ST	HICKORY ST / STAUNTON RD TO N DEWEY ST Miles = 0.26	RECONSTRUCTION	\$585,000	MADISON	1	2020-2024

					MY	P Years
Route/Street	Location	Improvements	Est. Cost	County	Pas	t Current
EASTPORT PLAZA DR	COLLINSVILLE NCL TO LANTER CT Miles = 0.77	RESURFACING	\$540,000	MADISON	1	2020-2024
FALLING SPRINGS RD	MONSANTO AVE TO QUEENY AVE Miles = 0.80	RESURFACING	\$287,000	ST. CLAIR	5	2019
FEHLING RD	STATE ST TO BRADLEY AVE Miles = 0.20	RESURFACING	\$553,000	MADISON	2	2020-2024
FRANK SCOTT PKWY	CROSS ST IN SHILOH TO ILL 158 Miles = 1.61	NEW CONSTRUCTION	\$6,800,000	ST. CLAIR	9	2019
	SAFETEA-LU HIGH PRIORITY PROJECT. STATE AND/OR THIS EARMARK WILL BE FUNDED SEPARATELY.	LOCAL MATCH REQUIRED. PROJECT MAY REQU	IIRE ADDITIONAL STATE A	ND OR LOCAL FUNDS TO IMP	PLEMENT.	
FRANK SCOTT PKWY	W OF OLD COLLINSVILLE RD TO W OF GREEN MOUNT RD Miles = 2.02	ADDITIONAL LANES BRIDGE REPLACEMENT	\$5,102,000	ST. CLAIR	1	2020-2024
FRANKLIN AVE	ILL 111/140 TO CALIFORNIA AVE Miles = 1.04	RESURFACING	\$400,000	MADISON	3	2019
FREEBURG AVE	AT ILL 158 IN BELLEVILLE	INTERSECTION RECONSTN	\$1,061,000	ST. CLAIR	3	2020-2024
GHENT RD	0.1 MI S OF PALMER RD TO CHRISTINA CT Miles = 0.37	RECONSTRUCTION	\$651,000	MONROE	2	2020-2024
HUNTER SCHOOL AVE	AT SPRING BRANCH	BRIDGE REPLACEMENT	\$500,000	BOND	2	2020-2024

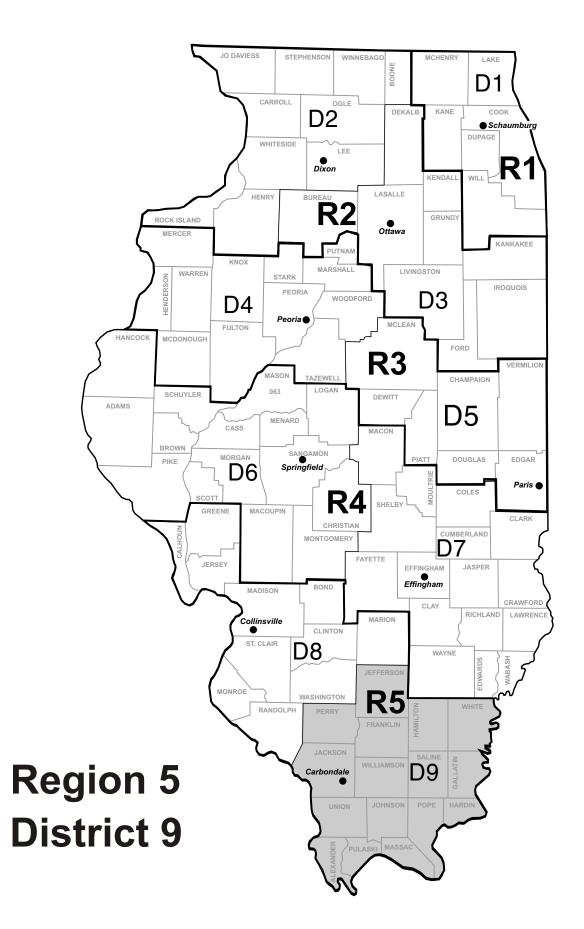
				M	P Years
Location	Improvements	Est. Cost	County	Pas	t Current
AT ELKHORN CREEK	BRIDGE REPLACEMENT	\$450,000	WASHINGTON	2	2020-2024
AT UNNAMED STREAM 1.2 MI SW OF HILLCREST RD	BRIDGE REPLACEMENT	\$360,000	CALHOUN	3	2019
NAMEOKI RD TO TERRACE LN Miles = 0.20	RESURFACING	\$533,000	MADISON	1	2020-2024
AT ILL 162	INTERSECTION IMPROVEMENT	\$376,000	MADISON	2	2019
0.1 MI S OF ILL 162 TO OLD KEEBLER RD Miles = 0.34	RESURFACING	\$415,000	MADISON	1	2020-2024
F ST TO S OF ELMWOOD DR & BRISTOW ST TO ILL 161 Miles = 0.90	RESURFACING	\$503,000	ST. CLAIR	1	2020-2024
WHITESIDE ST TO OAK ST	LANDSCAPING	\$150,000	MONROE	1	2019
E OF COMMERCE DR TO W OF LANAGHAN DR Miles = 0.14	RESURFACING	\$427,000	ST. CLAIR	1	2020-2024
HERMAN ST TO ILL 4 IN LEBANON Miles = 0.15	RECONSTRUCTION SIDEWALKS	\$475,000	ST. CLAIR	3	2019
BOLM-SCHUHKRAFT PARK TO MAIN ST	BIKEWAY	\$42,000	MONROE	1	2019
	AT ELKHORN CREEK AT UNNAMED STREAM 1.2 MI SW OF HILLCREST RD NAMEOKI RD TO TERRACE LN Miles = 0.20 AT ILL 162 0.1 MI S OF ILL 162 TO OLD KEEBLER RD Miles = 0.34 F ST TO S OF ELMWOOD DR & BRISTOW ST TO ILL 161 Miles = 0.90 WHITESIDE ST TO OAK ST E OF COMMERCE DR TO W OF LANAGHAN DR Miles = 0.14 HERMAN ST TO ILL 4 IN LEBANON Miles = 0.15	AT ELKHORN CREEK BRIDGE REPLACEMENT AT UNNAMED STREAM 1.2 MI SW OF HILLCREST RD BRIDGE REPLACEMENT NAMEOKI RD TO TERRACE LN RESURFACING Miles = 0.20 INTERSECTION IMPROVEMENT 0.1 MI S OF ILL 162 INTERSECTION IMPROVEMENT 0.1 MI S OF ILL 162 TO OLD KEEBLER RD RESURFACING Miles = 0.34 RESURFACING F ST TO S OF ELMWOOD DR & BRISTOW ST TO ILL RESURFACING Miles = 0.90 WHITESIDE ST TO OAK ST LANDSCAPING E OF COMMERCE DR TO W OF LANAGHAN DR RESURFACING Miles = 0.14 RESURFACING HERMAN ST TO ILL 4 IN LEBANON RECONSTRUCTION Miles = 0.15 RECONSTRUCTION	AT ELKHORN CREEKBRIDGE REPLACEMENT\$450,000AT UNNAMED STREAM 1.2 MI SW OF HILLCREST RDBRIDGE REPLACEMENT\$360,000NAMEOKI RD TO TERRACE LNRESURFACING\$533,000AT ILL 162INTERSECTION IMPROVEMENT\$376,0000.1 MI S OF ILL 162 TO OLD KEEBLER RDRESURFACING\$415,000Miles = 0.34RESURFACING\$415,000F ST TO S OF ELMWOOD DR & BRISTOW ST TO ILLRESURFACING\$503,000Miles = 0.90WHITESIDE ST TO OAK STLANDSCAPING\$150,000E OF COMMERCE DR TO W OF LANAGHAN DRRESURFACING\$427,000HERMAN ST TO ILL 4 IN LEBANONRECONSTRUCTION SIDEWALKS\$475,000	AT ELKHORN CREEK BRIDGE REPLACEMENT \$450,000 WASHINGTON AT UNNAMED STREAM 1.2 MI SW OF HILLCREST RD BRIDGE REPLACEMENT \$360,000 CALHOUN NAMEOKI RD TO TERRACE LN RESURFACING \$533,000 MADISON AT ILL 162 INTERSECTION IMPROVEMENT \$376,000 MADISON 0.1 MI S OF ILL 162 TO OLD KEEBLER RD RESURFACING \$415,000 MADISON 0.1 MI S OF ILL 162 TO OLD KEEBLER RD RESURFACING \$415,000 MADISON 0.1 MI S OF ILL 162 TO OLD KEEBLER RD RESURFACING \$415,000 MADISON Miles = 0.34 RESURFACING \$415,000 MADISON F ST TO S OF ELMWOOD DR & BRISTOW ST TO ILL RESURFACING \$503,000 ST. CLAIR Miles = 0.30 WHITESIDE ST TO OAK ST LANDSCAPING \$150,000 MONROE E OF COMMERCE DR TO W OF LANAGHAN DR RESURFACING \$427,000 ST. CLAIR HERMAN ST TO ILL 4 IN LEBANON RECONSTRUCTION \$475,000 ST. CLAIR	LocationImprovementsEst. CostCountyPassAT ELKHORN CREEKBRIDGE REPLACEMENT\$450,000WASHINGTON2AT UNNAMED STREAM 1.2 MI SW OF HILLCREST RDBRIDGE REPLACEMENT\$360,000CALHOUN3NAMEOKI RD TO TERRACE LNRESURFACING\$533,000MADISON1Miles = 0.20INTERSECTION IMPROVEMENT\$376,000MADISON20.1 MI S OF ILL 162INTERSECTION IMPROVEMENT\$376,000MADISON20.1 MI S OF ILL 162 TO OLD KEEBLER RDRESURFACING\$415,000MADISON1Miles = 0.34RESURFACING\$415,000MADISON1F ST TO S OF ELMWOOD DR & BRISTOW ST TO ILLRESURFACING\$503,000ST. CLAIR1Miles = 0.90WHITESIDE ST TO OAK STLANDSCAPING\$150,000MONROE1WHITESIDE ST TO OAK STLANDSCAPING\$427,000ST. CLAIR1HERMAN ST TO ILL 4 IN LEBANONRECONSTRUCTION SIDEWALKS\$475,000ST. CLAIR3

Location 0.2 MI S OF ILL 3 TO 0.1 MI N OF COLUMBIA AVE	Improvements	Est. Cost	County	Dee	
			County	Pas	t Current
Miles = 0.10	RECONSTRUCTION	\$717,000	MONROE	1	2020-2024
0.1 MI N OF COLUMBIA AVE TO S OF COLUMBIA AVE Miles = 0.10	RECONSTRUCTION	\$999,000	MONROE	3	2019
CAROL ST TO JEROME LN Miles = 0.62	RECONSTRUCTION	\$676,000	ST. CLAIR	2	2020-2024
US 40 TO 0.6 MI S OF HUNTER SCHOOL AVE Miles = 8.53	RESURFACING	\$700,000	BOND	3	2019
E UNION ST TO HILLSBORO AVE Miles = 0.34	RESURFACING	\$547,000	MADISON	1	2020-2024
CORBIN ST TO WILLIAMS ST Miles = 0.15	RESURFACING	\$536,000	MADISON	1	2020-2024
SORENTO RD TO 0.5 MI W OF ELEVATOR RD Miles = 0.50	RESURFACING	\$500,000	BOND	3	2019
AT ABANDONED NW RR 1 MI W OF ILL 157	BRIDGE REHABILITATION	\$1,750,000	MADISON	3	2019
AT TURKEY CREEK	BRIDGE REPLACEMENT	\$430,000	MARION	1	2020-2024
NCL OF SORENTO TO RENKEN RD Miles = 2.18	RESURFACING	\$360,000	BOND	1	2020-2024
	Miles = 0.10 CAROL ST TO JEROME LN Miles = 0.62 US 40 TO 0.6 MI S OF HUNTER SCHOOL AVE Miles = 8.53 E UNION ST TO HILLSBORO AVE Miles = 0.34 CORBIN ST TO WILLIAMS ST Miles = 0.15 SORENTO RD TO 0.5 MI W OF ELEVATOR RD Miles = 0.50 AT ABANDONED NW RR 1 MI W OF ILL 157 AT TURKEY CREEK NCL OF SORENTO TO RENKEN RD	Miles = 0.10 CAROL ST TO JEROME LN RECONSTRUCTION Miles = 0.62 RESURFACING US 40 TO 0.6 MI S OF HUNTER SCHOOL AVE RESURFACING Miles = 8.53 RESURFACING E UNION ST TO HILLSBORO AVE RESURFACING Miles = 0.34 RESURFACING CORBIN ST TO WILLIAMS ST RESURFACING Miles = 0.15 SORENTO RD TO 0.5 MI W OF ELEVATOR RD SORENTO RD TO 0.5 MI W OF ELEVATOR RD RESURFACING AT ABANDONED NW RR 1 MI W OF ILL 157 BRIDGE REHABILITATION AT TURKEY CREEK BRIDGE REPLACEMENT NCL OF SORENTO TO RENKEN RD RESURFACING	Miles = 0.10 RECONSTRUCTION \$676,000 Miles = 0.62 RESURFACING \$700,000 US 40 TO 0.6 MI S OF HUNTER SCHOOL AVE RESURFACING \$700,000 Miles = 8.53 RESURFACING \$547,000 E UNION ST TO HILLSBORO AVE RESURFACING \$547,000 Miles = 0.34 RESURFACING \$536,000 CORBIN ST TO WILLIAMS ST RESURFACING \$536,000 SORENTO RD TO 0.5 MI W OF ELEVATOR RD RESURFACING \$500,000 Miles = 0.50 AT ABANDONED NW RR 1 MI W OF ILL 157 BRIDGE REHABILITATION \$1,750,000 AT TURKEY CREEK BRIDGE REPLACEMENT \$430,000 NCL OF SORENTO TO RENKEN RD RESURFACING \$360,000	Miles = 0.10 RECONSTRUCTION \$676,000 ST. CLAIR Miles = 0.62 RESURFACING \$700,000 BOND US 40 TO 0.6 MI S OF HUNTER SCHOOL AVE RESURFACING \$700,000 BOND E UNION ST TO HILLSBORO AVE RESURFACING \$547,000 MADISON CORBIN ST TO WILLIAMS ST RESURFACING \$536,000 MADISON SORENTO RD TO 0.5 MI W OF ELEVATOR RD RESURFACING \$536,000 BOND SORENTO RD TO 0.5 MI W OF ELEVATOR RD RESURFACING \$500,000 BOND AT ABANDONED NW RR 1 MI W OF ILL 157 BRIDGE REHABILITATION \$1,750,000 MADISON AT TURKEY CREEK BRIDGE REPLACEMENT \$430,000 MARION NCL OF SORENTO TO RENKEN RD RESURFACING \$360,000 BOND	Miles = 0.10 RECONSTRUCTION \$676,000 ST. CLAIR 2 US 40 TO 0.6 MI S OF HUNTER SCHOOL AVE RESURFACING \$700,000 BOND 3 E UNION ST TO HILLSBORO AVE RESURFACING \$547,000 MADISON 1 CORBIN ST TO WILLIAMS ST RESURFACING \$538,000 MADISON 1 CORBIN ST TO WILLIAMS ST RESURFACING \$538,000 MADISON 1 SORENTO RD TO 0.5 MI W OF ELEVATOR RD RESURFACING \$500,000 BOND 3 AT ABANDONED NW RR 1 MI W OF ILL 157 BRIDGE REHABILITATION \$1,750,000 MADISON 1 NCL OF SORENTO TO RENKEN RD RESURFACING \$430,000 MARION 1

					MYP Years		
Route/Street	Location	Improvements	Est. Cost	County	Pas	t Current	
PEARL ST	KANSAS CITY SOUTHERN RR TO HUMBERT ST Miles = 0.29	RESURFACING SIDEWALKS	\$299,000	MADISON	2	2020-2024	
RYAN RD	AT MACOUPIN CREEK TRIB	BRIDGE REPLACEMENT	\$220,000	JERSEY	2	2020-2024	
S HICKORY ST 16TH ST	S HICKORY ST: MCCORD ST TO 16TH ST; 16TH ST: S HICKORY ST TO WABASH AVE Miles = 1.51	RESURFACING	\$600,000	MARION	2	2019	
S LOCUST ST	E 3RD ST TO E 17TH ST Miles = 1.02	RESURFACING	\$335,000	MARION	2	2020-2024	
S MAIN ST	CHERRY ST TO ILL 3 IN COLUMBIA Miles = 0.64	RESURFACING	\$610,000	MONROE	4	2019	
SCOTT-TROY RD	MADISON CO LINE TO US 50 Miles = 5.12	RESURFACING	\$1,852,000	ST. CLAIR	3	2019	
SHATTUC RD	AT BREWSTER CREEK	BRIDGE REPLACEMENT	\$400,000	CLINTON	1	2020-2024	
SHILOH STATION RD	S OF TIMBERLINE DR TO S OF FERN GLEN PRESERVE	BIKEWAY	\$459,000	ST. CLAIR	2	2020-2024	
SHILOH STATION RD	S OF FERN GLEN PRESERVE TO 0.5 MI N OF JOHNSON RD Miles = 0.08	RECONSTRUCTION	\$480,000	ST. CLAIR	1	2020-2024	
SILVER CREEK RD	AT SILVER CREEK TRIB	BRIDGE REPLACEMENT	\$400,000	MADISON	2	2020-2024	

					MYP Year		
Route/Street	Location	Improvements	Est. Cost	County	Pas	t Current	
SIMMONS RD	MILBURN SCHOOL RD / FAIRWOOD HILLS RD TO LAKEVIEW LN Miles = 0.35	RECONSTRUCTION SIDEWALKS	\$599,000	ST. CLAIR	3	2019	
SIMMONS RD	LAKEVIEW LN TO PORTER RD Miles = 0.24	RECONSTRUCTION	\$636,000	ST. CLAIR	2	2020-2024	
SPRING VALLEY RD	AT US 40	INTERSECTION IMPROVEMENT TRAF SIGNAL INSTALLATION	\$350,000	MADISON	2	2019	
SPRING VALLEY RD	0.1 MI N OF AUSTIN DR TO 0.1 MI S OF CHARLESTON DR Miles = 0.25	RECONSTRUCTION SIDEWALKS	\$829,000	MADISON	7	2020-2024	
STATE ST	0.1 MI N OF DELMAR AVE TO 0.1 MI S OF ROZIER ST Miles = 0.34	RESURFACING	\$705,000	MADISON	2	2020-2024	
SUGAR LOAF RD	0.2 MI NE OF ILL 157 TO ILL 157	INTERSECTION RECONSTN	\$395,000	MADISON	4	2019	
SUGAR LOAF RD	0.1 MI W OF HONEY LN TO 0.2 MI NE OF ILL 157 IN COLLINSVILLE Miles = 0.11	RECONSTRUCTION	\$436,000	MADISON	3	2019	
SULLIVAN DR	S OF LONGACRE DR TO 0.1 MI S OF FRANK SCOTT PKWY Miles = 1.20	RESURFACING	\$687,000	ST. CLAIR	2	2020-2024	
VARIOUS	DISTRICTWIDE CMAQ PROJECTS	MISCELLANEOUS	\$4,534,000	DISTRICT-WIDE	3	2019	
VARIOUS	DISTRICTWIDE CMAQ PROJECTS	MISCELLANEOUS	\$12,989,000	DISTRICT-WIDE	3	2020-2024	

					MYP	
Route/Street	Location	Improvements	Est. Cost	County	Pas	t Current
VENITA DR	N OF TAYLOR RD TO 0.1 MI N OF O'FALLON SPORTS PARK ENT Miles = 0.32	RECONSTRUCTION	\$792,000	ST. CLAIR	1	2020-2024
W CLAY ST	ILL 162 TO N MAIN ST Miles = 0.23	RECONSTRUCTION SIDEWALKS BIKEWAY	\$379,000	MADISON	3	2019
W MAIN ST	28TH ST TO 17TH ST Miles = 0.79	RESURFACING	\$831,000	ST. CLAIR	3	2019
W MAIN ST	17TH ST TO 6TH ST	LIGHTING SIDEWALKS	\$150,000	ST. CLAIR	2	2019
WALKERVILLE RD	CH 15 TO TR 64 Miles = 2.54	RESURFACING	\$413,000	GREENE	4	2019
WANDA RD	ILL 143 TO NEW POAG RD Miles = 2.96	RESURFACING	\$1,380,000	MADISON	3	2019
WASHINGTON AVE	N OF SALU ST TO COLLEGE AVE Miles = 0.55	RESURFACING	\$451,000	MADISON	3	2019
WOOD RIVER AVE	WOOD RIVER NCL TO N OF ECKHARD AVE Miles = 0.51	RESURFACING	\$575,000	MADISON	1	2020-2024



TRANSPORTATION PROGRAM SUMMARY ILLINOIS DEPARTMENT OF TRANSPORTATION REGION 5, DISTRICT 9, CARBONDALE

<u>Overview</u>

Highway District 9 encompasses 16 counties in southern Illinois and includes the cities of Carbondale, Mt. Vernon, Marion, Herrin, Harrisburg, Murphysboro, West Frankfort, Benton and Pinckneyville, plus many smaller communities which serve as satellites for the larger employment centers or as focal points of this farming and recreational area. The state highway system in District 9 consists of 1,463 miles of highways and 767 bridges, supporting 9 million vehicle miles of travel daily.

State Program

The program for state and local highways will average \$1.84 billion annually for the FY 2019-2024 period. Approximately \$471 million will be provided during FY 2019-2024 for improvements to state highways in District 9. The following table summarizes anticipated accomplishments on the state highway system in District 9 during this time frame.

FY 2019-2024 Programmed Improvements

Roadway Maintenance	
Interstate NHS (miles)	36
Non-Interstate NHS (miles)	50
Non-NHS Marked (miles)	62
Non-NHS Unmarked (miles)	6
Bridges	
Interstate NHS (Sq. Ft.)	288,991
Non-Interstate NHS (Sq. Ft.)	195,965
Non-NHS Marked (Sq. Ft.)	59,841
Non-NHS Unmarked (Sq. Ft.)	43,472
Safety/System Modernization	
Interstate NHS (miles)	0
Non-Interstate NHS (miles)	0
Non-NHS Marked (miles)	0
Non-NHS Unmarked (miles)	0
Safety Locations (number)	0
System Expansion	
Interstate NHS (miles)	4
Non-Interstate NHS (miles)	0
Non-NHS Marked (miles)	0
Non-NHS Unmarked (miles)	0
New Bridges (Sq. Ft.)	977
Preservation	
Roads & Bridges (\$M)	12.110

Major Highway projects of interest that are tentatively scheduled during the FY 2019-2024 time frame include:

 Interstate 24 from Johnson County line to Ohio River in Massac County. Resurfacing on 15.1 miles, a bridge deck overlay and a bridge replacement two miles north of US 45 and four miles south of Johnson County line and bridge repair and bridge joint repair at Big Bay Interchange are programmed during FY 2019-2024 at a cost of \$36.7 million. Of this total, bridge repair and bridge joint repair at Big Bay Interchange and bridge replacement two miles north of US 45 are programmed in FY 2019 at a cost of \$6.2 million.

- Interstate 57 (northbound) from 0.5 mile north of Illinois 146 to Interstate 24 in Union and Johnson Counties. Reconstruction on 12.7 miles of the northbound lanes is programmed during FY 2020-2024 at a cost of \$20 million.
- Interstate 57 from south of Johnson City to south of West Frankfort in Williamson and Franklin Counties. Additional lanes for 4.5 miles is programmed in FY 2019 at a cost of \$12.7 million. *This project has been approved for federal TIGER funds*. In addition, a new bridge deck on an overhead structure 1.2 miles north of Johnson City is programmed during FY 2020-2024 at a cost of \$2.5 million. *Provides for efficient freight movement*.
- Interstate 57 from south of West Frankfort to north of Benton in Franklin County. Resurfacing on 9 miles is programmed during FY 2020-2024 at a cost of \$7.6 million.
- Interstate 57 at Atchison Creek 2 miles north of Ina Interchange in Jefferson County. A bridge replacement is programmed in FY 2019 at a cost of \$7 million.
- Interstate 64 at Wabash River in White County. A bridge replacement, construction engineering, bridge deck repairs and bridge joint repair are programmed during FY 2019-2024 at a cost of \$88.6 million. Of this total, bridge deck repair and bridge joint repair are programmed in FY 2019 at a cost of \$600,000. *Illinois is the lead agency and will share the cost equally with Indiana. This project has been approved for Illinois Major Bridge Program funding.*
- US 51/US 60/US 62 over the Ohio River 1 mile south of Cairo. A bridge replacement, bridge approach roadway, engineering for location, environmental and design studies, engineering for contract plans, and land acquisition are programmed during FY 2019-2024 at a cost of \$116 million for Illinois' fifty-percent share only. Of this amount, engineering for location, environmental and design studies is programmed in FY 2019 at a cost of \$8 million. The total cost of this project is estimated at \$232 million. *Kentucky is the lead agency and will share the cost equally with Illinois.*
- Illinois 149 (Main Street) from Interstate 57 to Illinois 37 in West Frankfort. Widening and resurfacing on 0.7 mile, land acquisition and utility adjustments are programmed in FY 2020-2024 at a cost of \$8.3 million.

				MYI	P Years
Route/Street	Location	Improvements	Est. Cost County	Past	Current
24	AT GOREVILLE INTCHG	BRIDGE JOINT REPAIR BRIDGE DECK OVERLAY	\$300,000 JOHNSON	14	2019
	PRESERVATION PROJECT				
1 24	JOHNSON CO LINE TO OHIO RIVER Miles = 15.09	RESURFACING BRIDGE DECK OVERLAY	\$26,016,000 MASSAC	3	2020-2024
Roadway InformationMilesRoughnes15.09GOOI	ss(IRI) Rutting AADT Truck Pct NHS				
I 24	BIG BAY INTCHG	BRIDGE REPAIR BRIDGE JOINT REPAIR	\$600,000 MASSAC	2	2019
I 24	4 MI S OF JOHNSON CO LINE	BRIDGE REPLACEMENT	\$4,500,000 MASSAC	2	2020-2024
			Structure Information AADT Truck Pct Str Number 9,400 39 0640017 9,400 39 0640018	<u>NHS Rat</u> Y 4 Y 4	1
1 24	2 MI N OF US 45	BRIDGE REPLACEMENT	\$5,600,000 MASSAC	5	2019
			Structure Information AADT Truck Pct Str Number 9,400 39 0640027 9,400 39 0640028	<u>NHS Rat</u> Y 4 Y 5	1
24	OHIO RIVER BRIDGE AT ECL OF METROPOLIS	BRIDGE REPAIR BRIDGE DECK OVERLAY	\$4,000,000 MASSAC	3	2020-2024
	ILLINOIS LEAD AGENCY; KENTUCKY AND ILLINOIS WILL	SHARE COST EQUALLY.			

				MYP Years
Route/Street	Location	Improvements	Est. Cost County	Past Curren
I 57	MISSISSIPPI RIVER BRIDGE AT WCL OF CAIRO	BRIDGE DECK SEALING	\$60,000 ALEXANDER	3 2019
	ILLINOIS LEAD AGENCY; MISSOURI AND ILLINOIS WILL SF PRESERVATION PROJECT	HARE COST EQUALLY.		
I 57 US 51	UNDER CH 7 4.3 MI S OF UNION CO LINE	BRIDGE REPLACEMENT	\$2,500,000 PULASKI	9 2019
			Structure InformationAADTTruck PctStr NumberNH1,75040770026N	<u>S Rating</u> 3
l 57 US 51	3.8 MI S OF UNION CO LINE	BRIDGE REPAIR	\$100,000 PULASKI	1 2020-202
l 57 US 51	3.2 MI S OF UNION CO LINE	BRIDGE REPAIR	\$100,000 PULASKI	1 2020-202
l 57 US 51	CH 5 1.2 MI S OF UNION CO LINE	BRIDGE REPAIR	\$250,000 PULASKI	1 2020-202
I 57 US 51	TR 277 1.2 MI N OF PULASKI CO LINE	BRIDGE REPLACEMENT	\$4,500,000 UNION	13 2019
			Structure Information AADT Truck Pct Str Number NH 7,100 52 0910001 Y 7,100 52 0910002 Y	S <u>Rating</u> 3 3

						MY	P Years
Route/Street	Location	Improvements	Est. Cost	County		Past	Current
57	BIG CREEK 2 MI N OF DONGOLA	BRIDGE REPLACEMENT	\$6,000,000	UNION		11	2020-2024
			Structure InformationAADTTruck Pct5,950545,95054	t Str Number 0910005 0910006	NHS Y Y	4	ting 4 4
I 57 (SOUTHBOUND)	0.5 MI S OF ILL 146 TO 0.5 MI N OF I-57 REST AREA (SB) NEAR CACHE RIVER Miles = 2.63	RESURFACING	\$1,200,000	UNION		3	2019
Roadway InformationMilesRoughness2.63GOOD	(IRI) Rutting AADT Truck Pct NHS 0.47 13,121 54.1 Y						
I 57 (NORTHBOUND)	0.5 MI N OF ILL 146 TO I-24 Miles = 12.66	RECONSTRUCTION		UNION JOHNSON		4	2020-2024
Roadway InformationMilesRoughness4.25GOOD8.41GOOD	(IRI) Rutting AADT Truck Pct NHS 0.10 14,919 33.0 Y 0.17 13,592 50.7 Y						
I 57	VARIOUS CULVERT LINING	CULVERT REPAIR		UNION JOHNSON		3	2019
57	GRASSY RD OVER I-57 1.9 MI N OF ILL 148 BRIDGE REP	BRIDGE REPLACEMENT	\$2,500,000	WILLIAMSON		2	2020-2024
			Structure Information ADT Truck Pct 1,100 3	t Str Number 1000044	NHS N		ting 4

				MYP Years
Route/Street	Location	Improvements	Est. Cost County	Past Curren
57	WESTMINSTER DR 0.7 MI S OF OLD ILL 13 IN MARION	BRIDGE REPLACEMENT	\$2,500,000 WILLIAMSON	10 2020-202
			Structure InformationAADTTruck PctStr NumberNH75131000055N	
I 57	STOTLAR RD OVER I-57 2.6 MI N OF MARION	BRIDGE REPAIR	\$250,000 WILLIAMSON	1 2020-202
I 57	CEDAR GROVE RD OVER I-57 1.6 MI N OF ILL 13 N OF MARION	BRIDGE REPAIR	\$250,000 WILLIAMSON	1 2020-202
I 57	S OF JOHNSTON CITY TO S OF WEST FRANKFORT Miles = 4.47	ADDITIONAL LANES	\$12,700,000 WILLIAMSON FRANKLIN	1 2019
	THIS PROJECT HAS BEEN APPROVED FOR FEDERAL TIGER	GRANT FUNDING		
57	1.2 MI N OF JOHNSTON CITY	BRIDGE NEW DECK	\$2,500,000 WILLIAMSON	5 2020-202
			Structure InformationAADTTruck PctStr NumberNH1,00031000053N	
I 57	S OF WEST FRANKFORT TO N OF BENTON Miles = 8.96	RESURFACING	\$7,566,000 FRANKLIN	3 2020-202
Roadway InformationMilesRoughnes8.96GOOL	s(IRI) Rutting AADT Truck Pct NHS			

			MYP Yea
Route/Street	Location	Improvements	Est. Cost County Past Curr
57	AT INA INTCHG	BRIDGE REPLACEMENT	\$2,500,000 JEFFERSON 6 201
			Structure InformationAADTTruck PctStr NumberNHSRating4,150220410055N3
I 57	ATCHISON CREEK 2 MI N OF INA INTCHG	BRIDGE REPLACEMENT	\$7,000,000 JEFFERSON 5 201
			Structure InformationAADTTruck PctStr NumberNHSRating16,900330410001Y416,900330410002Y5
I 57	I-64 N OF MT VERNON TO 2 MI S OF DIX Miles = 4.16	RESURFACING	\$5,976,000 JEFFERSON 3 2020-2
Roadway InformationMilesRoughnes4.16GOOD	s(IRI) Rutting AADT Truck Pct NHS		
I 57	AT DIX INTCHG	BRIDGE REPLACEMENT	\$5,000,000 JEFFERSON 3 2020-2
			Structure InformationAADTTruck PctStr NumberNHSRating11,400330410014Y411,300420410015Y4
I 57	0.2 MI N OF DIX INTCHG	BRIDGE REPLACEMENT	\$5,186,000 JEFFERSON 3 2020-2
			Structure InformationAADTTruck PctStr NumberNHSRating11,300420410016Y311,300420410017Y3

					Ν	YP Years
Route/Street	Location	Improvements	Est. Cost	County	Pa	st Current
1 64	2 MI W OF WOODLAWN INTCHG	BRIDGE REPAIR	\$200,000	JEFFERSON	1	2019
I 64	I-57/64 N TRI-LEVEL INTCHG IN MT VERNON	BRIDGE REPAIR BRIDGE JOINT REPAIR	\$700,000	JEFFERSON	2	2020-2024
I 64 I 57	I-57/64 S INTCHG & I-64 AT CASEY FORK OVERFLOW 0.6 MI E OF ILL 37	BRIDGE REPAIR BRIDGE JOINT REPAIR	\$1,000,000	JEFFERSON	2	2019
I 64	AT LITTLE WABASH RIVER 4.7 MI W OF ILL 1	BRIDGE REPAIR	\$200,000	WHITE	1	2020-2024
I 64	WABASH RIVER BRIDGES	BRIDGE DECK REPAIRS BRIDGE JOINT REPAIR	\$600,000	WHITE	1	2019
	ILLINOIS LEAD AGENCY; INDIANA AND ILLINOIS WILL SHARE PRESERVATION PROJECT	E COST EQUALLY.				
I 64	WABASH RIVER BRIDGES	BRIDGE REPLACEMENT	\$80,000,000	WHITE	6	2020-2024
	ILLINOIS LEAD AGENCY; INDIANA AND ILLINOIS WILL SHARE	E COST EQUALLY.				
			AADT Truck F 7,000 37 7,000 37		NHS F Y Y	Rating 5 5
I 64	WABASH RIVER BRIDGES	CONSTRUCTION ENGINEERING	\$8,000,000	WHITE	6	2020-2024
	ILLINOIS LEAD AGENCY; INDIANA AND ILLINOIS WILL SHARE	E COST EQUALLY.				

				MYP Years
Route/Street	Location	Improvements	Est. Cost County	Past Current
US 45	1.5 MI N OF ENFIELD	BRIDGE REPLACEMENT	\$750,000 WHITE	1 2020-2024
			Structure InformationAADTTruck PctStr NumberNH1,850210970023N	
US 45	2.4 MI N OF NORRIS CITY	CULVERT REPLACEMENT	\$100,000 WHITE	3 2020-2024
US 45	2 MI S OF ILL 1	BRIDGE REPLACEMENT	\$1,400,000 WHITE	2 2020-2024
			Structure InformationADTTruck PctStr NumberNH2,550100970013Y	
US 45	OVER TR 381 (400 N) 2.5 MI S OF ILL 1 INT	BRIDGE REPLACEMENT	\$750,000 WHITE	2 2020-2024
			Structure InformationAADTTruck PctStr NumberNH2,550100970014Y	
US 45	1.5 MI N OF GALLATIN CO LINE	CULVERT REPLACEMENT	\$150,000 WHITE	1 2020-2024
US 45	N FORK SALINE RIVER 1 MI N OF TEXAS CITY	BRIDGE REPLACEMENT	\$1,800,000 SALINE	3 2020-2024
			Structure InformationADTTruck PctStr NumberNH4,350160830001Y	

													MYF	Years
Route/	/Street		Locat	ion			Improve	ements	Est. C	ost	County		Past	Current
US 45		N FORK SALI	NE RIVER 0).5 mi n of	TEXAS CIT	Y	BRIDGE REPLA	CEMENT	\$2,000),000	SALINE		3 2	2020-2024
									Structure In AADT 4,350	nformation Truck Pc 16		NHS Y	Rati 4	
US 45		FEAZEL ST IN	N HARRISBU	JRG			CULVERT REPL	ACEMENT	\$250),000	SALINE		4 2	2020-2024
US 45		ILL 145 TO MI Miles = 6.36	LL ST IN CA	ARRIER MI	LLS		RESURFACING		\$1,800),000	SALINE		3 2	2020-2024
Roadway II Miles 2.79 3.57	nformation Roughness(If ACCEPTABL ACCEPTABL	E 0.12	AADT 5,432 4,875	<u>Truck Pct</u> 7.5 10.5	NHS N N									
US 45		STREAM 1 MI	S OF NEW	BURNSID	E		CULVERT REPL	ACEMENT	\$600),000	JOHNSON		1 :	2020-2024
									Structure In AADT 1,900	n formation Truck Pc 14		NHS N	Rati C	ng)TH
US 45		LITTLE CACH	E CREEK 0	.2 MI S OF	ILL 146		BRIDGE REPLA	CEMENT	\$1,200),000	JOHNSON		14	2019
									Structure In AADT 2,050	n formation Truck Po 15		NHS N	Rati 2	-

				MYP Years
Route/Stree	t Location	Improvements	Est. Cost County	Past Current
US 45	JOHNSON CO LINE TO ILL 169 Miles = 3.31	RESURFACING	\$1,000,000 MASSAC	3 2020-2024
	ation hness(IRI) Rutting AADT Truck Pct NHS EPTABLE 0.13 1,150 11.3 N			
US 45	5.7 MI N OF METROPOLIS	BRIDGE REPLACEMENT	\$1,500,000 MASSAC	1 2020-2024
			Structure InformationAADTTruck PctStr NumberNi2,10080640003Ni	H <u>S Rating</u> N 4
US 45	10TH ST TO DEVERS RD IN METROPOLIS Miles = 3.49	RESURFACING	\$2,600,000 MASSAC	2 2020-2024
3.12 ACC	ation hness(IRI) Rutting AADT Truck Pct NHS EPTABLE 0.13 9,217 10.5 Y CCEPTABLE 0.08 5,432 7.4 N			
US 51	GRAND AVE TO OLD US 51 SPUR IN CARBONDALE Miles = 1.59	RESURFACING	\$1,400,000 JACKSON	1 2020-2024
	PRESERVATION PROJECT			
	ation ghness(IRI) Rutting AADT Truck Pct NHS EPTABLE 0.10 11,448 7.8 Y			
US 51	COLLIER CREEK 0.2 MI N OF TAMAROA	BRIDGE (NEW)	\$600,000 PERRY	9 2020-2024
			Structure InformationAADTTruck PctStr NumberNumber2,150160730002Number	H <u>S Rating</u> N 6

						MYP Years
Route/Street	Location	Improvements	Est. Cost	County	Р	ast Curren
US 51	0.4 MI N OF ILL 154	CULVERT REPLACEMENT	\$200,000	PERRY		3 2020-202
US 51	OVER ICG RR 0.3 MI W OF S WASHINGTON ST IN DU QUOIN	BRIDGE REPAIR	\$500,000	PERRY	2	2 2019
US 51	N OLD US 51 CONNECTOR TO S OLD US 51 CONNECTOR IN CARBONDALE Miles = 1.99 PRESERVATION PROJECT	RESURFACING	\$900,000	JACKSON		1 2019
Roadway InformationMilesRoughness1.99GOOD	(IRI) Rutting AADT Truck Pct NHS 0.12 8,050 8.1 Y					
US 51	STREAM 0.2 MI N OF SCL OF ELKVILLE	BRIDGE REPLACEMENT	\$900,000	JACKSON	1	0 2020-202
			Structure Information AADT Truck Po 6,950 7		NHS Y	Rating 4
US 51	CREEK 0.9 MI S OF HALLIDAYBORO RD	CULVERT REPLACEMENT	\$200,000	JACKSON	2	4 2019
US 51 US 60	OHIO RIVER BRIDGE 1 MI S OF CAIRO	BRIDGE REPLACEMENT	\$99,000,000	ALEXANDER	;	3 2020-202
US 62	KENTUCKY LEAD AGENCY; ILLINOIS' SHARE OF THE COST.					
			Structure InformationAADTTruck Point5,35023		NHS Y	Rating 6

				MYP Y	′ears
Route/Street	Location	Improvements	Est. Cost County	Past Cu	urrent
US 51	OHIO RIVER BRIDGE 1 MI S OF CAIRO	BRIDGE APPROACH ROADWAY	\$2,000,000 ALEXANDER	1 202	20-2024
US 60					
US 62					
	KENTUCKY LEAD AGENCY; ILLINOIS' SHARE OF THE COST.				
US 51	OHIO RIVER BRIDGE 1 MI S OF CAIRO	P.E. (PHASE I)	\$8,000,000 ALEXANDER	3 2	2019
US 60			· - · - · · - ·	-	
US 62					
	KENTUCKY LEAD AGENCY; ILLINOIS' SHARE OF THE COST.				
US 51	OHIO RIVER BRIDGE 1 MI S OF CAIRO	P.E. (PHASE II)	\$6,500,000 ALEXANDER	3 202	20-2024
US 60				0 101	
US 62					
	KENTUCKY LEAD AGENCY; ILLINOIS' SHARE OF THE COST.				
US 51	OHIO RIVER BRIDGE 1 MI S OF CAIRO	LAND ACQUISITION	\$500.000 ALEXANDER	1 202	20-2024
US 60			······································		
US 62					
	KENTUCKY LEAD AGENCY; ILLINOIS' SHARE OF THE COST.				
ILL 1	0.1 MI N OF ILL 14 IN CROSSVILLE	CULVERT REPLACEMENT	\$500.000 WHITE	8 2	2019
ILL 14			ç,		
ILL 1	FRENCH CREEK 2 MI S OF GRAYVILLE	BRIDGE REPLACEMENT	\$900,000 WHITE	1 202	20-2024
			\$500,000 WINL	1 202	10 2024
			Structure Information		
				NHS Rating	
			4,300 18 0970005	Y 4	

				MYP Years
Route/Street	Location	Improvements	Est. Cost Coun	ty Past Current
ILL 1	4 MI NE OF US 45 JCT	BRIDGE REPLACEMENT	\$700,000 WHITE	7 2020-2024
			Structure InformationADTTruck PctStr Number3,500150970012	r <u>NHS Rating</u> Y 4
ILL 3	STREAM 1.8 MI S OF RANDOLPH CO LINE	CULVERT REPLACEMENT	\$500,000 JACKSON	11 2020-2024
			Structure InformationADTTruck PctStr Number2,300160392013	r <u>NHS Rating</u> Y OTH
ILL 3	0.1 MI SE OF RADDLE RD	CULVERT REPLACEMENT	\$600,000 JACKSON	2 2020-2024
			Structure InformationAADTTruck PctStr Number2,550150392014	r <u>NHS Rating</u> Y OTH
ILL 3	TALBOTT HOLLOW 1.1 MI NW OF ILL 151	CULVERT REPLACEMENT	\$600,000 JACKSON	2 2020-2024
			Structure InformationAADTTruck PctStr Number2,550150392015	r <u>NHS Rating</u> Y OTH
ILL 3	DRAINAGE DITCH 0.5 MI W OF ILL 127	BRIDGE REPLACEMENT BRIDGE APPROACH ROADWAY	\$1,800,000 ALEXANDER	1 2020-2024
			Structure InformationAADTTruck PctStr Number2,700110020012	r <u>NHS Rating</u> N 4

									MY	P Years
Route	e/Street		Loca	tion		Improvements	Est. Cost	County	Past	Current
ILL 13		3.2 MI E OF R PINCKNEYVII Miles = 9.75		CO LINE TO	ILL 154 IN	RESURFACING	\$3,200,000	PERRY	5	2020-2024
Roadway <u>Miles</u> 8.59 1.16	Information Roughness(IF ACCEPTABLI ACCEPTABLI	0.15	AADT 2,300 2,843	<u>Truck Pct</u> 9.1 7.2	NHS N N					
ILL 13		0.3 MI W OF (COLUMBIN	E RD E OF C	OULTERVILLE	CULVERT REPLACEMENT	\$225,000	PERRY	3	2019
ILL 13 ILL 127		N OF CN RR I LINE Miles = 9.80	IN PINCKN	EYVILLE TO	JACKSON CO	RESURFACING	\$3,200,000	PERRY	3	2020-2024
Roadway <u>Miles</u> 9.80	Information Roughness(IF GOOD	l) Rutting 0.16	AADT 4,640	Truck Pct 10.9	<u>NHS</u> Y					
ILL 13 ILL 127		PERRY CO LI Miles = 9.80	NE TO AV	A RD N OF M	URPHYSBORO	RESURFACING	\$3,000,000	JACKSON	3	2020-2024
Roadway <u>Miles</u> 9.80	Information Roughness(IF GOOD	I) Rutting 0.18	AADT 4,242	Truck Pct 7.7	NHS Y					
ILL 13		ILL 37 TO OLI Miles = 2.41	D ILL 13 / N	IORMAN RD I	IN MARION	RESURFACING	\$1,800,000	WILLIAMSON	2	2020-2024
Roadway <u>Miles</u> 2.41	Information Roughness(IF ACCEPTABLI		AADT 16,759	Truck Pct 9.8	NHS Y					

								MYF	Years
Route	e/Street	Loca	tion	Improvements	Est. Cost	County		Past	Current
ILL 13		0.9 MI E OF CRAB ORCH Miles = 3.75	HARD RD TO SALINE CO LINE	RESURFACING	\$2,500,000	WILLIAMSON		2	2020-2024
Roadway <u>Miles</u> 3.75	Information Roughness(IF GOOD	RI) Rutting AADT 0.13 9,389	Truck Pct NHS 12.9 Y						
ILL 13		MIDDLE FORK SALINE F HARRISBURG	RIVER 1.6 MI E OF	BRIDGE REPLACEMENT	\$1,800,000	SALINE		2	2020-2024
					Structure Information ADT Truck P 3,650 23		NHS Y	Rati 4	
ILL 13		ILL 1 TO KENTUCKY ST SHAWNEETOWN Miles = 8.96	ATE LINE IN OLD	RESURFACING	\$2,800,000	GALLATIN		4	2020-2024
Roadway <u>Miles</u> 8.96	Information Roughness(IF GOOD	RI) Rutting AADT 0.12 3,370	Truck Pct NHS 29.4 Y						
ILL 14		1 MI E OF ILL 37 IN BEN	TON	CULVERT REPLACEMENT	\$300,000	FRANKLIN		1 :	2020-2024
ILL 14		OLD ILL 14 W CONNECT CONNECTOR Miles = 1.84 PRESERVATION PROJE		RESURFACING	\$600,000	PERRY		1 :	2020-2024
Roadway <u>Miles</u> 1.84	Information Roughness(IF ACCEPTABLI		Truck Pct NHS 14.8 N						

				MYP Years
Route/Street	Location	Improvements	Est. Cost County	Past Current
ILL 14	N COURT ST TO GLEN ST IN BENTON Miles = 1.13	RESURFACING	\$800,000 FRANKLIN	4 2020-2024
Roadway InformationMilesRoughness1.03ACCEPTAE0.10ACCEPTAE	BLE 0.06 9,724 10.1 Y			
ILL 14	5.8 MI E OF BENTON	CULVERT REPLACEMENT	\$100,000 FRANKLIN	2 2020-2024
ILL 14	BEAR CREEK 0.5 MI W OF MCLEANSBORO	BRIDGE REPLACEMENT	\$600,000 HAMILTON	1 2020-2024
			Structure InformationAADTTruck PctStr Number4,000100330004	NHS Rating N 4
ILL 14	CROSSVILLE TO INDIANA STATE LINE Miles = 7.05	RESURFACING	\$2,000,000 WHITE	9 2020-2024
Roadway InformationMilesRoughness7.05ACCEPTAE				
ILL 15	ELK HORN CREEK 4.4 MI E OF WASHINGTON CO LINE	BRIDGE REPLACEMENT	\$800,000 JEFFERSON	6 2020-2024
			Structure InformationADTTruck PctStr Number2,800210410020	NHS Rating N 3

					MYP Years
Route/Street	Location	Improvements	Est. Cost	County	Past Current
ILL 34	DRAINAGE DITCH 5.5 MI E OF ILL 37	CULVERT REPLACEMENT	\$250,000	FRANKLIN	11 2020-2024
ILL 34	1 MI SE OF THOMSONVILLE	CULVERT REPLACEMENT	\$500,000	FRANKLIN	1 2020-2024
			Structure InformationAADTTruck P2,40016		NHS Rating N OTH
ILL 34	LEVEE N OF HARRISBURG TO POPLAR ST IN HARRISBURG Miles = 1.05	RESURFACING	\$750,000	SALINE	4 2020-2024
Roadway Information Miles Roughness 1.05 NOT ACCEP	s(IRI) Rutting AADT Truck Pct NHS TABLE 0.16 4,737 17.3 N				
ILL 34 ILL 145	PANKEY BRANCH 0.5 MI S OF HARRISBURG	BRIDGE REPLACEMENT	\$1,000,000	SALINE	10 2020-2024
			Structure InformationAADTTruck P5,85015		NHS Rating N 3
ILL 34	POPE CO LINE TO ILL 146 Miles = 7.66	RESURFACING	\$2,300,000	HARDIN	3 2020-2024
Roadway InformationMilesRoughness7.66ACCEPTA					
ILL 34	1.7 MI S OF HEROD	BRIDGE REPAIR BRIDGE JOINT REPAIR	\$250,000	HARDIN	2 2020-2024

				MYP Years
Route/Street	Location	Improvements	Est. Cost County	Past Current
ILL 34	0.7 MI S OF POPE CO LINE	CULVERT REPLACEMENT	\$150,000 HARDIN	1 2020-2024
ILL 34	3.2 MI S OF HEROD	BRIDGE REPAIR BRIDGE JOINT REPAIR PIER REPAIR	\$250,000 HARDIN	2 2020-2024
ILL 34	DITCH 4.2 MI N OF ILL 146	CULVERT REPLACEMENT	\$250,000 HARDIN	6 2020-2024
ILL 34	1.5 MI N OF ILL 146	CULVERT REPLACEMENT	\$150,000 HARDIN	1 2020-2024
ILL 37	2.5 MI S OF DIX	CULVERT REPLACEMENT	\$150,000 JEFFERSON	1 2020-2024
ILL 37	STREAM 1.5 MI S OF ILL 148	BRIDGE REPLACEMENT	\$650,000 JEFFERSON	2 2020-2024
			Structure InformationAADTTruck PctStr NumberNi6,00090410031Y	<u>HS Rating</u> ′ 4
ILL 37	STREAM 5.2 MI S OF ILL 148	BRIDGE REPLACEMENT	\$650,000 JEFFERSON	8 2020-2024
			Structure InformationAADTTruck PctStr NumberNi4,000100410035Ni	H <u>S Rating</u> I 4

				MYP Years
Route/Street	Location	Improvements	Est. Cost County	Past Current
ILL 37	STREAM AT NCL OF INA	BRIDGE REPLACEMENT	\$600,000 JEFFERSON	12 2019
				H <u>S Rating</u> N 5
ILL 37 ILL 14 Roadway Information <u>Miles Roughn</u> 0.76 NOT ACC	ness(IRI) Rutting AADT Truck Pct NHS	RESURFACING	\$350,000 FRANKLIN	1 2020-2024
ILL 127	N OF DEER RUN RD TO ILL 154 IN PINCKNEYVILLE Miles = 3.57	RESURFACING	\$1,200,000 PERRY	2 2020-2024
Roadway Information	ness(IRI) Rutting AADT Truck Pct NHS			
ILL 127	OPOSSUM CREEK 1 MI N OF PINCKNEYVILLE	BRIDGE REPLACEMENT	\$900,000 PERRY	1 2020-2024
			Structure InformationAADTTruck PctStr NumberN4,400180730021N	H <u>S Rating</u> ′ 5
ILL 141	CANE CREEK TRIB 0.3 MI E OF ILL 1	BRIDGE REPLACEMENT	\$1,000,000 WHITE GALLATIN	13 2019
				HS Rating I 4

													MY	P Years
Rou	te/Street		Loca	tion			Improvements		Est. C	ost	Count	у	Past	Current
ILL 142		5.5 MI N OF N	MCLEANSB	ORO		·	CULVERT REPLACEMENT	Γ	\$20	0,000	HAMILTON		1	2020-2024
ILL 142		ILL 14 IN MCI Miles = 13.57		O TO SALI	NE CO LINE		RESURFACING		\$3,80	0,000	HAMILTON		4	2020-2024
Roadwa Miles 13.57	y Information Roughness(I ACCEPTABI		AADT 2,299	Truck Pct 13.1	NHS N									
ILL 142		0.1 MI N OF M	MAIN ST IN	BROUGHT	ON		CULVERT REPLACEMENT	г	\$10	0,000	HAMILTON		2	2020-2024
ILL 142		INDIAN CREE	EK 3 MI N O	F ELDORA	DO		BRIDGE REPLACEMENT		\$80	0,000	SALINE		13	2020-2024
									Structure In AADT 2,050	nformation Truck Pct 15	Str Number 0830032	NHS N	Rat	ing 1
ILL 142		1.4 MI SE OF	ELDORAD	0			CULVERT REPLACEMENT	г	\$15	0,000	SALINE		1	2020-2024
ILL 142		3 MI S OF EL Miles = 2.76	DORADO T	O WCL OF	EQUALITY		RESURFACING		\$90		GALLATIN SALINE		2	2020-2024
Roadwa <u>Miles</u> 1.23 0.84 0.69	y Information Roughness(I NOT ACCEPTA ACCEPTABI NOT ACCEPTA	BLE 0.20 E 0.14	AADT 2,292 2,454 1,200	Truck Pct 28.4 32.1 2.1	NHS N N N									

					MYP Years
Route/Street	Location	Improvements	Est. Cost	County	Past Current
ILL 145	ILL 34 TO POPE CO LINE Miles = 3.39	RESURFACING	\$900,000 SAL	INE	3 2020-2024
Roadway InformationMilesRoughness3.39GOOD	s(IRI) Rutting AADT Truck Pct NHS				
ILL 145	BAY CREEK 2.3 MI S OF ILL 146	BRIDGE REPLACEMENT	\$3,000,000 POF	PE	8 2020-2024
			Structure InformationAADTTruck Pct1,95014	Str Number NHS 0760024 N	<u>8 Rating</u> 4
ILL 146	MISSISSIPPI RIVER AT CAPE GIRARDEAU	BRIDGE REPAIR BRIDGE DECK SEALING BRIDGE JOINT REPAIR	\$1,000,000 ALE	XANDER	2 2020-2024
	MISSOURI LEAD AGENCY; ILLINOIS' SHARE OF THE COST.				
ILL 146	2 MI E OF ILL 3	BRIDGE REPAIR	\$100,000 UNI	ON	1 2020-2024
ILL 146	UNION CO LINE TO E OF ILL 37 Miles = 4.29	RESURFACING	\$1,500,000 JOH	INSON	4 2020-2024
Roadway InformationMilesRoughness4.29ACCEPTA	s(IRI) Rutting AADT Truck Pct NHS				
ILL 146	0.1 MI E OF US 45	BRIDGE REPLACEMENT	\$1,000,000 JOH	INSON	2 2020-2024
			Structure Information ADT Truck Pct 6.900 8	Str Number NHS 0440053 N	S Rating 2
			0,300 0	0440033 N	2

						Ν	IYP Years
Route	/Street	Location	Improvements	Est. Cost	County	Pa	st Current
ILL 146		W OF INDUSTRIAL DR TO I-24 RAMPS (SB) IN VIENNA Miles = 0.55	WIDENING & RESURFACING BI-DIRECT LEFT TURN LANE	\$2,500,000	JOHNSON	4	2020-2024
Roadway Miles 0.55	Information Roughness(IF ACCEPTABL						
ILL 146		0.9 MI E OF I-24	CULVERT REPLACEMENT	\$250,000	JOHNSON	2	2020-2024
ILL 146		LUSK CREEK 0.1 MI N OF GOLCONDA	BRIDGE REPLACEMENT	\$4,000,000	POPE	1	2020-2024
				Structure Information AADT Truck 1 2,450 17	Pct Str Number	NHS I	Rating 4
ILL 148		0.5 MI N OF ILL 14 N OF CHRISTOPHER	CULVERT REPLACEMENT	\$150,000	FRANKLIN	2	2020-2024
ILL 148		MAPLE ST IN ZEIGLER TO 0.8 MI S OF WILLIAMSON CO LINE Miles = 2.82	RESURFACING	\$900,000	FRANKLIN WILLIAMSON	3	2020-2024
	Information	I) Rutting AADT Truck Pct NHS					
<u>Miles</u> 2.07	Roughness(IF ACCEPTABL	Rutting AADT Truck Pct NHS E 0.09 4,645 3.8 Y					
0.75	ACCEPTABL						
ILL 148		COLLEGE ST IN ENERGY TO I-24 (VARIOUS CULVERTS)	CULVERT REPAIR	\$150,000	WILLIAMSON	1	2020-2024

						MY	P Years
Route/Street	Location	Improvements	Est. Cost	County		Past	Current
ILL 148	WOLF CREEK 1 MI N OF I-57	BRIDGE REPLACEMENT	\$2,000,000	WILLIAMSON		4	2020-2024
			Structure Information	Pct Str Number	NHS N		ting 4
ILL 149	22ND ST TO ILL 13/127 IN MURPHYSBORO Miles = 1.32	RESURFACING	\$750,000	JACKSON		4	2020-2024
	t ion Iness(IRI) Rutting AADT Truck Pct NHS PTABLE 0.15 10,820 7.5 Y						
ILL 149	2.8 MI E OF ILL 13/127 IN MURPHYSBORO	CULVERT REPLACEMENT	\$250,000	JACKSON		2	2020-2024
ILL 149	ILL 148 IN ZEIGLER TO 0.2 MI W OF ORIENT RD W OF WEST FRANKFORT Miles = 5.08	RESURFACING	\$1,400,000	FRANKLIN		4	2020-2024
Roadway InformatMilesRough5.08ACCE	t ion Iness(IRI) Rutting AADT Truck Pct NHS PTABLE 0.12 3,616 10.6 Y						
ILL 149	2 MI W OF I-57 W OF WEST FRANKFORT	CULVERT REPLACEMENT	\$200,000	FRANKLIN		3	2020-2024
ILL 149 MAIN ST	I-57 TO ILL 37 IN WEST FRANKFORT Miles = 0.74	WIDENING & RESURFACING	\$5,500,000	FRANKLIN		3	2020-2024
	tion iness(IRI) Rutting AADT Truck Pct NHS CEPTABLE 0.21 12,773 7.8 N						

				MYP Years
Route/Street	Location	Improvements	Est. Cost County	Past Current
ILL 149 MAIN ST	I-57 TO ILL 37 IN WEST FRANKFORT	LAND ACQUISITION	\$1,000,000 FRANKLIN	1 2020-2024
ILL 149 MAIN ST	I-57 TO ILL 37 IN WEST FRANKFORT	UTILITY ADJUSTMENT	\$1,800,000 FRANKLIN	3 2020-2024
ILL 166	SUGAR CREEK AT ECL OF CREAL SPRINGS	BRIDGE REPLACEMENT	\$850,000 WILLIAMSON	8 2020-2024
			Structure InformationADTTruck PctStr Number1,30081000031	NHS Rating N 5
ILL 242	STREAM 3.5 MI N OF MCLEANSBORO	CULVERT REPLACEMENT	\$250,000 HAMILTON	14 2020-2024
			Structure InformationADTTruck PctStr Number1,750100332000	NHS Rating N OTH
BLUEGRASS LN	SPRING CREEK 6.7 MI N OF ILL 3 (OFF ILL 151)	BRIDGE REPLACEMENT BRIDGE APPROACH ROADWAY	\$500,000 JACKSON	14 2020-2024
	SCHEDULING CONTINGENT UPON FUTURE NEGOTIATIC	NS WITH LOCAL AGENCY FOR TRANSFER OF JU	URISDICTION.	
			Structure InformationAADTTruck PctStr Number2580390046	NHS Rating N 3
CHESTNUT ST	OVER ILL 127 AT ALTO PASS	BRIDGE REPLACEMENT	\$1,200,000 UNION	4 2020-2024
			Structure InformationADTTruck PctStr Number500120910047	NHS Rating N 4

					MYP Years
Route/Street	Location	Improvements	Est. Cost	County	Past Current
FEAZEL ST	STREAM S OF US 45 INT	BRIDGE REPLACEMENT	\$900,000 SALI	NE	16 2020-2024
	SCHEDULING CONTINGENT UPON FUTURE NEGOTIATIC	NS WITH LOCAL AGENCY FOR TRANSFER	OF JURISDICTION.		
				Str Number NH	
			850 2	0830042 N	4
HERRIN RD	0.5 MI W OF PUMPKIN PATCH RD TO 0.1 MI W OF PROSPERITY AVE IN JOHNSTON CITY Miles = 1.64	RESURFACING	\$500,000 WILL	LIAMSON	4 2020-2024
	t ion Iness(IRI) Rutting AADT Truck Pct NHS PTABLE 0.18 6,390 7.2 N				
MAIN ST GORHAM RD	LAKE ST TO ILL 3 IN GORHAM Miles = 1.55	RESURFACING	\$550,000 JACł	KSON	4 2020-2024
	t ion Iness(IRI) Rutting AADT Truck Pct NHS PTABLE 0.29 350 0.0 N				
N 14TH ST	AVA RD TO POPLAR ST IN MURPHYSBORO Miles = 2.77	RESURFACING	\$800,000 JACł	KSON	4 2020-2024
	t ion Iness(IRI) Rutting AADT Truck Pct NHS PTABLE 0.25 3,435 1.6 N				
OLD ILL 3 / GALE RD	MILLER CREEK 1 MI N OF THEBES	BRIDGE REPLACEMENT	\$1,200,000 ALE>	XANDER	3 2020-2024
				Str Number NH	
			175 7	0020010 N	4

					MY	'P Years	
Route/Street	Location	Improvements	Est. Cost	County	Past	t Current	
OLD US 51	NORTH ST IN PULASKI	CULVERT REPLACEMENT	\$100,000	PULASKI	2	2020-2024	
PRIVATE ENT	SPRING CREEK 0.8 MI S OF ILL 4 (OFF ILL 151)	BRIDGE REPLACEMENT	\$150,000	JACKSON	3	2020-2024	
VARIOUS	STRUCTURE PRESERVATION	BRIDGE JOINT REPAIR	\$500,000	HAMILTON JEFFERSON ALEXANDER	1	2019	
VARIOUS	STRUCTURE PRESERVATION	BRIDGE JOINT REPAIR	\$3,750,000	DISTRICT-WIDE	1	2020-2024	
VARIOUS	BRIDGE DECK SEALING	BRIDGE DECK SEALING	\$250,000	DISTRICT-WIDE	3	2019	
	PRESERVATION PROJECT						
VARIOUS	SMALL CULVERT BELOW LEGAL LOADS	BRIDGE REPAIR	\$200,000	DISTRICT-WIDE	1	2019	
VARIOUS	BRIDGE ENGINEERING	PRELIMINARY ENGINEERING	\$1,200,000	DISTRICT-WIDE	2	2019	
VARIOUS	BRIDGE ENGINEERING	PRELIMINARY ENGINEERING	\$600,000	DISTRICT-WIDE	1	2020-2024	
VARIOUS	PRE-LAND ACQUISITION ACTIVITY	PRE-ACQUISITION ACTIVITY	\$75,000	DISTRICT-WIDE	4	2019	

					M	YP Years
Route/Street	Location	Improvements	Est. Cost	County	Pas	t Current
VARIOUS	PRE-LAND ACQUISITION ACTIVITY	PRE-ACQUISITION ACTIVITY	\$375,000	DISTRICT-WIDE	4	2020-2024
VARIOUS	POST-LAND ACQUISITION ACTIVITY	POST-ACQUISITION ACTIVITY	\$100,000	DISTRICT-WIDE	4	2019
VARIOUS	POST-LAND ACQUISITION ACTIVITY	POST-ACQUISITION ACTIVITY	\$500,000	DISTRICT-WIDE	4	2020-2024
VARIOUS	MISCELLANEOUS LAND ACQUISITION	LAND ACQUISITION	\$100,000	DISTRICT-WIDE	4	2019
VARIOUS	MISCELLANEOUS LAND ACQUISITION	LAND ACQUISITION	\$500,000	DISTRICT-WIDE	4	2020-2024
VARIOUS	RIGHT-OF-WAY SURVEYS	P.E. SURVEYS (ROW)	\$1,000,000	DISTRICT-WIDE	4	2020-2024
VARIOUS	ON-CALL ENGINEERING	PRELIMINARY ENGINEERING	\$200,000	DISTRICT-WIDE	4	2019
VARIOUS	ON-CALL ENGINEERING	PRELIMINARY ENGINEERING	\$1,000,000	DISTRICT-WIDE	4	2020-2024
VARIOUS	DISTRICT MISCELLANEOUS	MISCELLANEOUS PROJECTS	\$500,000	DISTRICT-WIDE	4	2019
VARIOUS	DISTRICT MISCELLANEOUS	MISCELLANEOUS PROJECTS	\$2,500,000	DISTRICT-WIDE	4	2020-2024

					M	P Years
Route/Street	Location	Improvements	Est. Cost	County	Pas	t Current
VARIOUS	DISTRICTWIDE GUARDRAIL HIT & RUN	GUARDRAIL	\$100,000	DISTRICT-WIDE	4	2019
VARIOUS	DISTRICTWIDE GUARDRAIL HIT & RUN	GUARDRAIL	\$500,000	DISTRICT-WIDE	4	2020-2024
VARIOUS	MISCELLANEOUS UTILITY ADJUSTMENTS	UTILITY ADJUSTMENT	\$100,000	DISTRICT-WIDE	4	2019
VARIOUS	MISCELLANEOUS UTILITY ADJUSTMENTS	UTILITY ADJUSTMENT	\$500,000	DISTRICT-WIDE	4	2020-2024
VARIOUS	ADA IMPROVEMENTS	ADA IMPROVEMENTS	\$150,000	DISTRICT-WIDE	3	2019
VARIOUS	ADA IMPROVEMENTS	ADA IMPROVEMENTS	\$750,000	DISTRICT-WIDE	3	2020-2024
VARIOUS	HIGHWAY SAFETY IMPROVEMENT PROGRAM PROJECTS	SAFETY IMPROVEMENTS	\$3,971,000	DISTRICT-WIDE	6	2019
VARIOUS	HIGHWAY SAFETY IMPROVEMENT PROGRAM PROJECTS	SAFETY IMPROVEMENTS	\$20,395,000	DISTRICT-WIDE	5	2020-2024
VARIOUS	CHANGE ORDER RESERVE	CHANGE ORDERS	\$634,000	DISTRICT-WIDE	1	2019
VARIOUS	PAVEMENT PRESERVATION	RESURFACING	\$3,750,000	DISTRICT-WIDE	1	2020-2024

DISTRICT 9

FY 2019-2022

PROPOSED LOCAL PROJECTS

					M	P Years
Route/Street	Location	Improvements	Est. Cost	County	Pas	t Current
12TH ST	CATHERINE ST TO PULLEN RD Miles = 0.55	RECONSTRUCTION	\$1,000,000	MASSAC	9	2020-2024
12TH ST	CATHERINE ST TO PULLEN RD	CONSTRUCTION ENGINEERING	\$60,000	MASSAC	6	2020-2024
1450 E	650 N RD TO ILL 141 Miles = 3.50	RESURFACING	\$1,000,000	WHITE	3	2019
1450 E	650 N RD TO ILL 141	CONSTRUCTION ENGINEERING	\$12,000	WHITE	3	2019
1450 E	CARMI ECL TO 1300 N RD Miles = 2.59	RESURFACING	\$1,000,000	WHITE	1	2020-2024
1450 E	CARMI ECL TO 1300 N RD	CONSTRUCTION ENGINEERING	\$12,000	WHITE	1	2020-2024
500 N RD	AT UNNAMED CREEK 2.5 MI SW OF NORRIS CITY	CULVERT REPLACEMENT	\$250,000	WHITE	3	2019
500 N RD	AT UNNAMED CREEK 2.5 MI SW OF NORRIS CITY	CONSTRUCTION ENGINEERING	\$8,000	WHITE	3	2019
AVA RD	ILL 4 TO S OF FRANCIS LN Miles = 5.49	RESURFACING	\$1,250,000	JACKSON	3	2019
AVA RD	ILL 4 TO S OF FRANCIS LN	CONSTRUCTION ENGINEERING	\$16,000	JACKSON	3	2019

					M	YP Years
Route/Street	Location	Improvements	Est. Cost	County	Pas	t Current
CH 4 PORTLAND RD	AT UNNAMED STREAM 2 MI NW OF JOPPA	BRIDGE REPLACEMENT	\$200,000	MASSAC	2	2020-2024
CH 5 DENEAL RD	AT UNNAMED CREEK 3 MI E OF MITCHELLSVILLE	BRIDGE REPLACEMENT	\$200,000	SALINE	4	2019
CH 5 GRAND CHAIN RD	CH 4 N JCT TO CH 4 S JCT Miles = 1.90	RESURFACING	\$425,000	MASSAC	2	2019
CH 5 LOG CABIN RD	E ADAMS RD TO E INA RD Miles = 2.08	RESURFACING	\$600,000	JEFFERSON	7	2019
CH 5 LOG CABIN RD	E ADAMS RD TO E INA RD	CONSTRUCTION ENGINEERING	\$4,000	JEFFERSON	5	2019
CH 6 750 E RD	800 N RD TO DALE RD Miles = 2.50	RESURFACING	\$700,000	HAMILTON	7	2020-2024
CH 6 750 E RD	800 N RD TO DALE RD	CONSTRUCTION ENGINEERING	\$16,000	HAMILTON	3	2020-2024
CH 7 CH 3 THIRD ST 100 E	THIRD ST / 100 E RD (CH 7): ILL 142 TO TR 117; CH 3: CH 10 TO TR 646 Miles = 6.04	BIT SURFACE TREATMENT-A1	\$400,000	HAMILTON	4	2019
CH 7 CH 3 THIRD ST 100 E	THIRD ST / 100 E RD (CH 7): ILL 142 TO TR 117; CH 3: CH 10 TO TR 646	CONSTRUCTION ENGINEERING	\$8,000	HAMILTON	4	2019

				MYP Yea		
Location	Improvements	Est. Cost	County	Pas	t Current	
GIANT CITY RD: GRASSY RD TO S CHURCH RD; S CHURCH RD: GIANT CITY RD TO 0.2 MI W Miles = 3.90	RESURFACING	\$800,000	JACKSON	3	2020-2024	
GIANT CITY RD: GRASSY RD TO S CHURCH RD; S CHURCH RD: GIANT CITY RD TO 0.2 MI W	CONSTRUCTION ENGINEERING	\$12,000	JACKSON	3	2020-2024	
STONEFORT RD TO E BOUNDARY RD Miles = 4.48	RESURFACING	\$900,000	WILLIAMSON	2	2020-2024	
STONEFORT RD TO E BOUNDARY RD	CONSTRUCTION ENGINEERING	\$12,000	WILLIAMSON	2	2020-2024	
JOHNSTON CITY ECL TO PAULTON RD Miles = 8.17	RESURFACING	\$700,000	WILLIAMSON	3	2019	
JOHNSTON CITY ECL TO PAULTON RD	CONSTRUCTION ENGINEERING	\$12,000	WILLIAMSON	3	2019	
US 51 RAMPS (NB) TO RICHVIEW RD Miles = 2.74	RESURFACING	\$550,000	JEFFERSON	1	2020-2024	
US 51 RAMPS (NB) TO RICHVIEW RD	CONSTRUCTION ENGINEERING	\$4,000	JEFFERSON	1	2020-2024	
OVER ICG RR IN BELLE RIVE	BRIDGE REPLACEMENT	\$219,000	JEFFERSON	5	2020-2024	
	GIANT CITY RD: GRASSY RD TO S CHURCH RD; S CHURCH RD: GIANT CITY RD TO 0.2 MI W Miles = 3.90 GIANT CITY RD: GRASSY RD TO S CHURCH RD; S CHURCH RD: GIANT CITY RD TO 0.2 MI W STONEFORT RD TO E BOUNDARY RD Miles = 4.48 STONEFORT RD TO E BOUNDARY RD JOHNSTON CITY ECL TO PAULTON RD Miles = 8.17 JOHNSTON CITY ECL TO PAULTON RD US 51 RAMPS (NB) TO RICHVIEW RD Miles = 2.74 US 51 RAMPS (NB) TO RICHVIEW RD	GIANT CITY RD: GRASSY RD TO S CHURCH RD; S CHURCH RD: GIANT CITY RD TO 0.2 MI W Miles = 3.90 RESURFACING GIANT CITY RD: GRASSY RD TO S CHURCH RD; S CHURCH RD: GIANT CITY RD TO 0.2 MI W CONSTRUCTION ENGINEERING STONEFORT RD TO E BOUNDARY RD Miles = 4.48 RESURFACING STONEFORT RD TO E BOUNDARY RD CONSTRUCTION ENGINEERING JOHNSTON CITY ECL TO PAULTON RD Miles = 8.17 RESURFACING JOHNSTON CITY ECL TO PAULTON RD CONSTRUCTION ENGINEERING US 51 RAMPS (NB) TO RICHVIEW RD Miles = 2.74 RESURFACING	GIANT CITY RD: GRASSY RD TO S CHURCH RD; S CHURCH RD: GIANT CITY RD TO 0.2 MI W Miles = 3.90RESURFACING\$800,000GIANT CITY RD GRASSY RD TO S CHURCH RD; S CHURCH RD: GIANT CITY RD TO 0.2 MI WCONSTRUCTION ENGINEERING\$12,000STONEFORT RD TO E BOUNDARY RD Miles = 4.48RESURFACING\$900,000STONEFORT RD TO E BOUNDARY RD Miles = 4.48CONSTRUCTION ENGINEERING\$12,000JOHNSTON CITY ECL TO PAULTON RD Miles = 8.17CONSTRUCTION ENGINEERING\$12,000JOHNSTON CITY ECL TO PAULTON RD Miles = 2.74CONSTRUCTION ENGINEERING\$12,000US 51 RAMPS (NB) TO RICHVIEW RD Miles = 2.74RESURFACING\$550,000US 51 RAMPS (NB) TO RICHVIEW RDCONSTRUCTION ENGINEERING\$4,000	GIANT CITY RD: GRASSY RD TO S CHURCH RD; S CHURCH RD: GIANT CITY RD TO 0.2 MI W RESURFACING \$800,000 JACKSON GIANT CITY RD: GRASSY RD TO S CHURCH RD; S CHURCH RD: GIANT CITY RD TO 0.2 MI W CONSTRUCTION ENGINEERING \$12,000 JACKSON GIANT CITY RD: GRASSY RD TO S CHURCH RD; S CHURCH RD: GIANT CITY RD TO 0.2 MI W CONSTRUCTION ENGINEERING \$12,000 JACKSON STONEFORT RD TO E BOUNDARY RD RESURFACING \$900,000 WILLIAMSON STONEFORT RD TO E BOUNDARY RD CONSTRUCTION ENGINEERING \$12,000 WILLIAMSON JOHNSTON CITY ECL TO PAULTON RD RESURFACING \$700,000 WILLIAMSON JOHNSTON CITY ECL TO PAULTON RD RESURFACING \$700,000 WILLIAMSON US 51 RAMPS (NB) TO RICHVIEW RD RESURFACING \$500,000 JEFFERSON US 51 RAMPS (NB) TO RICHVIEW RD CONSTRUCTION ENGINEERING \$4,000 JEFFERSON	LocationImprovementsEst. CostCountyPastGIANT CITY RD: GRASSY RD TO S CHURCH RD; S CHURCH RD: GIANT CITY RD TO 0.2 MI W Miles = 3.90RESURFACING\$8900.000JACKSON3GIANT CITY RD: GRASSY RD TO S CHURCH RD; S CHURCH RD: GIANT CITY RD TO 0.2 MI WCONSTRUCTION ENGINEERING\$12,000JACKSON3GIANT CITY RD: GRASSY RD TO S CHURCH RD; S CHURCH RD: GIANT CITY RD TO 0.2 MI WCONSTRUCTION ENGINEERING\$12,000JACKSON3STONEFORT RD TO E BOUNDARY RD Miles = 4.48RESURFACING\$900.000WILLIAMSON2STONEFORT RD TO E BOUNDARY RD Miles = 4.48CONSTRUCTION ENGINEERING\$12,000WILLIAMSON2JOHNSTON CITY ECL TO PAULTON RD Miles = 8.17RESURFACING\$700.000WILLIAMSON3JOHNSTON CITY ECL TO PAULTON RD Miles = 8.17CONSTRUCTION ENGINEERING\$12,000WILLIAMSON3JOHNSTON CITY ECL TO PAULTON RD Miles = 8.17RESURFACING\$12,000WILLIAMSON3JOHNSTON CITY ECL TO PAULTON RD Miles = 8.17CONSTRUCTION ENGINEERING\$12,000WILLIAMSON3JOHNSTON CITY ECL TO PAULTON RD Miles = 2.74RESURFACING\$550,000JEFFERSON1US 51 RAMPS (NB) TO RICHVIEW RD Miles = 2.74CONSTRUCTION ENGINEERING\$4,000JEFFERSON1	

					M	P Years
Route/Street	Location	Improvements	Est. Cost	County	Pas	t Current
E GRAND AVE	AT LEWIS LN IN CARBONDALE	INTERSECTION IMPROVEMENT	\$350,000	JACKSON	4	2019
E GRAND AVE	AT LEWIS LN IN CARBONDALE	CONSTRUCTION ENGINEERING	\$20,000	JACKSON	4	2019
E GRAND AVE	S JACKSON ST TO HURRICANE RD	P.E. (PHASE II)	\$64,000	WILLIAMSON	1	2019
E GRAND AVE	S JACKSON ST TO HURRICANE RD	CURB AND GUTTER	\$740,000	WILLIAMSON	1	2020-2024
E GRAND AVE	S JACKSON ST TO HURRICANE RD	CONSTRUCTION ENGINEERING	\$52,000	WILLIAMSON	1	2020-2024
E RICHVIEW RD	AT PIERCE CREEK 3 MI SE OF BOYD	BRIDGE REPLACEMENT	\$500,000	JEFFERSON	6	2019
ELDORADO BLACKTOP	AT N FORK SALINE RIVER 1.8 MI W OF ILL 1	P.E. (PHASE II)	\$250,000	GALLATIN	1	2019
ELDORADO BLACKTOP	AT N FORK SALINE RIVER 1.8 MI W OF ILL 1	BRIDGE REPLACEMENT	\$2,523,000	GALLATIN	3	2020-2024
	ILLINOIS MAJOR BRIDGE PROGRAM LOCAL PROJECT; C	ONTINGENT UPON LOCAL AGENCY PROVIDING MA	ATCHING FUNDS.			
ELDORADO BLACKTOP	AT N FORK SALINE RIVER 1.8 MI W OF ILL 1	CONSTRUCTION ENGINEERING	\$139,000	GALLATIN	3	2020-2024
	ILLINOIS MAJOR BRIDGE PROGRAM LOCAL PROJECT; C	ONTINGENT UPON LOCAL AGENCY PROVIDING MA	ATCHING FUNDS.			

					M	YP Years
Route/Street	Location	Improvements	Est. Cost	County	Pas	st Current
ELKVILLE RD	ILL 127 TO ELKVILLE WCL Miles = 5.04	RESURFACING	\$600,000	JACKSON	1	2020-2024
ELKVILLE RD	ILL 127 TO ELKVILLE WCL	CONSTRUCTION ENGINEERING	\$8,000	JACKSON	1	2020-2024
FOREST RD	AT LITTLE EAGLE CREEK 8 MI W OF ILL 1	P.E. (PHASE II)	\$24,000	SALINE GALLATIN	1	2020-2024
FOREST RD	AT LITTLE EAGLE CREEK 8 MI W OF ILL 1	BRIDGE REHABILITATION	\$360,000	SALINE GALLATIN	1	2020-2024
GOREVILLE RD	US 57 RAMP (SB) TO ILL 37 Miles = 3.45	RESURFACING	\$1,200,000	JOHNSON	1	2020-2024
GRAND AVE DIVISION ST	GRAND AVE: OAK ST TO WALNUT ST; DIVISION ST: JERSEY ST TO VINE ST Miles = 0.32	RECONSTRUCTION	\$659,000	WILLIAMSON	4	2019
GRAND AVE DIVISION ST	GRAND AVE: OAK ST TO WALNUT ST; DIVISION ST: JERSEY ST TO VINE ST	CONSTRUCTION ENGINEERING	\$48,000	WILLIAMSON	4	2019
GRAPEVINE TRAIL	0.6 MI E OF MOSEBY RD TO SEXTON CREEK Miles = 3.89	RESURFACING	\$1,000,000	ALEXANDER	3	2019
GRAPEVINE TRAIL	0.6 MI E OF MOSEBY RD TO SEXTON CREEK	CONSTRUCTION ENGINEERING	\$20,000	ALEXANDER	3	2019
GRASSY RD	AT LITTLE WOLF CREEK 0.2 MI W OF ILL 148	BRIDGE REPLACEMENT	\$500,000	WILLIAMSON	2	2020-2024

					M	YP Years
Route/Street	Location	Improvements	Est. Cost	County	Pas	t Current
GRASSY RD	AT LITTLE WOLF CREEK 0.2 MI W OF ILL 148	CONSTRUCTION ENGINEERING	\$24,000	WILLIAMSON	2	2020-2024
HARCO RD	OVER AMAX HAUL RD 0.7 MI N OF ILL 13	P.E. (PHASE II)	\$32,000	SALINE	1	2019
HARCO RD	OVER AMAX HAUL RD 0.7 MI N OF ILL 13	BRIDGE REHABILITATION	\$800,000	SALINE	1	2020-2024
MAIN ST	AT CARBON ST	INTERSECTION IMPROVEMENT	\$125,000	WILLIAMSON	1	2019
MAIN ST	AT CARBON ST	CONSTRUCTION ENGINEERING	\$12,000	WILLIAMSON	1	2019
N 7TH ST	0.4 MI S OF INDUSTRIAL PARK RD TO ILLINOIS AVE	LAND ACQUISITION	\$200,000	JACKSON	1	2019
N 7TH ST	0.4 MI S OF INDUSTRIAL PARK RD TO ILLINOIS AVE Miles = 0.68	RESURFACING	\$1,500,000	JACKSON	2	2020-2024
N 7TH ST	0.4 MI S OF INDUSTRIAL PARK RD TO ILLINOIS AVE	CONSTRUCTION ENGINEERING	\$80,000	JACKSON	2	2020-2024
N BREHM LN	I-64 RAMPS (EB) TO ILL 142 Miles = 2.77	RESURFACING	\$425,000	JEFFERSON	1	2019
N BREHM LN	I-64 RAMPS (EB) TO ILL 142	CONSTRUCTION ENGINEERING	\$4,000	JEFFERSON	1	2019

					MY	P Years
Route/Street	Location	Improvements	Est. Cost	County	Past	Current
N HORRELL AVE ST LOUIS ST	N HORRELL AVE: 9TH ST TO FRANKFORT RD; ST LOUIS ST: N HORRELL AVE TO ILL 149 Miles = 0.76	WIDENING & RESURFACING	\$1,500,000	FRANKLIN	1	2020-2024
N WOODLAWN LN CENTRAL ST	S OF YALE RD TO N MAIN ST Miles = 1.89	RESURFACING	\$500,000	JEFFERSON	6	2020-2024
NASH RD	AT BIG CREEK TRIB 4 MI SE OF ANNA	BRIDGE REPLACEMENT	\$200,000	UNION	1	2020-2024
NASH RD	AT BIG CREEK TRIB 4 MI SE OF ANNA	CONSTRUCTION ENGINEERING	\$8,000	UNION	1	2020-2024
NASH RD	AT BIG CREEK 3 MI SE OF ANNA	BRIDGE REPLACEMENT	\$250,000	UNION	5	2019
NASH RD	AT BIG CREEK 3 MI SE OF ANNA	CONSTRUCTION ENGINEERING	\$8,000	UNION	5	2019
NEW COLUMBIA RD	JOHNSON CO LINE TO TEAGUE HILL RD Miles = 2.05	RESURFACING	\$375,000	MASSAC	1	2020-2024
PITTSBURG RD	FOWLER SCHOOL RD TO GABBY RD Miles = 1.63	RESURFACING	\$350,000	WILLIAMSON	1	2020-2024
PITTSBURG RD	FOWLER SCHOOL RD TO GABBY RD	CONSTRUCTION ENGINEERING	\$8,000	WILLIAMSON	1	2020-2024
PYATT-CUTLER RD	AT LITTLE GALUM CREEK 4 MI W OF ILL 13	BRIDGE REPLACEMENT	\$375,000	PERRY	1	2019

					MYP Years		
Route/Street	Location	Improvements	Est. Cost	County	Pas	t Current	
PYATT-CUTLER RD	UNION SCHOOL RD TO ILL 13/127 Miles = 6.75	RESURFACING	\$500,000	PERRY	5	2020-2024	
PYATT-CUTLER RD	UNION SCHOOL RD TO ILL 13/127	CONSTRUCTION ENGINEERING	\$8,000	PERRY	5	2020-2024	
PYATT-CUTLER RD	ILL 4 TO UNION SCHOOL RD Miles = 6.25	RESURFACING	\$750,000	PERRY	5	2020-2024	
PYATT-CUTLER RD	ILL 4 TO UNION SCHOOL RD	CONSTRUCTION ENGINEERING	\$8,000	PERRY	5	2020-2024	
REND CITY RD	REND LAKE DAM RD TO ILL 14 Miles = 2.95	RESURFACING	\$400,000	FRANKLIN	9	2020-2024	
REND CITY RD	REND LAKE DAM RD TO ILL 14	CONSTRUCTION ENGINEERING	\$8,000	FRANKLIN	5	2020-2024	
RIDGWAY / NEW HAVEN RD	JACKSON / NEW HOPE RD TO SHAWNEETOWN / NEW HAVEN RD	P.E. (PHASE II)	\$32,000	GALLATIN	1	2019	
RIDGWAY / NEW HAVEN RD	JACKSON / NEW HOPE RD TO SHAWNEETOWN / NEW HAVEN RD Miles = 3.01	RESURFACING	\$500,000	GALLATIN	1	2020-2024	
RIDGWAY / NEW HAVEN RD	JACKSON / NEW HOPE RD TO SHAWNEETOWN / NEW HAVEN RD	CONSTRUCTION ENGINEERING	\$16,000	GALLATIN	1	2020-2024	
S OAKLAND AVE	ILL 13 (WALNUT ST) TO CHAUTAUQUA ST IN CARBONDALE	LAND ACQUISITION	\$75,000	JACKSON	4	2019	

					MY	'P Years
Route/Street	Location	Improvements	Est. Cost	County	Pas	t Current
S OAKLAND AVE	ILL 13 (WALNUT ST) TO CHAUTAUQUA ST IN CARBONDALE Miles = 0.61	RECONSTRUCTION	\$1,200,000	JACKSON	4	2020-2024
S OAKLAND AVE	ILL 13 (WALNUT ST) TO CHAUTAUQUA ST IN CARBONDALE	CONSTRUCTION ENGINEERING	\$48,000	JACKSON	3	2020-2024
S THOMPSONVILLE RD MAIN ST	ILL 34 TO WILLIAMSON CO LINE Miles = 3.74	RESURFACING	\$900,000	FRANKLIN	1	2020-2024
S THOMPSONVILLE RD MAIN ST	ILL 34 TO WILLIAMSON CO LINE	CONSTRUCTION ENGINEERING	\$8,000	FRANKLIN	1	2020-2024
SHAWNEETOWN / NEW HAVEN RD	AT N FORK CYPRESS CREEK 4.3 MI N OF ILL 13	BRIDGE REPLACEMENT	\$500,000	GALLATIN	3	2019
SHAWNEETOWN / NEW HAVEN RD	AT N FORK CYPRESS CREEK 4.3 MI N OF ILL 13	CONSTRUCTION ENGINEERING	\$32,000	GALLATIN	3	2019
SPARKLE RD	OVER ICG RR 2 MI N OF BLUFORD	BRIDGE REPLACEMENT	\$650,000	JEFFERSON	3	2020-2024
SPARKLE RD	OVER ICG RR 2 MI N OF BLUFORD	CONSTRUCTION ENGINEERING	\$14,000	JEFFERSON	3	2020-2024
SYCAMORE ST EXT	MAIN ST TO RAMADA LN Miles = 0.23	RECONSTRUCTION	\$1,600,000	JACKSON	4	2020-2024
SYCAMORE ST EXT	MAIN ST TO RAMADA LN	CONSTRUCTION ENGINEERING	\$128,000	JACKSON	4	2020-2024

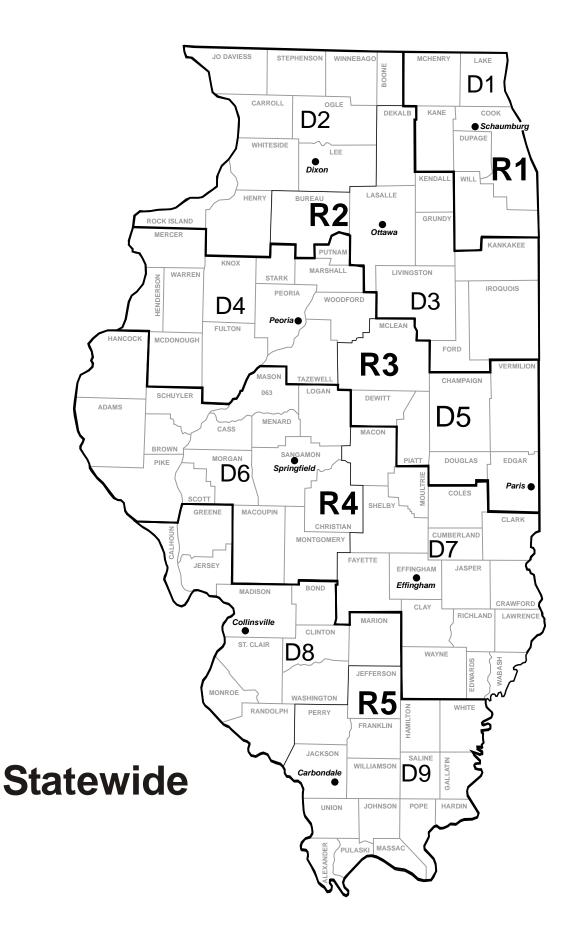
					M	P Years
Route/Street	Location	Improvements	Est. Cost	County	Pas	t Current
THE HILL AVE	AT N CARBON ST	LAND ACQUISITION	\$132,000	WILLIAMSON	2	2020-2024
THE HILL AVE	AT N CARBON ST	INTERSECTION IMPROVEMENT	\$800,000	WILLIAMSON	2	2020-2024
THE HILL AVE	AT N CARBON ST	CONSTRUCTION ENGINEERING	\$103,000	WILLIAMSON	2	2020-2024
TICK RIDGE RD	ILL 37 TO E OF RIVERVIEW RD Miles = 4.41	RESURFACING	\$800,000	PULASKI	3	2020-2024
TICK RIDGE RD	ILL 37 TO E OF RIVERVIEW RD	CONSTRUCTION ENGINEERING	\$10,000	PULASKI	3	2020-2024
TICK RIDGE RD	AT POST CREEK CUT-OFF 4 MI E OF GRAND CHAIN	P.E. (PHASE II)	\$250,000	PULASKI	1	2019
TICK RIDGE RD	AT POST CREEK CUT-OFF 4 MI E OF GRAND CHAIN	BRIDGE REPLACEMENT	\$2,831,000	PULASKI	2	2020-2024
	ILLINOIS MAJOR BRIDGE PROGRAM LOCAL PROJECT; CON	TINGENT UPON LOCAL AGENCY PROVIDING M	ATCHING FUNDS.			
TICK RIDGE RD	AT POST CREEK CUT-OFF 4 MI E OF GRAND CHAIN	CONSTRUCTION ENGINEERING	\$283,000	PULASKI	2	2020-2024
	ILLINOIS MAJOR BRIDGE PROGRAM LOCAL PROJECT; CON	TINGENT UPON LOCAL AGENCY PROVIDING M	ATCHING FUNDS.			
TICK RIDGE RD	POST CREEK CUT-OFF TO MASSAC CO LINE Miles = 1.91	RESURFACING	\$600,000	PULASKI	1	2020-2024

					M	P Years
Route/Street	Location	Improvements	Est. Cost	County	Pas	t Current
TICK RIDGE RD	POST CREEK CUT-OFF TO MASSAC CO LINE	CONSTRUCTION ENGINEERING	\$8,000	PULASKI	1	2020-2024
TOLLE LN	MILLER LAKE LN TO FAIRFIELD RD Miles = 3.33	RESURFACING	\$925,000	JEFFERSON	9	2020-2024
TOLLE LN	MILLER LAKE LN TO FAIRFIELD RD	CONSTRUCTION ENGINEERING	\$4,000	JEFFERSON	3	2020-2024
TOWN CREEK RD	ILL 3 TO 0.1 MI SW OF GRIMSBY RD Miles = 1.50	RESURFACING	\$350,000	JACKSON	2	2020-2024
TOWN CREEK RD	ILL 3 TO 0.1 MI SW OF GRIMSBY RD	CONSTRUCTION ENGINEERING	\$4,000	JACKSON	2	2020-2024
TR 25 HARRIS CREEK RD	AT HARRIS CREEK 1.5 MI SE OF CADIZ	BRIDGE REPLACEMENT	\$150,000	HARDIN	1	2020-2024
TR 25 HARRIS CREEK RD	AT HARRIS CREEK 1.5 MI SE OF CADIZ	CONSTRUCTION ENGINEERING	\$8,000	HARDIN	1	2020-2024
TR 112 MILLER RD	AT MILL CREEK TRIB 2.5 MI NE OF MILL CREEK	BRIDGE REPLACEMENT	\$200,000	UNION	4	2020-2024
TR 112 MILLER RD	AT MILL CREEK TRIB 2.5 MI NE OF MILL CREEK	CONSTRUCTION ENGINEERING	\$8,000	UNION	4	2020-2024
TR 116 BAUER RD	AT DUTCH CREEK 1.2 MI SE OF JONESBORO	BRIDGE REPLACEMENT	\$200,000	UNION	1	2019

Location CH CREEK 1.2 MI SE OF JONESBORO KILN CREEK 3 MI NW OF CARMI	Improvements CONSTRUCTION ENGINEERING BRIDGE REPLACEMENT	Est. Cost \$8,000 \$350,000	County UNION	Pas 1	t Current 2019
				1	2019
KILN CREEK 3 MI NW OF CARMI	BRIDGE REPLACEMENT	\$350,000			
		·	WHITE	3	2020-2024
KILN CREEK 3 MI NW OF CARMI	CONSTRUCTION ENGINEERING	\$8,000	WHITE	3	2020-2024
/DY CREEK 1 MI NW OF ENFIELD	BRIDGE REPLACEMENT	\$225,000	WHITE	2	2020-2024
/DY CREEK 1 MI NW OF ENFIELD	CONSTRUCTION ENGINEERING	\$8,000	WHITE	2	2020-2024
INAGE DITCH 2.5 MI E OF BURNT PRAIRIE	BRIDGE REPLACEMENT	\$180,000	WHITE	3	2020-2024
INAGE DITCH 2.5 MI E OF BURNT PRAIRIE	CONSTRUCTION ENGINEERING	\$8,000	WHITE	3	2020-2024
AMED CREEK 1 MI W OF EPWORTH	BRIDGE REPLACEMENT	\$200,000	WHITE	8	2019
AMED CREEK 1 MI W OF EPWORTH	CONSTRUCTION ENGINEERING	\$8,000	WHITE	8	2019
AN CREEK TRIB 2 MI NW OF ELDORADO	BRIDGE REPLACEMENT	\$150,000	SALINE	3	2020-2024
	IAGE DITCH 2.5 MI E OF BURNT PRAIRIE IAGE DITCH 2.5 MI E OF BURNT PRAIRIE MED CREEK 1 MI W OF EPWORTH MED CREEK 1 MI W OF EPWORTH	IAGE DITCH 2.5 MI E OF BURNT PRAIRIE BRIDGE REPLACEMENT IAGE DITCH 2.5 MI E OF BURNT PRAIRIE CONSTRUCTION ENGINEERING MED CREEK 1 MI W OF EPWORTH BRIDGE REPLACEMENT MED CREEK 1 MI W OF EPWORTH CONSTRUCTION ENGINEERING	IAGE DITCH 2.5 MI E OF BURNT PRAIRIE BRIDGE REPLACEMENT \$180,000 IAGE DITCH 2.5 MI E OF BURNT PRAIRIE CONSTRUCTION ENGINEERING \$8,000 MED CREEK 1 MI W OF EPWORTH BRIDGE REPLACEMENT \$200,000 MED CREEK 1 MI W OF EPWORTH CONSTRUCTION ENGINEERING \$8,000	IAGE DITCH 2.5 MI E OF BURNT PRAIRIE BRIDGE REPLACEMENT \$180,000 WHITE IAGE DITCH 2.5 MI E OF BURNT PRAIRIE CONSTRUCTION ENGINEERING \$8,000 WHITE MED CREEK 1 MI W OF EPWORTH BRIDGE REPLACEMENT \$200,000 WHITE MED CREEK 1 MI W OF EPWORTH CONSTRUCTION ENGINEERING \$8,000 WHITE	IAGE DITCH 2.5 MI E OF BURNT PRAIRIE BRIDGE REPLACEMENT \$180,000 WHITE 3 IAGE DITCH 2.5 MI E OF BURNT PRAIRIE CONSTRUCTION ENGINEERING \$8,000 WHITE 3 MED CREEK 1 MI W OF EPWORTH BRIDGE REPLACEMENT \$200,000 WHITE 8 MED CREEK 1 MI W OF EPWORTH CONSTRUCTION ENGINEERING \$8,000 WHITE 8

					MY	'P Years
Route/Street	Location	Improvements	Est. Cost	County	Past	t Current
TR 311 E LIBERTY RD	AT AUXIER CREEK 2.5 MI SW OF BLUFORD	BRIDGE REPLACEMENT	\$300,000	JEFFERSON	2	2020-2024
TR 380 1750 E RD	AT CROOKED CREEK 0.5 MI N OF GARNERVILLE	BRIDGE REPLACEMENT	\$240,000	WHITE	5	2020-2024
TR 380 1750 E RD	AT CROOKED CREEK 0.5 MI N OF GARNERVILLE	CONSTRUCTION ENGINEERING	\$8,000	WHITE	5	2020-2024
TR 412A 2000 E RD	AT FRENCH CREEK 1 MI N OF CALVIN	BRIDGE REPLACEMENT	\$400,000	WHITE	6	2019
TR 412A 2000 E RD	AT FRENCH CREEK 1 MI N OF CALVIN	CONSTRUCTION ENGINEERING	\$8,000	WHITE	6	2019
TUNNEL HILL RD	ILL 37 TO PARRISH RIDGE RD Miles = 2.86	RESURFACING	\$1,000,000	JOHNSON	3	2020-2024
VARIOUS	NEW ERA RD TO OAKLAND AVE	BIKEWAY	\$114,000	JACKSON	1	2019
W ST LOUIS ST N WALNUT ST	W ST LOUIS ST: GRANT ST TO MILL ST; N WALNUT ST: 0.1 MI N OF LAUREL ST TO KASKASKIA ST Miles = 0.64	RESURFACING	\$400,000	PERRY	10	2020-2024
W ST LOUIS ST N WALNUT ST	W ST LOUIS ST: GRANT ST TO MILL ST; N WALNUT ST: 0.1 MI N OF LAUREL ST TO KASKASKIA ST	CONSTRUCTION ENGINEERING	\$8,000	PERRY	10	2020-2024
WALNUT GROVE RD	US 45 TO ILL 145 Miles = 5.21	RESURFACING	\$1,000,000	SALINE	6	2020-2024

					MYI	P Years
Route/Street	Location	Improvements	Est. Cost	County	Past	Current
WALNUT GROVE RD	US 45 TO ILL 145	CONSTRUCTION ENGINEERING	\$32,000	SALINE	6	2020-2024
WILDERNESS RETREAT RD	AT UNNAMED CREEK 2.5 MI W OF MILL CREEK	BRIDGE REPLACEMENT	\$200,000	UNION	14	2020-2024
WILDERNESS RETREAT RD	AT UNNAMED CREEK 2.5 MI W OF MILL CREEK	CONSTRUCTION ENGINEERING	\$8,000	UNION	14	2020-2024
WRIGHTS CROSSING RD	AT UNNAMED STREAM 0.5 MI N OF COBDEN	BRIDGE REPLACEMENT	\$200,000	UNION	7	2020-2024
WRIGHTS CROSSING RD	AT UNNAMED STREAM 0.5 MI N OF COBDEN	CONSTRUCTION ENGINEERING	\$8,000	UNION	4	2020-2024



TRANSPORTATION PROGRAM SUMMARY ILLINOIS DEPARTMENT OF TRANSPORTATION STATEWIDE LINE ITEMS FOR HIGHWAY PROJECTS

The <u>FY 2019-2024 Proposed Highway Improvement Program</u> includes \$730 million for Statewide Line Item projects. These budget line items are used to reserve funds for types of work for which the need is anticipated but exact locations or other details are not known in program development. In some cases, actual projects are identified for these line items during the course of the current fiscal year. In other cases, the funds are reserved in the later years of the program for projects to be identified in subsequent programs. A complete list is included, but as examples, the statewide projects provide funding for:

- Work zone and highway safety
- Traffic control improvements
- Bridge maintenance activities
- Roadway-related improvements that are performed by non-state forces
- Emergency road and bridge repairs
- Federally mandated training programs and support services
- Economic Development Program
- Environmental studies
- Engineering for miscellaneous work statewide
- Railroad crossing safety projects
- Local Truck Access Route Program (TARP)
- Illinois Transportation Enhancement Program
- Safe Routes to School Program

					MY	P Years
Route/Street	Location	Improvements	Est. Cost	County	Past	Current
VARIOUS	BRIDGE PAINTING	BRIDGE PAINTING	\$15,000,000	STATE-WIDE	3	2019
VARIOUS	BRIDGE PAINTING	BRIDGE PAINTING	\$28,000,000	STATE-WIDE	2	2020-2024
VARIOUS	MAJOR BRIDGE PREVENTIVE MAINTENANCE PROGRAM	BRIDGE REPAIR	\$10,000,000	STATE-WIDE	3	2019
VARIOUS	MAJOR BRIDGE PREVENTIVE MAINTENANCE PROGRAM	BRIDGE REPAIR	\$15,000,000	STATE-WIDE	2	2020-2024
VARIOUS	LAND ACQUISITION VARIOUS CONSULTING TASKS	P.E. PROJECT MANAGERS	\$350,000	STATE-WIDE	2	2019
VARIOUS	LAND ACQUISITION VARIOUS CONSULTING TASKS	P.E. PROJECT MANAGERS	\$350,000	STATE-WIDE	2	2020-2024
VARIOUS	WEIGH STATIONS	WEIGH STATION REPAIRS	\$1,212,000	STATE-WIDE	3	2019
VARIOUS	WEIGH STATIONS	WEIGH STATION REPAIRS	\$2,424,000	STATE-WIDE	3	2020-2024
VARIOUS	REST AREA IMPROVEMENTS & RENOVATIONS	REST AREA IMPROVEMENT	\$3,425,000	STATE-WIDE	3	2019
VARIOUS	REST AREA IMPROVEMENTS & RENOVATIONS	REST AREA IMPROVEMENT	\$6,850,000	STATE-WIDE	2	2020-2024

					MY	P Years
Route/Street	Location	Improvements	Est. Cost	County	Past	Current
VARIOUS	HIGHWAY SAFETY IMPROVEMENT PROGRAM PROJECTS	SAFETY IMPROVEMENTS	\$20,000,000	STATE-WIDE	3	2019
VARIOUS	HIGHWAY SAFETY IMPROVEMENT PROGRAM PROJECTS	SAFETY IMPROVEMENTS	\$35,000,000	STATE-WIDE	2	2020-2024
VARIOUS	HIGHWAY SAFETY ENGINEERING	P.E. (PHASE I)	\$2,000,000	STATE-WIDE	3	2019
VARIOUS	HIGHWAY SAFETY ENGINEERING	P.E. (PHASE I)	\$4,000,000	STATE-WIDE	2	2020-2024
VARIOUS	HIGHWAY-RAILROAD CROSSINGS (STATE)	RR CROSSING IMPROVEMENT	\$4,392,000	STATE-WIDE	3	2019
VARIOUS	HIGHWAY-RAILROAD CROSSINGS (STATE)	RR CROSSING IMPROVEMENT	\$8,784,000	STATE-WIDE	2	2020-2024
VARIOUS	HIGHWAY-RAILROAD CROSSING SURFACE IMPROVEMENTS (STATE)	RR CROSSING IMPROVEMENT	\$1,125,000	STATE-WIDE	3	2019
VARIOUS	HIGHWAY-RAILROAD CROSSING SURFACE IMPROVEMENTS (STATE)	RR CROSSING IMPROVEMENT	\$2,250,000	STATE-WIDE	2	2020-2024
VARIOUS	UNDERWATER DIVING	P.E. (PHASE I)	\$600,000	STATE-WIDE	2	2020-2024
VARIOUS	ILLINOIS BROADBAND CONNECTIONS PROGRAM	MISCELLANEOUS	\$700,000	STATE-WIDE	3	2019

					MY	'P Years
Route/Street	Location	Improvements	Est. Cost	County	Pas	t Current
VARIOUS	ILLINOIS BROADBAND CONNECTIONS PROGRAM	MISCELLANEOUS	\$1,400,000	STATE-WIDE	2	2020-2024
VARIOUS	FREEWAY SIGN MAINTENANCE	SIGN MAINTENANCE	\$3,400,000	STATE-WIDE	3	2019
VARIOUS	FREEWAY SIGN MAINTENANCE	SIGN MAINTENANCE	\$6,800,000	STATE-WIDE	2	2020-2024
VARIOUS	PAVEMENT MARKING	PAVEMENT MARKING	\$10,000,000	STATE-WIDE	3	2019
VARIOUS	PAVEMENT MARKING	PAVEMENT MARKING	\$20,000,000	STATE-WIDE	2	2020-2024
VARIOUS	RAISED PAVEMENT MARKERS	RAISED PAVEMENT MARKERS	\$3,375,000	STATE-WIDE	3	2019
VARIOUS	RAISED PAVEMENT MARKERS	RAISED PAVEMENT MARKERS	\$6,750,000	STATE-WIDE	2	2020-2024
VARIOUS	DOWNSTATE SIGNAL COORDINATION & TIMING	PRELIMINARY ENGINEERING	\$450,000	STATE-WIDE	3	2019
VARIOUS	DOWNSTATE SIGNAL COORDINATION & TIMING	PRELIMINARY ENGINEERING	\$900,000	STATE-WIDE	2	2020-2024
VARIOUS	GUARDRAIL DELINEATION MAINTENANCE	GUARDRAIL	\$150,000	STATE-WIDE	3	2019

					MY	'P Years
Route/Street	Location	Improvements	Est. Cost	County	Pas	t Current
VARIOUS	GUARDRAIL DELINEATION MAINTENANCE	GUARDRAIL	\$300,000	STATE-WIDE	2	2020-2024
VARIOUS	MISCELLANEOUS TRAFFIC CONTROL	MISC TRAFFIC CONTROL	\$350,000	STATE-WIDE	3	2019
VARIOUS	MISCELLANEOUS TRAFFIC CONTROL	MISC TRAFFIC CONTROL	\$700,000	STATE-WIDE	2	2020-2024
VARIOUS	WORK ZONE SAFETY (STATE POLICE HIREBACK)	MISC TRAFFIC CONTROL	\$2,800,000	STATE-WIDE	3	2019
VARIOUS	WORK ZONE SAFETY (STATE POLICE HIREBACK)	MISC TRAFFIC CONTROL	\$5,600,000	STATE-WIDE	2	2020-2024
VARIOUS	SIGN TRUSS INSPECTION	PRELIMINARY ENGINEERING	\$500,000	STATE-WIDE	3	2019
VARIOUS	SIGN TRUSS INSPECTION	PRELIMINARY ENGINEERING	\$1,000,000	STATE-WIDE	2	2020-2024
VARIOUS	SIGN TRUSS REPLACEMENT & REPAIR	MISCELLANEOUS	\$2,900,000	STATE-WIDE	3	2019
VARIOUS	SIGN TRUSS REPLACEMENT & REPAIR	MISCELLANEOUS	\$5,800,000	STATE-WIDE	2	2020-2024
VARIOUS	EMERALD ASH BORER CONTROL	MISCELLANEOUS	\$500,000	STATE-WIDE	3	2019

MYP	Years
Past C	Current
2 20	020-2024
3	2019
2 20	020-2024
3	2019
2 20	020-2024
3	2019
2 20	020-2024
2	2019
1 20	020-2024
3	2019
_	1 20

				M	P Years
Location	Improvements	Est. Cost	County	Pas	t Current
MAINTENANCE OF HIGH TENSION MEDIAN CABLE BARRIER	MEDIAN CABLE	\$1,500,000	STATE-WIDE	2	2020-2024
TRAFFIC SIGNAL MAST ARM REPLACEMENT	TRAF SIGNAL MODERNIZATION	\$1,000,000	STATE-WIDE	2	2019
TRAFFIC SIGNAL MAST ARM REPLACEMENT	TRAF SIGNAL MODERNIZATION	\$2,000,000	STATE-WIDE	2	2020-2024
HIGH MAST LIGHT TOWER REPLACEMENT	LIGHTING	\$1,000,000	STATE-WIDE	2	2019
HIGH MAST LIGHT TOWER REPLACEMENT	LIGHTING	\$2,000,000	STATE-WIDE	2	2020-2024
BIOLOGICAL & AGRICULTURAL SURVEYS	BIOLOGICAL SURVEYS AGRICULTURAL SURVEY	\$1,275,000	STATE-WIDE	3	2019
BIOLOGICAL & AGRICULTURAL SURVEYS	BIOLOGICAL SURVEYS AGRICULTURAL SURVEY	\$2,400,000	STATE-WIDE	2	2020-2024
HOMELAND SECURITY & TRANSPORTATION INFRASTRUCTURE PROTECTION	MISCELLANEOUS	\$625,000	STATE-WIDE	2	2019
HOMELAND SECURITY & TRANSPORTATION INFRASTRUCTURE PROTECTION	MISCELLANEOUS	\$1,250,000	STATE-WIDE	2	2020-2024
ROAD WEATHER INFORMATION SYSTEM (RWIS)	MISCELLANEOUS	\$225,000	STATE-WIDE	2	2019
	MAINTENANCE OF HIGH TENSION MEDIAN CABLE BARRIER TRAFFIC SIGNAL MAST ARM REPLACEMENT TRAFFIC SIGNAL MAST ARM REPLACEMENT HIGH MAST LIGHT TOWER REPLACEMENT HIGH MAST LIGHT TOWER REPLACEMENT BIOLOGICAL & AGRICULTURAL SURVEYS BIOLOGICAL & AGRICULTURAL SURVEYS HOMELAND SECURITY & TRANSPORTATION INFRASTRUCTURE PROTECTION HOMELAND SECURITY & TRANSPORTATION INFRASTRUCTURE PROTECTION	MAINTENANCE OF HIGH TENSION MEDIAN CABLE MEDIAN CABLE BARRIER TRAFFIC SIGNAL MAST ARM REPLACEMENT TRAF SIGNAL MODERNIZATION TRAFFIC SIGNAL MAST ARM REPLACEMENT TRAF SIGNAL MODERNIZATION HIGH MAST LIGHT TOWER REPLACEMENT LIGHTING HIGH MAST LIGHT TOWER REPLACEMENT LIGHTING BIOLOGICAL & AGRICULTURAL SURVEYS BIOLOGICAL SURVEYS HOMELAND SECURITY & TRANSPORTATION MISCELLANEOUS HOMELAND SECURITY & TRANSPORTATION MISCELLANEOUS	MAINTENANCE OF HIGH TENSION MEDIAN CABLEMEDIAN CABLE\$1,500,000BARRIERTRAFFIC SIGNAL MAST ARM REPLACEMENTTRAF SIGNAL MODERNIZATION\$1,000,000TRAFFIC SIGNAL MAST ARM REPLACEMENTTRAF SIGNAL MODERNIZATION\$2,000,000HIGH MAST LIGHT TOWER REPLACEMENTLIGHTING\$1,000,000HIGH MAST LIGHT TOWER REPLACEMENTLIGHTING\$1,000,000BIOLOGICAL & AGRICULTURAL SURVEYSBIOLOGICAL SURVEYS AGRICULTURAL SURVEYS\$1,275,000BIOLOGICAL & AGRICULTURAL SURVEYSBIOLOGICAL SURVEYS AGRICULTURAL SURVEYS\$2,400,000HOMELAND SECURITY & TRANSPORTATION INFRASTRUCTURE PROTECTIONMISCELLANEOUS\$1,250,000	MAINTENANCE OF HIGH TENSION MEDIAN CABLE MEDIAN CABLE \$1,500,000 STATE-WIDE TRAFFIC SIGNAL MAST ARM REPLACEMENT TRAF SIGNAL MODERNIZATION \$1,000,000 STATE-WIDE TRAFFIC SIGNAL MAST ARM REPLACEMENT TRAF SIGNAL MODERNIZATION \$2,000,000 STATE-WIDE HIGH MAST LIGHT TOWER REPLACEMENT LIGHTING \$1,000,000 STATE-WIDE HIGH MAST LIGHT TOWER REPLACEMENT LIGHTING \$1,000,000 STATE-WIDE HIGH MAST LIGHT TOWER REPLACEMENT LIGHTING \$2,000,000 STATE-WIDE BIOLOGICAL & AGRICULTURAL SURVEYS BIOLOGICAL SURVEYS \$1,275,000 STATE-WIDE BIOLOGICAL & AGRICULTURAL SURVEYS BIOLOGICAL SURVEYS \$1,275,000 STATE-WIDE HOMELAND SECURITY & TRANSPORTATION MISCELLANEOUS \$2,400,000 STATE-WIDE HOMELAND SECURITY & TRANSPORTATION MISCELLANEOUS \$1,250,000 STATE-WIDE HOMELAND SECURITY & TRANSPORTATION MISCELLANEOUS \$1,250,000 STATE-WIDE	LocationImprovementsEst. CostCountyPaseMAINTENANCE OF HIGH TENSION MEDIAN CABLEMEDIAN CABLE\$1,500,000STATE-WIDE2TRAFFIC SIGNAL MAST ARM REPLACEMENTTRAF SIGNAL MODERNIZATION\$1,000,000STATE-WIDE2TRAFFIC SIGNAL MAST ARM REPLACEMENTTRAF SIGNAL MODERNIZATION\$2,000,000STATE-WIDE2HIGH MAST LIGHT TOWER REPLACEMENTLIGHTING\$1,000,000STATE-WIDE2HIGH MAST LIGHT TOWER REPLACEMENTLIGHTING\$1,000,000STATE-WIDE2BIOLOGICAL & AGRICULTURAL SURVEYSBIOLOGICAL SURVEYS AGRICULTURAL SURVEY\$1,275,000STATE-WIDE2HOMELAND SECURITY & TRANSPORTATION INFRASTRUCTURE PROTECTIONMISCELLANEOUS\$1,250,000STATE-WIDE2HOMELAND SECURITY & TRANSPORTATION INFRASTRUCTURE PROTECTIONMISCELLANEOUS\$1,250,000STATE-WIDE2

					MY	'P Years
Route/Street	Location	Improvements	Est. Cost	County	Past	t Current
VARIOUS	ROAD WEATHER INFORMATION SYSTEM (RWIS)	MISCELLANEOUS	\$450,000	STATE-WIDE	2	2020-2024
VARIOUS	WEIGH IN MOTION DATA COLLECTION	MISCELLANEOUS	\$450,000	STATE-WIDE	2	2019
VARIOUS	WEIGH IN MOTION DATA COLLECTION	MISCELLANEOUS	\$900,000	STATE-WIDE	2	2020-2024
VARIOUS	ARCHAEOLOGICAL & HISTORICAL SURVEYS	ARCHAEOLOGICAL SURVEY HISTORICAL SURVEY	\$2,550,000	STATE-WIDE	3	2019
VARIOUS	ARCHAEOLOGICAL & HISTORICAL SURVEYS	ARCHAEOLOGICAL SURVEY HISTORICAL SURVEY	\$5,100,000	STATE-WIDE	2	2020-2024
VARIOUS	HAZARDOUS MATERIAL STUDIES (PHASE I)	HAZARDOUS MATERIAL PE	\$2,710,000	STATE-WIDE	3	2019
VARIOUS	HAZARDOUS MATERIAL STUDIES (PHASE I)	HAZARDOUS MATERIAL PE	\$4,066,000	STATE-WIDE	2	2020-2024
VARIOUS	HAZARDOUS MATERIAL SURVEYS (PHASE II)	HAZARDOUS MATERIAL PE	\$4,050,000	STATE-WIDE	3	2019
VARIOUS	HAZARDOUS MATERIAL SURVEYS (PHASE II)	HAZARDOUS MATERIAL PE	\$8,100,000	STATE-WIDE	2	2020-2024
VARIOUS	POLLINATOR HABITAT RESTORATION & PRESERVATION	MISCELLANEOUS	\$500,000	STATE-WIDE	2	2019

					M	YP Years
Route/Street	Location	Improvements	Est. Cost	County	Pas	t Current
VARIOUS	POLLINATOR HABITAT RESTORATION & PRESERVATION	MISCELLANEOUS	\$1,000,000	STATE-WIDE	2	2020-2024
VARIOUS	GEOLOGICAL SURVEY MAP	GEOLOGICAL SURVEY MAP	\$600,000	STATE-WIDE	2	2020-2024
VARIOUS	AERIAL SURVEYS	PRELIMINARY ENGINEERING	\$488,000	STATE-WIDE	3	2019
VARIOUS	AERIAL SURVEYS	PRELIMINARY ENGINEERING	\$976,000	STATE-WIDE	2	2020-2024
VARIOUS	WETLAND SURVEYS	P.E. SURVEYS (PHASE I)	\$1,275,000	STATE-WIDE	3	2019
VARIOUS	WETLAND SURVEYS	P.E. SURVEYS (PHASE I)	\$2,550,000	STATE-WIDE	2	2020-2024
VARIOUS	WETLAND MONITORING	PRELIMINARY ENGINEERING	\$188,000	STATE-WIDE	3	2019
VARIOUS	WETLAND MONITORING	PRELIMINARY ENGINEERING	\$376,000	STATE-WIDE	2	2020-2024
VARIOUS	NOISE ANALYSIS CONSULTANT	PRELIMINARY ENGINEERING	\$75,000	STATE-WIDE	3	2019
VARIOUS	NOISE ANALYSIS CONSULTANT	PRELIMINARY ENGINEERING	\$150,000	STATE-WIDE	2	2020-2024

					MY	P Years
Route/Street	Location	Improvements	Est. Cost	County	Past	Current
VARIOUS	VARIOUS ENGINEERING TASKS IN CENTRAL OFFICE	PRELIMINARY ENGINEERING	\$1,125,000	STATE-WIDE	3	2019
VARIOUS	VARIOUS ENGINEERING TASKS IN CENTRAL OFFICE	PRELIMINARY ENGINEERING	\$2,250,000	STATE-WIDE	2	2020-2024
VARIOUS	EQUAL EMPLOYMENT OPPORTUNITY	TRAINING	\$7,300,000	STATE-WIDE	3	2019
VARIOUS	EQUAL EMPLOYMENT OPPORTUNITY	TRAINING	\$14,600,000	STATE-WIDE	2	2020-2024
VARIOUS	OPERATIONS VARIOUS CONSULTING TASKS	P.E. (CONSULTANT TSL)	\$300,000	VARIOUS	1	2019
VARIOUS	ASBESTOS INSPECTION	HAZARDOUS MATERIAL PE	\$400,000	STATE-WIDE	2	2020-2024
VARIOUS	OPERATIONS VARIOUS CONSULTING TASKS	P.E. (CONSULTANT TSL)	\$600,000	VARIOUS	1	2020-2024
VARIOUS	OUTDOOR ADVERTISING CONTROL CONSULTANT	P.E. PROJECT MANAGERS	\$2,400,000	STATE-WIDE	3	2019
VARIOUS	OUTDOOR ADVERTISING CONTROL CONSULTANT	P.E. PROJECT MANAGERS	\$3,500,000	STATE-WIDE	2	2020-2024
VARIOUS	BRIDGE PAINTING ENGINEERING	PRELIMINARY ENGINEERING CONSTRUCTION ENGINEERING	\$1,800,000	STATE-WIDE	2	2020-2024

					M	'P Years
Route/Street	Location	Improvements	Est. Cost	County	Pas	t Current
VARIOUS	BRIDGE FABRICATION INSPECTION	CONSTRUCTION ENGINEERING	\$500,000	STATE-WIDE	3	2019
VARIOUS	BRIDGE FABRICATION INSPECTION	CONSTRUCTION ENGINEERING	\$1,000,000	STATE-WIDE	2	2020-2024
VARIOUS	BRIDGE PROJECTS MISCELLANEOUS (P.E. II)	P.E. (PHASE II)	\$5,000,000	STATE-WIDE	3	2019
VARIOUS	BRIDGE PROJECTS MISCELLANEOUS (P.E. II)	P.E. (PHASE II)	\$10,000,000	STATE-WIDE	2	2020-2024
VARIOUS	QUALITY REVIEW OF ILL ROADWAY INFORMATION SYSTEM DATA (FORMERLY DEV OF TAMP)	CE QA/MATERIALS TESTING	\$375,000	STATE-WIDE	2	2019
VARIOUS	QUALITY REVIEW OF ILL ROADWAY INFORMATION SYSTEM DATA (FORMERLY DEV OF TAMP)	CE QA/MATERIALS TESTING	\$750,000	STATE-WIDE	2	2020-2024
VARIOUS	ENGINEERING SERVICES FOR BUREAU OF RESEARCH	PRELIMINARY ENGINEERING	\$750,000	STATE-WIDE	3	2019
VARIOUS	ENGINEERING SERVICES FOR BUREAU OF RESEARCH	PRELIMINARY ENGINEERING	\$1,500,000	STATE-WIDE	2	2020-2024
VARIOUS	PAVEMENT TESTING, ENGINEERING EVALUATIONS & PERFORMANCE MONITORING	CE QA/MATERIALS TESTING	\$900,000	STATE-WIDE	3	2019
VARIOUS	PAVEMENT TESTING, ENGINEERING EVALUATIONS & PERFORMANCE MONITORING	CE QA/MATERIALS TESTING	\$1,800,000	STATE-WIDE	2	2020-2024

					MY	P Years
Route/Street	Location	Improvements	Est. Cost	County	Past	Current
VARIOUS	RESERVE FOR EMERGENCIES & OTHER HIGHWAY NEEDS	EMERGENCY RESERVE	\$2,500,000	STATE-WIDE	3	2019
VARIOUS	RESERVE FOR EMERGENCIES & OTHER HIGHWAY NEEDS	EMERGENCY RESERVE	\$5,000,000	STATE-WIDE	2	2020-2024
VARIOUS	CONTRACT MAINTENANCE	CONTRACT MAINTENANCE RESURFACING	\$36,500,000	STATE-WIDE	3	2019
VARIOUS	CONTRACT MAINTENANCE	CONTRACT MAINTENANCE RESURFACING	\$73,000,000	STATE-WIDE	2	2020-2024
VARIOUS	PAVEMENT PRESERVATION	CONTRACT MAINTENANCE RESURFACING	\$7,500,000	STATE-WIDE	3	2019
VARIOUS	PAVEMENT PRESERVATION	CONTRACT MAINTENANCE RESURFACING	\$11,300,000	STATE-WIDE	2	2020-2024
VARIOUS	HIGHWAY SAFETY IMPROVEMENT PROGRAM PROJECTS (LOCAL)	SAFETY IMPROVEMENTS	\$17,658,000	STATE-WIDE	4	2019
VARIOUS	HIGHWAY SAFETY IMPROVEMENT PROGRAM PROJECTS (LOCAL)	SAFETY IMPROVEMENTS	\$35,585,000	STATE-WIDE	3	2020-2024
VARIOUS	ENHANCEMENT PROJECTS (LOCAL)	MISCELLANEOUS PROJECTS	\$31,595,000	STATE-WIDE	4	2019
VARIOUS	ENHANCEMENT PROJECTS (LOCAL)	MISCELLANEOUS PROJECTS	\$61,329,000	STATE-WIDE	3	2020-2024

					MYP Years		
Route/Street	Location	Improvements	Est. Cost	County	Pas	t Current	
VARIOUS	SAFE ROUTES TO SCHOOLS PROGRAM	MISCELLANEOUS	\$3,750,000	STATE-WIDE	4	2019	
VARIOUS	SAFE ROUTES TO SCHOOLS PROGRAM	MISCELLANEOUS	\$7,500,000	STATE-WIDE	3	2020-2024	
VARIOUS	STATE PARK PROJECTS	PAVING	\$5,400,000	STATE-WIDE	4	2019	
VARIOUS	STATE PARK PROJECTS	PAVING	\$4,800,000	STATE-WIDE	3	2020-2024	
VARIOUS	STATE PARK PROJECTS	P.E. (PHASE I) P.E. (PHASE II)	\$600,000	STATE-WIDE	4	2019	
VARIOUS	STATE PARK PROJECTS	P.E. (PHASE I) P.E. (PHASE II)	\$1,200,000	STATE-WIDE	3	2020-2024	
VARIOUS	HIGHWAY-RAILROAD CROSSINGS (LOCAL)	RR CROSSING IMPROVEMENT	\$6,589,000	STATE-WIDE	4	2019	
VARIOUS	HIGHWAY-RAILROAD CROSSINGS (LOCAL)	RR CROSSING IMPROVEMENT	\$13,178,000	STATE-WIDE	3	2020-2024	
VARIOUS	LOCAL TRUCK ACCESS ROUTE PROGRAM (TARP)	MISCELLANEOUS	\$7,000,000	STATE-WIDE	4	2019	
VARIOUS	LOCAL TRUCK ACCESS ROUTE PROGRAM (TARP)	MISCELLANEOUS	\$10,000,000	STATE-WIDE	3	2020-2024	

Route/Street	Location	Improvements	Est. Cost	County	MYP Years		
					Pas	t Current	
VARIOUS	BLR&S MANUAL UPDATE & VARIOUS ENGINEERING TASKS	PRELIMINARY ENGINEERING	\$500,000	STATE-WIDE	4	2019	
VARIOUS	BLR&S MANUAL UPDATE & VARIOUS ENGINEERING TASKS	PRELIMINARY ENGINEERING	\$900,000	STATE-WIDE	3	2020-2024	
VARIOUS	ENVIRONMENTAL SURVEYS FOR LOCAL AGENCIES	P.E. SURVEYS (PHASE I)	\$525,000	STATE-WIDE	4	2019	
VARIOUS	ENVIRONMENTAL SURVEYS FOR LOCAL AGENCIES	P.E. SURVEYS (PHASE I)	\$1,050,000	STATE-WIDE	3	2020-2024	
VARIOUS	ARCHAEOLOGICAL SURVEYS FOR LOCAL AGENCIES	P.E. SURVEYS (PHASE I)	\$1,275,000	STATE-WIDE	4	2019	
VARIOUS	ARCHAEOLOGICAL SURVEYS FOR LOCAL AGENCIES	P.E. SURVEYS (PHASE I)	\$2,550,000	STATE-WIDE	3	2020-2024	
VARIOUS	ECONOMIC DEVELOPMENT PROJECTS (LOCAL)	NEW CONSTRUCTION RECONSTRUCTION	\$15,000,000	STATE-WIDE	4	2019	
VARIOUS	ECONOMIC DEVELOPMENT PROJECTS (LOCAL)	NEW CONSTRUCTION RECONSTRUCTION	\$16,000,000	STATE-WIDE	3	2020-2024	