APPLICATION

for a State-Designated No Discharge Zone

in the City of Annapolis and Anne Arundel County, Maryland

under Clean Water Act §312(f)(3)

5 July 2019

Prepared by:



https://severnriver.org/

Table of Contents

Pref	ace		v
Illus	trative	Letter of Endorsement	vii
Pref	ace		v
1.0	Grea	ater Protection and Enhancement Certification	1
	1.1	Environmental Impact	6
	1.2 1	Nutrient Reduction Credits	8
2.0	Facil	lities Information	9
	2.1	Maps of Sanitary Waste Reception Facilities	9
	2.2	Description of Facility Locations and Types	30
	2.3	Facility Operations	35
		2.3.1 Facility Accessibility	36
		2.3.2 Facility Maintenance Plans	36
	2.4	Facility Draught Requirements	37
	2.5	Facility Waste Treatment Methods	39
3.0	Vess	el Population and Usage Information	42
	3.1	Vessel Population	42
	3.2	Vessel Usage: Recreational and Commercial	44
3.3	Adeo	quate Pump Out Facilities	48
4.0	Othe	er Information	50
	4.1	Public Education Plan	50
		4.1.1 Anne Arundel County	50
		4.1.2 City of Annapolis	50
		4.1.3 Maritime Businesses	51
		4.1.4 Environmental Nonprofits	52
	4.2	Local Discharge Ordinances	53
	4.3	Enforcement Plan	53
		4.3.1 State Enforcement	53
		4.3.2 Annapolis Harbormaster	54
		4.3.3 Pump-Out BMP and TMDL Credit	55

5.0	End Notes	56
	Appendix 2 Vessel Population Data	59
	Appendix 3 Anne Arundel County Council Resolution 31-18	62
	Appendix 4 City of Annapolis Council Resolution 47-18	73

List of Tables

4
13
15
17
19
21
23
25
27
29
34
35
38
41
43
43
43
48
49
57
58
59
60
61

List of Figures and Maps

Figure 1. Lower Western Shore Nitrogen Scores	3
Map 10: Overview Proposed No Discharge Zones and Existing Pump-out Facilities	11
Map 1: Stoney Creek, Rock Creek, and Bodkin Creek Areas	12
Map 2: Upper Magothy and Severn Rivers	14
Map 3: Magothy River, Little Magothy and Whitehall Bay	16
Map 4: Annapolis Area	18
Map 5: South River Area	20
Map 6: South River Area	22
Map 7: West/Rhode/South	24
Map 8: West River Area	26
Map 9: Severn Area	28
Anne Arundel County Septic vs Sewer Service and Pump-out Locations	40

Preface

The Back Creek Conservancy prepared both two previous drafts of this application in response to resolutions calling for no discharge zones by the Annapolis Environmental Commission (November 2014), the Anna Arundel Maritime Industry Advisory Board (December 2016), and the Severn River Commission (January 2017). All three are volunteer citizens advisory bodies with no direct implementation authority.

To initiate the application, the Back Creek Conservancy engaged Tyler Domanski, a 2016 summer intern, to prepare a feasibility study for a no discharge zone application. Based on his report, the Conservancy organized a consultative roundtable at Port Annapolis Marina on 15 December 2016, chaired by Steuart and Hamilton Chaney, which confirmed the feasibility of a no discharge zone application. A follow-up roundtable in July set the format based on EPA guidance and the basic approach as a positive strategy to promote clean boating, with less emphasis on enforcing a new environmental regulation. A final consultative roundtable in November began the drafting of the application.

The Conservancy's 2017 fundraising launched major corporate sponsorship by the Brick Companies Foundation, Herrington Harbour Marinas, and the Eastport Yacht Center. A second round of fundraising, led by William J. Kardash and Charles R. Kreter, fulfilled the initial financial goal.

Research and drafting of the application took place from November 2017 to February 2018, led by David Read Barker along with Lara Mulvaney, GIS Specialist, and Grace B. Stewart, Program Assistant.

In response to concerns among maritime businesses about the economic impact of no discharge zones, the Back Creek Conservancy brought the harbormasters of Newport, RI (Timothy Mills) and Chatham, MA (Stuart Smith) to Annapolis on 7 February 2018. At a public meeting for maritime businesses, hosted by Annapolis Mayor Gavin Buckley and facilitated by Chesapeake Legal Alliance Executive Director Jacqueline Guild, the harbormasters described their positive experiences.

The first draft of this application was circulated for comment on 23 February 2018 with written and oral comments received from several interested parties.

Based on the comments, a revised draft application dated 28 June 2018 was circulated to Anne Arundel County, and the City of Annapolis, resulting in resolution 31-18 by the County Council in support of the application and resolution 47-18 by the City Council expressing the same support.

At the end of 2018, the Back Creek Conservancy consolidated with the Severn River Association, which now includes the establishment of this No Discharge Zone in its mission and carries on the role of applicant for its designation.

A third round of comments has resulted in this draft of 5 July 2019.

DRAFT FOR ILLUSTRATIVE PURPOSES ONLY

Anne Arundel County

City of Annapolis

Letter of Endorsement for Severn River Association's Application for a State-Designated No Discharge Zone Under the Clean Water Act §312(f)(3)

WHEREAS the County Council of Anne Arundel County passed Resolution 31-18 on September 4, 2018 in support of the establishment of a No Discharge Zone, and

WHEREAS the City Council of the City of Annapolis passed Resolution 47-18 in support of the same No Discharge Zone,

we now fully endorse the application of the Severn River Association.

Stuart Pittman
County Executive, Anne Arundel County

Gavin Buckley
Mayor, City of Annapolis

1.0 Greater Protection and Enhancement Certification

Anne Arundel County, Maryland sits on the Coastal Plain that forms the upper western shore of the Chesapeake Bay. The highest elevation in the county is less than 300 feet; the terrain is deeply incised by rivers, bays, and creeks that cumulatively create more than 533 miles of shoreline. This topography has supported a long history of boating, highlighted by the establishment in 1845 of the U.S. Naval Academy in the county seat and state capital, Annapolis, along with active centers of boat-building, fishing, crabbing, and oystering from the earliest settlements into the 1980s. In recent decades, commercial vessels have largely given way to so much recreational boating that Annapolis is well known as "The Nation's Sailing Capital." The Annapolis sailboat and powerboat shows, held annually in October since 1970, are the largest inthe-water boat shows in the United States. The 2017 *Portbook*¹ lists 96 recreational boating businesses in Anne Arundel County; several more support and depend on recreational crabbing and fishing.

Anne Arundel County is bounded on the north by the Patapsco River, on which the Port of Baltimore is located. The county is incised by five significant rivers—the Magothy, Severn, South, Rhode, and West— and by two bays—Whitehall and Herring. A combination of intense suburban development, relatively shallow water depths, and limited tidal range makes these water bodies among the most seriously impaired in the Chesapeake Bay.

This application draws authoritative environmental information about the Chesapeake Bay from three sources: the Maryland Department of the Environment, the Chesapeake Bay Foundation, and the University of Maryland Center for Environmental Science.

The 2016 Integrated Impairment Report⁴ of the Maryland Department of the Environment offers important information on the impairment status within each basin.

Rhode River basin, Cadle Creek, and Bear Neck Creek were impaired by fecal coliform. In the West River basin, fecal coliform, sulfates, and PCB in fish tissue impaired the waterways. Fecal coliform still impaired Parish Creek, specifically.

The South River basin was impaired by fecal coliform, PCB in fish tissue, chlorides, and the lack of a riparian buffer. Specifically, Duvall Creek, Selby Bay, and Ramsey Lake were all impaired by fecal coliform while the Annapolis Landing beach was impaired by *enterococcus*.

The Magothy River showed impairment by fecal coliform, PCB in fish tissue, and chlorides. Specifically, Tar Cove, Deep Creek, and Forked Creek were all impaired by fecal coliform.

While marine sanitation devices (MSDs) lower fecal coliform levels, they do not eliminate this bacteria and fecal coliform remains an issue for many places within each basin. A no discharge zone offers a little help in reducing levels of fecal coliform within these waters. However, no discharge zone designations in Anne Arundel County waters will not be a panacea to reduce fecal coliform levels everywhere since the north shore of the Magothy River, the south shore of the upper Severn River, and the western shore of the West and Rhode rivers are not yet served by county sewerage. Septic systems in various states of functionality possess the possibility of discharging both nutrients and fecal coliform.

Concentrations of PCB in fish tissue remains another common problem for these water bodies, but this contaminant is not related to sewage disposal from boats.

On 30 May 2018, the Chesapeake Bay Foundation released its 2017 Maryland Midpoint Assessment, accessible at www.cbf.org/how-we-save-the-bay/chesapeake.../2017-maryland-midpoint.html. This midpoint assessment sought to determine whether Maryland is on track to meet its 2025 pollution reduction targets. The major finding was that, "Maryland has achieved its overall 2017 goals for phosphorus and sediment, but still falls short in nitrogen reductions. "Nitrogen and phosphorus pollution from urban and suburban areas and nitrogen pollution from septic systems continue to increase."

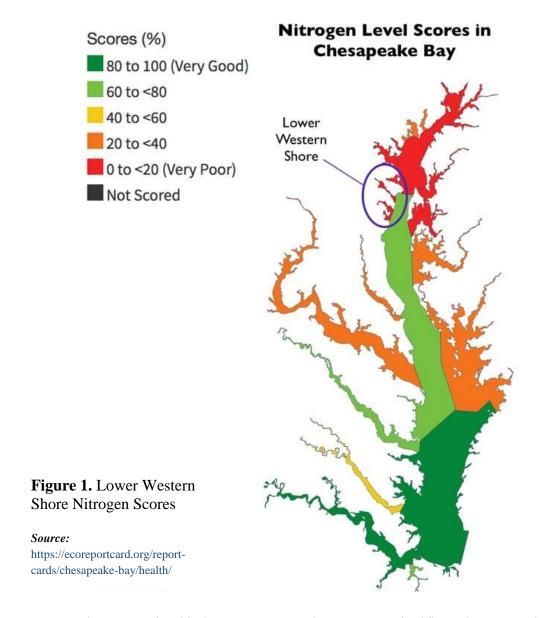
The University of Maryland Center for Environmental Science has developed a sophisticated report card for the health of the Chesapeake Bay, dividing the water body into 12 regions. The "Lower Western Shore" region covers Anne Arundel County and a portion of Calvert County, an area that is nearly identical to the area covered in the application and Herring Bay. The 2017 map of nitrogen levels, reproduced below, shows the Lower Western Shore to be "very poor" and meeting less than 20% of the nitrogen pollution diet's target (Figure 1).

"No Discharge Zones in Maryland's Waters," a 2014 white paper by Donald O'Neill and Donna Morrow at Maryland Department of Natural Resources², is an authoritative survey of this subject.

"Nutrient over-enrichment is the biggest threat to the health of the Chesapeake Bay and Type I MSDs [marine sanitation devices] do little to reduce the amounts of nutrients contained in boat sewage. For this reason, discharges from Type I MSDs can be a problem in sensitive areas of water that are already impacted by other sources of nutrients including poorly flushing areas and areas where vessels tend to congregate." (p.9)

"The biggest threat to the health of the Chesapeake Bay is nutrient overenrichment. Boat sewage, whether treated or not, contains nutrients. Untreated, or improperly treated, boat sewage also contains disease-causing microorganisms (pathogens), such as bacteria, protozoans, and viruses which can cause illness to swimmers and can contaminate

shellfish beds also causing illness. Treated boat sewage may also contain toxic chemicals that can harm marine life." (p. 10)



"Nutrients contained in boat sewage can have a more significant impact on local water quality particularly in areas of water that do not flush well and where boats tend to congregate. Although one discharge from one boat may not add a significant amount of nutrients to the water, the effects of nutrient over-enrichment are cumulative so areas of vessel congregation can be a concern. This is a particular problem in environmentally sensitive areas of water that contain living resources and that may not flush well." (p. 11)

Table 1.1 shows information from the Chesapeake Bay TMDL³ for an approximation of the total amount of pounds of nitrogen allowed for areas within the proposed no discharge zone. Over 1

million pounds of nitrogen can be discharged into these waters. So, how much nitrogen would be reduced if the proposed no discharge zone was in place? The following calculations and assumptions explore this idea.

Table 1.1: Pounds of Nitrogen Allowed Per Year TMDLs³

	Nitrogen (lbs/year)
Magothy	252,398
Severn	428,899
South	249,449
Rhode	52,235
West	37,777
TOTAL	1,020,758

The impaired water quality of Herring Bay prompted an application in 2002 to become the first no discharge zone in Maryland's portion of the Chesapeake Bay. The proponent of that application was a private business: Herrington Harbour marinas—South, in Rose Haven, and North, in Deale. In the 16 years since the no discharge zone has been in place, Herrington Harbour has consistently reported it to be a great success from the viewpoint of boaters' satisfaction with cleaner water and of habitat restoration exemplified by the return of Maryland's iconic species, terrapins and horseshoe crabs, resulting from the no discharge zone and the restoration of shoreline habitats.

The success of the Herring Bay no discharge zone prompted the Chester River Association, a nonprofit organization in Chestertown, Maryland, to prepare an application in 2015 for a no discharge zone designation for the entire Chester River. In part because the river marks the border between Kent and Queen Anne's counties, both county governments had only limited direct involvement in preparing and promoting the no discharge zone application. The Queen Anne's County commissioners, however, did submit a strong letter of support for the application.

This current request is the first no discharge zone application in Maryland to be promoted by government entities: the City of Annapolis and Anne Arundel County. Annapolis is the County seat as well as the state capital. The strategy of the application has been to identify all of the water bodies in the County that fulfill the requirements of adequate pump-out and dump station facilities and to limit the no discharge zones to the "interior" waters of the County and not to extend the proposed no discharge zone boundaries into the main stem of the Chesapeake Bay. These limits arise from two considerations. First, the aim of this no discharge zone application is to focus on the rivers, creeks, and coves where recreational boating is most concentrated and where, it is expected, successful no discharge zones will have the most observable effects. And second, the proposed limits correspond to the areas served by existing environmental nonprofit organizations that are currently active in water and habitat quality monitoring, education, and enforcement.

This strategy results in a no discharge zone application that expands the existing Herring Bay no discharge zone to 13 additional water bodies in Anne Arundel County. Excluded from this proposed no discharge zone are the two inter-jurisdictional rivers that border the county: the Patapsco, on the northern boundary, and the Patuxent, to the west.

These 13 water bodies constitute essentially all of the County's waters but one. The exception is Curtis Creek, off the Patapsco River. Curtis Creek is excluded from this application for two reasons. First, although the southern headwaters and upstream portion of the creek is in Anne Arundel County, the juncture of the creek and the river sits in Baltimore City, a geographic feature that would create inter-jurisdictional complications in managing a no discharge zone there. Second, it is by far the most heavily industrialized creek in Anne Arundel County and has relatively limited recreational boating.

Four no discharge zones are proposed on the Patapsco River, the northern border of Anne Arundel County. Three of these are creeks:

- 1. Stoney Creek, 677 acres
- 2. Rock Creek, 524 acres
- 3. Bodkin Creek, 609 acres

The fourth proposed no discharge zone on the Patapsco includes one marina right on the river:

4. Atlantic Marina Resort, 2 acres

Four complete rivers are proposed:

- 5. Magothy and Little Magothy rivers, 5,879 acres
- 6. Severn River, 7,497 acres
- 7. South River, 5,904 acres
- 8. West and Rhode rivers, 4,370 acres

Finally, four creeks and one bay opening directly onto the Chesapeake Bay are proposed:

- 9. Podickory Creek, 9 acres
- 10. Sandy Point/Mezick Ponds, 47 acres
- 11. Whitehall Bay, 1,599 acres
- 12. Oyster Cove, 34 acres
- 13. Fishing Creek, 228 acres

These 13 proposed water bodies total 27,379 acres, which amounts to approximately an eightfold expansion of the 3,500 acres of the Herring Bay No Discharge Zone initiated in 2002.

1.1 Environmental Impact

An assessment of the potential environmental impact of the proposed no discharge zone in Anne Arundel County should prove useful. Would vessel sewage discharge prohibitions make only a trivial contribution in reducing the nutrient load to the Chesapeake Bay, possibly at great cost to boaters, or might they significantly decrease loads? Exploring this question requires pulling together many numbers and making several assumptions.

From the vessel population estimates given in section 3.0, there are 3,228 boats over 40', 9,072 ranging from 26' to 40', and 10,307 vessels from 16' to 26' used in Anne Arundel County. Let us assume that all of the boats over 26' and half of the vessels between 16' and 26' have some sort of onboard toilet.

$$3,228 + 9,072 + (.5 \times 10,307) = 17,454$$
 boats with toilets

According to a study in 2000 by the Schaefer Center for Public Policy, 88 percent of boats with toilets have holding tanks.

$$17,454 \text{ x } .88 = 15,339 \text{ boats with holding tanks}$$

According to a survey conducted in 2000 by the Schaefer Center for Public Policy, 81 percent of boats in Maryland with holding tanks regularly use pump-outs.

$$15,339 \times .81 = 12,441$$

This percentage leaves 2,918 boats in Anne Arundel County with holding tanks that are not regularly pumped out.

$$15,339 - 12,441 = 2,918$$

No reliable information exists about how these estimated 2,918 holding tanks are used or maintained. Presumably, some of them are seldom or never used at all, and some are discharged overboard.

Turning to vessels with Type I marine sanitation devices, there are two sources of estimates. The Marine Trades Association of Maryland estimates the number of these vessels at 500, which can be taken as a broad approximation.

A better estimate comes from Maryland DNR, which conducted a survey on MSDs with 2018 vessel registrations. Of the first 1,661 survey responses, submitted through 23 March 2018, 15 vessels reported having Type I or II systems; 334 have a Type III holding tank. Assuming that the survey responses are representative of the universe of 21,712 vessels registered in Anne Arundel County, a projected 196 vessels have Type I or II systems.

Using this lower estimate, 2.918 + 196 = 3.114 boats either have holding tanks that are not pumped out at proper facilities or a Type I or II system that does not treat nitrogen or phosphorus.

Next, we must consider the use that the average vessel receives annually. Here, we assume that for most boaters the season begins in April and runs through October, a period of roughly 28 weeks. We assume that each boat makes a trip every other week, that the average trip involves 2.5 people, and that one-quarter of these people use the onboard MSD for "sewage" purposes.

This calculation results in an "annual use factor" for each vessel of $28 \times 0.5 \times 2.5 \times 0.25 = 8.75$

Multiplying the number of vessels by the annual use factor results in a new pair of numbers that might be termed "annual boat use."

```
Holding tanks 2,918 \times 8.75 = 25,533
Type I MSD 196 \times 8.75 = 1,715
```

Let us assume that in a well-functioning no discharge zone, three-fourths of vessel operators with holding tanks who previously discharged directly overboard, and three-fourths of the operators with Type I systems, changed their behavior and used only proper pump-out facilities.

Under this no discharge zone arrangement, the "annual boat use" factor would become

```
Holding tanks 25,533 \times 0.75 = 19,149
Type I MSD 1,715 \times 0.75 = 1,286
```

According to EPA, one person's daily sewage results in 0.095 pounds of N.

Total		511 pounds
Type I MSD	$1,286 \times 0.025 =$	32 pounds
Holding tanks	$19,149 \times 0.025 =$	479 pounds

According to these calculations, therefore, the proposed no discharge zones in Anne Arundel County might be expected to result in an annual reduction approaching a quarter ton of nitrogen—under one-tenth of one percent of the annual TMDL for these waterbodies (1,023,947 pounds in 2016).

Although all of the assumptions behind this estimate of environmental benefit can be challenged, the net result pointing to roughly a quarter-ton reduction of nutrients is probably not too far off the mark.

Is it worth the effort? Anne Arundel County's MS4 permit will not award any TMDL reduction credit to this no discharge zone or anything else that takes place directly in the water. On the other hand, recent County work for best management practices is averaging \$3,500 per pound of nitrogen. While recognizing that investments in terrestrial BMPs are completely different from

those for clean boating, a "permanent" 511 pound nitrogen reduction in the proposed no discharge zones would be worth \$1,788,500 if undertaken on land.

1.2 Nutrient Reduction Credits

While this application was undergoing the first round of public comment during March and April 2018, the Chesapeake Bay Program (CBP) released the report of the Boat Pump-Out Expert Panel. In 2015, the CBP Wastewater Treatment Workgroup was asked to consider Boat Pump-Out Facilities within no discharge zones as a BMP eligible for nutrient reduction credit within the Phase 6.0 Watershed Model. The proposal recommended the reductions be based upon direct monitoring of nitrogen and phosphorus removal at pump-out facilities from Type I and II MSDs, which would be reported to CBP by the jurisdictions on an annual basis. The workgroup identified several regulatory issues that require further evaluation.

The Boat Pump-Out BMP Expert Panel was requested to identify any regulatory constraints associated with providing nutrient reduction credit for Boat Pump-Out from Type I and II MSDs within the Chesapeake Bay watershed and provide a recommendation on whether to credit the practice in the Phase 6.0 Watershed Model given the identified constraints.

The expert panel's report recommends that boat discharges be included as a new source in the Bay water quality model. To acknowledge and incentivize good programs that are in place to reduce nutrient loads from boat discharges, the panel recommends that development of a boat pump-out program be approved as a programmatic BMP.

These recommendations have immediate implications for the education and outreach efforts of the City of Annapolis and Anne Arundel County. Section 4.1, Public Education Plan, further covers this topic.

2.0 Facilities Information

2.1 Maps of Sanitary Waste Reception Facilities

The following pages include an overview map (Map 10) and nine other maps which show the geographic locations of existing pump-out facilities. The facilities open to the public are indicated by a green circle; those that are "private" (only open to slip holders or community residents) are indicated by an orange square. Maps 1 through 9 have accompanying tables that list the marinas depicted. Each table is on the page after its respective map. All of the documented marinas are on at least one of these smaller maps, as well as on the overview map. The maps show only locations of a pump-out facility; they do not indicate if more than one exists at any given location.

Tables A.1.1 and A.1.2 in the appendix provide map codes and contact and location information for marinas with public pump-outs and marinas with private pump-outs respectively. Both tables are organized first by river, from north to south, then by creek alphabetically. The map codes correspond with the information source. If the code is just a number, for example 66, this indicates that Anne Arundel County provided the marina information. The other initials stand for City of Annapolis (COA), Department of Natural Resources (DNR), and Back Creek Conservancy (BCC).

Map 1 shows the four proposed no discharge zones on the Patapsco River (Stoney Creek, Rock Creek, Atlantic Marina Resort, and Bodkin Creek) and the northern portion of the Magothy River.

Map 2 shows the upper Magothy and Severn rivers.

Map 3 shows the southern portion of the Magothy River, including the Little Magothy River, and, directly off the Chesapeake Bay, Podickory Creek, Sandy Point/Mezick Ponds, and Whitehall Bay.

Map 4 shows the City of Annapolis portion of the Severn River and Chesapeake Harbor.

Map 5 shows the upper South River.

Map 6 shows Oyster Creek and Fishing Creek (both directly off the Chesapeake Bay) and the lower South River.

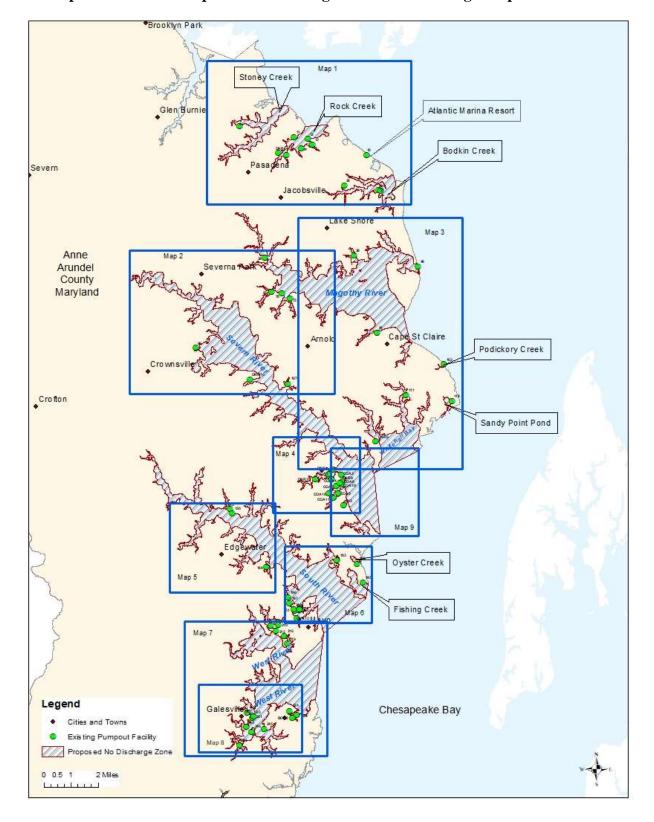
Map 7 shows again the southeastern portion of the South River, the Rhode River, and the outer portion of the West River.

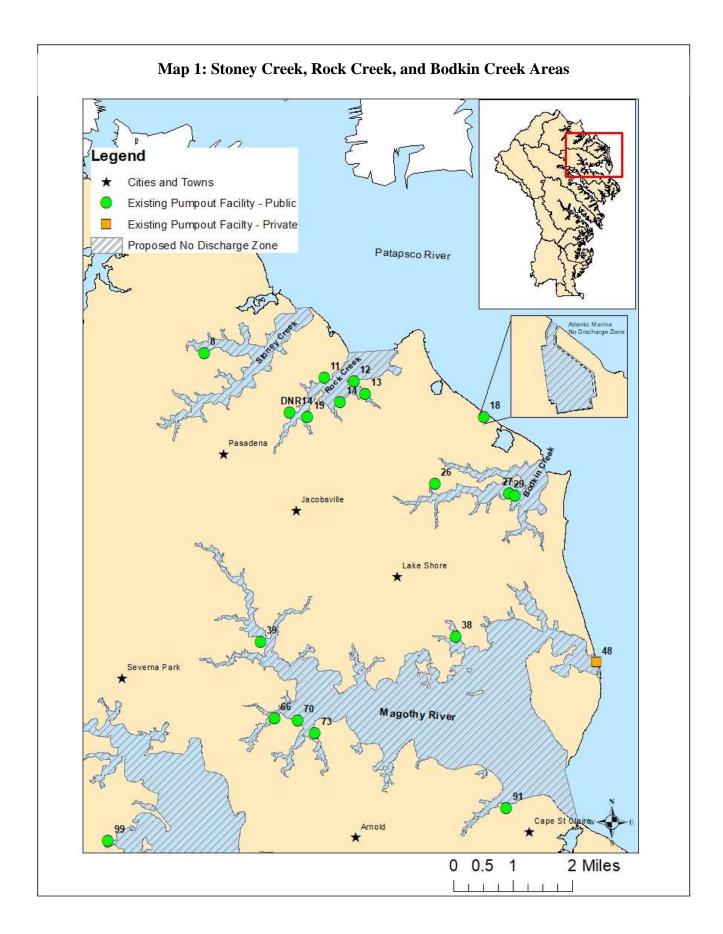
Map 8 shows the West River.

Map 9 shows the outer Severn River.

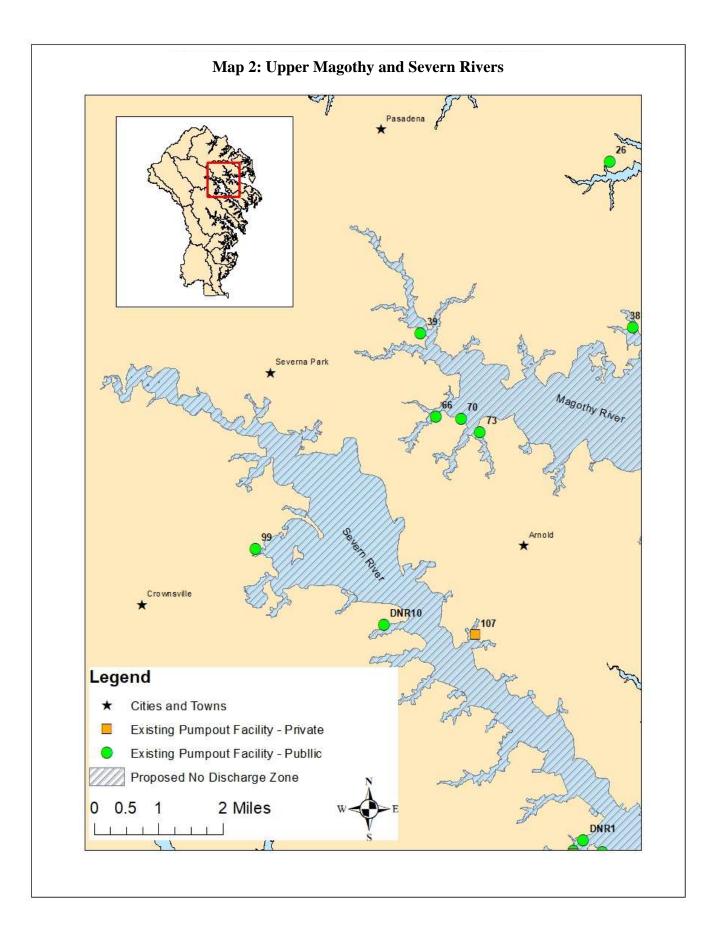
Map 10 is an index map of the entire proposed discharge zone, showing the locations of maps 1 to 9.

Map 10: Overview Proposed No Discharge Zones and Existing Pump-out Facilities

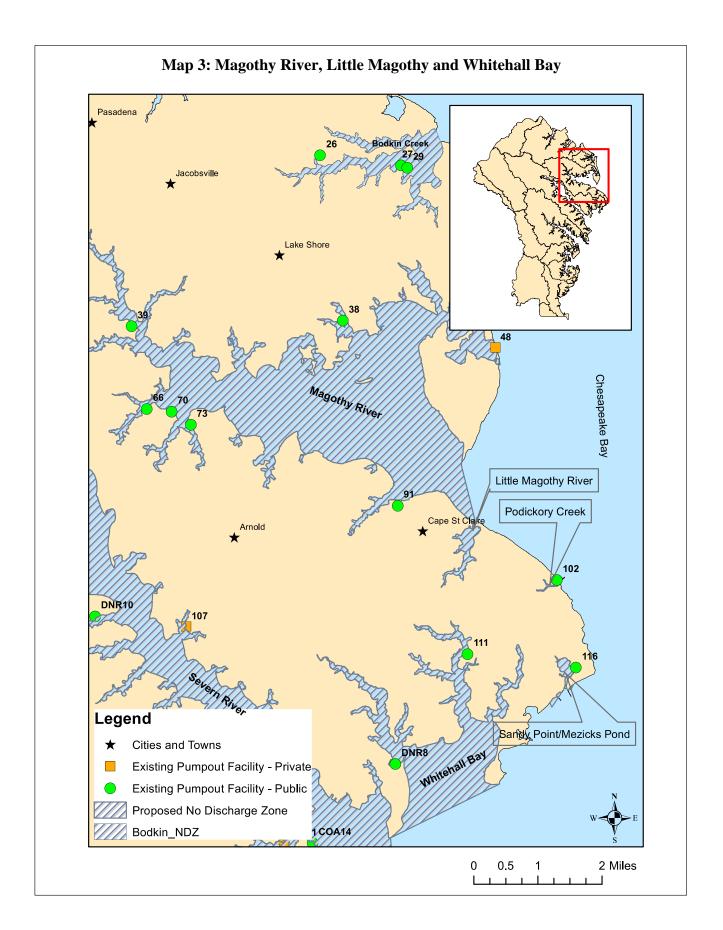




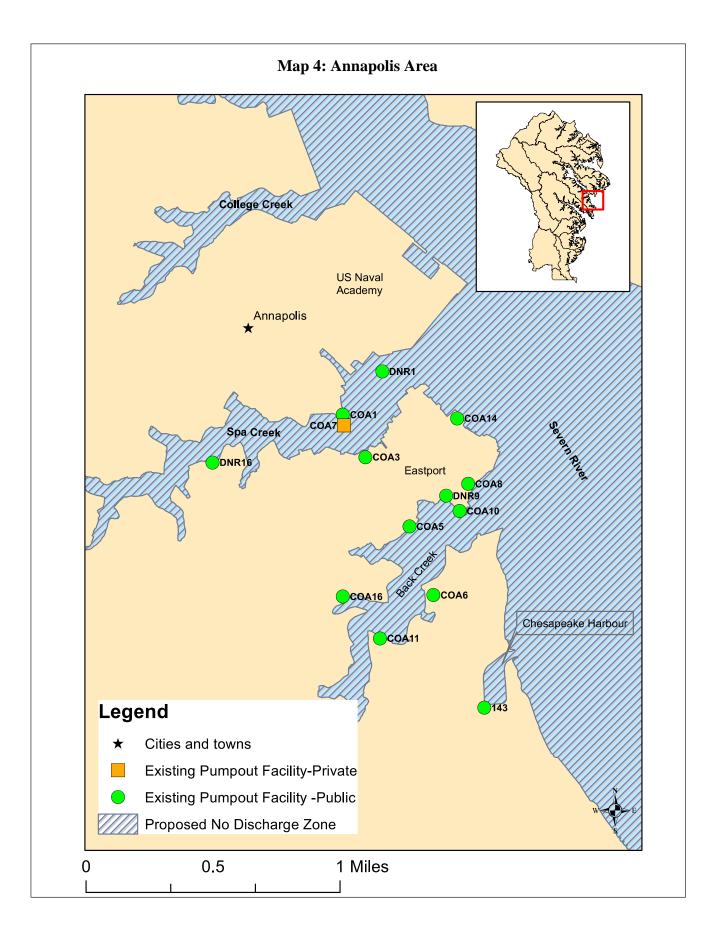
River	Creek	Marina	Map Code	Lat (N)	Long (W)	Phone #	Address	City	Slips	Pubic/Private	Marina Website
Patapsco	Bodkin	Pleasure Cove Marina	26	39°07'41.4"	76°28'24.3"	410 437 6600	1701 Poplar Ridge Rd	Pasadena	105	Public	www.pleasurecovemarina.com
Patapsco	Bodkin	Ventnor Marine Service	27	39°07'39.3"	76°27'01.1"	410 255 4100	8070 Ventor Rd	Pasadena	135	Public	
Patapsco	Bodkin	Hammock Island Marina	29	39°07'34.6"	76°26'53.8"	410 437 1870	8083 Ventor Rd	Pasadena	64	Public	www.hammockisland.com
Patapsco	River Direct	Atlantic Marina Resort	18	39°08'42.1"	76°27'29.4"	410 437 6926	2010 Knollview Dr	Pasadena	90	Public	www.atlanticmarinaresort.com
Patapsco	Rock	Blake's Bar Harbor Marina	11	39°09'19.3"	76°30'28.8"	410 255 5500	208 Bar Harbor Rd	Pasadena	30	Public	www.blakesbarharbormarina.com
Patapsco	Rock	Maryland Yacht Club	12	39°09'16.0"	76°29'55.3"	410 255 4444	1500 Fairview Beach Rd	Pasadena	144	Public	www.mdyc.org
Patapsco	Rock	Fairview Marina	13	39°09'06.0"	76°29'44.6"	410 437 3400	1575 Fairview Beach Rd	Pasadena	120	Public	www.fairviewmarina.com
Patapsco	Rock	White Rocks Marina	14	39°08'56.9"	76°30'11.4"	410 255 3800	1402 Colony Rd	Pasadena	370	Public	www.whiterocksmarina.com
Patapsco	Rock	Oak Harbor Marina	19	39°08'44.3"	76°30'48.9"	410 255 4070	1343 Old Water Oak Pt. Rd	Pasadena	100	Public	
Patapsco	Rock	Pasadena Yacht Yard (PYY marine)	DNR14	39°08'47.7"	76°31'07.2"	410 255 1771	1130 Pasadena Yacht Yard Rd Pasadena	Pasadena	50	Public	www.pyymarine.biz
Patapsco	Stoney	Nabbs Creek Marina	8	39°09'43.8"	76°32'45.5"	443 354 1918	864 Nabbs Creek Rd	Glen Burnie	120	Private	www.nabbscreekmarina.com
Magothy	Cypress	Cypress Marine, Inc.	66	39°04'18.6"	76°31'27.0"	410 647 7940	'18.6" 76°31'27.0" 410 647 7940 730 Cypress Rd	Severna Park 40	40	Public	www.cypressmarine.net
Magothy	Cypress	Magothy Marina, Inc.	70	39°04'18.4"	76°31'07.1"	410 647 2356	'18.4" 76°31'07.1" 410 647 2356 360 Magothy Rd	Severna Park 182	182	Public	www.magothymarina.com/index.html
Magothy	Gray's	Atlantic Marina on the Magothy	38	39°05'31.1"	76°28'02.8"	410 360 2500	'31.1" 76°28'02.8" 410 360 2500 487 New York Ave	Pasadena	48	Public	www.atlanticmarinaresort.com
Magothy	Magothy Nan	Magothy Narr Gibson Island Marina	48	39°05'05.6"	76°25'53.3"	410 255 7632	'05.6" 76°25'53.3" 410 255 7632 420 The Causeway	Gibson Island 77	77	Private	www.gibsonisland.com/club/yacht
Magothy	Mill	Ferry Point Marina and Yachtyard	73	39°04'04.5"	76°30'41.5"	410 544 6368	'04.5" 76°30'41.5" 410 544 6368 700 Mill Creek Rd	Arnold	100	Public	www.ferrypointmarina.com
Magothy	River Direct	River Direct Hamilton Harbour Marina and Boatworks 39	39	39°05'26.1"	76°31'43.1"	'26.1" 76°31'43.1" 410 647 0733 368 North Dr		Severna Park 20	20	Public	www.hamiltonharbourmarina.net



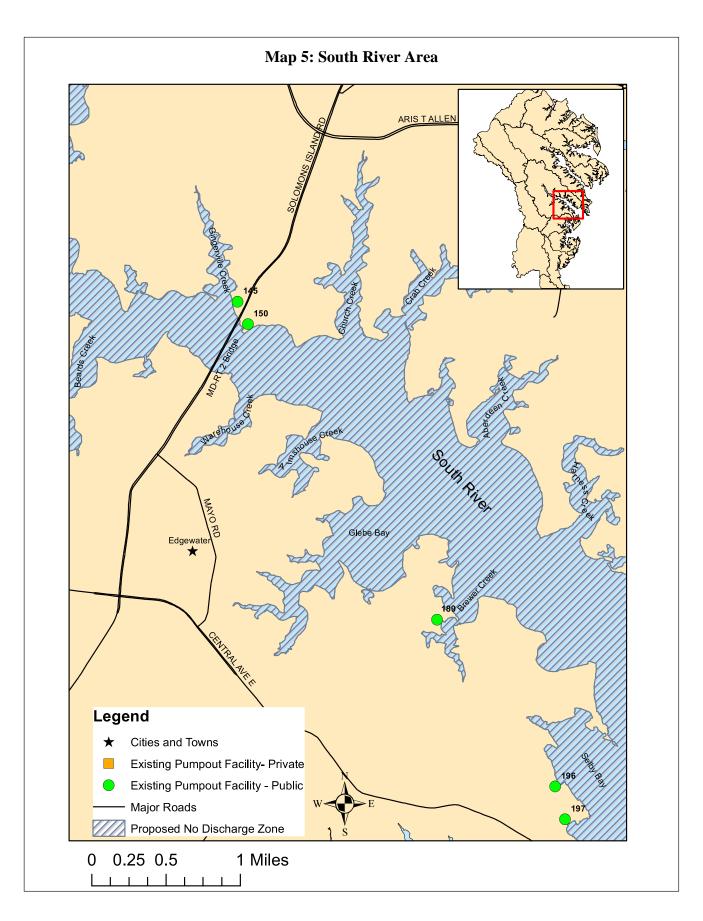
River	Creek	Marina	Map Code	Lat (N)	Long (W)	Phone #	Address	City	Slips	Pubic/Private	Marina Website
Magothy	Cypress	Cypress Marine, Inc.	99	39°04'18.6"	76°31'27.0"	410 647 7940	18.6" 76°31'27.0" 410 647 7940 730 Cypress Rd	Severna Park 40	40	Public	www.cypressmarine.net
Magothy	Cypress	Magothy Marina, Inc.	0/	39°04'18.4"	76°31'07.1"	410 647 2356	18.4" 76°31'07.1" 410 647 2356 360 Magothy Rd	Severna Park 182	182	Public	www.magothymarina.com/index.html
Magothy	Gray's	Atlantic Marina on the Magothy	38	39°05'31.1"	76°28'02.8"	410 360 2500	31.1" 76°28'02.8" 410 360 2500 487 New York Ave	Pasadena	48	Public	www.atlanticmarinaresort.com
Magothy	Mill	Ferry Point Marina and Yachtyard	73	39°04'04.5"	76°30'41.5"	410 544 6368	04.5" 76°30'41.5" 410 544 6368 700 Mill Creek Rd	Arnold	100	Public	www.ferrypointmarina.com
Magothy	River Direct	River Direct Hamilton Harbour Marina and Boatworks 39	39	39°05'26.1"	76°31'43.1"	26.1" 76°31'43.1" 410 647 0733 368 North Dr	368 North Dr	Severna Park 20	20	Public	www.hamiltonharbourmarina.net
	,			_							
Severn	Brewer	Little John Marina	DNR10	39°01'39.8"	76°32'37.9"	410 841 6497	DNR10 39°01'39.8" 76°32'37.9" 410 841 6497 134 Sherwood Forest Rd	Annapolis	0	Private	
Severn	Browns Cove	Browns Cove Smith's Marina	66	39°02'34.5"	76°34'33.2"	410 923 3444	39°02'34.5" 76°34'33.2" 410 923 3444 529 Ridgely Rd	Crownsville 60	09	Public	www.smithsmarina.com
Severn	Chase	Pines OTS CyM	107	39°01'37.1" 76°30'18.6"	76°30'18.6"		PO Box #19	Arnold	3	Private	www.pinesonthesevern.org



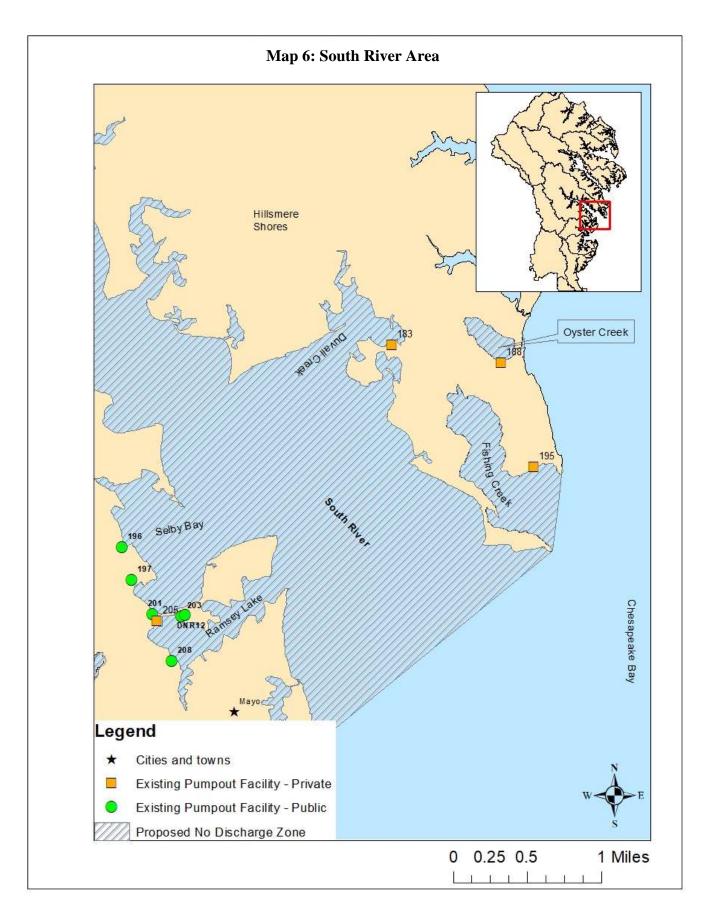
River	Creek	Marina	Map Code	a Lat (N)	Long (W)	# enoy4	Address	cth	Slips	Pubic/Private	Marina Website
Magothy	Cypress	Cypress Marine, Inc.	99	39*04'18.6"	76°31'27.0"	410 647 7940	76°31'27.0" 410 647 7940 730 Cypress Rd	Severna Park 40	40	Public	www.cypressmarine.net
Magothy	Cypress	Magothy Marina, Inc.	70	39*04'18.4"	76°31'07.1"	410 647 2356	39°04'18.4" 76°31'07.1" 410 647 2356 360 Magothy Rd	Severna Park 182	182	Public	www.magothymarina.com/index.html
Magothy	Deep	Fairwinds Marina	16	39*02'59.1"	76°27'07.9"	410 974 0758	39°02'59.1" 76°27'07.9" 410 974 0758 1000 Fairwinds Dr	Annapolis	100	Public	www.fairwindsmarina.com
Magothy	Gray's	Atlantic Marina on the Magothy	38	39*05'31.1"	76°28'02.8"	410 360 2500	39°05'31,1" 76°28'02.8" 410 360 2500 487 New York Ave	Pasadena	48	Public	www.atlanticmarinaresort.com
Magothy	Magothy Nan	Magothy Nam Gibson Island Marina	48	39*05'05.6"	76°25'53.3"	410 255 7632	39°05'05.6" 76°25'53.3" 410 255 7632 420 The Causeway	Gibson Island 77	11 77	Private	www.gibsonisland.com/club/yacht
Magothy	Mill	Ferry Point Marina and Yachtyard	73	39*04'04.5"	76°30'41.5"	410 544 6368	39°04'04.5" 76°30'41.5" 410 544 6368 700 Mill Creek Rd	Arnold	100	Public	www.ferrypointmarina.com
Magothy	Podickory	Podickory Point Yacht and Beach Club	102	39*01'58.1"	76°24'22.4"	410 757 8000	39°01'58.1" 76°24'22.4" 410 757 8000 2116 Bay Front Terrace	Annapolis	120	Public	www.podickonypoint.com
Magothy	River Direct	Hamilton Harbour Marina and Boatworks 39	39	39"05'26.1"	76°31'43.1"	76°31'43.1" 410 647 0733 368 North Dr	368 North Dr	Severna Park 20	20	Public	www.hamiltonharbourmarina.net
Severn	Mill	John L. Dunning Memorial Pier	DNRS	38"59'22.8"	76"27'08.9"	410 293 3731	140 Hooper High Road	Annapolis	32	Public	www.navymwrannapolis.com
Severn	River Direct	Sandy Point Marina	116	39*00'52.9"	76"24'07.3"	410 974 2149	800 Revell Hwy	Annapolis	52	Public	www.stateparks.com
Severn	Whitehall	Scandia Marine Center	1111	39°00'58.4"	76"25'52,0"	410 643 0037	39°00'58.4" 76°25'52.0" 410 643 0037 1656 Homewood Landing Rd Annapolis	Annapolis	110	Public	www.scandiamarineservices.com



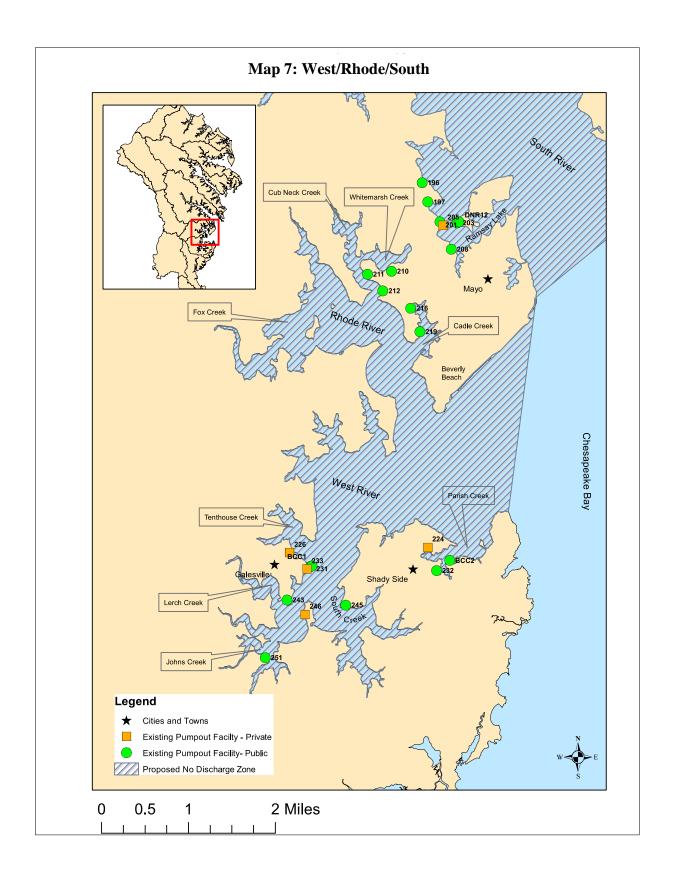
ps Pubic/Private Marina Website	Public www.mearsannapolis.com	Public www.portannapolis.com	Public www.hornpointharbor.com	Public www.eyc.ertem.com	Public www.bjyy.com	Public www.livewatergatemarina.com	Public www.jworldannapolis.com	Public www.annapolis.gov	Public www.chesapeakeharbourmarina.com	Public www.amcyc.com	Private www.annapolisyc.com	Public	Public www.vachtbasin.com	
Slips	186	225	26	101	220	160	22	0	198	82	75	0	107	
City	Annapolis	Annapolis	Annapolis	Annapolis	Annapolis	Annapolis	Annapolis	Annapolis	Annapolis	Annapolis	Annapolis	Annapolis	Annapolis	
Address	519 Chester Ave	7074 Bembe Beach Rd	105 Eastern Ave	726 2nd St	7310 Edgewood Rd	655 Americana Dr	213 Eastern Avenue	1 Dock St	2030 Chesapeake Harbour Dr Annapolis	16 Chesapeake Landing	76°29'05.7" 410 263 9279 2 Compromise St	410 991 9381 President Point Dr	2 Compromise St	
# bhone #	410 268 8282	410 269 1990	410 263 0550	410 280 9988	410 268 9667	443 926 1303	410 280 8692	76°29'09.5" 410 320 6852	410 268 1969	410 269 5219	410 263 9279	410 991 9381	410 263 3544	
Long (W)	76°28'53.1"	76"28'43.6"	76°28'34.4"	76°28'36.7"	76°28'53.2"	76"29'07.6"	76°28'39.9"	76°29'09.5"	76°28'30.8"	76°28'37.4"	76°29'05.7"	76°29'37.7"	76°29'04.1"	
Lat (N)	38°58'04.8"	38°57'49.0"	38°58'11,8"	38°58'06,1"	38°57'37.2"	38"57'48.6"	38°58'09.6"	38°58'39.4"	38°57'34.3"	38°58'24.9"	38°58'37.7"	38°58'17.2"	38°58'29.7"	
Map Code	COAS	COA6	COA8	COA10	COA11	COA16	DNR9	DNR1	143	COA14	COA7	DNR16	COA1	
Marina	Mears Marina Annapolis	Port Annapolis Marina	Horn Point Harbor Marina	Eastport Yacht Center	Bert Jabin Yacht Yard	Watergate Pointe Marina	JPort Marina	City of Annapolis Pumpout Boat	Chesapeake Harbour Marina	Annapolis Maryland Capital Yacht Club	Annapolis Yacht Club	The President Point Marina	The Yacht Basin Co	
Creek	Back	Back	Back	Back	Back	Back	Back	Ego Alley	River Direct	River Direct	Spa	Spa	Spa	
River	Severn	Severn	Severn	Severn	Severn	Severn	Severn	Severn	Severn	Severn	Severn	Severn	Severn	



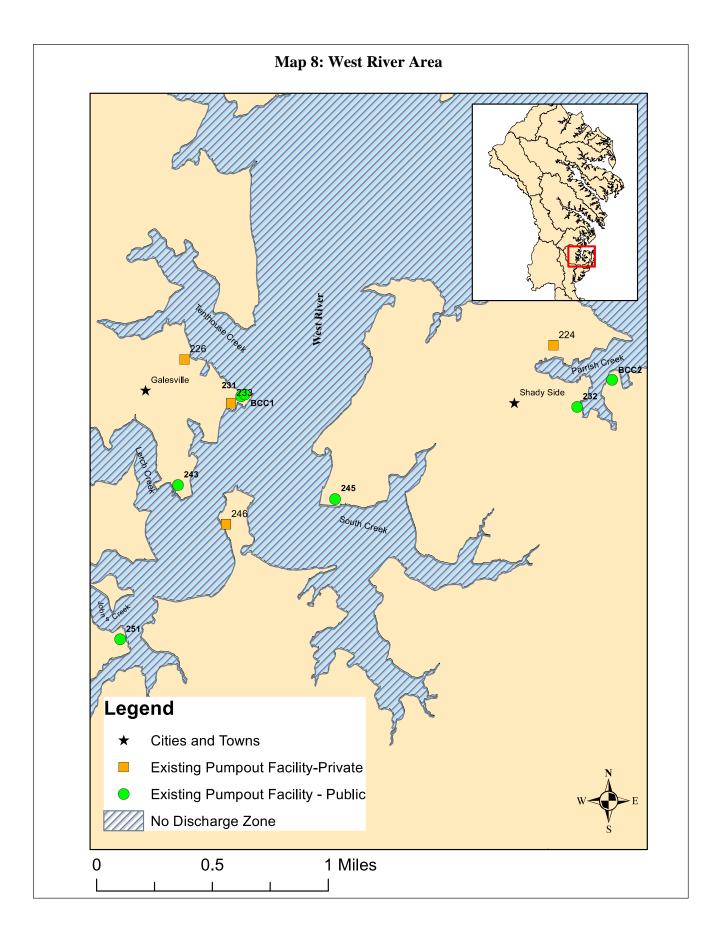
Marina Website	www.pocahontasmarina.com	www.boatoakgrove.com	www.libertymarina.com	www.selbybaymarina.com	www.holidaypointmarina.com
Slips Pubic/Private	Public	Public	Public	Public	Public
Slips	47	136	320	100	171
City	Edgewater	Edgewater	Edgewater	Edgewater	Edgewater
Address	7.4" 76°31'43.5" 410 798 7082 3365 Pocahontas Dr	38°57'22.4" 76°33'10.2" 410 266 6696 2820 Solomons Island Rd	38°57'11.8" 76°33'09.4" 410 266 5633 64 Old South River Rd	38°54'29.0" 76°30'48.9" 410 798 0232 930 Selby Blvd	38°54'16.8" 76°30'41.0" 410 956 2208 3774 Beach Dr Blvd
Phone #	410 798 7082	410 266 6696	410 266 5633	410 798 0232	410 956 2208
Long (W)	76°31'43.5"	76°33'10.2"	76°33'09.4"	76°30'48.9"	76°30'41.0"
Lat (N)	38°55'27.4"	38°57'22.4"	38°57'11.8"	38°54'29.0"	38°54'16.8"
Map Code	189	145	150	196	197
Marina	Pocahontas Marina	Gingerville Oak Grove Marina	River Direct Liberty Yacht Club	Selby Bay Selby Bay Yacht Basin	South Selby Bay Holiday Pt.Marina #1
Creek	Brewer	Gingerville	River Direct	Selby Bay	Selby Bay
River	South	South	South	South	South



River	Creek	Marina	Map Code	Lat (N)	Long (W)	# Bhone #	Address	City	Slips	Pubic/Private	Marina Website
South	Duvall	Fishing Creek Farms CyM	183	38°55'38.9"	76°28'47.0"		1222 Cherry Tree Lane	Annapolis	26	Private	www.fishingcreekfarm.org
South	Fishing	Arundel OTB CyM	195	38°55'08.6"	76°27'48.9"	443 253 0596	PO Box 4665	Annapolis	12	Private	www.arundelonthebay.org
South	Oyster	Oyster Harbor Ramp	188	38°55'33.6"	76°27'56.0"	76°27'56.0" 410 280 8999 PO Box 3174	PO Box 3174	Annapolis	0	Private	www.oysterharbor.org
South	Ramsay Lake	Ramsay Lake Turkey Point Marina	203	38°54'04.7"	76°30'23.4"	410 798 1369	04.7" 76°30′23.4" 410 798 1369 1107 Turkey Point Rd	Edgewater	100	Public	www.turkeypointmarina.com
South	Ramsay Lake	Ramsay Lake Mayo Ridge Marina	208	38°53'49.7"	76°30'29.4"	410 798 1952	76°30'29.4" 410 798 1952 1293 Mayo Ridge Rd	Edgewater	89	Public	
South	Ramsay Lake	Ramsay Lake Norris Marina	DNR12	38°54'04.7"	76°30'22.4"	410 320 1628	04.7" 76°30'22.4" 410 320 1628 1111 Turkey Point Road	Edgewater	22	Public	www.norrismarinaslips.com
South	Ramsay Lake	Ramsay Lake South River Marina	202	38°54'02.7"	9'98,32'8	410 798 6060	410 798 6060 1061 Turkey Point Rd	Edgewater	48	Private	www.southrivermarina.com/home2.htm
South	Selby Bay	Selby Bay Yacht Basin	196	38°54'29.0"	76°30'48.9"	410 798 0232	76°30'48.9" 410 798 0232 930 Selby Blvd	Edgewater	100	Public	www.selbybaymarina.com
South	Selby Bay	Holiday Pt.Marina #1	197	38°54'16.8"	76°30'41.0"	410 956 2208	76°30'41.0" 410 956 2208 3774 Beach Dr Blvd	Edgewater	171	Public	www.holidaypointmarina.com
South	Selby Bay	Anchor Yacht Basin	201	38°54'05.2"	76°30'36.1"	410 269 6674	1048 Turkey Pt Rd	Edgewater	110	Public	www.anchoryachtbasin.com
Rhode	Cadle	Cadle Creek Marina	219	38°52'59.1"	76°30'52.7"	410 798 1915	59.1" 76°30'52.7" 410 798 1915 4159 Cadle Creek Rd	Edgewater	40	Public	
Rhode	Cadle	Casa Rio Marina	216	38°53'13.8"	76°31'00.7"	410 798 4731	13.8" 76°31'00.7" 410 798 4731 4079 Cadle Creek Rd	Edgewater	39	Private	www.casariomarina.com
	-	_	-			_	_	-		-	_

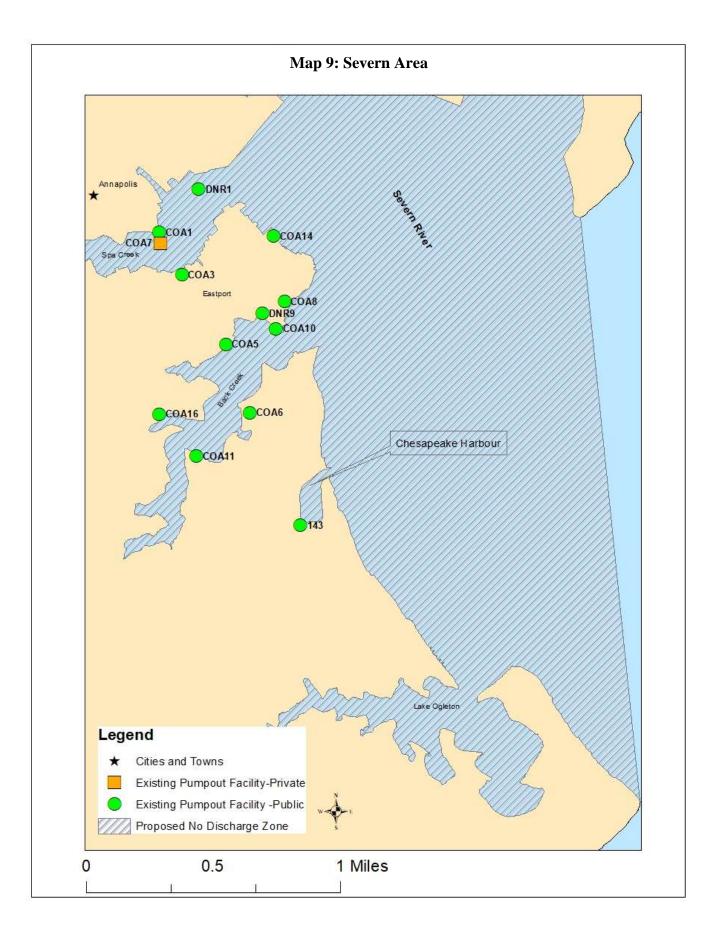


River	Creek	Marina	Map Code	Lat (N)	Long (W)	Phone #	Address	City	Slips Pu	blic/Private	Slips Public/Private Maina Website
South	Ramsay Lake	Turkey Point Marina	203	38°54'04.7"	76°30'23.4"	410 798 1369	38°54'04.7" 76°30'23.4" 410 798 1369 1107 Turkey Point Rd	Edgewater 1	100 Pu	Public	www.turkeypointmarina.com
South	Ramsay Lake	Mayo Ridge Marina	208	38°53'49.7"	76°30'29.4"	410 798 1952	38°53'49.7" 76°30'29.4" 410 798 1952 1293 Mayo Ridge Rd	Edgewater 68		Public	
South	Ramsay Lake	Norris Marina	DNR12	38°54'04.7"	76°30'22.4"	38°54'04.7" 76°30'22.4" 410 320 1628	1111 Turkey Point Rd	Edgewater 5	55 Pu	Public	www.norrismarinaslips.com
South	Ramsay Lake	South River Marina	205	38°54'02.7"	76°30'35.6"	410 798 6060	38°54'02.7" 76°30'35.6" 410 798 6060 1061 Turkey Point Rd	Edgewater 4	48 Pr	Private	www.southrivermarina.com/home2.html
South	Selby Bay	Selby Bay Yacht Marina	196	38°54'29.0"	76°30'48.9"	38°54'29.0" 76°30'48.9" 410 798 0232 930 Selby Blvd	930 Selby Blvd	Edgewater 1	100 Pu	Public	www.selbybaymarina.com
South	Selby Bay	Holiday Pt. Marina #1	197	38°54'16.8"	76°30'41.0"	4109562208	38°54'16.8" 76°30'41.0" 410 956 2208 3774 Beach Dr Blvd	Edgewater 1	171 Pu	Public	www.holidaypointmarina.com
South	Selby Bay	Anchor Yacht Basin	201	38°54'05.2"	76°30'36.1"	410 269 6674	38°54'05.2" 76°30'36.1" 410 269 6674 1048 Turkey Pt Rd	Edgewater 1	110 Pu	Public	www.anchoryachtbasin.com
West	Parish	Backyard Boats	232	38°50'36.0"	76°30'41.1"	4108674800	38°50'36.0" 76°30'41.1" 410 867 4800 4819 Woods Wharf Rd Shady Side 59	Shady Side 5		Public	www.backyardboats.com
West	Parrish	Parrish Creek Marina	224	38°50'30.7"	76°30'43.9"	38°50'30.7" 76°30'43.9" 410 867 9550 1442 Ford Rd	1442 Ford Rd	Shady Side 141		Private	www.clarkslanding.com
West	River Direct	WestRhode Riverkeeper Pumpout Boat	BCC2	38°50'39.3"	76°30'30.8"	38°50'39.3" 76°30'30.8" 443 221 5104 4800 Atwell Rd	4800 Atwell Rd	Shady Side 0		Public	www.westrhoderiverkeeper.org
Rhode	Cadle	Cadle Creek Marina	219	38°52'59.1"	76°30'52.7"	410 798 1915	38°52'59.1" 76°30'52.7" 410 798 1915 4159 Cadle Creek Rd	Edgewater 4	40 Pu	Public	
Rhode	Cadle	Casa Rio Marina	216	38°53'13.8"	76°31'00.7"	410 798 4731	38°53'13.8" 76°31'00.7" 410 798 4731 4079 Cadle Creek Rd	Edgewater 39		Public	www.casariomarina.com
Rhode	Whitemarsh	Rhode River Marina	211	38°53'32.1"	76°31'30.2"	410 798 1658	38°53'32.1" 76°31'30.2" 410 798 1658 3932 Germantown Rd	Edgewater 1	108 Pu	Public	www.rhoderivermarina.com
Rhode	Whitemarsh	Holiday Hill Marina	210	38°53'37.0"	76°31'17.6"	38°53'37.0" 76°31'17.6" 410 798 9499	3910 Calawassee Rd	Edgewater 6	68 Pu	Public	www.holidayhillmarina.com
Rhode	Whitemarsh	Bluewater Marina	212	38°53'21.4"	76°31'20.2"	410 798 6968	38°53'21.4" 76°31'20.2" 410 798 6968 1024 Carrs Wharf Rd	Edgewater 52		Public	



Marinas with Pump-outs: MAP 8

River	Creek	Marina	Map Code	Lat (N)	(M) Buon	# euond	Address	CIFV	Slips	Public/Private	Marina Website
West	Johns	Shady Oaks Marina	251	38"49'44.9"	76*32'52.9"	410 867 7700	846 Shady Oaks Rd	West River	45	Public	
West	Parish	Backyard Boats	232	38°50'36.0"	76°30'41.1"	410 867 4800	4819 Woods Wharf Rd	Shady Side	59	Public	www.backyardboats.com
Vest	Parish	Parrish Creek Marina	224	38"50"30.7"	76*30'43,9"	410 867 9550	1442 Ford Rd	Shady Side	141	Private	www.clarkslanding.com
West	River Direct	West River Fuel Dock	BCC1	38*50'35,4"	76"32'10.4"	410 867 1444	4801 Riverside Dr	Galesville	0	Public	
West	River Direct	WestRhode Riverkeeper Pumpout Boat	BCC2	38°50'39.3"	76°30'30.8"	443 221 5104	4800 Atwell Rd	Shady Side	0	Public	www.westrhoderiverkeeper.org
West	River Direct	Chalk Point Marine	246	38"50"10.3"	76"32"23.0"	410 991 9660	4916 West Chalk Pt Rd	West River	30	Private	www.chalkpointmarinewestriver.com
West	River Direct	Pirate's Cove Marina	233	38*50*35.7"	76*32'20.1"	410 867 3600	4817 Riverside Dr	Galesville	86	Private	www.piratescovemd.com/marina.html
West	South	Chesapeake Yacht Club	245	38°50'15.5"	76"31'52.6"	410 867 1500	4943 Hine Ave	Shady Side	150	Public	www.chesapeakeyachtclub.org
West	Tenthouse	West River Yacht Harbor	231	38"50"37.5"	76'32'15.9"	301 672 3473	4801 Riverside Dr	Galesville	178	Public	www.westriveryachtharbour.org
West	Tenthouse	Hartge Yacht Harbour	243	38*50*16.0*	76*32'35.3"	443 607 6306	4883 Church Ln	Galesville	250	Public	www.hartgeyachtharbor.com
West	Tenthouse	Hartge Yacht Yard	226	38°50'53.2"	76°32'36,3"	410 867 2188	4701 Woodfleid Rd	Galesville	20	Private	www.hartgeyard.com



Marinas with Pump-outs: MAP 9

River	Creek	Marina	Map Code	Lat (N)	Long (W) Phone #	Phone #	Address	City	Slips Pt	ublic/Priv	Slips Public/Priv Maina Website
Severn	Back	Mears Marina Annapolis	COAS	38°58'04.8"	76°28'53.1"	410 268 8282	38°58'04.8" 76°28'53.1" 410 268 8282 519 Chester Ave	Annapolis 186		Public 1	www.mearsannapolis.com
Severn	Back	Port Annapolis Marina	COA6	38°57'49.0"	76°28'43.6"	410 431 0381	38°57'49.0" 76°28'43.6" 410 431 0381 7074 Bembe Beach Rd	Annapolis 225 Public	225 Pt		www.portannapolis.com
Severn	Back	Horn Point Harbor Marina	COA8	38°58'11.8"	76°28'34.4"	410 263 0550	38°58'11.8" 76°28'34.4" 410 263 0550 105 Eastern Ave	Annapolis 56		Public 1	www.hornpointharbour.com
Severn	Back	Eastport Yacht Center	COA10	38°58'06.1"	76°28'36.7"	38°58'06.1" 76°28'36.7" 410 280 9988 726 2nd St	726 2nd St	Annapolis 106 Public	106 Pt		www.ecy.ertem.com
Severn	Back	Bert Jabin Yacht Yard	COA11	38°57'37.2"	76°28'53.2"	410 268 9667	38°57'37.2" 76°28'53.2" 410 268 9667 7310 Edgewood Rd	Annapolis 220 Public	220 Pt		www.bjyy.com
Severn	Back	Watergate Pointe Marina	COA16	38°57'48.6"	76°29'07.6"	443 926 1303	38°57'48.6" 76°29'07.6" 443 926 1303 655 Americana Dr	Annapolis 160		Public 1	www.livewatergatemarina.com
Severn	Back	J Port Marina	DNR9	38°58'09.6"	76°28'39.9"	410 280 2040	38°58'09.6" 76°28'39.9" 410 280 2040 213 Eastern Ave	Annapolis 22 Public	22 Pt		www.jworldannapolis.com
Severn	Chesapeake Harbour	Chesapeake Harbour Marina	143	38°57'34.3"	76°28'30.8"	410 500 9059	38°57'34.3" 76°28'30.8" 410 500 9059 2030 Chesapeake Harbour Dr Annapolis 198	Annapolis		Public	www.chesapeakeharbourmarina.com
Severn	Ego Alley	City of Annapolis Pumpout Boat	DNR1	38°58'39.4"	76°29'09.5"	38°58'39.4" 76°29'09.5" 410 320 6852 1 Dock St	1 Dock St	Annapolis 0		Public 1	www.annapolis.gov
Severn	Spa	Annapolis Yacht Club	COA7	38°58'37.7"	76°29'05.7"	410 263 9279	38°58'37.7" 76°29'05.7" 410 263 9279 2 Compromise St	Annapolis 75		Private 1	www.annapolisyc.com
Severn	River Direct	Annapolis Maryland Capitol Yacht Club	COA14	38°58'24.9"	76°28'37.4"	410 269 5219	38°58'24.9" 76°28'37.4" 410 269 5219 16 Chesapeake Landing	Annapolis 82		Public 1	www.amcyc.com
Severn	Spa	The Yacht Basin Co.	COA1	38°58'29.7"	76°29'04.1"	410 263 3544	38°58'29.7" 76°29'04.1" 410 263 3544 2 Compromise St	Annapolis 107 Public	107 Pt		www.yachtbasin.com
Severn	Spa	Annapolis City Marina	COA3	38°58'17.4"	76°29'01.0"	410 268 0660	38°58'17.4" 76°29'01.0" 410 268 0660 410 Severn Ave	Annapolis 89		Public 1	www.annapoliscitymarina.com

2.2 Description of Facility Locations and Types

1. Stoney Creek

Stoney Creek, off the Patapsco River, is shown on Map 1. The proposed outer limit of the no discharge zone extends from lat. 39.1723°N long. 76.5171°W to lat. 39.1725°N long. 76.5126°W covering an area of 677 acres.

Public marinas: Nabbs Creek Marina (8)

This marina is on Anne Arundel County sewerage.

2. Rock Creek

Rock Creek, off the Patapsco River, is shown on Map 1. The proposed outer limit of the no discharge zone extends from lat. 39.1614°N long. 76.5004°W to lat. 39.1625°N long. 76.4862°W, covering an area of 524 acres.

Public marinas: Blake's Bar Harbor Marina (11), Maryland Yacht Club (12), Fairview Marina (13), White Rocks Marina (14), Oak Harbor Marina (19), and Pasadena Yacht Yard (DNR14)

Nos. 11, 12, 13, 14 and DNR 14 are on Anne Arundel County sewerage; no. 19 uses a septic system.

3. Atlantic Marina Resort

Atlantic Marina Resort, off the Patapsco River, is shown on Map 1. The opening of the marina on the Patapsco River is located at lat. 39.1472°N long. 76.4588°Wan area of 2 acres. lat. 39.1471°N long 76.4587°W

Public marinas: Atlantic Marina Resort (18)

This marina is on septic.

4. Bodkin Creek

Bodkin Creek, off the Patapsco River, is shown on Map 1. The proposed outer limit of the no discharge zone extends from lat. 39.1346 °N long. 76.4398°W to lat. 39.1321°N long. 76.4378°W, covering an area of 609 acres.

Public marinas: Pleasure Cove Marina (26), Ventnor Marina Service (27), and Hammock Island Marina (29)

All three of these marinas are on septic.

5. Magothy and Little Magothy Rivers

The Magothy River is shown in Maps 1, 2 and 3, together proposed as a single no discharge zone with an outer limit that extends from lat. 39.0597°N long. 76.4332°W to lat. 39.0527°N long. 76.4382°W, covering an area of 5,879 acres, of which 5,790 acres are in the Magothy River and 89 acres in the Little Magothy.

Private marinas: Gibson Island Marina (48)

Public marinas: Atlantic Marina on the Magothy (38), Hamilton Harbor Marina & Boatworks (39), Cypress Marine (66), Magothy Marina (70), Ferry Point Marina and Yacht Yard (73), and Fairwinds Marina (91)

Private marina No. 48 and public marina No. 38 are on septic. Public marinas Nos. 39, 66, 70, 73, and 91 are on sewerage.

6. Podickory Creek

Podickory Creek, directly off the Chesapeake Bay, is shown on Map 3. The proposed outer limit of this no discharge zone extends from lat. 39.0328°N long. 76.4040°W to lat. 39.0317°N long. 76.4048°W, covering an area of 9 acres.

Public marinas: Podickory Point Yacht & Beach Club (102)

This marina is on Anne Arundel County sewerage.

7. Sandy Point/Mezick Ponds

Sandy Point/Mezick Ponds, directly off the Chesapeake Bay, is shown on Map 3. The proposed outer limit of the no discharge zone extends from lat. 39.0082°N long. 76.4031°W to lat. 39.0081°N long. 76.4033°W, covering an area of 47 acres.

Public marina: Sandy Point Marina (116)

This marina is on sewerage.

8. Whitehall Bay

Whitehall Bay, directly off the Chesapeake Bay, is shown on Map 3. The proposed outer limit of the no discharge zone extends from lat. 39.9748°N long. 76.4547°W to lat. 38.9871°N long. 76.4268°W, covering an area of 1,599 acres.

Public marinas: Scandia Marine Center (111) and John L. Dunning Memorial Pier (DNR8) Both marinas are on sewerage.

9. Severn River

The Severn River is shown on Maps 2, 3, and 4. The proposed outer limit of the no discharge zone extends from lat. 39.9748°W long. 76.4547°N to lat. 39.9411°N long. 76.4502°W, covering an area of 7,497 acres.

Chesapeake Harbour

Public marina: Chesapeake Harbour Marina (143)

Back Creek

Public marinas: Port Annapolis Marina (COA6), Bert Jabin Yacht Yard (COA11), Watergate Pointe Marina (COA16), Mears Marina (COA5), JPort Marina (DNR9), Eastport Yacht Center (COA10), Horn Point Harbor Marina (COA8), Annapolis Maryland Capital Yacht Club (COA14)

Annapolis Harbor

Public marinas: Annapolis City Marina (COA3), The President Point Marina (DNR16), The

Yacht Basin Co. (COA1), and City of Annapolis Pump-out Boat (DNR1).

Private marina: Annapolis Yacht Club (COA7)

Brewer Creek

Private marina: Little John Marina (DNR10)

Brown's Cove

Private marina: Pines on the Severn (107)

Public marina: Smith's Marina (99)

Public marina No. 99 and private marina No. DNR10 are on septic. All others are on

sewerage.

10. Oyster Creek

Oyster Creek, directly off the Chesapeake Bay, is shown on Map 6. The proposed outer limit of the no discharge zone extends from lat. 38.9273°N long. 76.4638°W to lat. 38.9272°N long. 76.4633°W, covering an area of 34 acres.

Private marina: Oyster Harbor Ramp (188)

This marina is on sewerage.

11. Fishing Creek

Fishing Creek, directly off the Chesapeake Bay, is shown on Map 6. The proposed outer limit of the no discharge zone extends from lat. 38.9147°N long. 76.4590°W to lat. 38.9073°N long. 76.4600°W, covering an area of 228 acres.

Private marina: Arundel on the Bay (community marina) (195)

This marina is on sewerage.

12. South River

The South River is shown on maps 5, 6, and 7. The proposed outer limit of the no discharge zone extends from lat. 38.9073°N long. 76.4600°W to lat. 38.4848°N long. 76.4908°W, covering an area of 5,904 acres.

Private marinas: Fishing Creek Farms (183) and South River Marina (205)

Public marinas: Mayo Ridge Marina (208), Turkey Point Marina (203), Norris Marina (DNR12), Anchor Yacht Basin (201), Holiday Point Marina (197), Selby Bay Yacht Basin (196), Pocahontas Marina (189), Liberty Marina (150), and Oak Grove Marina (145) All of these marinas are on sewerage.

13. West and Rhode Rivers

The West and the Rhode rivers are shown in maps 7 and 8. These rivers are separate and distinct but meet at their mouths with the Chesapeake Bay and are commonly treated as a single river system. The proposed outer limit of the no discharge zone extends from lat.

38.4848°N long. 76.4908°W to lat. 38.8531°N long. 76.4959°W, covering a combined area of 4,370 acres.

West River

Public marinas: Casa Rio Marina (216), Rhode River Marina (211), Cadle Creek Marina (219), Bluewater Marina (212), and Holiday Hill Marina (210).

Rhode River

Private marinas: Parrish Creek Marina (224), Hartge Yacht Yard (226), Chalk Pointe Marine (246), Pirate's Cove Marina (233)

Public marinas: West and Rhode Riverkeeper Pump-out Boat (BCC2), Backyard Boats (232), West River Yacht Harbor (231), Hartge Yacht Harbour (243), Shady Oaks Marina (251), Chesapeake Yacht Club (245), West River Fuel Dock (BCC1) All are on sewerage.

Of the 74 marinas identified in Anne Arundel County offering pump-out and/or dump station facilities, 56 are identified as "public" and 18 as "private." The distinction is not entirely clearcut. In most cases, the private facilities are available only on a restricted basis, such as to residents of a homeowners' association or slipholders, but in other instances the "private" marinas service transient boats on an *ad hoc* basis. The 18 "private" facilities are recognized as serving private needs, but they are not counted toward meeting adequate pump-out and dump station requirements.

Table 2.2.1 shows what type of pump-out and dump station facilities each public marina offers. The types of pump-out facilities are: stationary, portable, and mobile. None of the marinas had remote-operated, multi-station, pump-out systems. The marina dump stations are contrasted with normal bathrooms, which serve the same purpose, but not as well.

Table 2.2.1: Marinas with Public Pump-out Facilities

Patapsco	Bodkin				Mobile	Stationary	Dump	Restroom
Dotonsee	BOUKITI	Pleasure Cove Marina	26			1		1
Patapsco	Bodkin	Ventnor Marine Service	27			1		1
Patapsco	Bodkin	Hammock Island Marina	29			1	1	1
Patapsco	River Direct	Atlantic Marina Resort	18			1		1
Patapsco	Rock	Blake's Bar Harbor Marina	11			1		1
Patapsco	Rock	Maryland Yacht Club	12	1		1		1
Patapsco	Rock	Fairview Marina	13		1	1		1
Patapsco	Rock	White Rocks Marina	14			1		1
Patapsco	Rock	Oak Harbour Marina	19			1		1
Patapsco	Rock	Pasadena Yacht Yard (PYY marine)	DNR14			1		1
Patapsco	Stoney	Nabbs Creek Marina	8			1		1
Magothy	Cypress	Cypress Marina, Inc.	66		1			1
Magothy	Cypress	Magothy Marina, Inc.	70			1	1	1
Magothy	Deep	Fairwinds Marina	91			1		1
Magothy	Gray's	Atlantic Marina on the Magothy	38			1		1
Magothy	Mill	Ferry Point Marina and Yachtyard	73			1		1
Magothy	River Direct	Hamilton Harbour Marina and Boatworks	39			1	1	1
Chesapeake Bay	Mezick Ponds	Sandy Point Marina	116			1		1
Chesapeake Bay	Mill	John L. Dunning Memorial Pier	DNR8			1		
Chesapeake Bay	Podickory	Podickory Point Yacht and Beach Club	102			1	1	1
Chesapeake Bay	Whitehall	Scandia Marine Center	111		1	_	_	1
Severn	Back	Mears Marina Annapolis	COA5		_	1		1
Severn	Back	Port Annapolis Marina	COA6		1	1		1
Severn	Back	Horn Point Harbor Marina	COA8		-	1		1
Severn	Back	Eastport Yacht Center	COA10			1		1
Severn	Back	Bert Jabin Yacht Yard	COA11		1	1		1
Severn	Back	Watergate Pointe Marina	COA16		-	1		1
Severn	Back	J Port Marina	DNR9			1		1
Severn	Browns Cove	Smith's Marina	99			1		1
Severn	Chesapeake Harbour	Chesapeake Harbour Marina	143			1	1	1
Severn	Ego Alley	City of Annapolis Pumpout Boat	DNR1		2	-	_	_
Severn	River Direct	Annapolis Maryland Capitol Yacht Club	COA14		_	1		1
Severn	Spa	The President Point Marina	DNR16			1	1	_
Severn	Spa	The Yacht Basin Co.	COA1		1	2	_	1
Severn	Spa	Annapolis City Marina	COA3		-	2	1	1
South	Brewer	Pocahontas Marina	189		1	_	_	1
South	Gingerville	Oak Grove Marina	145		-	1		1
South	Ramsay Lake	Turkey Point Marina	203	1		-		1
South	Ramsay Lake	Mayo Ridge Marina	208			1	1	1
South	Ramsay Lake	Norris Marina	DNR12			1	_	1
South	River Direct	Liberty Marina	150		1	1		1
South	Selby Bay	Selby Bay Yacht Marina	196		-	1	1	_
South	Selby Bay	Holiday Pt.Marina #1	197			1		
South	Selby Bay	Anchor Yacht Basin	201			1		1
West	Johns	Shady Oaks Marina	251			1	ļ	1
West	Parish	Backyard Boats	232			1	1	1
West	River Direct	West River Fuel Dock	BCC1			2	1	_
West	River Direct	WestRhode Riverkeeper Pumpout Boat	BCC2		1	_		
West	South	Chesapeake Yacht Club	245	1	† •	1	1	
West	Tenthouse	West River Yacht Harbour	231	1	1	1	-	1
West	Tenthouse	Hartge Yacht Harbour	243	† *		1	1	
Rhode	Cadle	Cadle Creek Marina	219	+	 	1	1	1
Rhode	Cadle	Casa Rio Marina	216			1	1	1
Rhode	Whitemarsh	Rhode River Marina	211			1	1	1
Rhode	Whitemarsh	Holiday Hill Marina	210	+	1	1	1	1
	**:!!(С!!!(0!.)!!	Honday Hill Marina	210	1				1

2.3 Facility Operations

Table 2.3.1 summarizes the hours of operation for each marina pump-out, their schedule during the off season if they have one, and the amount they charge per pump-out.

Table 2.3.1: Public Pump-out Operation Hours and Fees

River	Creek	Marina	Man Code	Hours Of Operation	Off Season	Fees
Patapsco	Bodkin	Pleasure Cove Marina	26	M-Th 9-6, Fri-Sun 9-8	N	\$5.00
Patapsco	Bodkin	Ventnor Marine Service	27	M-Sun 8-4:30	N	\$5.00
Patapsco	Bodkin	Hammock Island Marina	29	By Appointment	N	\$5.00
Patapsco	River Direct	Atlantic Marina Resort	18	M-Sun (except Tu) 9-5	N	\$5.00
Patapsco	Rock	Blake's Bar Harbor Marina	11	M-Sun 8-6	N	\$5.00
Patapsco	Rock	Maryland Yacht Club	12	M-Fri 8-4	Every Wed	\$5.00
Patapsco	Rock	Fairview Marina	13	M-Fri 8-5, Sat 9-4, Sun 9-12	N	\$5.00
Patapsco	Rock	White Rocks Marina	14	M-Fri 10-3	N	\$5.00
Patapsco	Rock	Oak Harbour Marina	19	M-Fri 8-4	N	\$5.00
Patapsco	Rock	Pasadena Yacht Yard (PYY marine)	DNR14	M-Fri 8-5	N	\$10.00
Patapsco	Stoney	Nabbs Creek Marina	8	Tu-Thur 3-10, Fri 12-12, Sat 11-12, Sun 9-9	N	\$5.00
Magothy		Cypress Marina, Inc.	66	M-Th 8:30-4:30, Fri-Sun by Appointment	N	\$50.00
Magothy	Cypress Cypress	Magothy Marina, Inc.	70	M-Th 8-6, Fri-Sun 8-8	N	\$10.00
		Fairwinds Marina	91	M-Sat 8-8, Sun 8-4:45	N	\$5.00
Magothy	Deep				N	\$5.00
Magothy	Gray's Mill	Atlantic Marina on the Magothy	38 73	M-Sun (except Tu) 9-5 M-Sun 8-5	N	
Magothy	-	Ferry Point Marina and Yachtyard			+	\$5.00
Magothy	River Direct	Hamilton Harbour Marina and Boa		M-Sun (except Wed) 9-5	N N	
Chesapeake Bay	Mezick Ponds	Sandy Point Marina	116	M-Sun 8-5		Free
Chesapeake Bay	Mill	John L. Dunning Memorial Pier	DNR8	M-Sun 9-5	N	Free
Chesapeake Bay	Podickory	Podickory Point Yacht and Beach C		M-Fri 9-4, Sat-Sun 9-7	N	\$5.00
Chesapeake Bay	Whitehall	Scandia Marine Center	111	M-Fri 8-9, Sat 8:30-12:30	M-Fri 8-4:30	\$5.00
Severn	Back	Mears Marina Annapolis	COA5	M-Sun 8:30-5	N	\$10.00
Severn	Back	Port Annapolis Marina	COA6	M-Th 8-5, Fri-Sun 9-4:30	N	\$5.00
Severn	Back	Horn Point Harbor Marina	COA8	M-Sun 9-5	N	\$5.00
Severn	Back	Eastport Yacht Center	COA10	M-Fri 8-5	By Appointment	\$5.00
Severn	Back	Bert Jabin Yacht Yard	COA11	M-Sun 8-5	N	\$5.00
Severn	Back	Watergate Pointe Marina	COA16	M-Sun 8-5	N	\$5.00
Severn	Back	J Port Marina	DNR9	M-Fri 9-5	N	Free
Severn	Browns Cove	Smith's Marina	99	M-Sun 8-7	M-Fri 8:30-4:30	\$5.00
Severn	Chesapeake Harbour	Chesapeake Harbour Marina	143	M-Fri 8:30-5	N	\$5.00
Severn	Ego Alley	City of Annapolis Pumpout Boat	DNR1	M-Sun 9-5	Sat 9-5, Tu by Appt.	\$5.00
Severn	River Direct	Annapolis Maryland Capitol Yacht	COA14	M-Sun 8:30-5	N	Free
Severn	Spa	The President Point Marina	DNR16	M-Sun 8-5	N	Free
Severn	Spa	The Yacht Basin Co.	COA1	M-Sun 7-7	N	\$10.00
Severn	Spa	Annapolis City Marina	COA3	M-Sun 8-8	N	\$5.00
South	Brewer	Pocahontas Marina	189	M-Fri 8:30-5, Sat 8:30-1	N	Free
South	Gingerville	Oak Grove Marina	145	M-Th 10-6, Fri 10-7:30, Sat-Sun 8-7:30	N	\$5.00
South	Ramsay Lake	Turkey Point Marina	203	Tu-Sun 9-5	N	\$3.00
South	Ramsay Lake	Mayo Ridge Marina	208	Th-Tu 9-5	N	\$5.00
South	Ramsay Lake	Norris Marina	DNR12	Tu-Sun 8-5	N	Free
South	River Direct	Liberty Marina	150	M-Sun 9-5	N	\$5.00
South	Selby Bay	Selby Bay Yacht Marina	196	M-Fri 8-7, Sat 7-5, Sun 7-7	M-Fri 8-5	\$5.00
South	Selby Bay	Holiday Pt.Marina #1	197	M-Fri 7:30-4	N	Free
South	Selby Bay	Anchor Yacht Basin	201	M-Sun 8-5	N	\$15.00
West	Johns	Shady Oaks Marina	251	M-Sun 8-5	N	\$5.00
West	Parish	Backyard Boats	232	M-Sun 8-4	N	\$5.00
West	River Direct	West River Fuel Dock	BCC1	M-Th 9-5, Fri 9-6, S-S 8-6	N	\$5.00
West	River Direct	WestRhode Riverkeeper Pumpout	BCC2	Fri-M 9-5	N	\$5.00
West	South	Chesapeake Yacht Club	245	W-M 8-4	N	\$5.00
West	Tenthouse	West River Yacht Harbour	231	M-Sun 8-8	N	\$5.00
West	Tenthouse	Hartge Yacht Harbour	243	M-Fri 8-5	N	\$5.00
Rhode	Cadle	Cadle Creek Marina	219	M-Fri 8-5	N	\$5.00
	<u> </u>				N	\$5.00
Rhode	Cadle	Casa Rio Marina	216	IVI-Fri 8-4, Sat 8-3, Sun 10-2	IN	
			216 211	M-Fri 8-4, Sat 8-3, Sun 10-2 M-Sat 8-5		
Rhode Rhode Rhode	Cadle Whitemarsh Whitemarsh	Casa Rio Marina Rhode River Marina Holiday Hill Marina	216 211 210	M-Sat 8-5 M-Sun 8-5	M-Sat 8-5	\$15.00 Free

2.3.1 Facility Accessibility

As shown in appendix tables A.1.1 and A.1.2, 56 marinas offer pump-out facilities to the public and 18 marinas offer these privately. The private marina pump-outs account for a total of 665 slips while the marinas with public pump-outs account for 5,530 slips. This comparison is quite misleading, however, because Anne Arundel County receives a large number of transient vessels annually, virtually all of which are serviced by the public marinas.

2.3.2 Facility Maintenance Plans

As far as could be determined, all of the public marinas included in this application have a maintenance plan of some sort. This assertation is certainly true of all of the Clean Marinas, those which receive DNR grant funding for a pump-out facility, and all of the marinas that operate under an MDE general discharge permit.

Noted in surveys to prepare this application, dredging was among the most common (and expensive) maintenance activity since adequate water depth at the dock is critical to the success of the business.

2.4 Facility Draught Requirements

Table 2.4.1 shows the mean low-water depth availability and height limitations for boats coming into the marina. Only one of the 56 public marinas had a meaningful height limit: Oak Grove Marina, upstream from the 53' clearance on the Route 2 bridge over the South River. Vessels traveling to Little John Marina and Smith's Marina, both upstream from the U.S. Naval Academy (Route 450) bridge over the Severn River, are limited to the bridge's 75' clearance. Neither of these bridge height limitations have any practical limitation on the availability of pump-outs because eight marinas with pump-out facilities sit downstream of the South River bridge and 13 marinas are downstream of the Severn River bridge.

Two of the proposed no discharge zone waterbodies—Stoney Creek and Spa Creek—have drawbridges near their mouths with the Patapsco River and the Severn River, respectively. Both drawbridges operate year-round on well-publicized schedules and, when open, pose no height limitations.

Table 2.4.1: Draught and Height Requirements for Marinas with Public Pump-outs

Pataspico Bodkin Pleasure Cove Marina 25 6 ft None	River	Creek	Marina	Map Code	MLW	Height Lim	% Vessels Excluded
Patagosco Bodkin Ventnor Marine Service 27 6ft None							0
Patagosco Boed Name Name Name Name Patagosco River Direct Atlantic Marina Resert 18 6 ft None Patagosco Rock Slake's Bar Harbor Marina 11 4 ft None Patagosco Rock Slake's Bar Harbor Marina 11 4 ft None Patagosco Rock Slake's Bar Harbor Marina 11 12 16 ft None Patagosco Rock Farrivee Marina 13 6 ft None Patagosco Rock Farrivee Marina 13 6 ft None Patagosco Rock Farrivee Marina 14 11 ft None Patagosco Rock Oak Harbor Marina 14 11 ft None Patagosco Rock Pasadena Yacht Yard (PY marine) DNR14 4 ft None Patagosco Rock Pasadena Yacht Yard (PY marine) DNR14 4 ft None Patagosco Stoney Nabbs Creek Marina 8 6 ft 19 ft Draw Br. Magothy Cypress Cypress Marina, Inc. 70 16 ft None Magothy Cypress Magothy Marina, Inc. 70 16 ft None Magothy Oepe Fairwinds Marina 91 5 ft None Magothy Deep Fairwinds Marina 91 5 ft None Magothy Marina Ferry Point Marina and Yachtyard 73 8 ft None Magothy Marina Ferry Point Marina and Yachtyard 73 8 ft None Magothy River Direct Nomitten Marina and Readowski None Magothy River Direct None River Ri	Patapsco	Bodkin	Ventnor Marine Service	27	6ft	None	0
Patapasco River Direct Atlantic Marina Resort 38 5.1 None		Bodkin	Hammock Island Marina	29	6 ft	None	0
Patapsico Rock		River Direct	Atlantic Marina Resort	-			0
Patapsico Rock			Blake's Bar Harbor Marina	11	4 ft	None	0
Patapsico Rock Fairview Marina 13 6 ft None		Rock	Maryland Yacht Club	12	16 ft	None	0
Pataposco			,	13	6 ft		0
Patapsico		Rock	White Rocks Marina	14	11 ft	None	0
Patapsizo		Rock	Oak Harbour Marina	19	12-15 ft	None	0
Patapsco		Rock	Pasadena Yacht Yard (PYY marine)	DNR14	4 ft		0
Magothy		1	, ,	8		-	Draw Bridge
Magothy Cypress Magothy Marina, Inc. 70 1 fit None Magothy Deep Fairwinds Marina 91 5 ft None Magothy Gray's Atlantic Marina on the Magothy 38 6.5 ft None Magothy Mill Ferry Point Marina and Yachtyard 73 8 ft None Chesapeake Ray Mezick Ponds Sandy Point Marina 116 Varies None Chesapeake Bay Mill John L. Dunning Memorial Pier DNR8 15 ft None Chesapeake Bay Molick Ponds Sandy Point Marina 110 11 ft None Chesapeake Bay Whitehall Scandia Marine Center DNR8 15 ft None Severn Back Meant Marina COA5 6 ft None Severn Back Horn Point Harbor Marina COA6 9 ft None Severn Back Berst Jabin Vacht Yard COA10 5-6 ft None Severn Back Berst Jabin Vacht Yard COA16		'	Cypress Marina, Inc.	66	8.5 ft	None	0
Magothy Deep Fairwinds Marina 91 5 ft None Magothy Gray'S Atlantic Marina on the Magothy 38 6.5 ft None Magothy Mill Ferry Point Marina and Yachtyard 73 8 ft None Chesapeake Bay Meick Ponds Sandy Point Marina 116 Varies Chesapeake Bay Mill John L. Dunning Memorial Pier DNR8 15 ft None Chesapeake Bay Podickory Podickory Podickory Polotr Yacht and Beach Club 102 6 ft None Chesapeake Bay Podickory Podickory Point Yacht and Beach Club 102 6 ft None Chesapeake Bay Podickory Podickory Point Yacht and Beach Club 102 6 ft None Chesapeake Bay Podickory Podickory Point Yacht and Beach Club 102 6 ft None Severn Back Mack Mers Anapolis Marina COA5 6 ft None Severn Back Eastport Yacht Center COA10 5 ft None S			, ,	_			0
Magothy Gray's Atlantic Marina on the Magothy 38 6.5 ft None Magothy Mill Ferry Point Marina and Yachtyard 73 8 ft None Chesapeake Bay Mezick Ponds Sandy Point Marina 116 Varies None Chesapeake Bay Mill John L. Dunning Memorial Pier DNR8 15 ft None Chesapeake Bay Whitehall Scandia Marine Center 111 11 ft None Chesapeake Bay Whitehall Scandia Marine Center 111 11 ft None Severn Back Mears Marina Annapolis COA5 6 ft None Severn Back Port Annapolis Marina COA6 9 ft None Severn Back Eastport Yacht Center COA10 5-6 ft None Severn Back Back Typit Yacht Center COA10 5-6 ft None Severn Back Back Watergate Pointer Marina COA16 6 ft None Severn Back Jort Marin							0
Magothy Mill Ferry Point Marina and Yachtyard 7.3 8 ft None Magothy River Direct Hamilton Harbour Marina and Boatworks 3.9 1.2 ft None Chesapeake Bay Meick Ponds Sandy Point Marina 11.6 Varies None Chesapeake Bay Mill John L. Dunning Memorial Pier DNR8 15 ft None Chesapeake Bay Whitehall Scandia Marina Center 111 1.1 ft None Chesapeake Bay Whitehall Scandia Marina Center 111 1.1 ft None Severn Back Mears Marina Annapolis COA5 6 ft None Severn Back Horr Point Harbor Marina COA6 9 ft None Severn Back Horr Point Harbor Marina COA10 5-6 ft None Severn Back Bert Jabin Yacht Yard COA10 5-6 ft None Severn Back Bert Jabin Yacht Yard COA11 7 ft None Severn Back <		<u> </u>		38			0
Magothy River Direct Hamilton Harbour Marina and Boatworks 39 12 ft None Chesapeake Bay Mezick Ponds Sandy Point Marina 116 Varies None Chesapeake Bay Mill John L. Dunning Memorial Pier DINR8 15 ft None Chesapeake Bay Podickory Point Kyacht and Beach Club 102 6 ft None Chesapeake Bay Whitehall Scandia Marine Center 111 11 ft None Severn Back Mears Marina Annapolis COA5 6 ft None Severn Back Mears Marina Annapolis COA5 6 ft None Severn Back Port Annapolis Marina COA6 9 ft None Severn Back Horn Point Harbor Marina COA6 9 ft None Severn Back Back Horn Point Harbor Marina COA6 9 ft None Severn Back Back Best Jabin Vacht Yard COA10 5-6 ft None Severn Back Best Jabin Vacht Yard COA10 7 ft None Severn Back Best Jabin Vacht Yard COA11 7 ft None Severn Back Best Jabin Vacht Yard COA11 7 ft None Severn Back Best Jabin Vacht Yard COA11 7 ft None Severn Back Best Jabin Vacht Yard COA11 7 ft None Severn Back Best Jabin Vacht Yard COA11 7 ft None Severn Back Descript Marina DNR9 10 ft None Severn Back Best Jabin Vacht Yard COA11 7 ft None Severn Back Descript Marina DNR9 10 ft None Severn Browns Cove Smith's Marina DNR9 10 ft None Severn Chesapeake Harbour Chesapeake Harbour Marina DNR9 10 ft None Severn Ego Alley City of Annapolis Pumpout Boat DNR1 N/A None Severn Ego Alley City of Annapolis Pumpout Boat DNR1 N/A None Severn Spa The President Point Marina DNR1 7 ft None Severn Spa The President Point Marina DNR1 7 ft None Severn Spa The Yacht Basin Co. COA1 11 ft None Severn Spa Annapolis City Marina DNR1 7 ft 3 7 ft Draw Bri Severn Spa Annapolis City Marina DNR1 7 ft 3 7 ft Draw Bri Severn Spa Annapolis City Marina DNR1 7 ft None Severn Spa Annapolis City Marina DNR1 7 ft None Severn Spa Annapolis City Marina DNR1 7 ft None Severn Spa Annapolis City Marina DNR1 7 ft None Severn Spa Annapolis City Marina DNR1 7 ft None Severn Spa Annapolis City Marina DNR1 7 ft None Severn Spa Annapolis City Marina 189 6.5 ft None South Gingerville Oak Grove Marina 199 7 ft None South Selby Bay Ash Holliday Pt.Marina 196 7 ft None South Sel		· ·					0
Chesapeake Bay Mezick Ponds Sandy Point Marina 116 Varies None Chesapeake Bay Mill John L. Dunning Memorial Pier DNR8 15 ft None Chesapeake Bay Podickory Podickory Policy Tacht and Beach Club 102 6 ft None Chesapeake Bay Whitehall Scandia Marine Center 111 11 11 ft None Severn Back Mears Marina Annapolis CoA5 6 ft None Severn Back Mears Marina Annapolis CoA6 9 ft None Severn Back Port Annapolis Marina CoA6 9 ft None Severn Back Horn Point Harbor Marina CoA6 9 ft None Severn Back Horn Point Harbor Marina COA8 8 ft None Severn Back Back Batport Yacht Center COA10 5-6 ft None Severn Back Back Batport Vacht Center COA10 7-6 ft None Severn Back Back Batport Vacht Center COA10 7-6 ft None Severn Back Back Batport Vacht Center COA11 7-7 ft None Severn Back Watergate Pointe Marina DNR9 10 ft None Severn Back Watergate Pointe Marina DNR9 10 ft None Severn Back Watergate Pointe Marina DNR9 10 ft None Severn Back J Port Marina DNR9 10 ft None Severn Browns Cove Smith's Marina 99 7-ft 7-5 ft Severn Browns Cove Smith's Marina 99 7-ft 7-5 ft Severn Browns Cove Smith's Marina 99 7-ft 7-5 ft Severn Ego Alley City of Annapolis Pumpout Boat DNR1 N/A None Severn River Direct Annapolis Maryland Capitol Yacht Club COA14 7-ft None Severn Spa The President Point Marina DNR1 N/A None Severn Spa The President Point Marina DNR16 7-ft None Severn Spa Annapolis City Marina DNR16 7-ft None Severn Spa Annapolis City Marina 143 1-5 ft None Severn Spa Annapolis City Marina 145 12 ft 1-7 ft None Severn Spa Annapolis City Marina 145 12 ft 1-7 ft None Severn Spa Annapolis City Marina 145 12 ft 1-7 ft None Severn Spa Annapolis City Marina 145 12 ft 1-7 ft None Severn Spa Annapolis City Marina 145 12 ft 1-7 ft None Severn Spa Annapolis City Marina 145 12 ft 1-7 ft None Severn Spa Annapolis City Marina 150 15 ft None None South Ramsay Lake Norris Marina 150 15 ft None None South Ramsay Lake Norris Marina 150 15 ft None None South Selby Bay Holiday Pt.Marina 115 15 15 ft None None Noth Selby Bay Holiday Pt.Marina 115 15 15 ft None None Nest River Di		<u> </u>	, ,	-			0
Chesapeake Bay Mill John L. Dunning Memorial Pier DNR8 15 ft None Chesapeake Bay Podickory Podickory Point Yacht and Beach Club 102 6 ft None Chesapeake Bay Whitehall Scandia Marina Center 111 11 ft None Severn Back Mears Marina Annapolis COA5 6 ft None Severn Back Port Annapolis Marina COA6 9 ft None Severn Back Horn Point Harbor Marina COA6 9 ft None Severn Back Eastport Yacht Center COA10 5-6 ft None Severn Back Back Port Marina COA16 5-ft None Severn Back Watergate Pointe Marina DNR9 10 ft None Severn Back Jeot Marina DNR9 10 ft None Severn Browns Cove Smith's Marina 99 7 ft 75 ft Severn Browns Cove Smith's Marina <t< td=""><td></td><td></td><td></td><td>-</td><td></td><td>+</td><td>0</td></t<>				-		+	0
Chesapeake Bay Podickory Podickory Point Yacht and Beach Club 102 6 ft None Chesapeake Bay Whitehall Scandia Marine Center 111 11 ft None Severn Back Mers Marina Annapolis COA6 9 ft None Severn Back Port Annapolis Marina COA6 9 ft None Severn Back Horn Point Harbor Marina COA6 9 ft None Severn Back Bestport Yacht Center COA10 5 ft None Severn Back Bert Jabin Yacht Yard COA11 7 ft None Severn Back Bert Jabin Yacht Yard COA16 6 ft None Severn Back Jepott Marina DNR9 10 ft None Severn Browns Cove Smith's Marina 99 7 ft 75 ft Severn Browns Cove Smith's Marina 143 7-8 ft None Severn Ego Alley City of Annapolis Pumpout Boat DNR1			'	-		-	0
Chesapeake Bay Whitehall Scandia Marine Center 111 11 ft None Severn Back Means Marina Annapolis COA5 6 ft None Severn Back Port Annapolis Marina COA6 9 ft None Severn Back Horn Point Harbor Marina COA3 8 ft None Severn Back Eastport Yacht Center COA10 5-6 ft None Severn Back Bert Jabin Yacht Yard COA17 7 ft None Severn Back Bert Jabin Yacht Yard COA16 6 ft None Severn Back J Port Marina DNR9 10 ft None Severn Browns Cove Smith's Marina 99 7 ft 75 ft Severn Browns Cove Smith's Marina 143 7.8 ft None Severn Chesapeake Harbour Chesapeake Harbour Marina 143 7.8 ft None Severn Rjo Alley City of Annapolis Pumpout Boat DNR11 <	· · · · · · · · · · · · · · · · · · ·	1	-	-			0
Severn Back Mears Marina Annapolis COA5 6 ft None Severn Back Port Annapolis Marina COA6 9 ft None Severn Back Horn Point Harbor Marina COA8 8 ft None Severn Back Eastport Yacht Center COA10 5-6 ft None Severn Back Bert Jabin Yacht Yard COA11 7 ft None Severn Back Watergate Pointe Marina COA16 6 ft None Severn Browns Cove Smith's Marina DNR9 10 ft None Severn Browns Cove Smith's Marina 99 7 ft 75 ft Severn Browns Cove Smith's Marina 99 7 ft 75 ft Severn Browns Cove Smith's Marina 99 7 ft 75 ft Severn River Direct Chespack Harbour Marina 143 7-8 ft None Severn River Direct Annapolis Maryland Capitol Yacht Club COA14 7		,	'			+	0
Severn Back Port Annapolis Marina COA6 9 ft None Severn Back Horn Point Harbor Marina COA8 8 ft None Severn Back Eastport Yacht Center COA11 7 ft None Severn Back Bert Jabin Yacht Yard COA11 7 ft None Severn Back Watergate Pointe Marina COA16 6 ft None Severn Back J Port Marina DNR9 10 ft None Severn Browns Cove Smith's Marina 99 7 ft 75 ft Severn Chesapeake Harbour Chesapeake Harbour Marina 143 7-8 ft None Severn Ego Alley City of Annapolis Pumpout Boat DNR1 N/A None Severn River Direct Annapolis Maryland Capitol Yacht Club COA14 7 ft None Severn Spa The President Point Marina DNR16 7 ft 17 ft Draw Bri Severn Spa Annapolis City Mari	· · · · · · · · · · · · · · · · · · ·	1		-		_	0
Severn Back Horn Point Harbor Marina COA8 8 ft None Severn Back Eastport Yacht Center COA10 5-6 ft None Severn Back Bert Jabin Yacht Yard COA11 7 ft None Severn Back Watergate Pointe Marina COA16 6 ft None Severn Back J Port Marina DNR9 10 ft None Severn Back J Port Marina DNR9 10 ft None Severn Browns Cove Smith's Marina 99 7 ft 75 ft Severn Chesapeake Harbour Chesapeake Harbour Marina 143 7-8 ft None Severn Ego Alley City of Annapolis Pumpout Boat DNR1 N/A None Severn Spa The President Point Marina DNR16 7 ft None Severn Spa The President Point Marina DNR16 7 ft 17 ft Draw Bri Severn Spa The Yacth Basin Co. COA1 <td></td> <td>1</td> <td>·</td> <td>-</td> <td></td> <td></td> <td>0</td>		1	·	-			0
Severn Back Eastport Yacht Center COA10 5-6 ft None Severn Back Bert Jabin Yacht Yard COA11 7 ft None Severn Back Watergate Pointe Marina COA16 6 ft None Severn Back J Port Marina DNR9 10 ft None Severn Browns Cove Smith's Marina 99 7 ft 75 ft Severn Chesapeake Harbour Chesapeake Harbour Marina DNR1 N/A None Severn Ego Alley City of Annapolis Pumpout Boat DNR1 N/A None Severn Spa The President Point Marina DNR16 7 ft None Severn Spa The President Point Marina DNR16 7 ft 17 ft Draw Brit Severn Spa The President Point Marina DNR16 7 ft None Severn Spa The Prach Brit None Severn Spa The None South Severn Spa Annapolis City Marina		1	'	-		-	0
Severn Back Bert Jabin Yacht Yard COA11 7 ft None Severn Back Watergate Pointe Marina COA16 6 ft None Severn Browns Cove Smith's Marina DNR9 10 ft None Severn Browns Cove Smith's Marina 99 7 ft 75 ft Severn Chesapeake Harbour Chesapeake Harbour Marina 143 7.8 ft None Severn Ego Alley City of Annapolis Pumpout Boat DNR1 N/A None Severn Spa The President Point Marina DNR1 N/A None Severn Spa The President Point Marina DNR16 7 ft 17 ft Draw Bri Severn Spa Annapolis City Marina DNR16 7 ft 17 ft None Severn Spa Annapolis City Marina COA3 18 ft None South Brewer Pocahontas Marina 189 6.5 ft None South Gingerville Oak Grove		1		-			0
Severn Back Watergate Pointe Marina COA16 6 ft None Severn Back J Port Marina DNR9 10 ft None Severn Browns Cove Smith's Marina 99 7 ft 75 ft Severn Chesapeake Harbour Chesapeake Harbour Marina 143 7-8 ft None Severn Ego Alley City of Annapolis Pumpout Boat DNR1 N/A None Severn River Direct Annapolis Maryland Capitol Yacht Club COA14 7 ft None Severn Spa The President Point Marina DNR16 7 ft None Severn Spa The Yacht Basin Co. COA1 11 ft None Severn Spa Annapolis City Marina COA3 18 ft None Severn Spa Annapolis City Marina 189 6.5 ft None South Brewer Pocahontas Marina 189 6.5 ft None South Gingerville Oak Grove Marina 185			'			_	0
Severn Back J Port Marina DNR9 10 ft None Severn Browns Cove Smith's Marina 99 7 ft 75 ft Severn Chesapeake Harbour Chesapeake Harbour Marina 143 7-8 ft None Severn Ego Alley City of Annapolis Pumpout Boat DNR1 N/A None Severn River Direct Annapolis Maryland Capitol Vacht Club COA14 7 ft None Severn Spa The President Point Marina DNR16 7 ft 17 ft Draw Br Severn Spa The President Point Marina DNR16 7 ft 17 ft None Severn Spa Annapolis City Marina COA3 18 ft None Severn Spa Annapolis City Marina COA3 18 ft None South Brewer Pocahontas Marina 189 6.5 ft None South Gingerville Oak Grove Marina 145 12 ft 53 ft None South							0
Severn Browns Cove Smith's Marina 99 7 ft 75 ft Severn Chesapeake Harbour Chesapeake Harbour Marina 143 7-8 ft None Severn Ego Alley City of Annapolis Pumpout Boat DNR1 N/A None Severn River Direct Annapolis Maryland Capitol Yacht Club COA14 7 ft None Severn Spa The President Point Marina DNR16 7 ft 17 ft Draw Bri Severn Spa The Yacht Basin Co. COA1 11 ft None Severn Spa Annapolis City Marina COA3 18 ft None South Brewer Pocahontas Marina 189 6.5 ft None South Gingerville Oak Grove Marina 145 12 ft 53 ft South Ramsay Lake Turkey Point Marina 203 9 ft None South Ramsay Lake Morris Marina 208 2 ft None South River Direct Liberty Marina		†	-				0
Severn Chesapeake Harbour Chesapeake Harbour Marina 143 7-8 ft None Severn Ego Alley City of Annapolis Pumpout Boat DNR1 N/A None Severn River Direct Annapolis Maryland Capitol Yacht Club COA14 7 ft None Severn Spa The President Point Marina DNR16 7 ft 17 ft Draw Bri Severn Spa The Yacht Basin Co. COA1 11 ft None None Severn Spa Annapolis City Marina COA3 18 ft None None Severn Spa Annapolis City Marina COA3 18 ft None None Severn Spa Annapolis City Marina 189 6.5 ft None None South George President Point Marina 189 6.5 ft None None South Selver Pocahontas Marina 185 6.5 ft None None South Ramsay Lake Mary Ridge Marina 189 6.5 ft None None South South Ramsay Lake<							1%
SevernEgo AlleyCity of Annapolis Pumpout BoatDNR1N/ANoneSevernRiver DirectAnnapolis Maryland Capitol Yacht ClubCOA147 ftNoneSevernSpaThe President Point MarinaDNR167 ft17 ftDraw BritterSevernSpaThe Yacht Basin Co.COA111 ftNoneSevernSpaAnnapolis City MarinaCOA318 ftNoneSouthBrewerPocahontas Marina1896.5 ftNoneSouthGingervilleOak Grove Marina14512 ft53 ftSouthRamsay LakeTurkey Point Marina2039 ftNoneSouthRamsay LakeMayo Ridge Marina2082 ftNoneSouthRamsay LakeNorris MarinaDNR127 ftNoneSouthRiver DirectLiberty Marina15050 ftNoneSouthSelby BaySelby Bay Yacht Marina1967 ftNoneSouthSelby BayHoliday Pt.Marina #11976 ftNoneSouthSelby BayAnchor Yacht Basin2015 ftNoneWestJohnsShady Oaks Marina2513.5 ftNoneWestParishBackyard Boats2327 ftNoneWestRiver DirectWest River Fuel DockBCC18 ftNoneWestRiver DirectWest River Fuel DockBCC2N/ANoneWestTenthouseWest River Fuel Dock </td <td></td> <td></td> <td></td> <td>_</td> <td></td> <td></td> <td>0</td>				_			0
Severn River Direct Annapolis Maryland Capitol Yacht Club COA14 7 ft None Severn Spa The President Point Marina DNR16 7 ft 17 ft Draw Brist Severn Spa The Yacht Basin Co. COA1 11 ft None Severn Spa Annapolis City Marina COA3 18 ft None South Brewer Pocahontas Marina 189 6.5 ft None South Gingerville Oak Grove Marina 145 12 ft 53 ft South Ramsay Lake Turkey Point Marina 203 9 ft None South Ramsay Lake Mayo Ridge Marina 208 2 ft None South Ramsay Lake Norris Marina DNR12 7 ft None South River Direct Liberty Marina 150 50 ft None South River Direct Liberty Marina 196 7 ft None South Selby Bay Holiday Pt. Marina #1 197 </td <td></td> <td>· ·</td> <td>'</td> <td>-</td> <td></td> <td></td> <td>0</td>		· ·	'	-			0
Severn Spa The President Point Marina DNR16 7 ft 17 ft Draw Bri Severn Spa The Yacht Basin Co. COA1 11 ft None Severn Spa Annapolis City Marina COA3 18 ft None South Brewer Pocahontas Marina 145 12 ft 53 ft South Gingerville Oak Grove Marina 145 12 ft 53 ft South Ramsay Lake Turkey Point Marina 203 9 ft None South Ramsay Lake Mayo Ridge Marina 208 2 ft None South Ramsay Lake Norris Marina DNR12 7 ft None South Ramsay Lake Norris Marina DNR12 7 ft None South River Direct Liberty Marina 150 50 ft None South River Direct Liberty Marina 196 7 ft None South Selby Bay Hollday Pt.Marina #1 197 6 ft			' '	-	1 1		0
SevernSpaThe Yacht Basin Co.COA111 ftNoneSevernSpaAnnapolis City MarinaCOA318 ftNoneSouthBrewerPocahontas Marina1896.5 ftNoneSouthGingervilleOak Grove Marina14512 ft53 ftSouthRamsay LakeTurkey Point Marina2039 ftNoneSouthRamsay LakeMayo Ridge Marina2082 ftNoneSouthRamsay LakeNorris MarinaDNR127 ftNoneSouthRiver DirectLiberty Marina15050 ftNoneSouthSelby BaySelby Bay Yacht Marina1967 ftNoneSouthSelby BayHoliday Pt.Marina#11976 ftNoneSouthSelby BayAnchor Yacht Basin2015 ftNoneWestJohnsShady Oaks Marina2513.5 ftNoneWestParishBackyard Boats2327 ftNoneWestRiver DirectWest River Fuel DockBCC18 ftNoneWestRiver DirectWest River Fuel DockBCC2N/ANoneWestRiver DirectWest River Pacht Harbour2457 ftNoneWestTenthouseWest River Yacht Harbour23110 ftNoneWestTenthouseHartge Yacht Harbour2435 ftNoneRhodeCadleCasa Rio Marina2166 ftNoneRhode			' '	-		1	
SevernSpaAnnapolis City MarinaCOA318 ftNoneSouthBrewerPocahontas Marina1896.5 ftNoneSouthGingervilleOak Grove Marina14512 ft53 ftSouthRamsay LakeTurkey Point Marina2039 ftNoneSouthRamsay LakeMayo Ridge Marina2082 ftNoneSouthRamsay LakeNorris MarinaDNR127 ftNoneSouthRiver DirectLiberty Marina15050 ftNoneSouthSelby BaySelby Bay Yacht Marina1967 ftNoneSouthSelby BayHoliday Pt.Marina#11976 ftNoneSouthSelby BayAnchor Yacht Basin2015 ftNoneWestJohnsShady Oaks Marina2513.5 ftNoneWestParishBackyard Boats2327 ftNoneWestRiver DirectWest River Fuel DockBCC18 ftNoneWestRiver DirectWest River Fuel DockBCC2N/ANoneWestRiver DirectWestRhode Riverkeeper Pumpout BoatBCC2N/ANoneWestTenthouseWest River Yacht Harbour23110 ftNoneWestTenthouseHartge Yacht Harbour2435 ftNoneRhodeCadleCasa Rio Marina2166 ftNoneRhodeWhitemarshRhode River Marina2115 ftNone		· ·		-			0 Draw Bridge
SouthBrewerPocahontas Marina1896.5 ftNoneSouthGingervilleOak Grove Marina14512 ft53 ftSouthRamsay LakeTurkey Point Marina2039 ftNoneSouthRamsay LakeMayo Ridge Marina2082 ftNoneSouthRamsay LakeNorris MarinaDNR127 ftNoneSouthRiver DirectLiberty Marina15050 ftNoneSouthSelby BaySelby Bay Yacht Marina1967 ftNoneSouthSelby BayHoliday Pt.Marina #11976 ftNoneSouthSelby BayAnchor Yacht Basin2015 ftNoneWestJohnsShady Oaks Marina2513.5 ftNoneWestParishBackyard Boats2327 ftNoneWestRiver DirectWest River Fuel DockBCC18 ftNoneWestRiver DirectWest River Fuel DockBCC2N/ANoneWestRiver DirectWest River West River Puel DockBCC2N/ANoneWestSouthChesapeake Yacht Club2457 ftNoneWestTenthouseWest River Yacht Harbour23110 ftNoneWestTenthouseHartge Yacht Harbour2435 ftNoneRhodeCadleCasa Rio Marina2197 ftNoneRhodeWhitemarshRhode River Marina2115 ftNone <td></td> <td>· ·</td> <td></td> <td>-</td> <td></td> <td>_</td> <td>0</td>		· ·		-		_	0
SouthGingervilleOak Grove Marina14512 ft53 ftSouthRamsay LakeTurkey Point Marina2039 ftNoneSouthRamsay LakeMayo Ridge Marina2082 ftNoneSouthRamsay LakeNorris MarinaDNR127 ftNoneSouthRiver DirectLiberty Marina15050 ftNoneSouthSelby BaySelby Bay Yacht Marina1967 ftNoneSouthSelby BayHoliday Pt.Marina#11976 ftNoneSouthSelby BayAnchor Yacht Basin2015 ftNoneWestJohnsShady Oaks Marina2513.5 ftNoneWestJohnsShady Oaks Marina2513.5 ftNoneWestParishBackyard Boats2327 ftNoneWestRiver DirectWest River Fuel DockBCC18 ftNoneWestRiver DirectWestRhode Riverkeeper Pumpout BoatBCC2N/ANoneWestSouthChesapeake Yacht Club2457 ftNoneWestTenthouseWest River Yacht Harbour23110 ftNoneWestTenthouseHartge Yacht Harbour2435 ftNoneRhodeCadleCase Rio Marina2197 ftNoneRhodeWhitemarshRhode River Marina2166 ftNoneRhodeWhitemarshHoliday Hill Marina2105 ftNone <td></td> <td>· ·</td> <td>' '</td> <td>-</td> <td></td> <td></td> <td>0</td>		· ·	' '	-			0
SouthRamsay LakeTurkey Point Marina2039 ftNoneSouthRamsay LakeMayo Ridge Marina2082 ftNoneSouthRamsay LakeNorris MarinaDNR127 ftNoneSouthRiver DirectLiberty Marina15050 ftNoneSouthSelby BaySelby Bay Yacht Marina1967 ftNoneSouthSelby BayHoliday Pt.Marina #11976 ftNoneSouthSelby BayAnchor Yacht Basin2015 ftNoneWestJohnsShady Oaks Marina2513.5 ftNoneWestParishBackyard Boats2327 ftNoneWestRiver DirectWest River Fuel DockBCC18 ftNoneWestRiver DirectWest River Reeper Pumpout BoatBCC2N/ANoneWestSouthChesapeake Yacht Club2457 ftNoneWestTenthouseWest River Yacht Harbour23110 ftNoneWestTenthouseHartge Yacht Harbour2435 ftNoneRhodeCadleCadle Creek Marina2197 ftNoneRhodeWhitemarshRhode River Marina2166 ftNoneRhodeWhitemarshHoliday Hill Marina2105 ftNone		1		-		-	2%
SouthRamsay LakeMayo Ridge Marina2082 ftNoneSouthRamsay LakeNorris MarinaDNR127 ftNoneSouthRiver DirectLiberty Marina15050 ftNoneSouthSelby BaySelby Bay Yacht Marina1967 ftNoneSouthSelby BayHoliday Pt.Marina#11976 ftNoneSouthSelby BayAnchor Yacht Basin2015 ftNoneWestJohnsShady Oaks Marina2513.5 ftNoneWestParishBackyard Boats2327 ftNoneWestRiver DirectWest River Fuel DockBCC18 ftNoneWestRiver DirectWestRhode Riverkeeper Pumpout BoatBCC2N/ANoneWestSouthChesapeake Yacht Club2457 ftNoneWestTenthouseWest River Yacht Harbour23110 ftNoneWestTenthouseHartge Yacht Harbour2435 ftNoneRhodeCadleCadle Creek Marina2197 ftNoneRhodeWhitemarshRhode River Marina2166 ftNoneRhodeWhitemarshHoliday Hill Marina2105 ftNone		<u> </u>		-			0
SouthRamsay LakeNorris MarinaDNR127 ftNoneSouthRiver DirectLiberty Marina15050 ftNoneSouthSelby BaySelby Bay Yacht Marina1967 ftNoneSouthSelby BayHoliday Pt.Marina #11976 ftNoneSouthSelby BayAnchor Yacht Basin2015 ftNoneWestJohnsShady Oaks Marina2513.5 ftNoneWestParishBackyard Boats2327 ftNoneWestRiver DirectWest River Fuel DockBCC18 ftNoneWestRiver DirectWestRhode Riverkeeper Pumpout BoatBCC2N/ANoneWestSouthChesapeake Yacht Club2457 ftNoneWestTenthouseWest River Yacht Harbour23110 ftNoneWestTenthouseHartge Yacht Harbour2435 ftNoneRhodeCadleCadle Creek Marina2197 ftNoneRhodeCadleCasa Rio Marina2166 ftNoneRhodeWhitemarshRhode River Marina2115 ftNoneRhodeWhitemarshHoliday Hill Marina2105 ftNone		· ·	'				0
South River Direct Liberty Marina 150 50 ft None South Selby Bay Selby Bay Yacht Marina 196 7 ft None South Selby Bay Holiday Pt. Marina #1 197 6 ft None South Selby Bay Anchor Yacht Basin 201 5 ft None West Johns Shady Oaks Marina 251 3.5 ft None West Parish Backyard Boats 232 7 ft None West River Direct West River Fuel Dock BCC1 8 ft None West River Direct WestRhode Riverkeeper Pumpout Boat BCC2 N/A None West South Chesapeake Yacht Club 245 7 ft None West Tenthouse West River Yacht Harbour 231 10 ft None West Tenthouse Hartge Yacht Harbour 243 5 ft None Rhode Cadle Cadle Creek Marina 210 5 ft None Rhode Whitemarsh Rhode River Marina 211 5 ft None Rhode Whitemarsh Rhode River Marina 210 5 ft None		· ·					0
SouthSelby BaySelby Bay Yacht Marina1967 ftNoneSouthSelby BayHoliday Pt. Marina #11976 ftNoneSouthSelby BayAnchor Yacht Basin2015 ftNoneWestJohnsShady Oaks Marina2513.5 ftNoneWestParishBackyard Boats2327 ftNoneWestRiver DirectWest River Fuel DockBCC18 ftNoneWestRiver DirectWestRhode Riverkeeper Pumpout BoatBCC2N/ANoneWestSouthChesapeake Yacht Club2457 ftNoneWestTenthouseWest River Yacht Harbour23110 ftNoneWestTenthouseHartge Yacht Harbour2435 ftNoneRhodeCadleCadle Creek Marina2197 ftNoneRhodeCadleCasa Rio Marina2166 ftNoneRhodeWhitemarshRhode River Marina2115 ftNoneRhodeWhitemarshHoliday Hill Marina2105 ftNone							0
SouthSelby BayHoliday Pt.Marina #11976 ftNoneSouthSelby BayAnchor Yacht Basin2015 ftNoneWestJohnsShady Oaks Marina2513.5 ftNoneWestParishBackyard Boats2327 ftNoneWestRiver DirectWest River Fuel DockBCC18 ftNoneWestRiver DirectWestRhode Riverkeeper Pumpout BoatBCC2N/ANoneWestSouthChesapeake Yacht Club2457 ftNoneWestTenthouseWest River Yacht Harbour23110 ftNoneWestTenthouseHartge Yacht Harbour2435 ftNoneRhodeCadleCadle Creek Marina2197 ftNoneRhodeCadleCasa Rio Marina2166 ftNoneRhodeWhitemarshRhode River Marina2115 ftNoneRhodeWhitemarshHoliday Hill Marina2105 ftNone			,				0
SouthSelby BayAnchor Yacht Basin2015 ftNoneWestJohnsShady Oaks Marina2513.5 ftNoneWestParishBackyard Boats2327 ftNoneWestRiver DirectWest River Fuel DockBCC18 ftNoneWestRiver DirectWestRhode Riverkeeper Pumpout BoatBCC2N/ANoneWestSouthChesapeake Yacht Club2457 ftNoneWestTenthouseWest River Yacht Harbour23110 ftNoneWestTenthouseHartge Yacht Harbour2435 ftNoneRhodeCadleCadle Creek Marina2197 ftNoneRhodeCadleCasa Rio Marina2166 ftNoneRhodeWhitemarshRhode River Marina2115 ftNoneRhodeWhitemarshHoliday Hill Marina2105 ftNone		· · · ·		-		-	0
WestJohnsShady Oaks Marina2513.5 ftNoneWestParishBackyard Boats2327 ftNoneWestRiver DirectWest River Fuel DockBCC18 ftNoneWestRiver DirectWestRhode Riverkeeper Pumpout BoatBCC2N/ANoneWestSouthChesapeake Yacht Club2457 ftNoneWestTenthouseWest River Yacht Harbour23110 ftNoneWestTenthouseHartge Yacht Harbour2435 ftNoneRhodeCadleCadle Creek Marina2197 ftNoneRhodeCadleCasa Rio Marina2166 ftNoneRhodeWhitemarshRhode River Marina2115 ftNoneRhodeWhitemarshHoliday Hill Marina2105 ftNone							0
WestParishBackyard Boats2327 ftNoneWestRiver DirectWest River Fuel DockBCC18 ftNoneWestRiver DirectWestRhode Riverkeeper Pumpout BoatBCC2N/ANoneWestSouthChesapeake Yacht Club2457 ftNoneWestTenthouseWest River Yacht Harbour23110 ftNoneWestTenthouseHartge Yacht Harbour2435 ftNoneRhodeCadleCadle Creek Marina2197 ftNoneRhodeCadleCasa Rio Marina2166 ftNoneRhodeWhitemarshRhode River Marina2115 ftNoneRhodeWhitemarshHoliday Hill Marina2105 ftNone		<u> </u>					0
WestRiver DirectWest River Fuel DockBCC18 ftNoneWestRiver DirectWestRhode Riverkeeper Pumpout BoatBCC2N/ANoneWestSouthChesapeake Yacht Club2457 ftNoneWestTenthouseWest River Yacht Harbour23110 ftNoneWestTenthouseHartge Yacht Harbour2435 ftNoneRhodeCadleCadle Creek Marina2197 ftNoneRhodeCadleCasa Rio Marina2166 ftNoneRhodeWhitemarshRhode River Marina2115 ftNoneRhodeWhitemarshHoliday Hill Marina2105 ftNone			,				0
West River Direct WestRhode Riverkeeper Pumpout Boat BCC2 N/A None West South Chesapeake Yacht Club 245 7 ft None West Tenthouse West River Yacht Harbour 231 10 ft None West Tenthouse Hartge Yacht Harbour 243 5 ft None Rhode Cadle Cadle Creek Marina 219 7 ft None Rhode Cadle Casa Rio Marina 216 6 ft None Rhode Whitemarsh Rhode River Marina 211 5 ft None Rhode Whitemarsh Holiday Hill Marina 210 5 ft None							0
WestSouthChesapeake Yacht Club2457 ftNoneWestTenthouseWest River Yacht Harbour23110 ftNoneWestTenthouseHartge Yacht Harbour2435 ftNoneRhodeCadleCadle Creek Marina2197 ftNoneRhodeCadleCasa Rio Marina2166 ftNoneRhodeWhitemarshRhode River Marina2115 ftNoneRhodeWhitemarshHoliday Hill Marina2105 ftNone						_	0
WestTenthouseWest River Yacht Harbour23110 ftNoneWestTenthouseHartge Yacht Harbour2435 ftNoneRhodeCadleCadle Creek Marina2197 ftNoneRhodeCadleCasa Rio Marina2166 ftNoneRhodeWhitemarshRhode River Marina2115 ftNoneRhodeWhitemarshHoliday Hill Marina2105 ftNone			, ,		1		0
WestTenthouseHartge Yacht Harbour2435 ftNoneRhodeCadleCadle Creek Marina2197 ftNoneRhodeCadleCasa Rio Marina2166 ftNoneRhodeWhitemarshRhode River Marina2115 ftNoneRhodeWhitemarshHoliday Hill Marina2105 ftNone							0
Rhode Cadle Cadle Creek Marina 219 7 ft None Rhode Cadle Casa Rio Marina 216 6 ft None Rhode Whitemarsh Rhode River Marina 211 5 ft None Rhode Whitemarsh Holiday Hill Marina 210 5 ft None							
Rhode Cadle Casa Rio Marina 216 6 ft None Rhode Whitemarsh Rhode River Marina 211 5 ft None Rhode Whitemarsh Holiday Hill Marina 210 5 ft None				-			0
RhodeWhitemarshRhode River Marina2115 ftNoneRhodeWhitemarshHoliday Hill Marina2105 ftNone				_		-	0
Rhode Whitemarsh Holiday Hill Marina 210 5 ft None				-		+	
							0
Rhode Whitemarsh Bluewater Marina 212 10 ft None			'				0

2.5 Facility Waste Treatment Methods

The map on the following page shows marinas with public pump-out facilities in relation to sewage service areas. Of the 56 marinas, 11 use septic systems and 45 are connected to the county's sewer system.

The marinas that use septic systems are managed by Onsite Sewage Disposal System (OSDS). Each marina with an OSDS has site-specific parameters, meaning that its OSDS is designed specifically for that area. All marinas with OSDSs will require occasional pump-outs; the schedule is dependent upon the site-specific size of the holding tanks. Table 2.5.1 shows whether the marinas with public pump-outs use the public sewer or holding tanks. If the marina is served by the public sewer, its waste is simply discharged directly into the public sewer system.

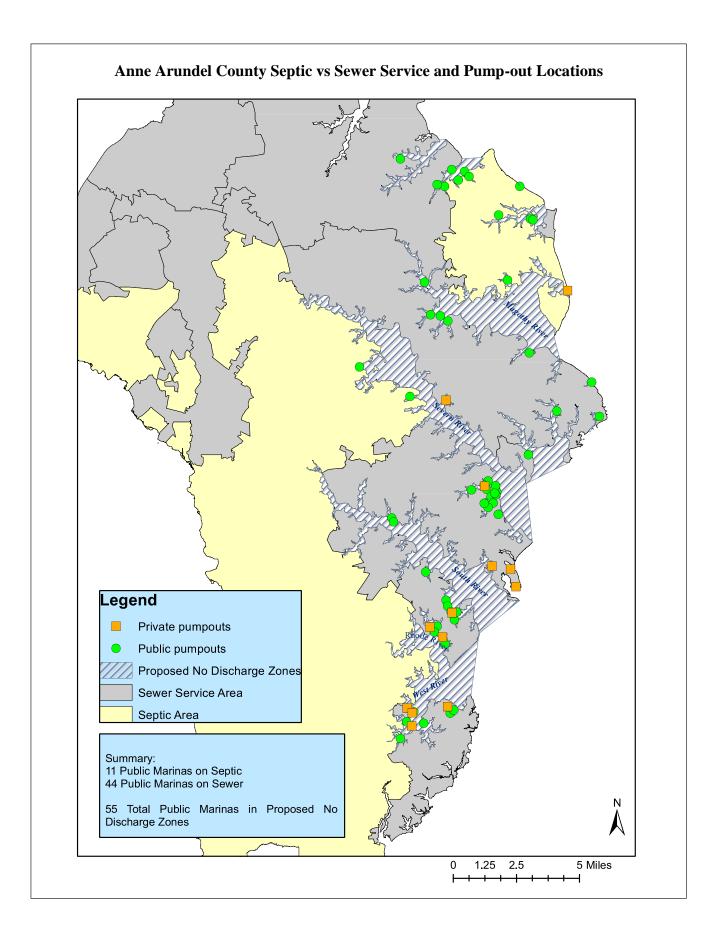


Table 2.5.1: Marina Disposal Methods

River	Creek	Marina	Map Code	Disposal
Patapsco	Bodkin	Pleasure Cove Marina	26	Holding Tank
Patapsco	Bodkin	Ventnor Marine Service	27	Holding Tank
Patapsco	Bodkin	Hammock Island Marina	29	Holding Tank
Patapsco	River Direct	Atlantic Marina Resort	18	Holding Tank
Patapsco	Rock	Blake's Bar Harbor Marina	11	Direct Sewege
Patapsco	Rock	Maryland Yacht Club	12	Holding Tank
Patapsco	Rock	Fairview Marina	13	Holding Tank
Patapsco	Rock	White Rocks Marina	14	Holding Tank
Patapsco	Rock	Oak Harbour Marina	19	Holding Tank
Patapsco	Rock	Pasadena Yacht Yard (PYY marine)	DNR14	Direct Sewege
Patapsco	Stoney	Nabbs Creek Marina	8	Direct Sewege
Magothy	Cypress	Cypress Marina, Inc.	66	Direct Sewege
Magothy	Cypress	Magothy Marina, Inc.	70	Direct Sewege
Magothy	Deep	Fairwinds Marina	91	Direct Sewege
Magothy	Gray's	Atlantic Marina on the Magothy	38	Holding Tank
Magothy	Mill	Ferry Point Marina and Yachtyard	73	Direct Sewege
Magothy	River Direct	Hamilton Harbour Marina and Boatworks	39	Direct Sewege
Chesapeake Bay	Mezick Ponds	Sandy Point Marina	116	Direct Sewege
Chesapeake Bay	Mill	John L. Dunning Memorial Pier	DNR8	Direct Sewege
Chesapeake Bay	Podickory	Podickory Point Yacht and Beach Club	102	Direct Sewege
Chesapeake Bay	Whitehall	Scandia Marine Center	111	Direct Sewege
Severn	Back	Mears Marina Annapolis	COA5	Direct Sewege
Severn	Back	Port Annapolis Marina	COA6	Direct Sewege
Severn	Back	Horn Point Harbor Marina	COA8	Direct Sewege
Severn	Back	Eastport Yacht Center	COA10	Direct Sewege
Severn	Back	Bert Jabin Yacht Yard	COA11	Direct Sewege
Severn	Back	Watergate Pointe Marina	COA16	Direct Sewege
Severn	Back	J Port Marina	DNR9	Direct Sewege
Severn	Browns Cove	Smith's Marina	99	Holding Tank
Severn	Chesapeake Harbour	Chesapeake Harbour Marina	143	Direct Sewege
Severn	Ego Alley	City of Annapolis Pumpout Boat	DNR1	Direct Sewege
Severn	River Direct	Annapolis Maryland Capitol Yacht Club	COA14	Direct Sewege
Severn	Spa	The President Point Marina	DNR16	Direct Sewege
Severn	Spa	The Yacht Basin Co.	COA1	Direct Sewege
Severn	Spa	Annapolis City Marina	COA3	Direct Sewege
South	Brewer	Pocahontas Marina	189	Direct Sewege
South	Gingerville	Oak Grove Marina	145	Direct Sewege
South	Ramsay Lake	Turkey Point Marina	203	Direct Sewege
South	Ramsay Lake	Mayo Ridge Marina	208	Direct Sewege
South	Ramsay Lake	Norris Marina	DNR12	Direct Sewege
South	River Direct	Liberty Marina	150	Direct Sewege
South	Selby Bay	Selby Bay Yacht Marina	196	Direct Sewege
South	Selby Bay	Holiday Pt.Marina #1	197	Direct Sewege
South	Selby Bay	Anchor Yacht Basin	201	Direct Sewege
West	Johns	Shady Oaks Marina	251	Direct Sewege
West	Parish	Backyard Boats	232	Direct Sewege
West	River Direct	West River Fuel Dock	BCC1	Direct Sewege
West	River Direct	WestRhode Riverkeeper Pumpout Boat	BCC2	Direct Sewege
West	South	Chesapeake Yacht Club	245	Direct Sewege
West	Tenthouse	West River Yacht Harbour	231	Direct Sewege
West	Tenthouse	Hartge Yacht Harbour	243	Direct Sewege
Rhode	Cadle	Cadle Creek Marina	219	Direct Sewege
Rhode	Cadle	Casa Rio Marina	216	Direct Sewege
Rhode	Whitemarsh	Rhode River Marina	211	Direct Sewege
Rhode	Whitemarsh	Holiday Hill Marina	210	Direct Sewege
			-10	

3.0 Vessel Population and Usage Information

3.1 Vessel Population

An estimate of the number of boats in Anne Arundel County waters must encompass three types of information. First, and most common, are vessels registered in the State of Maryland through the Department of Natural Resources (DNR). Second, some vessels located in the proposed no discharge zone are documented by the U.S. Coast Guard and reported to be in Anne Arundel waters. Finally, at any given time, vessels are in transit through these waters, but are not registered in Maryland or documented as "local" by the Coast Guard.

A separate source of information was used for each of these three categories of vessels.

First, the Department of Natural Resources provided data, shown in Table A.2.1 of the Appendix, giving the count of boats registered in Maryland by zip code and by size. The data were requested for all 42 zip codes in Anne Arundel County. Although some MD vessels registered to owners in Anne Arundel County are operated elsewhere and some registered to owners in other counties are operated in Anne Arundel, this procedure seems a reasonable basis for estimation. The DNR data separate vessels by four length categories consistent with the requirements of this application. The results of this category provide an estimate of 21,712 registered vessels in the county.

Second, the website www.BoatInfoWorld.com provided the number of documented boats in the Anne Arundel County area by zip code and size. The appendix (Table A.2.2) provides the raw data. As with the data for registered vessels, this information is broken down into four consistent lengths. The total number of documented vessels is estimated at 4,990.

The estimated number of transient vessels is derived from manipulating the number from Douglas Lipton's 2005 study of transient vessels in Maryland.⁶

First, the relationship between total Anne Arundel County-registered boats and total Maryland-registered boats was calculated from the Coast Guard's 2011 National Recreational Boating Survey, which found a total of 184,796 registered vessels in Maryland. Equation E.1 shows this process.

$$\frac{\textit{Total AA County Registered}}{\textit{Total MD Registered}} = \frac{21,712}{184,796} \approx 0.117497 \sim 11.8\% \, \textit{MD boats are AA County} \qquad \text{E.1}$$

Next, this ratio was applied to the data for transient vessels in Maryland in 2011⁷, by multiplying each number by the fraction determined above. Table A.2.3 in the appendix list the raw data from the Lipton⁶ study. From the table in the study, the total number of transients over 40' long was used, while the number of transients in any other size category was estimated because the data given were not sufficiently specific. For example, the number of transient sailboats was split

into two categories: those longer than 40' and those shorter or equal to 39'. It was estimated that this number would fall into the category of boats ranging from 26 to 40' long. Table 3.1 shows the placement of each length category.

Table 3.1: Length Categories Transferred from Study to Report

Length Category from Study ⁶ (in feet)	Put into which category (in feet)
Power Boats ≤ 29	16 to < 26
Power Boats 30 – 39	26 to < 40
Power Boats 40 – 49	> 40
Power Boats 50 – 59	> 40
Power Boats 60+	> 40
Sailboats ≤ 39	26' to < 40
Sailboats 40+	> 40

After these decisions were made, 11.8 percent of each category was found, shown in Table 3.2 below.

Table 3.2: Final Transient Count

Length in feet	Maryland Transients	AA County Transients
> 40	8,691	1,026
26 to < 40	13,298	1,569
16 to < 26	4,168	492
< 16	0	0
TOTAL	26,157	3,087

Table 3.3 shows all of the data gathered for estimating the total number of vessels in the Anne Arundel County.

Table 3.3: Vessel Population Estimates for Anne Arundel County

Vessel Length	Number of Registered Vessels	Number of Documented Vessels ⁵	Estimated Number of Transient Vessels	Total Estimated Number of Vessels
> 40'	736	1,466	1,026	3,228
26' to < 40'	4,070	3,433	1,569	9,072
16' to < 26'	9,724	91	492	10,307
< 16'	7,182	0	0	7,182
TOTAL	21,712	4,990	3,087	29,789

3.2 Vessel Usage: Recreational and Commercial

The methods used above to estimate the vessel population of Anne Arundel County does not distinguish between vessels used for purely recreational versus commercial purposes. However, recognizing the special requirements of certain types of commercial vessels with regards to marine sanitation, a telephone- and internet-based survey was conducted to identify commercial vessels in each of the 13 waterbodies the proposed no discharge zone.

To summarize the survey findings, commercial vessels that operate within the proposed no discharge zone can be categorized into three broad classes. First are watermen's vessels dedicated to fishing, shellfishing, and crabbing. Approximately 50 watermen belong to the Anne Arundel Watermen's Association. Not all of them operate their own vessels, and not all watermen are members of the association, but 50 may serve as a rough estimate of this class of commercial vessels. In some cases, these vessels are available for charter by the public with a professional captain, typically for day fishing.

The second category of commercial vessels are those available for rent or charter, normally from companies located in marinas. The specifics vary widely, but in general these vessels are essentially identical to their "recreational" equivalents with respect to marine sanitation devices. This category includes the water taxis that operate in the Annapolis harbor, making short trips that do not require the vessels to have MSDs aboard.

The third category of commercial vessels focus on three firms operating cruise ships: American Cruise Lines and Blount Small Ship Adventures, whose ships stop at Annapolis in the course of Chesapeake bay-wide cruises, and Watermark Journey, which operates ships based in Annapolis.

1. Stoney Creek

No commercial operations identified.

2. Rock Creek

No commercial operations identified.

3. Atlantic Marina Resort

Annapolis Boat Club, https://annapolisboatclub.com
 210 Knollwood Dr., Pasadena, MD 21122
 Phone 443 261 0741
 Membership organization with access to a fleet of Nauticstar outboard boats

4. Bodkin Creek

No commercial operations identified.

5. Magothy and Little Magothy Rivers

■ *Down Time* Charters <u>Https://downtimecharters.com</u> Phone 443 995 8666

7am - 1pm

29' C-Hoak out boat Fishing w/Captain- Operations out of Fairwinds Marina 1000 Fairwinds Dr Annapolis Md 21409

6. Podickory Creek

There are no commercial boating operations in Podickory Creek.

- 7. Sandy Point/Mezick Ponds
- 8. Whitehall Bay
- 9. Severn River
- American Cruise Lines
 741 Boston Post Rd Suite 200
 Guilford, CT 06437

By far the largest ships that enter the proposed No Discharge Zone in the Severn River are three passenger ships of American Cruise Lines: the 100-guest *American Star* and *Independence* and the 175-guest *American Constitution*. Under normal operations, these ships make a seven-day round-trip "Chesapeake Cruise" from Baltimore to Yorktown/Williamsburg, stopping at Annapolis on Day 6. The ships normally arrive at approximately 6:30-7:00 a.m. and depart for Baltimore about 12 hours later, anchoring in the outer reaches of the outer harbor of Annapolis. All of the American Cruise Line ships operating in the Chesapeake Bay have sufficient on-board sewage holding tank capacity to avoid any waste discharge in the Severn River and would subsequently discharge while underway in the main stem of the Bay.

Blount Small Ship Adventures
 Warren, RI, Phone 401 247 0955

In 2019 Blount began a 10-day Chesapeake Bay cruise using the 84-passenger *Grande Mariner*. The cruise includes a one-day stopover in Annapolis. All Blount ships are designed to operate in No Discharge Zones and are built with 48-hour holding tank capacity for full passenger loads.

Watermark Journeys
 Annapolis, MD 21403, www.watermarkjourney.com

Watermark operates 13 commercial vessels including several water taxis operating in Annapolis harbor up to larger vessels that offer cruises to Baltimore and St. Michaels. The highest-profile vessel is the Harbor Queen, operating from Annapolis City Dock and offering short tours of the harbor and adjoining Severn River. The vessel, which watermark purchased in the late 1960s, cannot be operated successfully with a holding tank unless there were a pump-out facility at Annapolis City Dock. For this reason, The Severn River Association and the City Dock Action Committee recommend that the City of Annapolis install a commercial pump-out facility at City Dock.

- Annapolis Electric Boat Rentals, http://aebrentals.com
 3 Electric boats, 22', seat 10
 1-5 hour rental
- Capital SUP
- <u>Kayak Annapolis, www.kayakannapolistours.com</u>
 900 Truxton Park Rd., Annapolis, MD 21403, Phone 443 949 0773
 Rental and guided history tours
- Annapolis Canoe and Kayak, www.annapoliscanoeandkayak.com
 Phone 443 263 2303
- Pirate Adventures on the Chesapeake, <u>www.chesapeakepirates.com</u> 311 3rd St., Annapolis MD 21403
 Phone 410 263 0002
 Owner: Mike Tomasini

1 Pirate ship

- Schooner Woodwind
 80 Compromise St, Annapolis MD 21401
 Phone 410 263 7837
- 2-74' Schooners- up to 4 times daily from Annapolis waterfront hotel Public and Private cruises
 - Schooner Liberté
 Capt. Chris & Jane Tietje
 theliberte@gmail.com
 Phone 410 263 8234
 - Annapolis Boat Club https://annapolisboatclub.com
 7082 Bembe Beach Rd Annapolis Md Suite 204 21403
 Phone 443 263 0741

J-World

J/80 Sail boat Lessons and races

- Chesapeake Boating Club
- Cruise Annapolis https://cruiseannapolis.com
 222 Severn Ave Annapolis, Md 21403
 Phone 443 203 4112

20 + Charter sail boats

10. Oyster Creek

No commercial operations identified.

11. Fishing Creek

US Coast Guard Station Annapolis is located on Fishing Creek. No commercial operations identified.

12. South River

- South River Boat Rentals, <u>www.southriverboatreantals.com</u>
- Quiet Waters Park

Bike and Boat Rental

• Pier 7 Resort Marina, <u>www.piersevenmarina.com</u>.

48 South Severn Rd, Edgewater, MD 20732, Phone 410 956 2288

Rental of crewed Gemini catamaran sailboats, 35', 37', and 39' long, and rental and instruction in stand up paddleboards.

CareFree Boat Club, https://carefreeboats.com . Located at Oak Grove Marina, 2820 Solomons Island Rd, Edgewater, MD 21037, Phone 866 332 9048. Membership organization offering access to a fleet of 19 inboard boats 22-28' long.

13. West and Rhode Rivers

3.3 Adequate Pump Out Facilities

3.4 shows the process in determining the estimated number of pump-out facilities required, following the instructions on page 4-34 of the EPA's no discharge zone application guide. The estimated number of required pump-out facilities rounds to 31. The total number of pump-out facilities available to the public is 56— nearly double the number of required pump-out facilities, not counting the 13 pump-out facilities available to those who own slips at private marinas.

Table 3.4: Estimate of Required Pump-out Facilities

Step	Direction	Answer
1	Enter # of vessels 26' to < 40' long	9,072
2	Enter percent of 26' to < 40' vessels with holding tanks	45% ⁸
2a	Calculate estimated no. of 26' to < 40' vessels with holding tanks (multiply 1 by 2)	4,082.4
3	Enter # of vessels > 40' long	3,228
3a	Calculate estimated total no. vessels with holding tanks (add 2a with 3)	7,310.4
4	Enter estimated peak occupancy rate (if unknown, use 40%)	40%
4a	Calculate estimated no. of vessels requiring pump-out facilities (multiply 3a by 4)	2,924.16
5	Enter average no. of vessels served per hour at pump-out (in unknown, use 4)	4
6	Enter average no. of hours of operation per weekend (in unknown, use 24)	24
6a	Calculate estimated no. of vessels served per pump-out facility (multiply 5 by 6)	96
6b	Calculated estimated no. of required pump-out facilities (divide 4a by 6a)	31

Table 3.5 shows the process to determine the estimated number of dump stations required, following the instructions on page 4 – 35 of the EPA's no discharge zone application guide. The estimated number of required dump stations rounds to 4. The number of dump stations available to the public is 12—three times the required number. The marinas with dump stations for portable toilets include: Hammock Island Marina on Bodkin Creek; Magothy Marina, and Hamilton Harbour Marina and Boatworks on the Magothy; Podickory Point Yacht Club on the Chesapeake Bay; Chesapeake Harbour Marina, President Point Marina, and Annapolis City Marina on the Severn; Mayo Ridge Marina, Selby Yacht Basin, and Holiday Point Marina on the South; and West River Yacht Harbor and Hartge Yacht Harbour on the West.

Table 3.5: Estimate of Required Dump Stations

Step	Direction	Answer
1	Enter # of vessels 16' to < 26' feet long	10,307
2	Enter percent of 16' to < 26' vessels with	24%8
	portable toilets	
2a	Calculate estimated total no. of vessels with	2,473.68
	portable toilets (multiply 1 by 2)	
3	Enter estimated peak occupancy rate (if	40%
	unknown, use 40%)	
3a	Calculate estimated no. of vessels requiring	989.47
	dump stations (multiply 2a by 3)	
4	Enter average no. of vessels served per hour at	12
	dump station (in unknown, use 12)	
5	Enter average no. of hours of operation per	24
	weekend (if unknown, use 24)	
5a	Calculate estimated no. of vessels served per	288
	dump station (multiply 4 by 5)	
5b	Calculate estimated no. of dump stations required	3.44
	(divide 3b by 5a)	

4.0 Other Information

This section provides additional information on the public education program (Section 4.1), a summary of the City of Annapolis's ordinance concerning its harbor (Section 4.2), and how the no discharge zone will be enforced after the application is approved by the EPA (Section 4.3).

4.1 Public Education Plan

The tremendously successful partnership between EPA and Maryland DNR has created the conditions which have made this no discharge zone application possible. First, DNR administers grants to marinas—comprised of 75 percent Clean Vessel Act funds awarded to the state by the U.S. Fish & Wildlife Service and 25 percent state special funds—to install marine sewage pumpout facilities. These grants have resulted in 36 marinas in Anne Arundel County that currently operate grant-funded pump-out facilities. Second, among these marinas with pump-out facilities, 30 have received certification as Clean Marinas. Third, the DNR Clean Boating program has produced a wide array of boater education materials disseminated throughout the state.

4.1.1 Anne Arundel County

Anne Arundel County has fully embraced the Clean Boating program and promotes it through the county's website at http://www.aacounty.org/departments/public-works/wprp/clean-boating/index.html. These pages are found in the Watershed Protection and Restoration Program (WPRP), a unit of the Public Works Department.

Although no WPRP staff have direct responsibility for promoting the Clean (or "Responsible") Boating program, the primary responsibility falls to the Anne Arundel Economic Development Corporation (AAECD), which has one staff member who serves as liaison to a citizens' advisory body, the Maritime Industry Advisory Board.

Separately, Anne Arundel County is served by the Severn River Commission, established to advise the county and City of Annapolis on measures to preserve the Severn as a "Scenic" River. Both of these advisory bodies have played active roles in supporting the development of this application, and they will play important roles in developing educational materials to implement the no discharge zones.

4.1.2 City of Annapolis

The City of Annapolis occupies about half of the Annapolis Neck Peninsula between the South and the Severn rivers, with its waterfront along four creeks on the Severn River.

Recent city-county cooperation on Weems Creek has enabled the Annapolis Harbormaster's office to clean up the abandoned derelict vessels in the county's half of the waterway. It is expected that the city and county will set up mutual institutional arrangements to manage the no discharge zone.

The City of Annapolis is served by two relevant citizens' advisory groups: the Annapolis Maritime Advisory Board and the Annapolis Environmental Commission. The Maritime Advisory Board provides advice to the Department of Planning and Zoning through the Economic Development section. The Environmental Commission provides advice to the Office of Environmental Policy in the city manager's office.

The city is also home to the only harbormaster in Maryland, an office that operates one pump-out vessel and enforces the ordinance on city waters. The harbormaster will be the primary source of educational materials and enforcement on the no discharge zones in the four creeks—Back, Spa, College, and Weems—in the city.

It is clear that a commercial-grade pump-out facility is needed at Annapolis City Dock, a recommendation made by the Severn River Association and endorsed by the City Dock Action Committee. The pump-out would serve the Harbor Queen, which docks at City Dock, and visiting commercial vessels, including tall ships, that visit Annapolis.

Annapolis and Anne Arundel County will approach the management of the No Discharge Zones by promoting clean boating principles that are already well-established rather than enforcing a new prohibition. The website http://dnr.maryland.gov/boating/Pages/cleanmarina/resources.aspx provides all of the information and goes well beyond sewage to include management of trash, fuel, oil (including oily bilge), fish waste, and habitat protection. This compilation of educational materials includes complete lesson plans and PowerPoint slides.

4.1.3 Maritime Businesses

The existence of the Maritime Industry Advisory Board (advising the County) and the Maritime Advisory Board (in Annapolis) is evidence of the attention both jurisdictions give to recreational boaters and the hundreds of businesses that support recreational boating. Among these businesses, the 56 commercial marinas with pump-out facilities are obviously on the front lines of any effort to create a successful county-wide no discharge zone. The fact that 27 of these marinas are already certified by MD DNR as Clean Marinas indicates that these frontline businesses willingly and voluntarily subject themselves to the highest standards of siting considerations, design and maintenance, stormwater management, vessel repair, petroleum control, sewage handling, and waste disposal. All of them currently communicate with their

slipholders and other customers on a wide range of subjects, including clean boating and pumpouts.

With such a well-established pump-out infrastructure already in place, the marinas in Annapolis and Anne Arundel County are already actively working to improve service delivery and reduce down-time, especially for system repair and maintenance. Best management practices disseminate quite rapidly through the Marine Trades Association of Maryland and other bodies. For instance, an increasing number of marinas are building "free" weekly or other regular pumpouts into their standard slip contracts. As awareness of boaters' valuation of clean water grows among marina operators, a small but growing number are adding no-discharge clauses into annual and transient contracts with slipholders.

4.1.4 Environmental Nonprofits

At the time of this application, at least seven local nonprofit organizations are directly involved in promoting clean boating in a variety of ways, both formal and informal.

The West/Rhode Riverkeeper operates a pump-out boat that services all of the West and Rhode rivers and provides educational materials. The South Riverkeeper, working under the South River Federation, is active in water quality monitoring and environmental education. At the end of 2018. The West/Rhode Riverkeeper and the South River Federation consolidated into the Arundel Rivers Federation. See https://arundelrivers.org

The Back Creek Conservancy prepared the first draft of this application. At the end of 2018, the Back Creek Conservancy consolidated with the Severn River Association, the nation's oldest river group, which formally incorporated the No Discharge Zone application into its mission. The Severn River Association conducts water and habitat quality monitoring and education programs. See https://www.severnriver.org

The Spa Creek Conservancy conducts water quality monitoring in Annapolis harbor and Spa Creek. See www.spacreek.net .

The Magothy River Association: see http://www.magothyriver.org/

Restore Rock Creek: see http://www.restorerockcreek.org/site/

4.2 Local Discharge Ordinances

City of Annapolis code 15.06.090 – Vessel Toilets⁹

A person may not operate the toilet fixtures of a vessel within City waters at any time so as to cause or permit to pass or be discharged into City waters any sewage or other waste matter or contaminate of any kind which does not meet State, County, and Federal requirements for water quality discharged by such devices. A person may not operate incinerating toilets in a vessel within City waters at any time.

(Ord. O-31-02 § 1 (part)) (Ord. No. O-41-08, § I, 5-11-2009)

4.3 Enforcement Plan

Law enforcement in the form of citations, fines, and other criminal penalties is the final option for creating an effective No Discharge program—a distant fourth to (1) education and outreach, (2) expanded service availability, and (3) warnings. The law enforcement organizations are the U.S. Coast Guard, the Maryland Department of Natural Resources (DNR) Police, and the City of Annapolis harbormaster.

The U.S. Coast Guard Station Annapolis is located in Fishing Creek, which is one of the proposed no discharge zones in this application. The station covers the entire territory from Curtis Bay (on the Patapsco River in the north) to south of Chesapeake Beach in Herring Bay (at the southern end of Anne Arundel County). The station operates three small vessels: one 45' long and two 29' long. The station's primary responsibilities are homeland security, search and rescue, and marine safety. Although the Coast Guard has authority to board vessels for any reason, they do not presently inspect MSDs and do not expect to issue citations for marine discharges.

4.3.1 State Enforcement

By state regulation, the Maryland Department of the Environment (MDE) has primary responsibility for enforcement of no discharge zone regulations. Since MDE does not patrol waterways, it is anticipated that most of its enforcement actions will come from reported violations. Violators may be reported by several sources, including the Natural Resources Police (NRP), local health agencies, marina owners, and boaters.

MDE's enforcement authority is outlined in the Code of Maryland Regulations, Title 26.08.03.01, which prohibits "The discharge of sewage from vessels to the waters of the State, designated as restricted zones. These zones shall be designated:

- (j) whenever greater environmental protection and enhancement is required, and
- (k) according to the procedures outlined in the Federal Act."

The MDE has several enforcement provisions including criminal, civil, and administrative actions. When a no discharge zone citation is necessary, MDE will take an administrative action with fines not to exceed \$10,000 per violation, per day. The NRP will assist MDE in investigating violation reports and will issue citations when necessary.

Both agencies have agreed that a warning will be issued for first violations, with citations issued for subsequent offenses.

The point of contact at MDE for no discharge zone enforcement is the Compliance Program. Its telephone (410-537-3510) is answered during office hours (8:00 a.m. to 5:00 p.m.).

The MD DNR police conduct marine operations at six locations in the proposed no discharge zone:

- (1) Stoney Creek Bridge Marina on Stoney Creek—proposed no discharge zone site 1;
- (2) Sandy Point Marina (116) at Mezick Ponds in Sandy Point State Park—proposed no discharge zone site 10;
- (3) Magothy Marina (70) on Cypress Creek in the Magothy River—proposed no discharge zone site 5;
- (4) Liberty Marina (150) on the South River—proposed no discharge zone site 12;
- (5) the Smithsonian Environmental Research Center (SERC) on the Rhode River—proposed no discharge zone site 13; and
- (6) Herrington Harbor South marina in the existing no discharge zone at Herring Bay.

In Anne Arundel County, the NRP operate several types of small vessels that routinely patrol Anne Arundel County waterways. They report that they do not have the capacity to perform routine checks on MSDs, checking, for example, to ensure that holding tank Y valves are secured in a closed position.

4.3.2 Annapolis Harbormaster

The only harbormaster in the State of Maryland is located in the City of Annapolis. The incumbent, Beth Bellis, took office in 2017 after 20 years as a Natural Resources police officer.

The Annapolis harbormaster operates a very active pump-out vessel and requires periodic pump-outs of all vessels moored in Annapolis waters. The substantial year-round liveaboard population presents an important range of challenges for the harbormaster as well as the marinas at which nearly all of them reside.

Currently, awareness of pump-out BMPs is growing, but with no systematic discussion. Newport, RI uses stickers recording no discharge zone fee payment. Virginia Beach uses dye tablets. No plans now exist to launch any program similar to these.

4.3.3 Pump-Out BMP and TMDL Credit

The recommendations of the Boat Pump-Out BMP Expert Panel present important opportunities for both Anne Arundel County, a Phase I jurisdiction, and the City of Annapolis, in Phase II. The report (March 2018) notes:

Although each individual pump-out facility installation would not be credited, the programmatic BMP could be part of a jurisdictions' Phase 3 (2018 – 2025) watershed implementation plans (WIPs) and included as a management target if desired by the jurisdiction (p. 22).

5.0 End Notes

- 1. Portbook. Annapolis & Eastern Shore. Annapolis, MD: Portbook Media, 2017.
- 2. O'Neill, Donald and Donna Morrow. "No Discharge Zones in Maryland's Waters." MD DNR White Paper, 2007, updated 2014.
- 3. Chesapeake. *Chesapeake Bay TMDL Tracker*. 2009. Accessed 16 January 2018. https://tmdl.chesapeakebay.net/
- 4. Maryland Department of the Environment. "Water Quality Assessment Reports." 2016. http://www.mde.maryland.gov/programs/Water/TMDL/Integrated303dReports/Pages/303d_map.aspx
- 5. *BoatInfoWorld*. 9 November 2017. Accessed 19 January 2018. https://www.boatinfoworld.com/search.asp?type=bt
- 6. Lipton, Douglas. "Sea Grant Maryland." May 2005. *University of Maryland*. http://www.mdsg.umd.edu/sites/default/files/files/transientboat04.pdf
- United States Coast Guard. "National Recreational Boating Survey (NRBS)." 2011. US CG
 Boating.
 http://www.uscgboating.org/assets/1/Page/1520b USCG RBS NationalSurvey Online SinglePages.pdf
- 8. Environmental Protection Agency. *Protecting Coastal Waters From Vessel and Marina Discharges: A Guide For State And Local Officials*. Guide. Washington, DC: Office of Water, 1994. Document. https://repositories.tdl.org/tamug-ir/handle/1969.3/27783
- 9. Annapolis, City of. *Code of Ordinances*. 2009. Accessed 22 February 2018. https://library.municode.com/md/annapolis/codes/code of ordinances?nodeId=TIT15HA
 WAAR_DIVIICIWA_CH15.06RUVEPEUSWASH_15.06.090VETO

Appendices Appendix 1: Table A.1.1: Marinas with Public Pump-outs Organized by River then Creek

River	Crook	Marina	Man Code	(N) TE	Long (W) Phone #	#	dress	City	Sline	Maina Website
Patansco	Bodkin	Pleasure Cove Marina	_	39°07'41.4" 76°	28'24.3" 410 43	37 6600 17	39°07'41.4" 76°28'24.3" 410.437 6600 1701 Poplar Ridge Rd	dena	105	www.pleasurecovemarine.com
Patapsco	Bodkin	Ventnor Marine Service		39°07'39.3" 76°	76°27'01.1" 410 25	410 255 4100 80			135	
Patapsco	Bodkin	Hammock Island Marina	29	39°07'34.6" 76°	76°26'53.8" 410437 1870		8083 Ventor Rd	Pasadena	64	www.hammockisland.com
Patapsco	River Direct	Atlantic Marina Resort		39°08'42.1" 76°27'29.4"	27'29.4" 410 43	37 6926 20	410 437 6926 2010 Knollview Dr		09	www.atlanticmarinaresort.com
Patapsco	Rock	Blake's Bar Harbor Marina	11	39°09'19.3" 76°	39°09'19.3" 76°30'28.8" 410 255 5500	55 5500 20			55	www.blakesbarharbormarina.com
Patapsco	Rock	Maryl and Yacht Club		39°09'16.0" 76°	29'55.3" 410 25	55 4444 15			144	www.mdyc.org
Patapsco	Rock	Fairview Marina		39°09'06.0" 76°		37 3400 15	each Rd		120	www.fairviewmarina.com
Patapsco	Rock	White Rocks Marina		39.08'56.9" /6"	76°30'11.4" 410 25	55 3800 14			3/5	www.whiterocksmarina.com
Patapsco	Rock	Date Harbour Marina			30'48.9" 410 25				100	www.onmarina.org
Patapsco	ROCK Stoney	Nabbs Creek Marina	DINKI 4	39 0847.7 76°	76°32'45 5" 443 354 1918	11 17 1 11	39 08 47.7 76 31 07.2 410 233 1771 1130 Pasadella facilitata Ka.	Pasaderia Glen Burnie	120	www.byymarine.blz
Magothy	Cynress	Conress Marina Inc		39.03.43.6 76.	76.31,77 "0 75,15,97	17 7940 73		Τ,	40	WANAW CVDressmarine net
Magothy	Cypress	Magothy Marina Inc			31'07 1" 410 64	77 2356 36			182	www.magothymarina.com/index.html
Magothy	Deep	Fairwinds Marina		39°02'59.1" 76°	76°27'07.9" 410 97	74 07 58 10).	Т	100	.com
Magothy	Gray's	Atlantic Marina on the Magothy		39°05'31.1" 76°	76°28.02.8" 410 360 2500 487 New York Ave	30 2500 48			48	www.atlanticmarinaresort.com
Magothy	Mill	Ferry Point Marina and Yachtyard			30'41.5" 410 54	14 63 68 70			100	www.ferrypointmarina.com
Magothy	River Direct	Hamilton Harbour Marina and Boatworks	39	39°05'26.1" 76°	39°05'26.1" 76°31'43.1" 410 647 0733	17 0733 36		Severna Park	20	www.hamiltonharbourmarina.net
Chesapeake Bay	Mezick Ponds	Sandy Point Marina		39°00'52.9" 76°	24'07.3" 410 97	74 2149 11	lege Pkwy		25	www.stateparks.com
Ch esap eake Bay	Mill	John L. Dunning Memorial Pier	DNR8	39°59'22.8" 76°	76°27'08.9" 410 29	33 37 21 14	410 293 3721 140 Hooper High Rd	Annapolis	32	www.navymwrannapolis.com
Chesapeake Bay	Podickory	Podickory Point Yacht and Beach Club	102	39°01'58.1" 76°	24'22.4" 410 75	57 8000 21	эсе		120	www.podickorypoint.com
Ch esap eake Bay	Whitehall	Scandia Marine Center	111	39°00'58.4" 76°25'52.0"	25'52.0" 410 64	410 643 0037 16	1656 Homewood Landing Rd	Annapolis	110	www.scandiamarineservices.com
Severn	Back	Mears Marina Annapolis	COAS	38°58'04.8" 76°	76°28'53.1" 410.26	410 268 8282 51	519 Chester Ave	Annapolis	186	www.mearsannapolis.com
Severn	Back	Port Annapolis Marina		38°57'49.0" 76°	28'43.6" 410 43	31 0381 70	ich Rd		225	www.portannapolis.com
Severn	Back	Horn Point Harbor Marina		38°58'11.8" 76°	76°28'34.4" 410.26	53 05 50 10	ı Ave		26	www.hornpointharbour.com
Severn	Back	Eastport Yacht Center		38°58'06.1" 76°		30 9988 72			106	www.ecy.ertem.com
Severn	Back	Bert Jabin Yacht Yard		38°57'37.2" 76°	76°28'53.2" 410.26	410 268 9667 73	ld.		220	www.biyy.com
Severn	Back	Watergate Pointe Marina		38°57'48.6" 76°	76°29'07.6" 443 926 1303 655 Americana Dr	26 1303 65)r		160	www.livewatergatemarina.com
Severn	Back	J Port Marina	R9	-	28'39.9" 410.28	30 2040 21			22	www.jworldannapolis.com
Severn		Smith's Marina		38°02'34.9" 76°	76°34'33.2" 410 92	410 923 3444 52		ь	99	www.smithsmarina.com
Severn	ske Harbour	Chesapeake Harbour Marina		38°57'34.3" 76	28'30.8" 410 50	00 9059 20	sapeake Harbour Dr		198	www.chesapeakeharbourmarina.com
Severn	Ego Alley	City of Annapolis Pumpout Boat	T	38-5839.4" /6-	76:29:09:5" 410 32	410 320 6852 1 L		Τ	0	www.annapolis.gov
Severn	River Direct			38°58'24.9" /6	28'37.4" 410.26	99 5219 16	g		78	www.amcyc.com
Severn	Spa	Ine President Point Marina	9		29'37.7" 410 95	91 9381 Pr.	rive		0	-
Severn	Spa	The Yacht Basin Co.		38 58 29.7 76	76"29"04.1" 410 263 3544	33 35 44 2 (St		107	www.yachtbasin.com
Severn	Spa	Annapolis City Marina	2		29'01.0" 410.26	3 0250 23	á		89	
South	Brewer	Pocahontas Marina		38°55'27.4" 76°	76°31'43.5" 410 53	4105338752 33			47	www.pocahontasmarina.com
South	Bameay 1 ako	Turker Boint Marina	202	30 37 22.4 70	76 35 10.2 410 26	410 200 0030 20	30 37 22.4 70 33 10.2 410 200 0090 2620 3010HI0HS ISIAHU KU	Edgewater	100	www.boatbakglove.com
South	namisay Lake	INTREY FOILIT INIBILITIES						I	007	www.tulweybolltulallia.coll
South	Ramsay Lake	Mayo Nuge Marina Norris Marina	1.2	38°54'04 7" 76°	30'22 4" 410 32	11 252 06	7	Edgewater	55	www.norrismarinaslins.com
South	River Direct	liberty Marina		38°57'11.8 76°	76°33'09.4" 410.26	410 266 5633 64		Ī	320	www.libertymarina.com
South	Selby Bay	Sel by Bay Yacht Marina		=	30'48.9" 410 79	38 0232 93			100	www.selbybaymarina.com
South	Selby Bay	Holiday Pt.Marina#1	197	38°54'16.8" 76°	76°30'41.0" 41095	4109562208 37	3774 Beach Dr Blvd		171	www.holidaypointmarina.com
South	Selby Bay	Anchor Yacht Basin	201	38°54'05.2" 76°30'36.1" 410 269 6674 1048 Turkey Pt Rd	30'36.1" 410 26	39 6674 10		Edgewater	110	www.anchoryachtbasin.com
West	Johns	Shady Oaks Marina	251	38°49'44.9" 76°32'52.9"	32'52.9" 41086	57 7700 84	410 867 7700 846 Shady Oaks Rd	West River	45	
West	Parish	Backyard Boats	232	38°50'36.0" 76°	30'41.1" 41086	57 4800 48	76°30'41.1" 410 867 4800 4819 Woods Wharf Rd	Shady Side	59	www.backyardboats.com
West	River Direct	West River Fuel Dock			32'10.4" 41086	57 1444 48			0	
West	River Direct	WestRhode Riverkeeper Pumpout Boat	BCC2	38°50'39.3" 76°	76°30'30.8" 443.22	443 221 5104 48	4800 Atwell Rd		0	www.westrhoderiverkeeper.org
West	South	Chesapeake Yacht Club	245	38°50'15.5" 76°	38°50'15.5" 76°31'52.6" 410 867 1500 4943 Hine Ave	57 1500 49		Shady Side	150	www.chesapeakeyachtclub.org
West	Tenthouse	West River Yacht Harbour		=	32'15.9" 30167	72 3473 48			178	www.westriveryachtharbour.org
West	Tenthouse	Hartge Yacht Harbour		38°50'16.0 76°	76°32'35.3" 443 607 6306 4883 Church Lane	77 6306 48			250	www.hartgeyachtharbor.com
Rhode	Cadle	Cadle Creek Marina		38°52'59.1" 76°	30'52.7" 410 75	98 1915 41			40	
Rhode	Cadle	Casa Rio Marina		38°53'13.8" 76°	76°31'00.7" 410 79	410 798 4731 40			39	www.casariomarina.com
Rhode	Whitemarsh	Rhode River Marina		38°53'32.1" 76°	31'30.2" 410 75	98 1658 39	Rd		108	www.rhoderivermarina.com
Rhode	Whitemarsh	Holiday Hill Marina		38°53'37.0" 76°	76°31'17.6" 410 79	410 798 9499 39			89	www.holidayhillmarina.co <u>m</u>
Rhode	Whitemarsh	Bluewater Marina	212	38°53'21.4" 76	31'20.2" 410 75	98 69 68 10	38°53'21.4" 76°31'20.2" 410 798 6968 1024 Carrs Wharf Rd	Edgewater	52	

Table A.1.2: Marinas with Private Pump-outs Organized by River then Creek

Postabosco Bookin yacht Club M257 39'46'38.1" 77'02'86." 77'02'86." 8091 Belihaven 60 www.bootkinsand. 60 www.bootkinsand. Magothy Magothy Narrows Gibson Island Marina 48 39'05'05.6" 76'25'3.3" 410.255'7632 420 The Causeway Gibson Island Marina 77 www.aibsonisland. Magothy Magothy Narrows Gibson Island Marina M65.1 39'05'05.6" 76'22'77.0" 410.255'53.3" 410.255'7632 420 The Causeway Gibson Island Warina 77 www.aibsonisland. Western Little Lohn Marina M65.1 39'05'05'06" 76'22'77.0" 410.255'512	River	Creek	Marina	Map Code Lat (N)	Long (W)	Phone #	Address	City	Slips Marina Website	ı Website
thy Magothy Narrows Gibson Island Marina 48 39°05 '05. '05. '05. '05. '05. '07. '05. '07. '07. '07. '07. '07. '07. '07. '07	Patapsco	Bodkin	Bodkin Yacht Club		39°46'38.1" 77°02'58.6"		8091 Bellhaven	Pasadena	60 www.b	60 www.bodkinyachtclub.com
thy Mill Twin Harbors Community Association Marina M651 Accordance Amold Amold re Hall Bay Mill Orchard Beach Marina M564 39°00'57.0" 76°27/77.0" 410 269 5182 1643 Orchard Beach Rd Annapolis n Chase Pines OTS CyM 107 38°01'39.1" 76°30'18.0" 10.060 \$419 Annapolis n Spa Annapolis Yecht Club CompromiseSt Annapolis Annapolis Annapolis Yecht Club Annapolis Annapolis Annapolis Annapolis n Spa Eastport Yecht Club M32.3 Annapolis Annapolis Annapolis Annapolis Annapolis Annapolis Annapolis Ann	Magothy	Magothy Narrows	Gibson Island Marina		39°05'05.6" 76°25'53.3"	410 255 7632	420 The Causeway	Gibson Island	77 www.gi	77 www.gibsonisland.com/club/yacht
e Hall Bay Mill Orchard Beach Marina M564 39°00'57.0" 76°2777.0" 410.269 5182 1643 Orchard Beach Rd Annapolis n Chase Pines OTS CyM 107 38°01'35.1" 76°30'18.6" POBOX #19 Arnold n Brewer Little John Marina DNR10 38°01'39.8" 76°22'05.7" 410.841.6497 134 Sherwood Forest Rd Annapolis n Spa Annapolis Yacht Club M323 20°1'39.8" 76°22'05.7" 410.841.6497 Annapolis Annapolis Annapolis n Spa Eastport Yacht Club M323 20°0'37.0" 76°2'305.7" 410.841.64b Dr Annapolis Annapolis n Clements Saefen Wacht Club M323 20°0'57.0" 76°2'305.7" 76°2	Magothy			M651				Arnold		
nn Chase Pines OTS CyM 107 38°01'37.1" 76°30'18.6" PO Box #19 Arnold Arnold nn Brewer Little John Marina DNR10 38°01'39.8" 76°32'37.9" 410.841.6497 134 Sherwood Forest Rd Annapolis nn Spa Annapolis Yacht Club COAZ 38°58'37.7" 76°29'05.7" 410.263 9279 12 CompromiseSt Annapolis nn Lake Ogleton Bay Ridge Civic Association Marina M191 A10.091.318 12 First St Annapolis nn Clements Saefen Vacht Club M72 A10.091.318 12 Foot Stack Bor Annapolis nn Clements Saefen Vacht Club M72 A10.091.318 12 Foot Stack Bor Annapolis nn Clements Annapolis Act Club Lake Ogleton Annapolis Act Club Annapolis 1 nn Clements Annapolis Act Club Lake Collection Marina 138 38°55'33.6" Act 2748.9" A43 140.091.348 Annapolis Act Act Club Annapolis Act Act Club nn Duvall Fishing Creek Farms CyM 188 38°55'33.6" Act 27	White Hall Bay	Mill	Orchard Beach Marina		39°00'57.0" 76°27'77.0"	410 269 5182		Annapolis	18 www.o	18 www.orchardbeachmarina.com
nn Brewer Little John Marina DNR10 38°01'39.8" 76°32'37.9" 410 841 6497 134 Sherwood Forest Rd Annapolis nn Spa Annapolis Yacht Club (A07) 38°58'37.7" 76°29'05.7" 410 263 9279 2 CompromiseSt Annapolis nn Lake Ogleton Bay Ridge Clvic Association Marina M191 (A10 891 318) 317 First St Annapolis nn Clements Saefern Vacht Club M472 (A10 991 318) 80 East Lake Cn Annapolis npeake Bay Fishing Arundel O'NB CyM 188 38°55'38.6" 76°27'56.0" 410 280 8999 PO Box 4665 Annapolis n Oyster Oyster Harbor Ramp 188 38°55'38.6" 76°27'56.0" 410 280 8999 PO Box 4165 Annapolis n Bansia Lake South River Marina 188 38°55'38.6" 76°27'56.0" 410 280 8099 PO Box 3174 Annapolis h River Direct Parrish Creek Marina 205 38°50'30.7" 76°30'23.5" 410 798 606 1051 Turkey Point Rd Annapolis River Direct Parrish Creek Marina 224 38°50'30.7" 76°30'23.2" 410 80'30'80 <td>Severn</td> <td>Chase</td> <td>Pines OTS CyM</td> <td></td> <td>38°01'37.1" 76°30'18.6"</td> <td></td> <td>PO Box #19</td> <td>Arnold</td> <td>3 www.p</td> <td>www.pinesonthesevern.org</td>	Severn	Chase	Pines OTS CyM		38°01'37.1" 76°30'18.6"		PO Box #19	Arnold	3 www.p	www.pinesonthesevern.org
nn Spa Annapolis Yacht Club COA7 38°58'37,7" 76°29'05,7" 410 263 9279 2 Compromise St Annapolis nn Lake Ogleton Basy Ridge Clvic Association Marina M323 8°58'37,7" 76°29'05,7" 410 263 9279 2 Compromise St Annapolis nn Lake Ogleton Basy Ridge Clvic Association Marina M32 8°58'35'08.6" 76°27'48.9" 410 991 318 80 East Lake Dr Annapolis 100 Annapolis 100 Base Lake Dr 100 Base Lake Dr Annapolis 100 Base Lake Dr Annapolis 100 Base Lake Base Lake Base Lake Base Lake Base Lake Base Base Base Base Base Base Base Bas	Severn	Brewer	Little John Marina		38°01'39.8" 76°32'37.9"	410 841 6497	134 Sherwood Forest Rd	Annapolis	0	
in Spa Eastport Yacht Club M323 410 267 9549 317 First St Annapolis nn Lake Ogleton Bay Ridge Civic Association Marina M191 410 991 3184 80 East Lake Dr Annapolis 1 np geake Bay Clements Saefern Yacht Club M45 38*55 '08.6" Annapolis 1 Annapolis 1 pp eake Bay Fishing Arundel OTB CyM Annapolis 410 280 899 PO Box 3174 Annapolis Annapolis h Duvall Fishing Creek Farms CyM 188 38*55/33.6" 76*28/47.0" 410 280 899 PO Box 3174 Annapolis Annapolis h Buvall Fishing Creek Farms CyM 188 38*55/33.6" 76*28/47.0" 410 786 606 106.1 Turkey Point Rd Edgewater h Parrish Creek Marina 205 38*50/30.7" 76*30/38.0" 410 786 70 607 1412 Ford Rd Shady Side 1742 Ford Rd Next River Clue h Parrish Creek Marina 224 38*50/30.7" 76*30.30, 410 99 606 4916 Turkey Point Rd West River Clue River Direct	Severn	Spa	Annapolis Yacht Club		38°58'37.7" 76°29'05.7"	410 263 9279	2 Compromise St	Annapolis	75 <u>www.a</u>	75 www.annapolisyc.com
nn Lake Ogleton Bay Ridge Civic Association Marina M191 410 991 3184 80 East Lake Dr Annapolis 1 nn Clements Saefern Yacht Club MA72 23 8°55 '08.6" 76°27'48.9" 443 253 0596 POBox 4665 Annapolis 1 speake Bay Fishing Arundel OTB CyM 188 38°55 '38.6" 76°27'48.9" 443 253 0596 POBox 4665 Annapolis Annapolis speake Bay Oyster Oyster Harbor Ramp 188 38°55 '38.9" 76°27'48.0" 410 280 8999 POBox 4665 Annapolis Annapolis h Duvall Fishing Creek Farms CyM 183 38°55 '38.9" 76°27'48.0" 410 280 8999 POBox 4665 Annapolis Annapolis h Parish Creek Marina 205 38°54 '30.2" 76°30'35.0" 410 280 8060 1061 Turkey Point Rd Edgewater River Direct Chalk Point Marine 246 38°50'30.2" 76°32'20.3" 410 867 3600 475 Lord Rd Brown Prince River Direct Pirate's Cove Marina 233 38°50'35.2" 76°32'20.2" 410 867 3600 4781 River Side Dr Galesville Tenthouse Hartge Yacht	Severn	Spa	Eastport Yacht Club	M323		410 267 9549	317 First St	Annapolis	www.ea	www.eastportyc.org
nn Clements Saefern Vacht Club M472 Anabolis 1699 Saefern Way Annapolis 1 appeake Bay Fishing Arundel OTB CyM 195 38*55'08.6" 76"27'48.9" 443 253 059 PO Box 466.5 Annapolis Annapolis appeake Bay Oyster Oyster Harbor Ramp 188 38*55'38.9" 76"27'56.0" 410 280 8999 PO Box 4174 Annapolis Annapolis h Duvall Fishing Creek Farms CyM 183 38*55'38.9" 76"2847.0" 122 Cherry Tree In Annapolis Annapolis h Parrish Creek Marina 205 38*50'30.7" 76"30'35.6" 410 798 606 1061 Turkey Point Rd Edgewater Back River Direct Chalk Point Amarine Sas 50'30.7" 76"30'30.7" 76"30'32.3.0" 410 991 966 1442 Ford Rd West River Antapy Since Rame Rame Rame Rame Rame Rame Rame Ram	Severn	Lake Ogleton		M191		410 991 3184	80 East Lake Dr	Annapolis	116 www.b	ay-ridge.org
appeake Bay Fishing Arundel OTB CyM 195 38°55′08.6" 76°27/48.9" 443.253.056 P 0 Box 4665 Annapolis appeake Bay Oyster Harbor Ramp 188 38°55′38.6" 76°27/56.0" 410.280 8999 POBox 3174 Annapolis h Duvall Fishing Creek Farms CyM 183 38°55′38.9" 76°27/56.0" 410.280 8999 POBox 3174 Annapolis h Ramsay Lake South River Marina 205 38°5402.7" 76°30/35.6" 410.798 600 1061 Turkey Point Rd Edgewater River Direct Chalk Point Marine 224 38°50/30.7" 76°30/35.0" 410.991 696 60 1442 Ford Rd West River River Direct Chalk Point Marine 23 38°50/35.7" 76°32/20.1" 410.891 600 4918 World Ry Point Rd West River River Direct Pirate's Cove Marina 23 38°50/35.7" 76°32/20.1" 410.891 600 4781 Riverside Dr Glaesville River Direct Pirate's Cove Marina 22 38°50/35.7" 76°32/20.1" 410.891 600 4781 Riverside Dr Glaesville Rose Stationary Rose Stationary 22 38°50/35.7" 76°32/20.2" 410.867 3600 4781 Riverside Dr	Severn	Clements	Saefern Yacht Club	M472			1699 Saefern Way	Annapolis	150 www.sa	aefern.org
appeake Bay Oyster Oyster Harbor Ramp 188 38°55'33.6" 76°27'56.0" 410 280 8999 PO Box 3174 Annapolis h Duvall Fishing Creek Farms CyM 183 38°55'38.9" 76°28'47.0" 1222 Cherry Tree.In Annapolis h Ramsay Lake South River Marina 205 38°54'02.7" 76°30'35.6" 410 798 606 1061 Turkey Point Rd Edgewater Parrish Creek Manina 224 38°50'10.3" 76°30'13.2" 40.091 965 95 1442 Ford Rd Next River River Direct Chalk Point Marine 23 38°50'10.3" 76°32'10.3" 40.091 967 96 418 Kirk Riverside Dr Annapolis River Direct Pirate Vanh Warine 23 38°50'10.3" 76°32'10.3" 410 867 3600 4781 Riverside Dr Glaesville River Direct Pirate Vanh Warine 22 38°50'13.7" 76°32'10.3" 410 867 3600 4781 Riverside Dr Glaesville River Direct Pirate Vanh Warine 22 38°50'13.7" 76°32'10.3" 410 867 3600 4781 Riverside Dr Glaesville </td <td>Chesapeake Bay</td> <td>Fishing</td> <td>Arundel OTB CyM</td> <td></td> <td>38°55'08.6" 76°27'48.9"</td> <td>443 253 0596</td> <td>PO Box 4665</td> <td>Annapolis</td> <td>12 www.ai</td> <td>www.arundelonthebay.org</td>	Chesapeake Bay	Fishing	Arundel OTB CyM		38°55'08.6" 76°27'48.9"	443 253 0596	PO Box 4665	Annapolis	12 www.ai	www.arundelonthebay.org
h Duvall Fishing Creek Farms CyM 183 38°55'38.9" 76°28'47.0" 1222 Cherry TreeLn Annapolis h Ramsay Lake South River Marina 205 38°54'02.7" 76°30'43.5" 410 798 606 1061 Turkey Point Rd Edgewater Parrish Parrish Creek Marina 224 38°50'30.7" 76°30'43.9" 410 867 9550 1442 Ford Rd Shady Side 13 River Direct Chalk Point Marine 24 38°50'10.3" 76°32'20.3" 410 810 810 80 4918 Work River Point Rd West River River Direct Pirate Scow Marina 23 38°50'35.7" 76°32'20.1" 410 867 3500 4781 Riverside Dr Glesville River Direct Hartge Yacht Yard 226 38°50'35.7" 76°32'20.1" 410 867 2188 4701 Woodfield Rd Glesville	Chesapeake Bay	Oyster	Oyster Harbor Ramp		38°55'33.6" 76°27'56.0"	410 280 8999		Annapolis	0 www.o	0 www.oysterharbor.org
h Ramsay Lake South River Marina 205 38°54'02.7" 76°30'35.6" 410 798 6060 1061 Turkey Point Rd Edgewater 1 Parrish Parrish Creek Marina 224 38°50'30.7" 76°30'43.9" 410 867 9550 1442 Ford Rd Shady Side 1 River Direct Chalk Point Marine 246 38°50'10.3" 76°32'23.0" 410 991 9660 4916 W Chalk Point Rd West River River Direct Pirate's Cove Marina 233 38°50'13.7" 76°32'20.1" 410 867 3600 478 I Riverside Dr Galesville Tenthouse Hartge Yacht Yard 226 38°50'53.2" 76°32'36.3" 410 867 2188 4701 Woodfield Rd Galesville	South	Duvall	Fishing Creek Farms CyM		38°55'38.9" 76°28'47.0"			Annapolis	26 www.fi	26 www.fishingcreekfarm.org
Parrish Parrish Creek Marina 224 38°50'30.7" 76°30'43.9" 410 867 9550 1442 Ford Rd Shady Side 1 River Direct Chalk Point Marine 246 38°50'10.3" 76°32'23.0" 410 991 9660 4916 W Chalk Point Rd West River River Direct Pirate's Cove Marina 233 38°50'35.7" 76°32'20.1" 410 867 3600 4781 Riverside Dr Galesville Tenthouse Hartge Yacht Yard 226 38°50'53.2" 76°32'36.3" 410 867 2188 4701 Woodfield Rd Galesville	South	Ramsay Lake	South River Marina		38°54'02.7" 76°30'35.6"	410 798 6060		Edgewater	48 <u>www.sc</u>	48 www.southrivermarina.com/home2.html
River Direct Chalk Point Marine 246 38°50'10.3" 76°32'23.0" 410 991 9660 4916 W Chalk Point Rd West River	West	Parrish	Parrish Creek Marina		38°50'30.7" 76°30'43.9"	410 867 9550		Shady Side	141 <u>www.cl</u>	141 www.clarkslanding.com
River Direct Pirate's Cove Marina 233 38°50'35.7" 76°32'20.1" 410 867 3600 4781 Riverside Dr Galesville Galesville Galesville Tenthouse Hartge Vacht Yard 226 38°50'53.2" 76°32'36.3" 410 867 2188 4701 Woodfield Rd Galesville Gales	West	River Direct	Chalk Point Marine		38°50'10.3" 76°32'23.0"	410 991 9660	4916 W Chalk Point Rd	West River	30 www.cl	30 www.chalkpointmarinewestriver.com
Tenthouse	West	River Direct	Pirate's Cove Marina		38°50'35.7" 76°32'20.1"	410 867 3600	4781 Riverside Dr	Galesville	86 www.pi	86 www.piratescovemd.com/marina.htnml
	West	Tenthouse			38°50'53.2" 76°32'36.3"	410 867 2188		Galesville	20 www.h	20 www.hartgeyard.com

Appendix 2 Vessel Population Data

Table A.2.1: DNR Registered Boat Count by Zip Code and Size

Zip		16_to_Under_26_Feet	26_to_Under_40_Feet	707,000	Total_Registered_Boats_Per_Zip
20711	58	104	23	9	194
20714	7	.5	5	0	17
20724	24	40	5	2	71
20733	62	109	26	7	204
20751	124	144	62	8	338
20754	6	7	7	0	20
20755	4	13	0	0	17
20758	16	26	10	2	54
20764	137	202	78	10	427
20776	53	76	22	8	159
20778	89	103	50	8	250
20779	51	66	40	9	166
20794	11	19	0	0	30
21012	451	545	276	47:	1,319
21032	232	342	140	22	736
21035	123	172	78	9	382
21037	686	880	426	69	2,061
21054	74	116	31	7	228
21056	10	20	9	2	41
21060	319	443	116	17	895
21061	246	330	53	4	633
21076	61	59	13	3	136
21077	2	1	1	0	4
21090	86	106	25	3	220
21106	14	12	7	5	38
21108	141	214	75	9	439
21113	69	92	28	4	193
21114	96	102	55	1	254
21122	1,344	1,718	584	80	3,726
21123	6	5	3	1	15
21140	83	133	74	8	298
21144	163	199	33	8	403
21146	514	884	404	47	1,849
21225	69	86	4	2	161
21226	57	107	36	5	205
21240	0	2	1	1	4
21401	579	804	410	98	1,891
21402	11	13	9	1	34
21403	689	783	571	156	2,199
21404	13	8	2	4	27
21405	25	62	27	7	121
21409	377	572	251	53	1,253
OTALS		9,724	4,070	736	21,712

Table A.2.2: Documented Boats by Zip Code⁶

Zip	Under_16_Feet				Total_Documented_Per_Zip
20711	0	0	19	9	28
20714	0	1	20	17	38
20724	0	1	6	1	8
20733	0	1	25	10	36
20751	0	0	46	22	68
20754	0	1	39	7	47
20755	0	0	0	0	0
20758	0	1	10	8	19
20764	0	1	55	17	73
20776	0	1	18	9	28
20778	0	2	39	11	52
20779	0	1	41	16	58
20794	0	0	7	2	9
21012	0	3	191	63	257
21032	0	4	114	44	162
21035	0	1	63	19	83
21037	0	6	329	99	434
21054	0	0	28	20	48
21056	0	0	4	- 5	9
21060	0	4	56	53	113
21061	0	2	42	9	53
21076	0	1	14	9	24
21077	0	0	0	0	0
21090	0	0	15	2	17
21106	0	0	8	5	13
21108	0	2	67	16	85
21113	0	0	31	6	37
21114	0	3	70	14	87
21122	0	5	400	107	512
21123	0	0	4	2	6
21140	0	0	45	16	61
21144	0	1	38	11	50
21146	0	8	292	87	387
21225	0	0	6	3	9
21226	0	3	31	166	200
21240	0	0	0	0	0
21401	0	14	520	209	743
	0	0	8	5	
21402	0	15	533	274	13
21403					822
21404	0	1	5	4	10
21405	0	3	21	8	32
21409	0	5	173	81	259
TOTAL	0	91	3,433	1,466	4,990

Table A.2.3: Maryland Transient $Vessels^7$

Length (in feet)	Transients in MD
Power Boats ≤ 29	4,168
Power Boats 30 – 39	8,584
Power Boats 40 – 49	4,773
Power Boats 50 – 59	1,294
Power Boats 60+	475
Sailboats ≤ 39	4,714
Sailboats 40+	2,149
TOTAL	26,157

Appendix 3 Anne Arundel County Council Resolution 31-18

On 17 September 2018, the Anne Arundel County Council voted 6 to 1 in favor of Resolution 31-18 in support of the establishment of a No Discharge Zone as presented in this application.

Written testimony in support of Resolution 31-18 was submitted to the Council by the South River Federation, the Severn River Commission, the Severn River Association, the Magothy River Association, Back Creek Conservancy, West/Rhode Riverkeeper, and the Anne Arundel County Maritime Advisory Board.

Resolution 31-18 and supporting testimony is given on the following pages.

COUNTY COUNCIL OF ANNE ARUNDEL COUNTY, MARYLAND

Legislative Session 2018, Legislative Day No. 35

Resolution No. 31-18

Introduced by Mr. Peroutka, Chairman (by request of the County Executive) and by Mr. Trumbauer

By the County Council, September 4, 2018

RESOLUTION supporting the establishment of a "No Discharge Zone" for the 1 Magothy River, Severn River, South River, Rhode River, West River, Stoney Creek, 2 Bodkin Creek, Rock Creek, Podickory Creek, Sandy Point/Mezick Ponds, Whitehall Bay, 3 Oyster Cove, and Fishing Creek 4 5 WHEREAS, Section 312(f)(3) of the federal Clean Water Act (33 U.S.C. § 6 1322(f)(3)) allows the State of Maryland to designate certain waters as "No 7 Discharge Zones" in which the discharge of vessel sewage, whether treated or not, 8 9 is prohibited; and 10 WHEREAS, despite having more coastline than any county in the United States, 11 only one "No Discharge Zone" exists in the waters of Anne Arundel County, that 12 being approximately 3,500 acres in Herring Bay; and 13 14 WHEREAS, the significant efforts of County government and its citizens to protect 15 the waters of the County and restore water quality will be enhanced by the 16 designation of additional waterways as a "No Discharge Zone" in the rivers, creeks, 17 and bays of Anne Arundel County; and 18 19 WHEREAS, the Back Creek Conservancy is an Annapolis-based non-profit citizen 20 advocacy group dedicated to clean boating and improving the health of local 21 waterways; and 22 23 WHEREAS, the Back Creek Conservancy has invested much time and effort in the 24 preparation of an Application for a State-Designated No Discharge Zone seeking 25 "No Discharge Zone" designation for the Magothy River, Severn River, South 26 River, Rhode River, West River, Stoney Creek, Bodkin Creek, Rock Creek, 27 Podickory Creek, Sandy Point/Mezick Ponds, Whitehall Bay, Oyster Cove, and 28 Fishing Creek, which would protect an additional 27,379 acres of waterway; and 29 30 WHEREAS, the Application for a State-Designated No Discharge Zone dated June 31 28, 2018, and prepared by the Back Creek Conservancy, is incorporated herein by 32 reference as if fully set forth; and 33 34

WHEREAS, the County Executive and the County Council support the efforts of

the Back Creek Conservancy to designate additional waterways as a "No Discharge

35

36

Resolution No. 31-18 Page No. 2

Zone" and supports the establishment of a State-Designated "No Discharge Zone" in the County's rivers, creeks, and bays; now, therefore, be it

Resolved by the County Council of Anne Arundel County, Maryland, That it supports the establishment of a "No Discharge Zone", in accordance with § 312(f)(3) of the federal Clean Water Act, for the Magothy River, Severn River, South River, Rhode River, West River, Stoney Creek, Bodkin Creek, Rock Creek, Podickory Creek, Sandy Point/Mezick Ponds, Whitehall Bay, Oyster Cove, and Fishing Creek, and the Back Creek Conservancy's Application for a State-Designated No Discharge Zone, in furtherance thereof; and, be it further

Resolved, That copies of this Resolution be sent to Steven R. Schuh, County Executive; Gavin Buckley, Mayor of the City of Annapolis; William Kardash, Severn River Commission; and the Back Creek Conservancy.



2822 Solomons Island Rd., Suite 202

Edgewater, MD 21037

410-224-3802 0 Fax: 410-224-0364

www.southriverfederation.net

September 17, 2018

Anne Arundel County Council 44 Calvert Street Annapolis, MD 21401

RE: RESOLUTION 31-18

Dear Councilman,

The South River Federation (SRF) writes to request your favorable vote on Resolution 31-18, supporting establishment of a "No Discharge Zone" in the rivers and creeks of Anne Arundel County.

SRF notes that establishment of a no discharge zone in Anne Arundel County rivers will have two primary benefits: First, it will reduce the amount of nitrogen in County waterways, thus preventing over-proliferation of the algae blooms that deprive the water of oxygen, prevent sunlight from reaching underwater grasses, and diminish the vitality and productivity of our rivers and creeks.

Second, the roll out of the no discharge zone regulation will provide a valuable education and outreach opportunity to the maritime community to discuss the bio-chemistry of our County's estuarine waterways. SRF hopes and believes that engagement with the boating community will encourage sound stewardship of our County's natural resources and produce a "ripple-effect" that will expand the positive impact of the designation beyond the nutrient reductions expected from the regulation itself.

Thank you for considering these comments, and SRF looks forward to helping implement the ultimate regulation from EPA in partnership with the County. Please do not hesitate to reach out with any questions.

Sincerely,

Jesse Iliff

South RIVERKEEPER

BOARD OF DIRECTORS

Tom Reinert, page

Don Santa, vos over

Brenda Boultwood, Treatment

Lynn Johnson Langer, accommon

Debra Bird

Dava Cole

Dayld Cronin

Christian Elkington

Kevin Green

Poul Kaladas

Herman Kling

Bob O'Dell

Dennis Treat

John Flood, Dientile

Hank Libby, swamps

Kent McNew, sweet at

Kindly Potter, ewsering

South River Federation. Inc. is a 501 (c)(3), non-profit organization and donations are law-deducable to the fullest extent of the law. For your records our tax ID number is 52-3301464.



September 15, 2018

The Honorable Michael Peroutka, Chairman

Anne Arundel County Council 44 Calvert Street, Annapolis, MD

Re: SRC Support for Resolution 31-18, No Discharge Zone for Anne Arundel County Waterways

The Severn River Commission provides counsel and advice to the Anne Arundel County, the City of Annapolis, and the State of Maryland concerning matters related to the Severn River and its watershed.

In January 2017, the Commission unanimously recommended that the County Executive apply to the Environmental Protection Agency to expand the successful No Discharge Zone in Herring Bay, at the southern end of County waters.

The SRC's recommendation prompted the Back Creek Conservancy to prepare the application which is the basis for Resolution 31-18. The application fully reflects the SRC's 2017 recommendation and therefore receives our full support. Expanding the existing No Discharge Zone to the rest of Anne Arundel County's rivers, bays, and creeks will recognize the environmental accomplishments of the 59 public marinas with pump-out facilities and the urgent wish for clean water among the County's 21,000 boaters.

The Severn River Commission recommends adoption of Resolution 31-18. Respectfully yours,

Sincerely,

Charlie Kreter

Chairman, Severn River Commission 410-544-2903 410-320-3887 (cell)



Officers:

Lyane Rockenbauch proudent@ severatives esq. Lee Meedows

groveynemess Spanusser Secretary Bob vom Smil

eccetary@ savaraniver.org

Member Come Admiral Fleights Inserv Aigon Amberley Community Association Arden Civic Association Arnold Preservation Council Acundel on the Bay Back Crock Conservancy thaybury Hills Belleview Estatus Comm Assex Belvoir Farms Homeowners Association Blaff Point Community Assoc Boucher Landing Homeowners Axon Brown's Pond Improvement Assoc Burley Creek Carrollton Manor Impv Assoc Chartwell Garden Clab Civic Association of Palmades, Inc. Down Property Owners Associ Desens Landing East Pendernis Mount Eastport Civic Association Epping Forest Community Assec Pairwinds Beach Clob, No. Ferry Facous Improvement Asset Gian Oben Association, Inc. Hawkins Cove Hereld Harboy Citizana Assoc Halden Point Rd. Association Hally Point Community Associ Hallyberry Gerden Club Hallywood on Severn Imp Associ

Indian Landing Community Assn. Kennington Community Assoc. Krittarauck Partecowners Ann Lake Forest Community Assoc Lindamoor Improvement Assoc Linstead Community Association Long Point on the Severn Civic Asset Maynagher Homeowners Assoc Meadows Residents Association Oldo Severna Park Impr Assoc Oyster Harbor Citizens Assoc Pines Community Impe Assoc Providence Community Association Riverview Munor Community Association Round Bay Community Association Saciero Saddle & Yacht Clais Saltworks on Severe Citizens Assoc Severa Heights Improviment Amoc Severa View HOA Seversa Forest Community Assoc Sherwood Forest Club Inc Shipley's Choice

Spir Creek Conservancy Severn River Garden Club Sovern Salting Association

Luke's Episcopal Church Universalist Ch/Annapolis West Annapolis Civic Association

West Severas Park Community Asm Whashell Bay Conservancy Winchester on the Severn

THE SEVERN RIVER ASSOCIATION

BOX 146 * ANNAPOLIS, MD 21404 * severnriver.org * 443-569-3556 voicemail

January 23, 2017

Annapolis (mayor and city council) Anne Arundel County (county executive and council)

We are pleased to inform you that, by unanimous vote, the Board of Directors of the Severn River Association approved the following resolution on January 19, 2017. It references and supports recommendations you have already received from city and county advisory commissions (attached below).

A Resolution on Marine Water Quality by the Severn River Association (SRA) **Board of Directors**

We acknowledge, and affirm our support of, efforts in Annapolis and Anne Arundel County to improve marine water quality. We endorse the following resolutions passed unanimously by advisory bodies to the City of Annapolis and to the County of Anne Arundel:

- The Annapolis Environmental Commission Resolution of November 5. 2014 concerning Measures to Improve Marine Water Quality in Annapolis Waters: and
- The Severn River Commission Resolution of December 12, 2016 concerning measures to improve marine water quality in County waters, including by applying for EPA designation of a new No Discharge Zone.

The SRA favors steps that will improve marine water quality, and recommends that the governments of the City of Annapolis and Anne Arundel County provide assistance and support to implement recommendations in those resolutions.

The Severn River Association is available for consultation and support as you respond to the recommendations contained in those Resolutions, and we wish you well in implementing them.

Sincerely,

Lynne Rockenbauch

President, Severn River Association

Lynne Rockenbauch

Attachments below: Resolutions by the Annapolis Environmental Commission and the Anne Arundel County Severn River Commission

No Discharge Zone Resolution from the Magothy River Association

July 11, 2017

The Magothy River Association (MRA) by unanimous vote of the members of the Board makes the following statements and recommendations to the Anne Arundel County Executive:

The MRA argues that clean, clear, swimmable and fishable water in the Chesapeake Bay and its tributaries is a key resource for residents and visitors and is important to the economic viability of the region.

We believe that educating the public about the benefits of clean water and limiting polluting discharge into the waters of the County is a positive step and should be pursued.

The MRA further argues that sewage discharge from boats, whether partially treated or not, significantly degrades water quality due to the discharge of fecal microorganisms, solids, and nutrients such as nitrogen and phosphorus. Even partially treated sewage from boats reduces levels of dissolved oxygen and provides nutrients that support algal blooms. These impacts, in turn, reduce water clarity so that the growth of submerged aquatic vegetation is hindered.

By designating the Magothy River as a No Discharge Zone (NDZ), the public will become more aware of the importance of clean boating practices and of the County's commitment to improved quality of life for its citizens and the well-being of our waterways.

Many locations in the United States have already successfully implemented NDZs. Within the Chesapeake Bay region, Herring Bay has also implemented an NDZ; improved water quality and an increase in marine business have been noted. Another operates successfully in Maryland's Northern Coastal Bays, and yet another in the Chester River has been applied for and is pending final EPA approval.

Finally, the MRA recommends that the entire Magothy River and its tributaries be declared a No Discharge Zone and an application for this designation should be pursued. This designation shall apply to all vessels with permanently installed marine sanitation devices in the navigable tributaries and main stem of the Magothy River. Provisions governing NDZs that allow for reasonable phase-in periods should be considered for inclusion.

Respectfully submitted,

The Magothy River Association



Anne Arundel County Council

Public Hearing, 17 September 2018, on Resolution 31-18, No Discharge Zone

Testimony in favor of the resolution, by David Read Barker, Chairman, residing at 154 Quiet Waters Place, Annapolis

The first No Discharge Zone in the Chesapeake Bay was established in Herring Bay, in south county, in 2002. The past 16 years have shown this EPA designation to be a great success, measured by boater satisfaction, cleaner water, and habitat recovery. Consequently, in December 2016 the county's Maritime Industry Advisory Board recommended that the NDZ be expanded to other rivers, bays and creeks in the county, and the following month the Severn River Commission made the same recommendation.

Based on these resolutions, the Back Creek Conservancy took the initiative to prepare an application that covers 13 waterbodies throughout the county, covering more than 27,000 acres, with 59 marinas with pump-out facilities and more than 21,000 boats.

The testimony you have before you this evening in support of resolution 31-18 resoundingly disproves the assertion that there is some inevitable conflict between good business and environmental regulation. Both the maritime industry and environmental nonprofits working on the West and Rhode, South, Severn, and Magothy Rivers are on the same page: there is no need for boaters to discharge treated or untreated sewage into Anne Arundel County's waters.

By voting in favor of resolution 31-18, you will build on the county's legacy of environmental success and sustain the county's leadership to restore the Chesapeake Bay for safe and healthy boating, fishing, and swimming.

www.backcreekconservancy.org

PO Box 5442, Annapolis, MD 21403

Jeff Holland, Riverkeeper West/Rhode Riverkeeper, Inc. 637 Contees Wharf Road Edgewater, MD 21037 jeff@westrhoderiverkeeper.org

September 17, 2018

Testimony before Anne Arundel County Council In support of Resolution 31-18, to establish a No Discharge Zone for Anne Arundel County

As the Riverkeeper for the West and Rhode Rivers, I heartily support the establishment of a No Discharge Zone for Anne Arundel County.

First, I want to stress that boaters are not the problem when it comes to pollution in the Chesapeake Bay watershed. As a lifelong boater, I know first-hand that boaters love the water and take pride in doing their part in keeping it clean. Establishing a No-Discharge Zone would be a way for this boating community to go the extra nautical mile to do just that: ensure that we safely dispose of the waste we produce, even the treated discharge that contains small amounts of nutrients. That's true devotion to clean water, and we expect nothing less from the boaters who love the Chesapeake Bay.

Secondly, I'd like to commend the Department of Natural Resources and in particular their Clean Marina Program. Nearly every marina has a pumpout station where boaters can safely and conveniently dispose of their waste. In addition, this program funds the pumpout boat that my organization operates every weekend from May through October. Last year, this one boat serviced more than 600 powerboats and sailboats in the West and Rhode Rivers alone and safely disposed of more than 16,000 gallons of raw sewage.

Again, we're not saying that these boaters would dump this waste overboard when nobody was looking; but thanks to DNR, we're providing a service that's so convenient that they don't even have to think of the alternative. The City of Annapolis and the Riverkeeper group on the Eastern Shore also have pumpout boats.

Pumpout stations are prevalent – you can visit any nearby marina or call a pumpout boat to come to your boat. Establishing No Discharge Zones in the county's rivers will impose no inconvenience on any suitably equipped boat, and will go a long way to prove our boating community's commitment to the restoration of the Chesapeake Bay.

FINAL - OCTOBER 24, 2016

The Anne Arundel County Maritime Advisory Board by unanimous vote of the members present at the meeting of October 24, 2016, makes the following statements and recommendations to the County Executive concerning the implementation of a No Discharge Zone in the waters of Anne Arundel County.

- The Maritime Advisory Board believes that clean, clear, swimmable, and fishable water
 in the Chesapeake Bay and its tributaries is a crucial resource for citizens and an
 important selling point for marine businesses in the County and is a goal that should
 guide decisions on development around and discharge into the Chesapeake Bay and its
 tributaries.
- The Board strongly believes that educating the public, including the boating public, about the benefits of clean water and limiting polluting discharge into the waters of Anne Arundel County is a positive step and should be pursued where possible.
- The Board does not believe that boats and boaters significantly degrade the quality of the waters of Anne Arundel County, but we hope that by committing to improvement, others will follow suit.
- 4. In considering the question of whether to recommend the creation of a No Discharge Zone, the Maritime Advisory Board considered input from its own members, who represent a significant cross section of marine businesses and marinas in the County, and also heard from people outside the Board, including people that both oppose and support a No Discharge Zone.
- Opponents of the plan believed that focusing on the area immediately around the City of Annapolis put an unfair burden on a small part of the County and its residents without sufficient showing that the concentrated burden would truly work to improve water quality.
- Opponents of the plan were concerned that certain boats currently in existence and currently EPA compliant would no longer be able to legally operate in the No Discharge Zone and that this would impose an unfair burden on owners of those existing boats.
- Opponents point out that there are sources of water pollution other than boats, including ones that may be more significant, and that clean-up efforts may be better directed elsewhere.
- Proponents of a No Discharge Zone point out that it is a worthy goal to reduce bacteria
 and disease connected to fecal matter and untreated waste and that marine businesses and
 residents are negatively impacted each time a warning is necessary due to bacterial levels.
- Proponents also point out that water quality, clarity and oxygenation is improved by lowering the amount of solids and nutrients that are deposited in the bay, and that this has

- a positive impact on the enjoyment of the bay, the tourist industry, as well as Bay fisheries and habitat.
- 10. Proponents also note that many locations in the United States, including large parts of New England, have already successfully implemented No Discharge Zones. A No Discharge Zone has also been successfully implemented in Herring Bay, and Board members with direct knowledge of that body of water state that it has improved water quality without hurting business.
- 11. Having heard the discussions noted above, the Board makes the following recommendations:
 - a. Anne Arundel County would benefit from having its waters declared a No Discharge Zone and such an application should be pursued through appropriate authorities.
 - b. The No Discharge Zone should include more than the area around the City of Annapolis. It should extend to all of the parts of the County where there is sufficient pump out service to allow boats with holding tanks to be pumped out. Areas that do not have sufficient service should be urged to develop that service.
 - c. The No Discharge Zone should include all County waters, including the Patapsco, Magothy, Severn, South, West and Rhode Rivers so long as there is sufficient pump out service to support the boating community.
 - d. The application must be drafted to allow for existing vessels that do not have holding tanks to continue to operate.
 - e. The application must account for the fact that there are existing vessels that are EPA compliant and that could not be legally operated in a No Discharge Zone without extensive and expensive retrofitting. It is the recommendation of the Board that such vessels be allowed to continue to use a treated waste (Type I or II) system.

Respectfully submitted,

The Anne Arundel County Maritime Advisory Board

Appendix 4 City of Annapolis Council Resolution 47-18

On 24 September 2018, the City of Annapolis Council voted 8 to 0 in favor of Resolution 47-18 in support of the establishment of a No Discharge Zone as presented in this application.

Written testimony in support of Resolution 47-18 was submitted to the Council by the South River Federation, the Severn River Commission, and the Severn River Association.

Resolution 47-18 and supporting testimony is given on the following pages.

1	Title		
2	No Discharge Zone - For the purpose of supporting the establishment of a "No Discharge Zone"		
3		olis waterways.	
4	Body		
5	2-74/2020-24-06	CITY COUNCIL OF THE	
6		City of Annapolis	
7			
8		Resolution 47-18	
9			
0		Introduced by: Alderman Savidge, Alderman Arnett,	
1	Alderwoman Henson, Alderwoman Tierney, Alderman Rodriguez,		
2		Mayor Buckley and Alderman Paone	
3		7.50	
4			
5	A RESOLUT	ION concerning	
6			
7		No Discharge Zone	
8		74.	
19	FOR the pu	rpose of supporting the establishment of a "No Discharge Zone" for Annapolis	
20	waterv	vays.	
21			
22	WHEREAS,	Section 312(f)(3) of the federal Clean Water Act (33 U.S.C. § 1322(f)(3)) allows	
23		the State of Maryland to designate certain waters as "No Discharge Zones" in	
24		which the discharge of vessel sewage, whether treated or not, is prohibited; and	
25		and the second s	
26	WHEREAS,	the Severn River and its tributaries are classified as impaired by the	
27		Environmental Protection Agency and the State of Maryland; and	
28	MILEDEAC	the significant efforts of City government and its citizens to protect the waters of	
29	WHEREAS,	the City and restore water quality will be enhanced by the designation of	
30		additional waterways as a "No Discharge Zone" in the rivers, creeks, and bays of	
31		Anne Arundel County, and	
32		Affine Arunder County, and	
34	WHEDEAS	the Back Creek Conservancy is an Annapolis-based non-profit citizen advocacy	
35	WILLIAM,	group dedicated to clean boating and improving the health of local waterways;	
36		and	
37		and	
38	WHEREAS	the Back Creek Conservancy has invested much time and effort in the preparation	
39	WILLIAM,	of an Application for a State-Designated "No Discharge Zone" seeking "No	
40		Discharge Zone" designation for the Magothy River, Severn River, South River,	
41		Rhode River, West River, Stoney Creek, Bodkin Creek, Rock Creek, Podickory	
42		Creek, Sandy Point/Mezick Ponds, Whitehall Bay, Oyster Cove, and Fishing	
43		Creek, which would protect an additional 27,379 acres of waterway; and	
44			
45	WHEREAS.	the Application for a State-Designated "No Discharge Zone" dated June 28, 2018,	
46	Michael Colored Color	and prepared by the Back Creek Conservancy is adopted by reference herein; and	

1	
2	
3	
4	
5	
6	
7	
8	
9	
10	

11

12

13

14

15

16 17

18

19

20

22

WHEREAS, the Annapolis City Council supports the efforts of the Back Creek Conservancy to designate additional waterways as a "No Discharge Zone" and supports the establishment of a State-Designated "No Discharge Zone" in the City's rivers, creeks, namely, Back Creek, College Creek, Spa Creek and Weems Creek, and tributaries into the Chesapeake.

NOW, THEREFORE,

BE IT RESOLVED BY THE ANNAPOLIS CITY COUNCIL that the City of Annapolis supports the establishment by the State of Maryland of a "No Discharge Zone", pursuant to Section 312(f)(3) of the federal Clean Water Act, for the Magothy River, Severn River, South River, Rhode River, West River, Stoney Creek, Bodkin Creek, Rock Creek, Podickory Creek, Sandy Point/Mezick Ponds, Whitehall Bay, Oyster Cove, and Fishing Creek, and the Back Creek Conservancy's Application for a State-Designated No Discharge Zone, in furtherance thereof.

AND BE IT FURTHER RESOLVED BY THE ANNAPOLIS CITY COUNCIL that a copy of this Resolution shall be sent to Steven R. Schuh, County Executive and William Kardash, Severn River Commission and the Back Creek Conservancy.

AND BE IT FURTHER RESOLVED BY THE ANNAPOLIS CITY COUNCIL that this resolution shall take effect from the date of its passage.

23 24 25

EXPLANATION

<u>Underlining</u> indicates matter added to existing law.

[Strikethrough] indicates matter stricken from existing law.

27 28

26

Special Meeting of the Annapolis City Council Monday, 24 September 2018, 7:00 p.m. Comments by the Public

Jack Turner

	Residing at	Cedar Ridge
--	-------------	-------------

Speaking on behalf of Lynne Rockenbauch, President, Severn River Association

In favor of R-47-18 No Discharge Zone- For the purpose of supporting the establishment of a "No Discharge Zone" for Annapolis waterways

The Severn River Association supports Resolution 47-18 concerning the establishment of a "No Discharge Zone" for the Annapolis waterways. We hope the City of Annapolis will join Anne Arundel County in supporting this effort to designate certain waters as "No Discharge Zones" in which the discharge of vessel sewage, whether treated or not, is prohibited. We have found that many people from other areas already believe that Annapolis waters are a "No Discharge Zone" and are surprised that such a place has not joined other popular boating cities in this effort to keep our waterways free from human waste. Others have invested money in sewage treatment for their boats out of concern for the Severn and other waterways, but do not realize that most of these systems treat only the bacteria and not the nutrients. Excess nitrogen and phosphorus are key elements contributing to the impairment of the Severn and other Anne Arundel County rivers. Most of this comes from the land, but removing what comes from our many boats will certainly improve our waterways.

Please take advantage of Back Creek Conservancy's efforts to apply for a No Discharge Zone for county waters and let the boaters of the world know that Annapolis cares about clean water. Support Resolution 47-18.

president@severnriver.org

City Council Resolution 47-18 No Discharge Zone - 09.24.2018

I'm Jim Burdick 1719 cedar park Rd.Kurt Riegel & I are the two Annapolis delegates on the Anne Arundel County Severn River Commission. As City delegates, we are charged with informing and advising county council, city council the County Exec. & the Mayor on environmental matters as they concern the Severn River Watershed. I am speaking on behalf of the SRC this evening I'm a 35 year resident of the city, raised my family here & I live in Admiral Heights

I am here to express the SRC's full support of The NDZ. Many folks on the Severn River Commission, many folks on this Council, in this room in this town have spent countless hours to get us to this point. Led by David Barker, the Back Creek Conservatory has completed a very admirable piece of work which is NDZ application. The application will go to state DNR then to the EPA. The conservancy have learned the operational process, the application process & fully understand the need for support from the jurisdictions that the NDZ encompasses including the city. To this point - jurisdictional support, AA County Council has passed their Resolution in support of a countywide NDZ.

On behalf of the SRC We thank you in advance for your consideration and look forward to your unanimous support of this the NDZ res. 47-18

THOME YOU!



2822 Solomons Island Rd., Suite 202

Edgewater, MD 21037

410-224-3802 0 Fax: 410-224-0364

www.southriverfederation.net

September 24, 2018

Annapolis City Council 160 Duke of Gloucester Street Annapolis, MD 21401

RE: RESOLUTION R-47-18

Dear Council,

The South River Federation (SRF) writes to request your favorable vote on Resolution R-47-18, supporting establishment of a "No Discharge Zone" in the rivers and creeks of Annapolis.

SRF notes that establishment of a no discharge zone in Anne Arundel County rivers (including the Severn and South rivers and their tidal creeks) will have two primary benefits: First, it will reduce the amount of nitrogen in City waterways, thus preventing over-proliferation of the algae blooms that deprive the water of oxygen, prevent sunlight from reaching underwater grasses, and diminish the vitality and productivity of our rivers and creeks.

Second, the roll out of the no discharge zone regulation will provide a valuable education and outreach opportunity to the maritime community to discuss the bio-chemistry of our City's estuarine waterways. SRF hopes and believes that engagement with the boating community will encourage sound stewardship of our City's natural resources and produce a "ripple-effect" that will expand the positive impact of the designation beyond the nutrient reductions expected from the regulation itself.

Thank you for considering these comments, and SRF looks forward to helping implement the ultimate regulation from EPA in partnership with the City. Please do not hesitate to reach out with any questions.

Sincerely,

Jesse Iliff

South RIVERKEEPER

BOARD OF DIRECTORS

Tom Reinert, Osser

Don Santa, vice crese

Brenda Boultwood, INSANIES

Lynn Johnson Langer, secretary

Debra Bird

Dana Cole

David Cronin

Christian Elkington

Kenin Green

Paul Kaladas

Horman Kling

Beverly Marcus

Bob O'Dell

Dennis Treat

John Flood, WERTAIN

Hank Libby, sweaming

Kent McNew, exelence

Kincey Potter, eventus

South River Federation, Inc. is a 501 (c)(3), non-profit organization and donations are tax-deductible to the fullest extent of the law. For your records our tax ID number is 52-2301464.