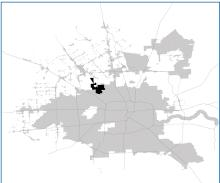
## NO. 5

## **GREATER INWOOD**





	Super Neighborhood		Houston	
Pop. characteristics	2000	2017	2000	2017
Total population	40,200	39,646	1,953,631	2,267,336
Persons per sq. mile	6000	5,927	3,166	3,394
Age of Population				
Under 5 years	10%	8%	8%	8%
5-17 years	23%	21%	19%	17%
18- 64 years	62%	64%	64%	65%
65 and over	4%	7%	9%	10%
Ethnicity				
Non Hispanic Whites	23%	13%	31%	25%
Non Hispanic Blacks	45%	29%	25%	22%
Hispanics	29%	54%	37%	44%
Non Hispanic Asians	3%	3%	6%	7%
Non Hispanic Others	1%	1%	1%	2%
Income				
Under \$25,000	35%	26%	33%	26%
\$25,000 to \$49,999	31%	30%	31%	25%
\$50,000 to \$99,999	25%	30%	24%	26%
Over \$100,000	9%	14%	12%	23%
Median Household Ind	<b>come</b> \$37,399	\$48,924	\$36,616	\$49,399
Educational Status				
No Diploma	24%	29%	30%	22%
High School Diploma	28%	30%	20%	23%
Some College	32%	25%	23%	23%
Bachelor's or Higher	16%	16%	27%	32%
Housing and Househo	lds			
Total housing units	15,168	15,039	782,378	943,183
Occupied	, 92%	89%	92%	, 89%
Vacant	8%	11%	8%	11%
Total households	13,995	13,325	717,945	838,950
				-,
Family households	10,194	8,891	457,549	491,778

### Description

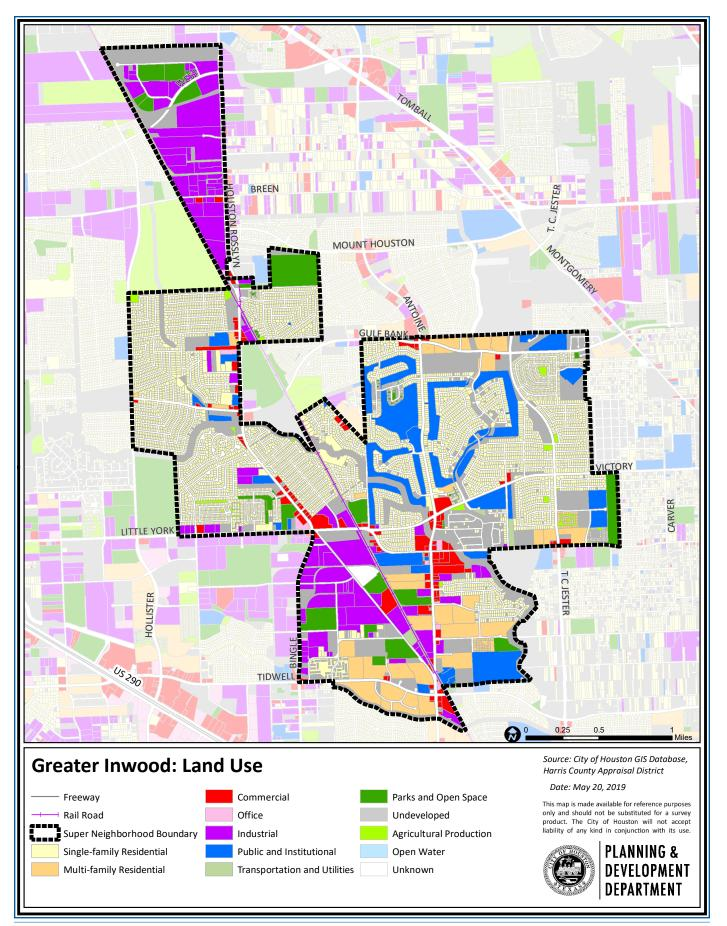
Greater Inwood has its origins in the development of Inwood Forest, a golf coursecentered community, in the late 1960s. Other subdivisions include Woodland Trails, Candlelight Forest, Chateau Forest and Antoine Forest. Most of the area is heavily wooded, although the northern portions resemble the prairies found to the northwest. Almost all of Greater Inwood is part of the Aldine ISD. Large apartment complexes are found along Antoine, West Little York and Gulf Bank. New home construction resumed in the Oaks of Inwood luxury home area and Inwood Forest Village patio homes in the 1990s, after a slump from the mid-1980s economic crash. Two industrial parks take access from the Burlington and Northern rail line which bisects the area.

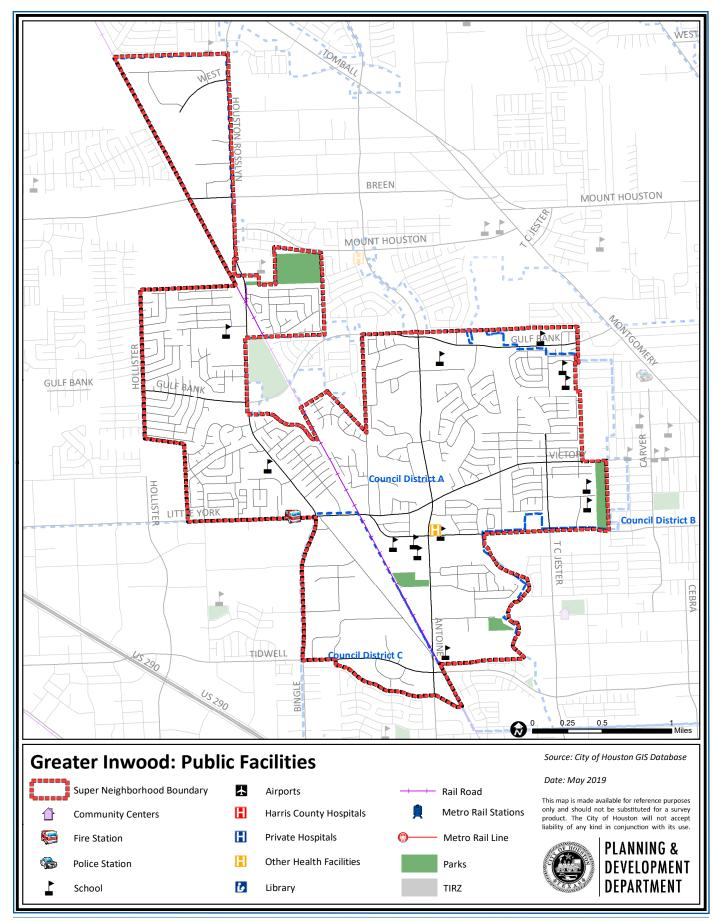
#### Highlights

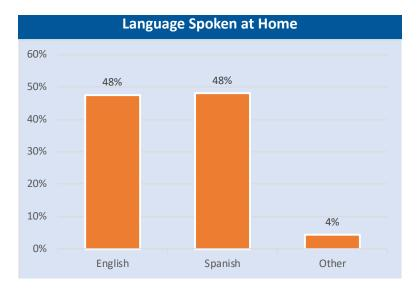
- Houston City Council Districts A, C & B
- ✓ Aldine Independent School District
- Houston Independent School District
- Klein Independent School District
- Cypress-Fairbanks Independent School District
- ✓ 5 Police beats (includes bordering beats)
- ✓ 4,269 acres (6.7 sq. miles)



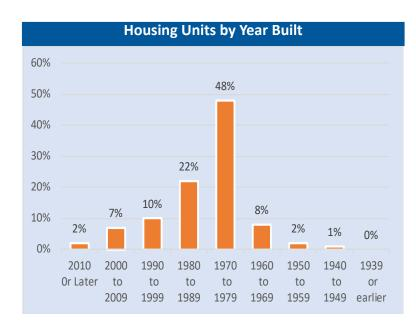
# PLANNING & DEVELOPMENT DEPARTMENT

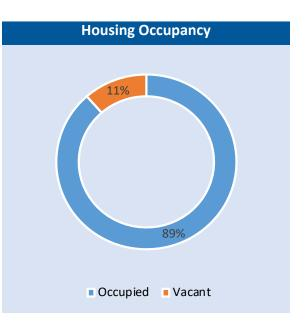














Source: U.S. Census Bureau, 2000 American Community Survey, 2013-2017 Estimates